APPENDIX F

PHASE I ESA





PRIORITY ONE ENVIRONMENTAL, INC. LOS ANGELES – TEMECULA 800-704-4193 WWW.PRIORITY1ENVIRONMENTAL.COM



PHASE 1 ENVIRONMENTAL SITE ASSESSMENT REPORT

JULY 23, 2021 PROJECT # P1E 2021-07-12

SUBJECT PROPERTY

13989 MORENO ROSE PLACE, MORENO VALLEY, CA 92553 APN: 479220024

PREPARED FOR:

TRAN N. CHUNG 39903 CAMDEN COURT, TEMECULA, CA 92591 IBTCHUNG@GMAIL.COM

PHASE 1 ENVIRONMENTAL SITE ASSESSMENT REPORT APN: 47922034, MORENO VALLEY, CA 92553

Contents

1.0 EX	ECUTIVE SUMMARY	3
2.0 IN7	TRODUCTION	5
2.1	Location and Legal Description	5
2.2	Site and Vicinity General Characteristics	5
2.3	Description of Improvements on Property	5
2.4	Current Uses of Adjoining Properties	6
2.5	Purpose	6
2.6	Detailed Scope-of-Work	6
2.7	Significant Assumptions	7
2.8	Limitations and Exceptions	7
2.9	Special Terms and Conditions	7
2.10	User Reliance	7
3.0 US	ER PROVIDED INFORMATION	8
3.1	Title Records	8
3.2	Environmental Liens or Activity and Use Limitations	8
3.3	Specialized Knowledge	8
3.4	Commonly Known or Reasonably Ascertainable Information	8
3.5	Valuation Reduction for Environmental Issues	8
3.6	Owner, Property Manager, and Occupant Information	8
3.7	Reason for Performing Phase 1	8
3.8	Other	8
4.0 RE	CORDS REVIEW	9
4.1	EDR Map Findings	9
4.2	Subject Property	14
4.3	Adjacent Properties	14
4.4	Surrounding Properties	15
4.5	Orphan Properties	15
4.6	Physical Setting Sources	15
4.7	Sanborn Insurance Maps	15
4.8	Historical Aerial Photographs	16
4.9	Historical Topographic Maps	17
4.10	City Directories	17
5.0 SU	BJECT PROPERTY RECONNAISSANCE	18
5.1	Methodology and Limiting Conditions	18
5.2	Subject Property Reconnaissance	18
5.3	Detailed Observations	19
6.0 IN7	TERVIEWS	20
6.1	Interview with Owner or Site Manager	20
6.2	Interview with Local Government Officials	20
7.0 EV	ALUATIONS	22
7.1	Findings	22
7.2	Opinions	22
7.3	Conclusions	22
7.4	Recommendations	23
7.5	References	24
7.6	Professional Signature	25
8.0 No	N-SCOPE SERVICES	26
9.0 App	PENDIX	27

1.0 EXECUTIVE SUMMARY

A Phase 1 Environmental Site Assessment has been conducted for the subject property, a summary of the Findings, Opinion, Conclusions and Recommendations are provided below:

Findings:

- Site Legal Description: The subject property consists of one parcel, located at 13989 Moreno Rose Place, Moreno Valley, CA 92553. The property is identified as APN 479220024.
- Site History: Prior to 1956, the subject property was used as farm fields or was vacant land. In 1956, Sarah Street and Moreno Rose Place streets were developed on the property along with the existing thirty single family homes. The west portion of the property has never been vacant land as far back as 1938.
- 3) <u>Site Observation</u>: The subject property is consisting of thirty single family homes along two streets located on the east portion of the property and the west portion of the property is undeveloped land. No environmental concerns were observed on the exterior grounds of the subject property.
- 4) <u>EDR Findings for Subject Property:</u> The subject property was listed in Environmental Records Sources searched under the CIWQS, NPDES, CERS, FINDS, ECHO, and RCRA NonGen/NLR databases. These listings are discussed in Section 4.2.

5) EDR Radius Report Findings:

The Adjacent Property to the east is listed under the EDR Hist Cleaner database, this site is discussed in Section 4.3.

Surrounding Sites identified as a potential concern are in Section 4.4.

Opinions:

- 6) **<u>Recognized Environmental Conditions:</u>** No recognized environmental conditions were identified during the site reconnaissance or in records reviewed.
- 7) **<u>Vapor Intrusion Risk:</u>** A vapor intrusion risk was not identified for the subject property.
- 8) <u>Environmental Business Risks</u>: Based on the age of the existing residential structures, the potential for Asbestos containing material (ACM) and lead based paint to exist is high.
- 9) <u>EDR Database Report Review</u>: The cases listed in the EDR database report are not anticipated to impact the subject property at this time, based on the type of listings, distance to the subject site, and additional information located in Geotracker and EnviroStor databases.

Conclusion

10) We have performed a Phase 1 Environmental Site Assessment in conformance with the scope and limitations of ASTM Practice E1527-13 for the subject property, which consists of one parcel, located at 13989 Moreno Rose Place, Moreno Valley, CA 92553. The property is identified as APN 479220024. The subject property was listed in the Environmental Records Sources searched under the CIWQS, NPDES, CERS, FINDS, ECHO, and RCRA NonGen/NLR databases. Any exceptions to, or deletions from, this practice are described in the Limitations Section of this report. This assessment has revealed no evidence of recognized environmental conditions in connection with the subject property.

Recommendations

Additional Environmental Investigations are not recommended at this time. If demolition of the existing single-family homes or significant remodel is proposed, an asbestos and lead-based paint survey is recommended.

Subject Property Description	
Subject Property Address:	13989 Moreno Rose Place, Moreno Valley, CA 92553
Additional Current/Historical Addresses:	13880, 13881, 13890, 13891, 13900, 13901,13914, 13915, 13926, 13927, 13938, 13939, 13950, 13951, 13962, 13963, 13974, 13975, 13988 Moreno Rose Place,
	13880, 13890, 13900,13914, 13926, 13938, 13950, 13962, 13974, 13988 Sarah Street.
Assessor Parcel Number(s):	479220024

2.1 Location and Legal Description

A site vicinity map and a generalized location map are located in Appendix 9.2.

2.2 Site and Vicinity General Characteristics

The subject property is located in the City of Moreno Valley, in Riverside County, California. The site sis located approximately one and half miles south of the Moreno Valley Freeway (60). Located on the northside of Alessandro Boulevard, approximately one-quarter mile east of the intersection of Alessandro Boulevard and Perris Boulevard. The surrounding properties consists of commercial and/or residential properties.

2.3 Description of Improvements on Property

Property Type	Multi-Family Residential and Vacant Land.
Land Area (acres)/Source:	8.99-acres/Riverside County Assessor.
Number of Units:	30 single family homes.
Number of Buildings:	30
Year Constructed:	1956.
Building Area (SF)/Source	Office Manager Building is approximately 1,098 SF. The remaining buildings are either 744 or 768 SF.
Domestic Sewage	City Sewer

The subject property consists of an approximately 8.99-acres parcel. The west portion of the property consists of undeveloped land. The east portion has been improved with Sarah Street and Moreno Rose Place with thirty single-family residential units. The site manager unit is approximately 1,098 SF, with the remaining units either 744 or 768 SF. Each unit has an attached garage. Lawns and landscaping are located between the units.

Direction	Address	Type of Use
North	Old Farm Street	Single Family Homes – Tract.
East		Single Family Homes – Tract. Commercial.
South	25335 Alessandro Boulevard	Apartment Complex.
West	Flaming Arrow Drive	Single Family Homes – Tract.

2.4 Current Uses of Adjoining Properties

2.5 Purpose

The purpose of this Phase 1 Environmental Site Assessment is to identify to the extent feasible recognized environmental conditions (REC) in connection with the property. Following the processes prescribed by the AAI rule and in ASTM Standard E1527-13, Standard Practice for Environmental Site Assessments: Phase 1 Environmental Site Assessment process.

- As defined by ASTM E1527-13, §1.1.1, the term "recognized environmental conditions" is defined as follows: "The presence or likely presence of any hazardous substance or petroleum products in, on or at a property: (1) due to any release to the environment; (2) under conditions indicative of a release to the environment; or (3) under conditions that pose a material threat of a future release to the environment. De minimis conditions are not recognized environmental conditions."
- As defined by ASTM E1527-13, §3.2.18, the term <u>"controlled recognized environmental condition</u>" is defined as follows: "A recognized environmental condition resulting from a past release of hazardous substances or petroleum products that has been addressed to the satisfaction of the applicable regulatory authority (for example, as evidenced by the issuance of a no further action letter or equivalent, or meeting risk-based criteria established by regulatory authority), with hazardous substances or petroleum products allowed to remain in place subject to the implementation of required controls (for example, property use restrictions, activity and use limitations, institutional controls, or engineering controls)."
- As defined by ASTM E1527-13, §3.2.42, the term "<u>historical recognized environmental condition</u>" is defined as follows: "A past release of any hazardous substances or petroleum products that has occurred in connection with the property and has been addressed to the satisfaction of the applicable regulatory authority or meeting unrestricted use criteria established by a regulatory authority, without subjecting the property to any required controls (for example, property use restrictions, activity and use limitations, institutional controls, or engineering controls)."

2.6 Detailed Scope-of-Work

The scope of work performed for this Phase 1 Environmental report includes:

- Collecting and reviewing available environmental related information concerning the property and other data pertinent to the specific site per the ASTM standard 1527;
- Conducting a site visit to observe current site uses, observe adjacent land use, and gather data on possible spills, or misuse of chemicals that could be considered a REC;
- Contacting appropriate regulatory personnel and reviewing regulatory files regarding the property in question.

No additional non-scope considerations per Section 13 of ASTM 1527-13 were included in this Phase 1 Report including sections 13.1.5.1 to 13.1.5.14.

2.7 Significant Assumptions

No Significant assumptions were made in this assessment.

2.8 Limitations and Exceptions

Limitations

This report is applicable only for the project and site studied. Report findings and statements of professional opinion do not constitute a guarantee or warranty, expressed or implied. This report contains information and data provided by others and Priority One Environmental, Inc. in no way warrants the accuracy or completeness of the information provided by those sources. Our services are performed in a manner consistent with the level of care and skill ordinarily exercised by members of the profession currently practicing in the same locality under similar conditions. This report is prepared using the ASTM Standard E1527-13 and includes several inherent limitations, including but not limited to: Section 4.5.1 - Uncertainty Not Eliminated, Section 4.5.2 - Not Exhaustive, Section 7.4 - No Sampling, and Section 7.5.2.1 - Reliance.

Exceptions

No exceptions to or deviations from the ASTM standard 1527-13 were made during the course of our work except for the following:

> No Interviews were conducted with local agencies as part of this assessment. Relevant local agencies for the area have policies of referring requests for interviews to their file review departments.

These limitations are not anticipated to represent a significant data gap for the investigation.

2.9 Special Terms and Conditions

We have been authorized by Tran N. Chung to perform a Phase 1 environmental site assessment of the subject property. It is our understanding that Tran N. Chung will use the information contained in the report for due diligence and innocent landowner's protection under CERCLA. Without prior written consent of the client, Priority One Environmental, Inc. will keep confidential and not disclose to any person or entity, and data or information provided by the client or generated in conjunction with the performance of this study, except when required by law. Provisions of confidentiality shall not apply to data or information obtained from the public domain or acquired from third parties not under obligation to the client to maintain confidentiality.

2.10 User Reliance

This report was prepared for the exclusive use of Tran N. Chung. No other person or entity is entitled to rely upon this report without the specific written authorization of Priority One Environmental, Inc. Such reliance is a subject to the same limitations, terms, and conditions as the original contract with the client. Priority One Environmental, Inc. specifically disclaims any responsibility for any unauthorized use of this report. Based on the ASTM standard this Phase 1 report is reliable for 180 days from the date the work was conducted.

3.0 USER PROVIDED INFORMATION

3.1 Title Records

A Preliminary Title Report was provided for review. No environmental concerns were identified.

3.2 Environmental Liens or Activity and Use Limitations

No Additional information was provided identifying actual knowledge of environmental liens or activity and use limitations recorded against the subject property. No environmental liens placed by the federal environmental agency under CERCLA regulations for the subject property was found during a record search on available government records. The California State Department of Toxic Substances website EnviroStor was searched, and no environmental liens placed by the State environmental agency for the subject site was found.

3.3 Specialized Knowledge

No information was provided identifying specialized knowledge or experience that is material to recognized environmental conditions in connection with the subject property.

3.4 Commonly Known or Reasonably Ascertainable Information

No information was provided identifying knowledge of commonly known or reasonably ascertainable information related to the subject property.

3.5 Valuation Reduction for Environmental Issues

No Information was provided identifying knowledge of valuation reduction of the subject property.

3.6 Owner, Property Manager, and Occupant Information

Information provided by the owner of the subject property is discussed in Section 5.0 of this report.

3.7 Reason for Performing Phase 1

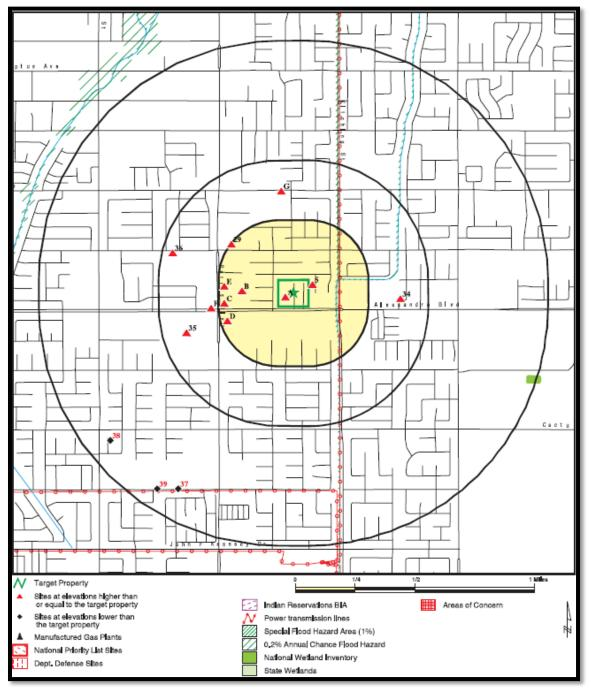
The Phase 1 has been requested by the client for the use in the development of a portion of the subject property.

3.8 Other

No other information was provided for review related to the subject property.

4.1 EDR Map Findings

The subject property is located at 13989 Moreno Rose Place, Moreno Valley, CA 92553. The property is identified as APN 479220024. The subject property was listed in the Environmental Records searched under the CIWQS, NPDES, CERS, FINDS, ECHO, and RCRA NonGen/NLR databases.



Database	Search Distance (Miles)	Target Property	< 1/8	1/8 - 1/4	1/4 - 1/2	1/2 - 1	>1	Total Plotted
STANDARD ENVIRONMEN	TAL RECORDS							
Federal NPL site list								
NPL Proposed NPL NPL LIENS	1.000 1.000 1.000		0 0 0	0 0 0	0 0 0	0 0 0	NR NR NR	0 0 0
Federal Delisted NPL sit	te list							
Delisted NPL	1.000		0	0	0	0	NR	0
Federal CERCLIS list								
FEDERAL FACILITY SEMS	0.500 0.500		0	0	0	NR NR	NR NR	0
Federal CERCLIS NFRA	P site list							
SEMS-ARCHIVE	0.500		0	0	0	NR	NR	0
Federal RCRA CORRAC	TS facilities li	ist						
CORRACTS	1.000		0	0	0	0	NR	0
Federal RCRA non-COR	RACTS TSD	acilities list						
RCRA-TSDF	0.500		0	0	0	NR	NR	0
Federal RCRA generator	rs list							
RCRA-LQG RCRA-SQG RCRA-VSQG	0.250 0.250 0.250		0 0	0 2 1	NR NR NR	NR NR NR	NR NR NR	0 2 1
Federal institutional con engineering controls reg								
LUCIS US ENG CONTROLS US INST CONTROLS	0.500 0.500 0.500		0 0 0	0 0 0	0 0 0	NR NR NR	NR NR NR	0 0 0
Federal ERNS list								
ERNS	0.001		0	NR	NR	NR	NR	0
State- and tribal - equiva	alent NPL							
RESPONSE	1.000		0	0	0	0	NR	0
State- and tribal - equiva	alent CERCLI	s						
ENVIROSTOR	1.000		0	1	2	3	NR	6
State and tribal landfill a solid waste disposal site								- 1
SWF/LF	0.500		0	0	0	NR	NR	0
State and tribal leaking	storage tank l	ists						
LUST	0.500		0	2	4	NR	NR	6

	Search Distance	Target						Total
Database	(Miles)	Property	< 1/8	1/8 - 1/4	1/4 - 1/2	1/2 - 1	>1	Plotted
INDIAN LUST	0.500		0	0	0	NR	NR	0
CPS-SLIC	0.500		0	0	0	NR	NR	0
State and tribal register	-	nk lists						
FEMA UST UST	0.250		0	0	NR NR	NR NR	NR NR	0
AST	0.250		ŏ	0	NR	NR	NR	0
INDIAN UST	0.250		0	0	NR	NR	NR	0
State and tribal volunta	ry cleanup site	25						
INDIAN VCP VCP	0.500		0	0	0	NR NR	NR NR	0
			U	U	U	NR	NR	0
State and tribal Brownfi								
BROWNFIELDS	0.500		0	0	0	NR	NR	0
ADDITIONAL ENVIRONME	NTAL RECORD	s						
Local Brownfield lists								
US BROWNFIELDS	0.500		0	0	0	NR	NR	0
Local Lists of Landfill /	Solid		_	-	-			-
Waste Disposal Sites								
WMUDS/SWAT	0.500		0	0	0	NR	NR	0
SWRCY HAULERS	0.500		0	0 NR	1 NR	NR NR	NR NR	1
INDIAN ODI	0.500		ŏ	0	0	NR	NR	ő
ODI	0.500		0	0	0	NR	NR	0
DEBRIS REGION 9	0.500		0	0	0	NR	NR	0
IHS OPEN DUMPS	0.500		0	0	0	NR	NR	0
Local Lists of Hazardou Contaminated Sites	s waste /							
US HIST CDL	0.001		0	NR	NR	NR	NR	0
HIST Cal-Sites SCH	1.000		0	0	0 NR	0 NR	NR NR	0
CDL	0.001		ŏ	NR	NR	NR	NR	ò
Toxic Pits	1.000		ō	0	0	0	NR	õ
CERS HAZ WASTE	0.250		0	4	NR	NR	NR	4
US CDL	0.001		0	NR	NR	NR	NR	0
PFAS	0.500		0	0	0	NR	NR	0
Local Lists of Registere	-	nks						
SWEEPS UST	0.250		0	1	NR	NR	NR	1
HIST UST	0.250		0	0	NR	NR	NR	0
CERS TANKS CA FID UST	0.250		0	1	NR NR	NR NR	NR NR	1
Local Land Records								
LIENS	0.001		0	NR	NR	NR	NR	0

	Search	Tarrah						Total
Database	Distance (Miles)	Target Property	< 1/8	1/8 - 1/4	1/4 - 1/2	1/2 - 1	> 1	Total Plotted
LIENS 2 DEED	0.001		0	NR	NR	NR	NR	0
	0.500		U	0	0	NR	NR	U
Records of Emergency F	Release Repo	rts						
HMIRS	0.001		0	NR	NR	NR	NR	0
CHMIRS	0.001		0	NR NR	NR NR	NR NR	NR NR	0
MCS	0.001		ŏ	NR	NR	NR	NR	ŏ
SPILLS 90	0.001		ŏ	NR	NR	NR	NR	õ
Other Ascertainable Rec	ords							
RCRA NonGen / NLR	0.250		1	8	NR	NR	NR	9
FUDS	1.000		0	0	0	0	NR	0
DOD	1.000		0	0	0	0	NR	0
SCRD DRYCLEANERS US FIN ASSUR	0.500		0	0 NR	0 NR	NR NR	NR NR	0
EPA WATCH LIST	0.001		ŏ	NR	NR	NR	NR	ö
2020 COR ACTION	0.250		ŏ	0	NR	NR	NR	ŏ
TSCA	0.001		ō	NR	NR	NR	NR	ō
TRIS	0.001		0	NR	NR	NR	NR	0
SSTS	0.001		0	NR	NR	NR	NR	0
ROD RMP	1.000		0	0	0 NR	0	NR	0
RAATS	0.001		0	NR NR	NR	NR NR	NR NR	0
PRP	0.001		ŏ	NR	NR	NR	NR	ŏ
PADS	0.001		ō	NR	NR	NR	NR	ō
ICIS	0.001		0	NR	NR	NR	NR	0
FTTS	0.001		0	NR	NR	NR	NR	0
MLTS	0.001		0	NR	NR	NR	NR	0
COAL ASH DOE COAL ASH EPA	0.001		0	NR 0	NR 0	NR NR	NR NR	0
PCB TRANSFORMER	0.001		ŏ	NR	NR	NR	NR	ö
RADINFO	0.001		ŏ	NR	NR	NR	NR	ŏ
HIST FTTS	0.001		ō	NR	NR	NR	NR	ō
DOT OPS	0.001		0	NR	NR	NR	NR	0
CONSENT	1.000		0	0	0	0	NR	0
INDIAN RESERV	1.000		0	0	0	0	NR	0
FUSRAP	1.000		0	0	0	0 NR	NR NR	0
LEAD SMELTERS	0.001		ŏ	NR	NR	NR	NR	ŏ
USAIRS	0.001		ŏ	NR	NR	NR	NR	ŏ
US MINES	0.250		0	0	NR	NR	NR	0
ABANDONED MINES	0.250		0	0	NR	NR	NR	0
FINDS	0.001		1	NR	NR	NR	NR	1
UXO DOCKET HWC	1.000		0	NR	0 NR	0 NR	NR NR	0
ECHO	0.001		1	NR	NR	NR	NR	1
FUELS PROGRAM	0.250		ò	0	NR	NR	NR	ò
CA BOND EXP. PLAN	1.000		ŏ	ŏ	0	0	NR	ŏ
Cortese	0.500		0	1	2	NR	NR	3
CUPA Listings	0.250		0	0	NR	NR	NR	0

Database DRYCLEANERS	(Miles)	Property	< 1/8	1/8 - 1/4	1/4 - 1/2	1/2 - 1	> 1	Total Plotted
DRYCLEANERS	<u> </u>							
	0.250		0	5	NR	NR	NR	5
EMI	0.001		0	NR	NR	NR	NR	0
ENF	0.001		0	NR	NR	NR	NR	0
Financial Assurance HAZNET	0.001		0	NR NR	NR NR	NR NR	NR	0
ICE	0.001		ö	NR	NR	NR	NR NR	0
HIST CORTESE	0.500		0	1	1	NR	NR	2
HWP	1.000		ö	0	0		NR	ő
HWT	0.250		ő	0	NR	NR	NR	ő
MINES	0.250		ö	0	NR	NR	NR	0
MWMP	0.250		0	0	NR	NR	NR	0
NPDES	0.250		1	NR	NR	NR	NR	1
PEST LIC	0.001		0	NR	NR	NR	NR	
PROC	0.500		ö	0	0	NR	NR	0
			ö	0	0			
Notify 65 UIC	1.000		ö	NR	NR	0 NR	NR NR	0
UIC GEO	0.001		ö	NR	NR	NR	NR	0
	0.500		0	0	0	NR	NR	-
WASTEWATER PITS WDS	0.001		ö	NR	NR	NR	NR	0
WIP			ö					
	0.250		Ö	0 NR	NR	NR NR	NR NR	0
MILITARY PRIV SITES	0.001		_		NR			-
PROJECT	0.001		0	NR	NR	NR	NR	0
WDR	0.001		_	NR	NR	NR	NR	0
CIWQS	0.001		1	NR	NR	NR	NR	1
CERS	0.001		1	NR	NR	NR	NR	1
NON-CASE INFO	0.001		0	NR	NR	NR	NR	0
OTHER OIL GAS	0.001		0	NR	NR	NR	NR	0
PROD WATER PONDS	0.001		0	NR	NR	NR	NR	0
SAMPLING POINT	0.001		0	NR	NR	NR	NR	0
WELL STIM PROJ	0.001		0	NR	NR	NR	NR	0
HWTS MINES MRDS	TP		NR 0	NR	NR	NR	NR	0
	0.001		U	NR	NR	NR	NR	U
EDR HIGH RISK HISTORICA	L RECORDS							
EDR Exclusive Records								
EDR MGP	1.000		0	0	0	0	NR	0
EDR Hist Auto	0.125		0	NR	NR	NR	NR	0
EDR Hist Cleaner	0.125		1	NR	NR	NR	NR	1
EDR RECOVERED GOVERN	IMENT ARCHI	VES						
Exclusive Recovered Go	vt. Archives							
RGALE	0.001			ND	ND	NO	ND	0
RGA LF RGA LUST	0.001		0	NR NR	NR NR	NR NR	NR NR	0
ROALUST	0.001		U	NR	NR	NIK	NR	U
- Totals		0	7	30	10	3	0	50

NOTES:

TP = Target Property

- NR = Not Requested at this Search Distance
- Sites may be listed in more than one database

Snipped from EDR Radius Report

For the full name, description, and the date each of the databases were last updated, please refer to the Government Record section of the EDR® Report.

4.2 Subject Property

EDR Reports the site was listed in the following databases: under the CIWQS, NPDES, CERS, FINDS, ECHO, and RCRA NonGen/NLR databases. These listings are discussed below:

Database Name	Database Description	Comments
CIWQS	California Integrated Water Quality System	The site is listed under the name Skilled Nursing Facility. The status is terminated for a stormwater construction permit as of October 15, 2020.
NPDES	National Pollutant Discharge Elimination System	Status: Terminated as of October 15, 2020.
CERS	CalEPA Regulated Site Portal Data	Listed under the Construction Stormwater Program. No construction activities observed during a drive by inspection conducted on May 2, 2019.
FINDS	Facility Index System/Facility Registry System	Listed under the name Jerelyn Ribeiro. No relevant information.
ЕСНО	Enforcement & compliance History Information	Listed under the name Jerelyn Ribeiro. No relevant information.
RCRA NonGen/NLR	Resource Conservation and Recovery Act Non-Generators.	Listed under the name Jerelyn Ribeiro. Not a generator, verified on August 5, 2008. No violations found.

Based on a review of the listed databases. An individual was listed under the FINDS, ECHO and RCRA NonGen databases. The west portion of the site was the location of a proposed Nursing Facility which was granted a Stormwater Construction permit, which was terminated in October of 2020.

4.3 Adjacent Properties

EDR reports a property to the East was listed in the databases searched. This site is discussed below:

Adjacent Property to the East							
Site Name(s)	Address	Distance	Databases				
Blue Banner Cleaners & SE	13991 Elmwood Court	Adj. E	EDR Hist Cleaner				
The site is listed as a Dry-cleaning Plant from 2006 to 2008. Based on the use of the property as a single-family							

The site is listed as a Dry-cleaning Plant from 2006 to 2008. Based on the use of the property as a single-family residence. The listing is likely an error.

4.4 Surrounding Properties

EDR Radius Report was reviewed for sites of potential concern to the subject property.

Six ENVIROSTOR cases were listed. All six are listed as No Further Action or No Action Required. Six LUST cases were listed for three sites. The cases are listed as completed – case closed. Two of the LUST cases are listed approximately ¼ mile to the west at the intersection of Alessandro Boulevard and Perris Boulevard. Based on the closed cases and distance to the subject property, these cases are not anticipated to impact the subject property.

The remaining cases listed in the EDR Database Report were for regulatory database listings, permitted facilities listings, closed/remediated cases, and historical database listings; including sites which, based on indicated groundwater directional flow and their distances, are not anticipated to impact the Subject Property.

4.5 **Orphan Properties**

Three (3) Orphan sites were reviewed. All three sites were listed beyond the search radius of the database listings.

4.6 **Physical Setting Sources**

According to the most recent USGS Topographic map covering to subject property and vicinity, the subject property is relatively level and lies at approximately 1,567 feet above sea-level. The regional topography slopes to the south.

According to EDR GEOCHECK the site is mapped as a Loam soils with a Hydrologic Group Classification of Class B. Class B is defined as soils with Moderate infiltration rates. Deep and moderately deep, moderately well and well drained soils with moderately coarse textures. The soils have a high corrosion potential versus uncoated steel.

GEOTRACKER: Groundwater monitoring wells located for case # 200218405, located at 24994 Alessandro Boulevard, Moreno Valley, CA which is approximately one-quarter of a mile to the west list's groundwater at a depth of 27-34 feet below ground surface.

4.7 Sanborn Insurance Maps

An attempt was made by EDR to obtain Sanborn Insurance Company maps for the period covering the years 1860 through the present in order to determine what types of activities were conducted on the subject property and on adjoining properties. No Sanborn maps were found.

1

4.8 Historical Aerial Photographs

Т

Aerial photographs of the subject property provided by EDR were reviewed as part of this investigation.

Aerial Photograph Dates: 1938, 1949, 1953, 1959, 1967, 1978, 1985, 1989, 1997, 2002, 2006, 2009, 2012, 2016

Subject Property	Description
	In 1938, a possible residence is existing in the southeast corner of the property. The remaining portion of the property is undeveloped land. In 1949, a natural gulley is existing running from north to south through the center of the property. The property appears similar in 1953. The property is covered by the 1959 aerial. By 1967, the thirty residential homes have been developed on the east portion of the property. The west portion is undeveloped land. The property appears similar from 1978 to 2002. In 2006, a small outline of a possible storage area is located in the south middle of the property just west of Sarah Street. A cut or brim in the crossing from east-west through the center of the property is visible. The property appears similar from 2009 to 2016.

Property to	Description
North	From 1938 to 1978, the property to the north is vacant land and/or farm fields. By 1985, the tract of single-family homes has been developed. The homes are existing from 1989 to 2016.

Property to	Description
East	From 1938 to 1978, the property to the east adjacent to the southeast corner of the subject property is a single-family residence. The property to the north of the residence is vacant land and/or farm fields. By 1985, the tract of single-family homes to the east is under construction. By 1989. The single-family residence along adjacent to the southeast corner of the subject property has bene removed and the property is vacant land. By 1997, property has been developed into the existing "L" shaped commercial building and parking lot. The homes and commercial building to the east appear similar from 2002 to 2016.

Property to	Description
South	From 1938 to 1978, the property to the south is vacant land and/or farm fields. From 1985 to 2002, the property to the south is undeveloped land. In 2006, the apartment complex to the south is under construction. By 2009, the complex has been completed and appear similar from 2012 to 2016.

Property to	Description
West	From 1938 to 1978, the property to the west is vacant land and/or farm fields. By 1985, the tract of single-family homes has been developed. The homes are existing from 1989 to 2016.

These photos are included in the Appendix.

4.9 Historical Topographic Maps

YEAR(S)	DESCRIPTION.
1901	The topography in 1901 trends downward to the south. The vicinity of the subject property is sparsely populated with several roads and a few mapped buildings.
1942, 1943	By 1943, Alessandro Boulevard is existing along the south side of the subject property. The residence adjacent to the southeast corner of the subject property is mapped. Midland School is mapped to the east. An orchard is mapped to the west at the intersection of Alessandro and Perris. The elevation of the site is approximately 1,568'.
1953	Appears similar to previous date.
1967	In 1967, the streets and homes located on the subject property are mapped.
1973, 1980	Appears similar to previous date.
2012	Current Topographic Map.

Topographic maps of the subject property provided by EDR were reviewed as part of this investigation.

These maps are included in the Appendix.

4.10 City Directories

A search of local historical city directories was conducted by EDR for the subject property. The review included directories in five-year intervals from 1920 to 2014 (as available). Addresses for Moreno Rose Place and Sarah Street were listed in the Directories searched by EDR. The listings are for individuals.

Historical Review Summary

Based on a review of the EDR provided Sanborn Fire Insurance Maps, Aerial Photographs, Topographic Maps, City Directories and Riverside County Assessor's Report, the subject property was undeveloped land prior to 1956. In 1956, the 30 single family homes were developed on the east side of the property along with Sarah Street and Moreno Rose Place. The homes are existing from 1956 to 2016. The west portion of the property has been undeveloped land as far back as 1938.

5.0 SUBJECT PROPERTY RECONNAISSANCE

A visual reconnaissance of the subject property was conducted on Thursday, July 15, 2021, by Mr. Paul Robinson. Photographs of the subject property are attached to this report in Appendix 9.1.

5.1 Methodology and Limiting Conditions

The periphery of the subject property was inspected. A detailed inspection was conducted of all major site features visible from the public portions of the property.

Areas not Accessible	Reason
Interior or Residential Structures	Permission to enter not provided.
Storage Container/Sheds	Permission to enter not provided.

5.2 Subject Property Reconnaissance

Observations made during the site visit are summarized in the following table:

Site Visit Observations	
Topography	Flat – slight slope to the south.
Potable Water Supply	City Water
Solid Waste Disposal	Dumpster Collection
Sewer Discharge and Disposal	City Sewer
Surface Water Drainage	Flows south to Alessandro Boulevard.
Source of Heating and Cooling	Swamp coolers and/or Window A/Cs.
Wells and Cisterns	No evidence of wells or cisterns was observed on the subject property.
Current Occupants	30 rented single-family homes.
Evidence of Past Use of Subject Property	None observed.
Current Use of Adjoining Properties	North: Single Family Homes.
	South: Apartment Complex.
	East: 25400 Alessandro Boulevard - AK Quinn Building, Quinn AME Church. Building for lease. North of the commercial building is single family homes.
	West: Single Family Homes.
Evidence of Past Use of Adjoining Properties	No

Observation Check List			
	Observed?		
Туре	Yes	No	Notes
Hazardous Materials and Petroleum Products		х	
Labeled Drums and Containers		x	
Unlabeled Containers and Drums		x	
Disposal Locations	Х		Trash Containers. Day of inspection was trash collection day, trash was placed out for pickup.
Evidence of Releases		x	
Stressed Vegetation/Stained Soils		х	
Strong, Pungent or Noxious Odors		x	
Polychlorinated Biphenyl's (PCBs)		х	
Pole- or Pad mound Transformers	Х		2 Pole-mounted transformers, good condition.
Sumps, Drywells, Catch basins, Clarifiers		х	
Pits, Ponds, Lagoons		x	
Ground Water Wells		x	
Oil Wells/Pipelines		Х	
Imported Fill		Х	
On-Site ASTs and USTs		Х	
Radiological Hazards		х	

5.3 Detailed Observations

The subject property consists of undeveloped land west of Sarah Street and thirty single family homes with attached single-car garages. A shed and shipping container were observed. Interior of the shed and container were not access at the time of the inspection.

6.0 INTERVIEWS

An attempt has been made to obtain historical as well as current information relative to the subject property from several individuals and local agencies. The objective of the interview process is to obtain any information indicating recognized environmental conditions in connection with the subject site.

6.1 Interview with Owner or Site Manager

An Environmental Questionnaire and Disclosure Statement were sent to Mr. Tran N. Chung, on Tuesday, July 13, 2021.

Form Title	Date Sent	Date Received	Comments
Client Questionnaire	7/13/2021	7/14/2021	Proposed use: Apartment Complex.
Owner Questionnaire	7/13/2021	7/14/2021	No environmental concerns were identified.

A Natural Hazard Disclosure Report dated October 19, 2020, was provided by Mr. Chung for review. The site is located in an area of potential flooding if dam failure occurs.

6.2 Interview with Local Government Officials

County Assessor Office

According to the Riverside County Assessor, the subject property consists of one parcel of land totaling approximately 8.99-acre identified by the Riverside County Assessor as Assessor's Parcel Numbers (APNs) 479220024. The current property owner is Mr. Tran N. Chung who has owned the subject property since December 15, 2020. Thirty single family homes are located on the east side of the property. The square footage of the homes is 1,098 SF for the site managers building. And the remaining 29 units are either 744 or 786 SF.

County of Riverside Department of Environmental Health

The County of Riverside Department of Environmental Health was contacted as part of the records review of the subject property. Our request was received on July 13, 2021. Their offices responded on July 22, 2021. No records were found.

City of Moreno Valley

The City Clerk offices was contacted as part of the records review of the subject property. They received our request on Tuesday, July 13, 2021, with an anticipated response date of July 23, 2021.

GEOTRACKER/ENVIROSTOR Database Review

The GEOTRACKER database (<u>https://geotracker.waterboards.ca.gov/</u>) and the ENVIROSTOR database (<u>https://www.envirostor.dtsc.ca.gov/public/</u>) were reviewed for any additional information available in regards to the subject property. No additional information was located for the subject property. If additional information was found for the adjacent properties or surrounding properties, these cases are discussed in Section 4.3 and/or 4.4.

CalEPA Regulated Site Portal (CERS)

The CalEPA Regulated Site Portal (<u>https://siteportal.calepa.ca.gov/nsite/map/help</u>) was reviewed for the subject property and adjacent properties. If the subject property or adjacent properties were listed, these listings are discussed in Sections 4.2 and 4.3.

Interview with Others

No additional interviews were conducted in this assessment.

7.1 Findings

- Site Legal Description: The subject property consists of one parcel, located at 13989 Moreno Rose Place, Moreno Valley, CA 92553. The property is identified as APN 479220024.
- Site History: Prior to 1956, the subject property was used as farm fields or was vacant land. In 1956, Sarah Street and Moreno Rose Place streets were developed on the property along with the existing thirty single family homes. The west portion of the property has never been vacant land as far back as 1938.
- 3) <u>Site Observation</u>: The subject property is consisting of thirty single family homes along two streets located on the east portion of the property and the west portion of the property is undeveloped land. No environmental concerns were observed on the exterior grounds of the subject property.
- EDR Findings for Subject Property: The subject property was listed in Environmental Records Sources searched under the CIWQS, NPDES, CERS, FINDS, ECHO, and RCRA NonGen/NLR databases. These listings are discussed in Section 4.2.

5) EDR Radius Report Findings:

The Adjacent Property to the east is listed under the EDR Hist Cleaner database, this site is discussed in Section 4.3.

Surrounding Sites identified as a potential concern are in Section 4.4.

7.2 **Opinions**

- 6) **<u>Recognized Environmental Conditions:</u>** No recognized environmental conditions were identified during the site reconnaissance or in records reviewed.
- 7) **<u>Vapor Intrusion Risk:</u>** A vapor intrusion risk was not identified for the subject property.
- 8) <u>Environmental Business Risks:</u> Based on the age of the existing residential structures, the potential for Asbestos containing material (ACM) and lead based paint to exist is high.
- 9) EDR Database Report Review: The cases listed in the EDR database report are not anticipated to impact the subject property at this time, based on the type of listings, distance to the subject site, and additional information located in Geotracker and EnviroStor databases.

7.3 Conclusions

10) We have performed a Phase 1 Environmental Site Assessment in conformance with the scope and limitations of ASTM Practice E1527-13 for the subject property, which consists of one parcel, located at 13989 Moreno Rose Place, Moreno Valley, CA 92553. The property is identified as APN 479220024. The subject property was listed in the Environmental Records Sources searched under the CIWQS, NPDES, CERS, FINDS, ECHO, and RCRA NonGen/NLR databases. Any exceptions to, or deletions from, this practice are described in the Limitations Section of this report. This assessment has revealed no evidence of recognized environmental conditions in connection with the subject property.

7.4 <u>Recommendations</u>

Additional Environmental Investigations are not recommended at this time. If demolition of the existing single-family homes or significant remodel is proposed, an asbestos and lead-based paint survey is recommended.

7.5 References

- Environmental Data resources, Inc (EDR) Report
- ➤ ASTM Standard E1527-13 Phase 1 Standard
- ▶ U.S. Geological Survey Topographic Maps
- State Water Resources Control Board, GEOTRACKER (geotracker.waterboards.ca.gov)
- > Department of Toxic Substance Control, ENVIROSTOR (www.envirostor.dtsc.ca.gov)
- CalEPA Regulated Site Portal (https://siteportal.calepa.ca.gov/nsite/)

7.6 Professional Signature

According to Code of Federal Regulations CFR - Title 40 §312.10, Environmental Professional is defined as:

"(1) a person who possess sufficient specific education, training, and experience necessary to exercise professional judgment to develop opinions and conclusions regarding conditions indicative of releases or threatened releases (see \$312.1(c)) on, at, in, or to a property, sufficient to meet the objectives and performance factors in \$312.20(e) and (f).

(2) Such a person must:

(i) hold a current professional engineer's or Professional Geologist's license or registration from a state, tribe, or U.S. territory (or the Commonwealth of Puerto Rico) and have the equivalent of three (3) years of full-time relevant experience; or

(ii) Be licensed or certified by the federal government, a state, tribe, or U.S. territory (or the Commonwealth of Puerto Rico) to perform environmental inquiries as defined in §312.21 and have the equivalent of three (3) years of full-time relevant experience; or

(iii) Have a Baccalaureate or higher degree from an accredited institution of higher education in a discipline of engineering or science and the equivalent of five (5) years of full-time relevant experience; or

(iv) Have the equivalent of ten (10) years of full-time relevant experience".

We declare to the best of our professional knowledge and belief, we have met the definition of Environmental Professional as defined in §312.10 of 40 CFR 312. We have the specific qualifications based on education, training, and experience to assess a property of the nature, history, and setting of the subject property. We have developed and performed the all appropriate inquiries in conformance with the standards and practices set forth in 40 CFR 312.

It has been a pleasure to be of service. If any questions arise, please contact our office.

Sincerely,

Paul J. Robinson Environmental Professional Priority One Environmental, Inc.

No additional services as listed in the ASTM Standard 1527-13 have been requested in writing and placed under contract in regards to this assessment. Including, but not limited to Asbestos testing of material at the site, and drug lab uses of the site.

- ▶ 9.1 <u>Photographs of subject site.</u>
- > 9.2 <u>Site Figures: Site Vicinity Map, Site Topographic Map, Site Parcel Map.</u>
- ➢ 9.3 <u>EDR Sanborn Map Search.</u>
- ➢ 9.4 <u>EDR Topographic Map Package.</u>
- > 9.5 EDR Historical Aerial Photographic Package.
- ➢ 9.6 <u>EDR Radius Report.</u>
- ▶ 9.7 <u>EDR City Directory Search.</u>
- > 9.8 Local Agency Records (If any were found and reviewed).
- ▶ 9.9 <u>Professional Qualifications (Resume).</u>

9.1 Photos



Photo #1: View of Sarah Street looking north.



Photo #2: View of Sarah Street looking south.



Photo #3: View of residential homes on east portion of subject property.



Photo #5: View of Moreno Rose Place looking north.



Photo #4: View of residential homes on east portion of subject property.



Photo #6: View of southeast portion of property looking north.



Photo #7: View of manager's unit on south side of subject property.



Photo #9: View of north fence with residential properties beyond.



Photo #11: View of west portion of property looking north.



Photo #8: View of old swamp cooler located north of shipping container in north portion of property between Sarah Street and Moreno Rose Place.



Photo #10: View of west portion of property looking northwest.



Photo #12: View of walking trail on west portion of subject property.



Photo #13: View of west fence with single family homes beyond.



Photo #14: View of adjacent commercial building to the east.



Photo #15: View of apartment complex south of Alessandro Boulevard.



FIGURE 1 - VICINITY MAP



PRIORITY ONE ENVIRONMENTAL LOS ANGELES – TEMECULA 800-704-4193 www.priorityienvironmental.com



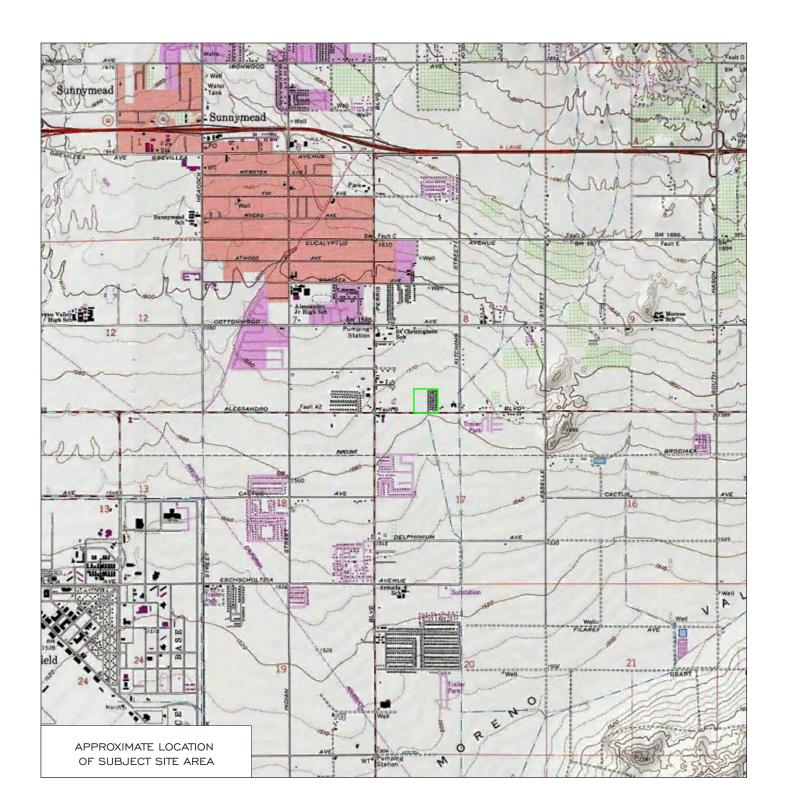


FIGURE 2 - LOCATION MAP



PRIORITY ONE ENVIRONMENTAL LOS ANGELES – TEMECULA 800-704-4193 www.priorityienvironmental.com



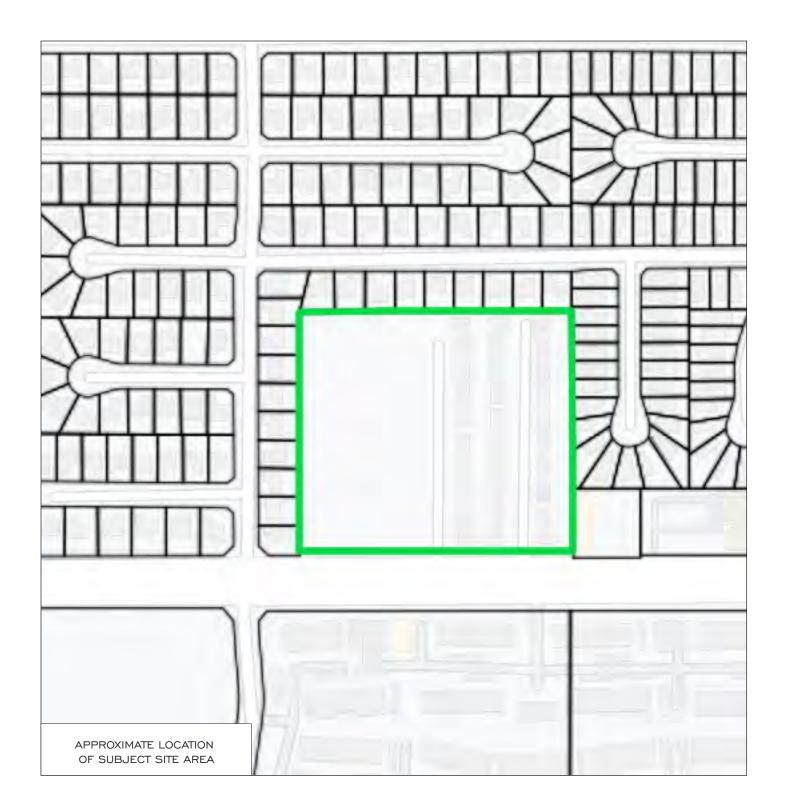


FIGURE 3 - PARCEL MAP



PRIORITY ONE ENVIRONMENTAL LOS ANGELES – TEMECULA 800-704-4193 www.priorityienvironmental.com



P1E-21-07-12 13989 MORENO ROSE PL MORENO VALLEY, CA 92553

Inquiry Number: 6575842.3 July 13, 2021

Certified Sanborn® Map Report



6 Armstrong Road, 4th floor Shelton, CT 06484 Toll Free: 800.352.0050 www.edrnet.com

Certified Sanborn® Map Report

Site Name:

P1E-21-07-12 13989 MORENO ROSE PL MORENO VALLEY, CA 92553 EDR Inquiry # 6575842.3 Client Name:

Priority One Environmental, Inc. 31805 Temecula Parkway #774 Temecula, CA 92592 Contact: Paul Robinson



07/13/21

The Sanborn Library has been searched by EDR and maps covering the target property location as provided by Priority One Environmental, Inc. were identified for the years listed below. The Sanborn Library is the largest, most complete collection of fire insurance maps. The collection includes maps from Sanborn, Bromley, Perris & Browne, Hopkins, Barlow, and others. Only Environmental Data Resources Inc. (EDR) is authorized to grant rights for commercial reproduction of maps by the Sanborn Library LLC, the copyright holder for the collection. Results can be authenticated by visiting www.edrnet.com/sanborn.

The Sanborn Library is continually enhanced with newly identified map archives. This report accesses all maps in the collection as of the day this report was generated.

Certified Sanborn Results:

Certification # 78AA-4533-A022

PO # P1E-21-07-12

Project P1E-21-07-12

UNMAPPED PROPERTY

This report certifies that the complete holdings of the Sanborn Library, LLC collection have been searched based on client supplied target property information, and fire insurance maps covering the target property were not found.



Sanborn® Library search results Certification #: 78AA-4533-A022

The Sanborn Library includes more than 1.2 million fire insurance maps from Sanborn, Bromley, Perris & Browne, Hopkins, Barlow and others which track historical property usage in approximately 12,000 American cities and towns. Collections searched:

	Library of Congress	
--	---------------------	--

University Publications of America

EDR Private Collection

The Sanborn Library LLC Since 1866™

Limited Permission To Make Copies

Priority One Environmental, Inc. (the client) is permitted to make up to FIVE photocopies of this Sanborn Map transmittal and each fire insurance map accompanying this report solely for the limited use of its customer. No one other than the client is authorized to make copies. Upon request made directly to an EDR Account Executive, the client may be permitted to make a limited number of additional photocopies. This permission is conditioned upon compliance by the client, its customer and their agents with EDR's copyright policy; a copy of which is available upon request.

Disclaimer - Copyright and Trademark Notice

This Report contains certain information obtained from a variety of public and other sources reasonably available to Environmental Data Resources, Inc. It cannot be concluded from this Report that coverage information for the target and surrounding properties does not exist from other sources. NO WARRANTY EXPRESSED OR IMPLIED, IS MADE WHATSOEVER IN CONNECTION WITH THIS REPORT. ENVIRONMENTAL DATA RESOURCES, INC. SPECIFICALLY DISCLAIMS THE MAKING OF ANY SUCH WARRANTIES, INCLUDING WITHOUT LIMITATION, MERCHANTABILITY OR FITNESS FOR A PARTICULAR USE OR PURPOSE. ALL RISK IS ASSUMED BY THE USER. IN NO EVENT SHALL ENVIRONMENTAL DATA RESOURCES, INC. BE LIABLE TO ANYONE, WHETHER ARISING OUT OF ERRORS OR OMISSIONS, NEGLIGENCE, ACCIDENT OR ANY OTHER CAUSE, FOR ANY LOSS OF DAMAGE, INCLUDING, WITHOUT LIMITATION, SPECIAL, INCIDENTAL, CONSEQUENTIAL, OR EXEMPLARY DAMAGES. ANY LIABILITY ON THE PART OF ENVIRONMENTAL DATA RESOURCES, INC. IS STRICTLY LIMITED TO A REFUND OF THE AMOUNT PAID FOR THIS REPORT. Purchaser accepts this Report "AS IS". Any analyses, estimates, ratings, environmental risk levels or risk codes provided in this Report are provided for illustrative purposes only, and are not intended to provide, nor should they be interpreted as providing any facts regarding, or prediction or forecast of, any environmental risk for any property. Only a Phase I Environmental Site Assessment performed by an environmental professional can provide information regarding the environmental risk for any property. Additionally, the information provided in this Report is not to be construed as legal advice.

Copyright 2021 by Environmental Data Resources, Inc. All rights reserved. Reproduction in any media or format, in whole or in part, of any report or map of Environmental Data Resources, Inc., or its affiliates, is prohibited without prior written permission.

EDR and its logos (including Sanborn and Sanborn Map) are trademarks of Environmental Data Resources, Inc. or its affiliates. All other trademarks used herein are the property of their respective owners.

P1E-21-07-12 13989 MORENO ROSE PL MORENO VALLEY, CA 92553

Inquiry Number: 6575842.4 July 13, 2021

EDR Historical Topo Map Report with QuadMatch™



6 Armstrong Road, 4th floor Shelton, CT 06484 Toll Free: 800.352.0050 www.edrnet.com

EDR Historical Topo Map Report		
Site Name:	Client Name:	

P1E-21-07-12 13989 MORENO ROSE PL MORENO VALLEY, CA 92553 EDR Inquiry # 6575842.4

Priority One Environmental, Inc. 31805 Temecula Parkway #774 Temecula, CA 92592 Contact: Paul Robinson



07/13/21

EDR Topographic Map Library has been searched by EDR and maps covering the target property location as provided by Priority One Environmental, Inc. were identified for the years listed below. EDR's Historical Topo Map Report is designed to assist professionals in evaluating potential liability on a target property resulting from past activities. EDRs Historical Topo Map Report includes a search of a collection of public and private color historical topographic maps, dating back to the late 1800s.

Search Res	ults:	Coordinates:	
P.O.#	P1E-21-07-12	Latitude:	33.918327 33° 55' 6" North
Project:	P1E-21-07-12	Longitude:	-117.220885 -117° 13' 15" West
-		UTM Zone:	Zone 11 North
		UTM X Meters:	479582.23
		UTM Y Meters:	3753122.26
		Elevation:	1567.00' above sea level
Maps Provid	led:		
2012			
1980			
1973			
1967			
1953			
1943			
1942			
1901			

Disclaimer - Copyright and Trademark Notice

This Report contains certain information obtained from a variety of public and other sources reasonably available to Environmental Data Resources, Inc. It cannot be concluded from this Report that coverage information for the target and surrounding properties does not exist from other sources. NO WARRANTY EXPRESSED OR IMPLIED, IS MADE WHATSOEVER IN CONNECTION WITH THIS REPORT. ENVIRONMENTAL DATA RESOURCES, INC. SPECIFICALLY DISCLAIMS THE MAKING OF ANY SUCH WARRANTIES, INCLUDING WITHOUT LIMITATION, MERCHANTABILITY OR FITNESS FOR A PARTICULAR USE OR PURPOSE. ALL RISK IS ASSUMED BY THE USER. IN NO EVENT SHALL ENVIRONMENTAL DATA RESOURCES, INC. BE LIABLE TO ANYONE, WHETHER ARISING OUT OF ERRORS OR OMISSIONS, NEGLIGENCE, ACCIDENT OR ANY OTHER CAUSE, FOR ANY LOSS OF DAMAGE, INCLUDING, WITHOUT LIMITATION, SPECIAL, INCIDENTAL, CONSEQUENTIAL, OR EXEMPLARY DAMAGES. ANY LIABILITY ON THE PART OF ENVIRONMENTAL DATA RESOURCES, INC. IS STRICTLY LIMITED TO A REFUND OF THE AMOUNT PAID FOR THIS REPORT. Purchaser accepts this Report "AS IS". Any analyses, estimates, ratings, environmental risk levels or risk codes provided in this Report are provided for illustrative purposes only, and are not intended to provide, nor should they be interpreted as providing any facts regarding, or prediction or forecast of, any environmental risk for any property. Only a Phase I Environmental Site Assessment performed by an environmental professional can provide information regarding the environmental risk for any property. Additionally, the information provided in this Report is not to be construed as legal advice.

Copyright 2021 by Environmental Data Resources, Inc. All rights reserved. Reproduction in any media or format, in whole or in part, of any report or map of Environmental Data Resources, Inc., or its affiliates, is prohibited without prior written permission.

EDR and its logos (including Sanborn and Sanborn Map) are trademarks of Environmental Data Resources, Inc. or its affiliates. All other trademarks used herein are the property of their respective owners.

Topo Sheet Key

This EDR Topo Map Report is based upon the following USGS topographic map sheets.

2012 Source Sheets



Sunnymead 2012 7.5-minute, 24000

1980 Source Sheets



Sunnymead 1980 7.5-minute, 24000 Aerial Photo Revised 1978

1973 Source Sheets



Sunnymead 1973 7.5-minute, 24000 Aerial Photo Revised 1973

1967 Source Sheets



Sunnymead 1967 7.5-minute, 24000 Aerial Photo Revised 1966

Topo Sheet Key

This EDR Topo Map Report is based upon the following USGS topographic map sheets.

1953 Source Sheets



Sunnymead 1953 7.5-minute, 24000 Aerial Photo Revised 1951

1943 Source Sheets



PERRIS 1943 15-minute, 62500

1942 Source Sheets



Perris 1942 15-minute, 62500 Aerial Photo Revised 1939

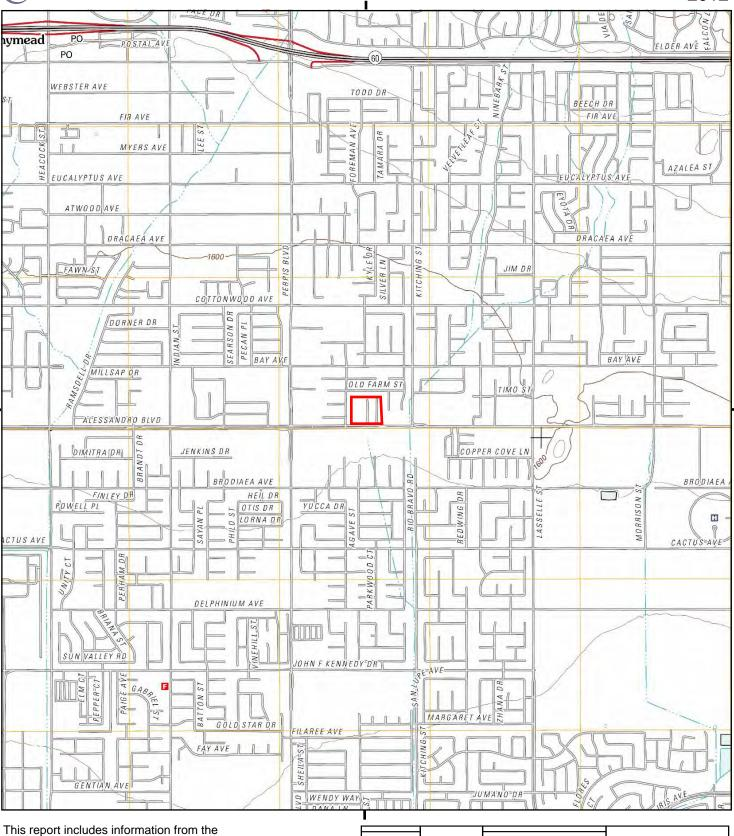
1901 Source Sheets



Elsinore 1901 30-minute, 125000



Historical Topo Map



following map sheet(s).

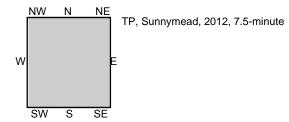


0.25



1.5

1

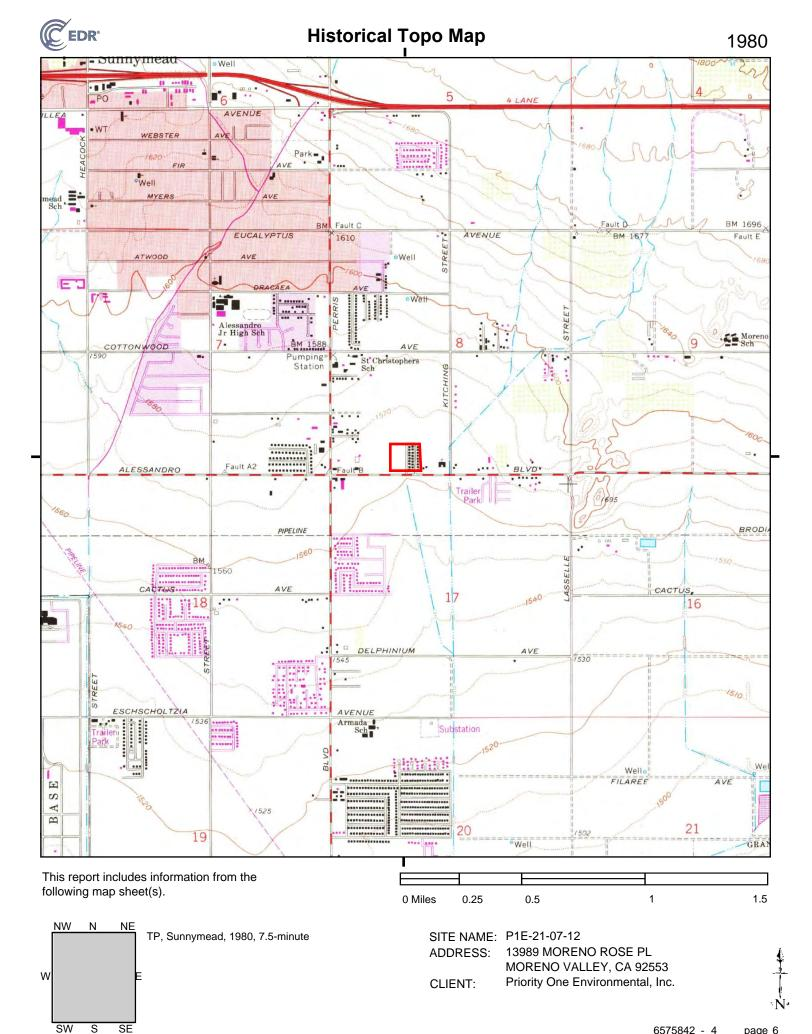


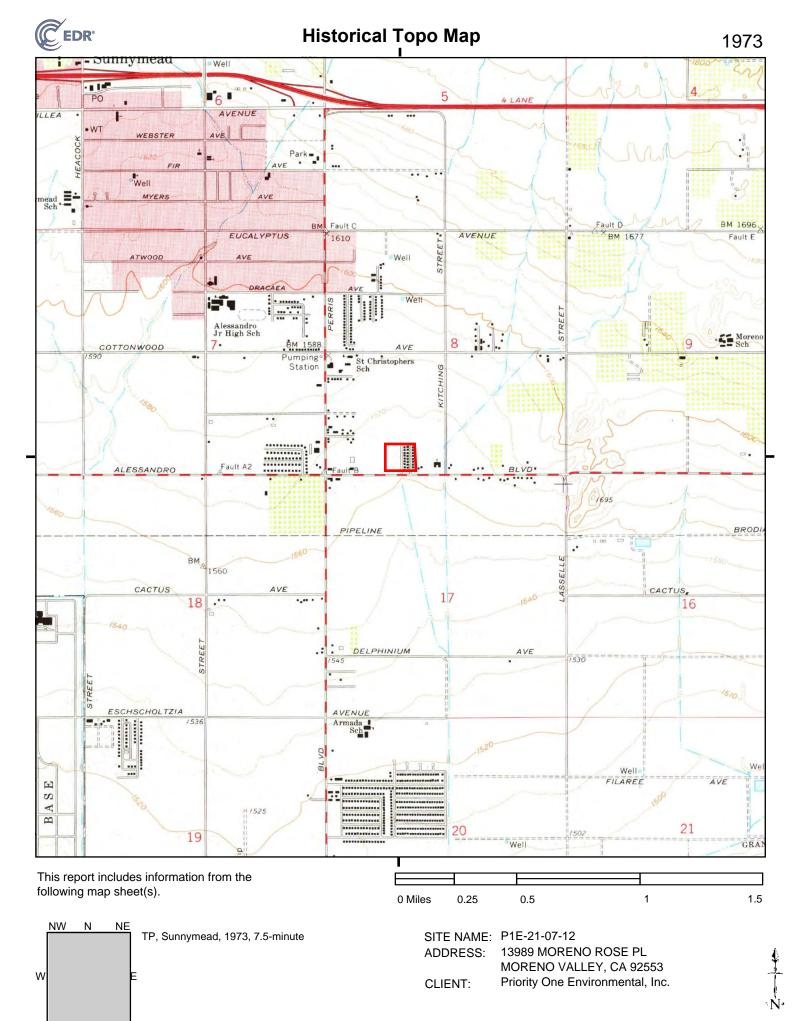
SITE NAME:	P1E-21-07-12
ADDRESS:	13989 MORENO ROSE PL
	MORENO VALLEY, CA 92553
CLIENT:	Priority One Environmental, Inc.

0.5

6575842 - 4 page 5

2012

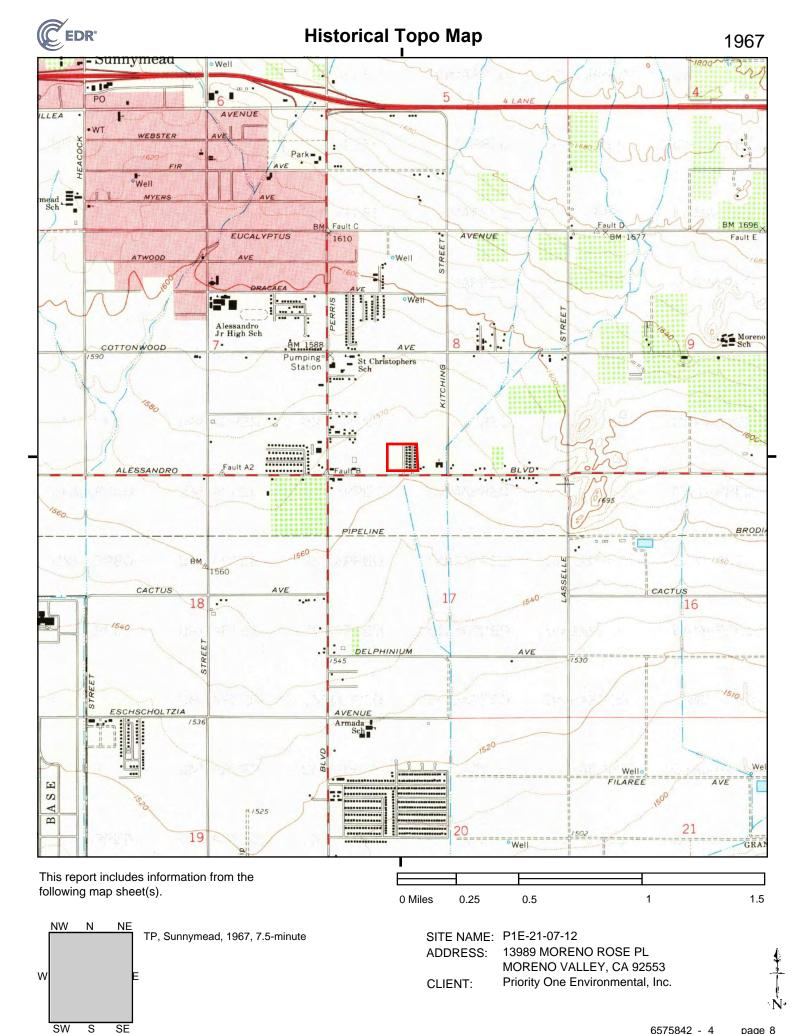


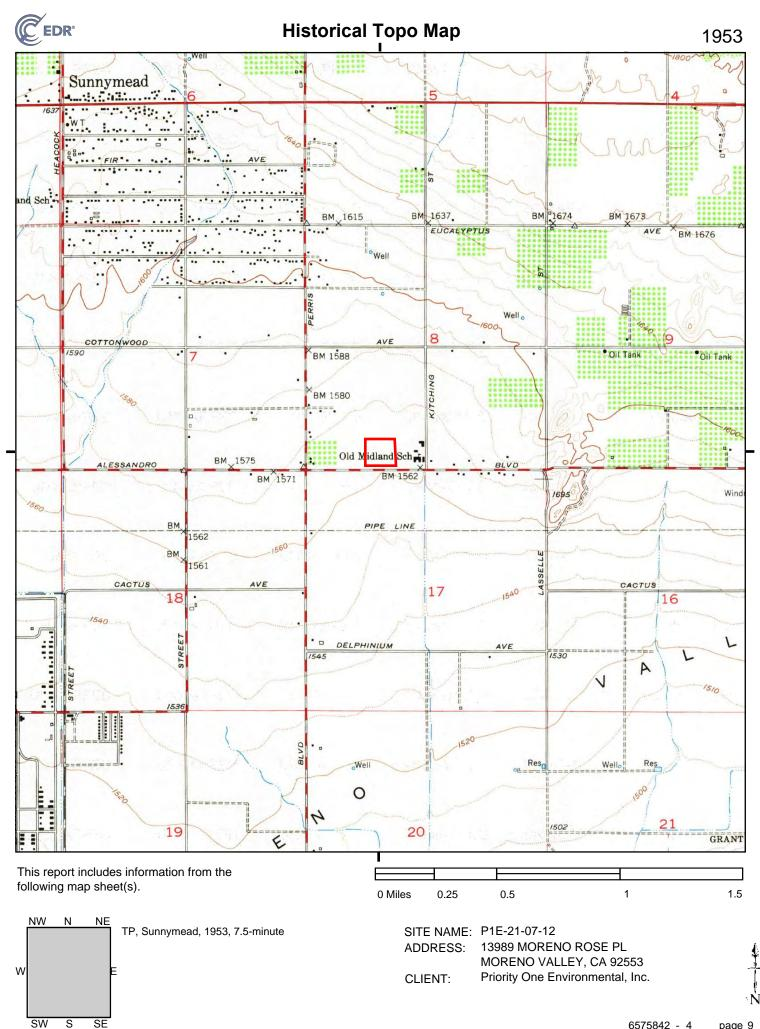


SW

S

SE







Historical Topo Map



following map sheet(s).

 NW
 NE

 TP, PERRIS, 1943, 15-minute
 S

 A
 A

W

SW

S

SE

SITE NAME: P1E-21-07-12 ADDRESS: 13989 MORENO ROSE PL MORENO VALLEY, CA 92553 CLIENT: Priority One Environmental, Inc.

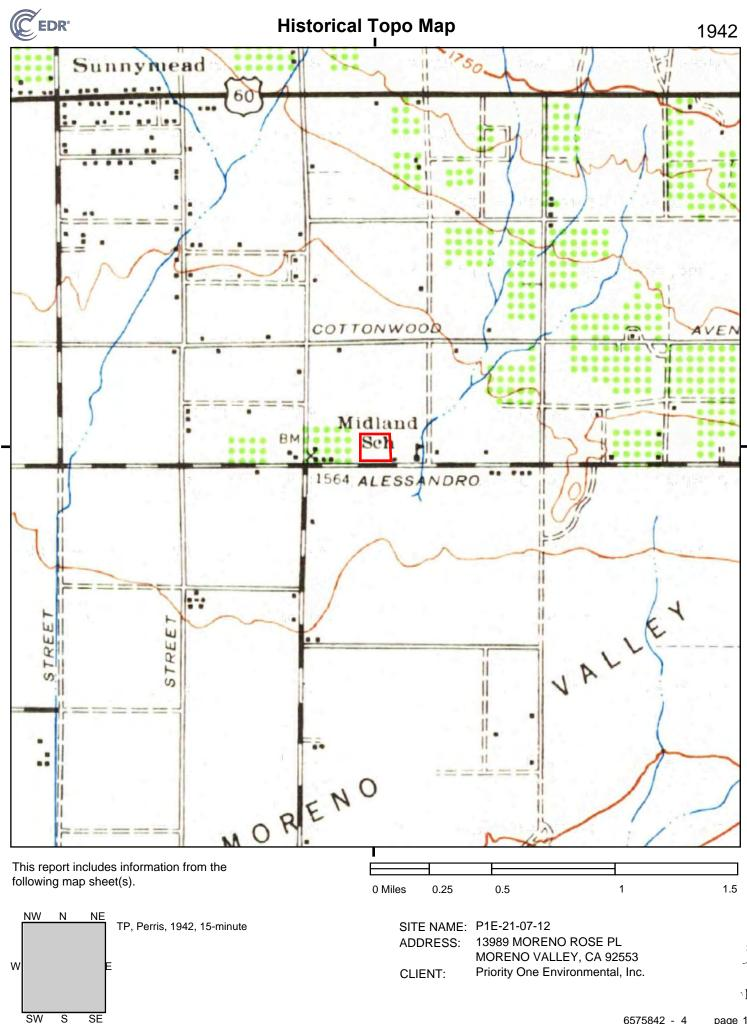
0.5

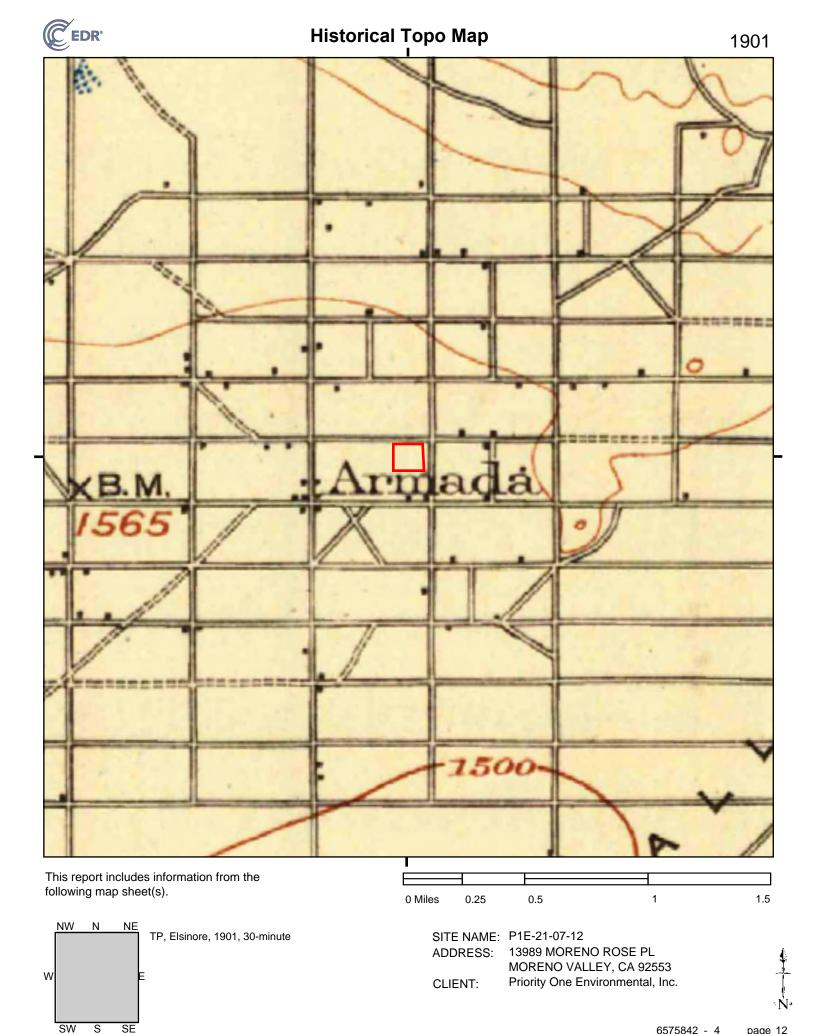
0.25

1.5

1

1943





P1E-21-07-12 13989 MORENO ROSE PL MORENO VALLEY, CA 92553

Inquiry Number: 6575842.8 July 13, 2021

The EDR Aerial Photo Decade Package



6 Armstrong Road, 4th floor Shelton, CT 06484 Toll Free: 800.352.0050 www.edrnet.com

EDR Aerial Photo Decade Package

Site Name:

Client Name:

P1E-21-07-12 13989 MORENO ROSE PL MORENO VALLEY, CA 92553

EDR Inquiry # 6575842.8

Priority One Environmental, Inc. 31805 Temecula Parkway #774 Temecula, CA 92592 Contact: Paul Robinson



07/13/21

Environmental Data Resources, Inc. (EDR) Aerial Photo Decade Package is a screening tool designed to assist environmental professionals in evaluating potential liability on a target property resulting from past activities. EDR's professional researchers provide digitally reproduced historical aerial photographs, and when available, provide one photo per decade.

Search	Results:			
Year	Scale	Details	Source	
2016	1"=500'	Flight Year: 2016	USDA/NAIP	
2012	1"=500'	Flight Year: 2012	USDA/NAIP	
2009	1"=500'	Flight Year: 2009	USDA/NAIP	
2006	1"=500'	Flight Year: 2006	USDA/NAIP	
2002	1"=500'	Acquisition Date: January 01, 2002	USGS/DOQQ	
1997	1"=500'	Acquisition Date: January 01, 1997	USGS/DOQQ	
1989	1"=500'	Flight Date: August 15, 1989	USDA	
1985	1"=500'	Flight Date: July 28, 1985	USDA	
1978	1"=500'	Flight Date: September 20, 1978	USDA	
1967	1"=500'	Flight Date: May 15, 1967	USDA	
1959	1"=500'	Flight Date: October 15, 1959	USDA	
1953	1"=500'	Flight Date: August 28, 1953	USDA	
1949	1"=500'	Flight Date: May 08, 1949	USDA	
1938	1"=500'	Flight Date: June 14, 1938	USDA	

When delivered electronically by EDR, the aerial photo images included with this report are for ONE TIME USE ONLY. Further reproduction of these aerial photo images is prohibited without permission from EDR. For more information contact your EDR Account Executive.

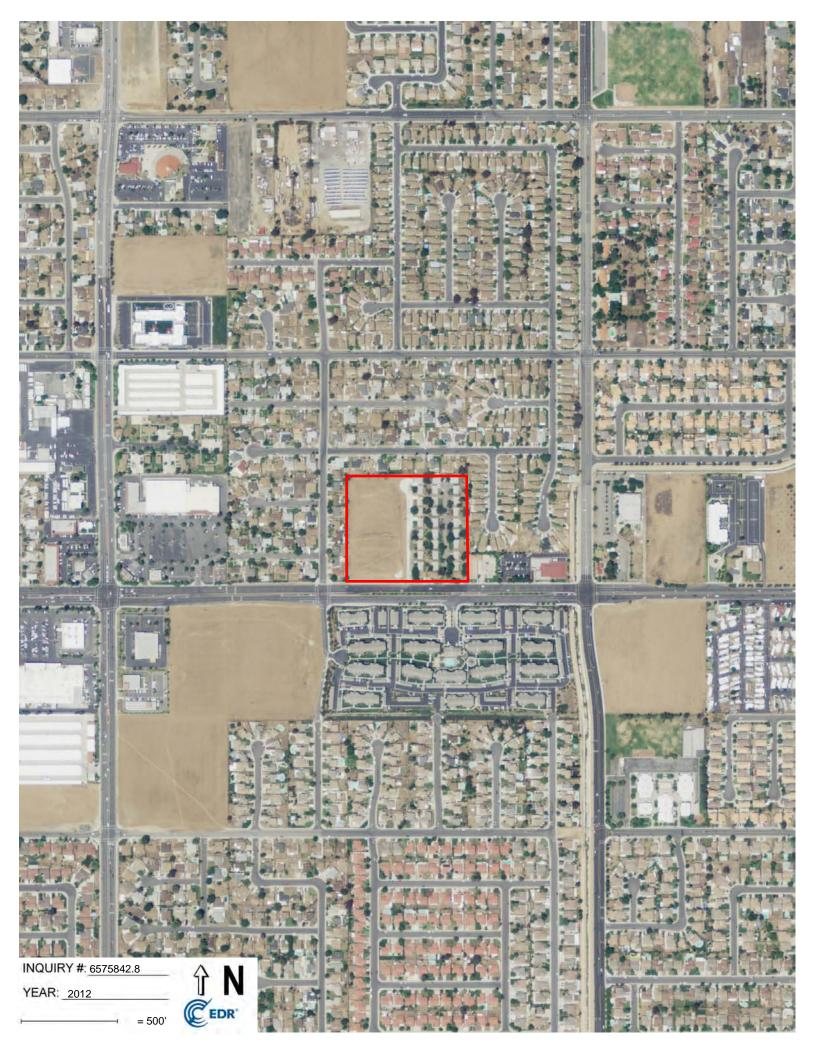
Disclaimer - Copyright and Trademark Notice

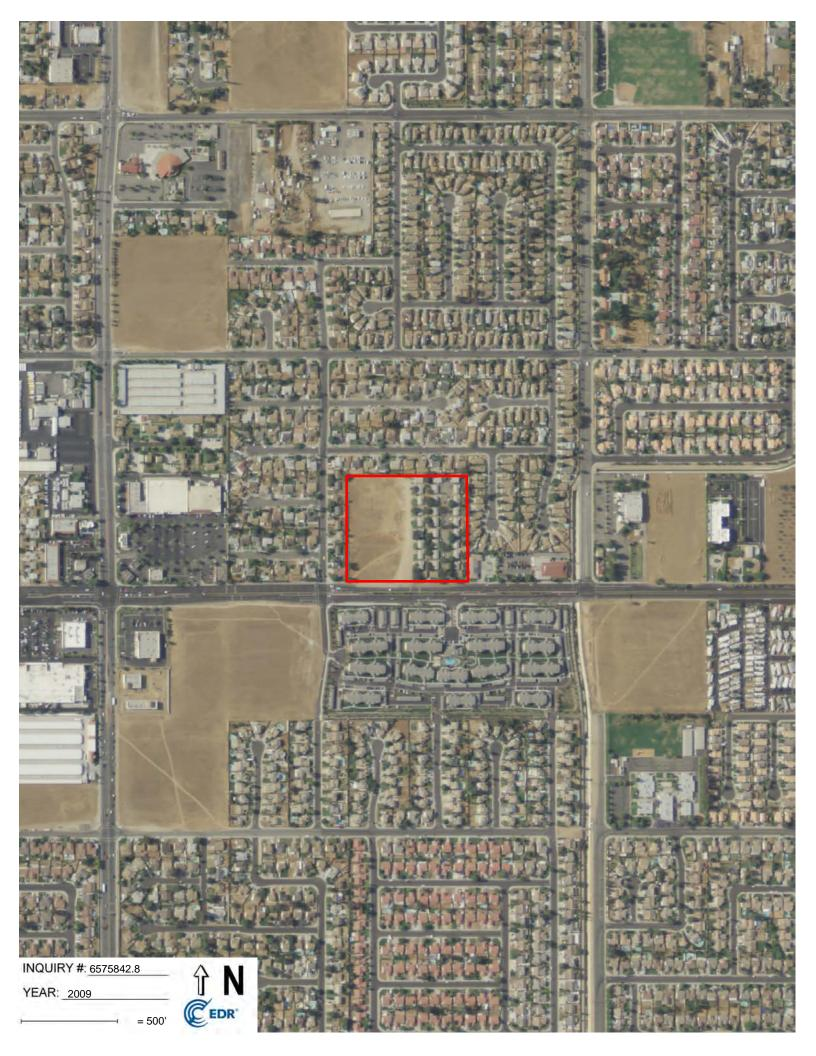
This Report contains certain information obtained from a variety of public and other sources reasonably available to Environmental Data Resources, Inc. It cannot be concluded from this Report that coverage information for the target and surrounding properties does not exist from other sources. NO WARRANTY EXPRESSED OR IMPLIED, IS MADE WHATSOEVER IN CONNECTION WITH THIS REPORT. ENVIRONMENTAL DATA RESOURCES, INC. SPECIFICALLY DISCLAIMS THE MAKING OF ANY SUCH WARRANTIES, INCLUDING WITHOUT LIMITATION, MERCHANTABILITY OR FITNESS FOR A PARTICULAR USE OR PURPOSE. ALL RISK IS ASSUMED BY THE USER. IN NO EVENT SHALL ENVIRONMENTAL DATA RESOURCES, INC. BE LIABLE TO ANYONE, WHETHER ARISING OUT OF ERRORS OR OMISSIONS, NEGLIGENCE, ACCIDENT OR ANY OTHER CAUSE, FOR ANY LOSS OF DAMAGE, INCLUDING, WITHOUT LIMITATION, SPECIAL, INCIDENTAL, CONSEQUENTIAL, OR EXEMPLARY DAMAGES. ANY LIABILITY ON THE PART OF ENVIRONMENTAL DATA RESOURCES, INC. IS STRICTLY LIMITED TO A REFUND OF THE AMOUNT PAID FOR THIS REPORT. Purchaser accepts this Report "AS IS". Any analyses, estimates, ratings, environmental risk levels or risk codes provided in this Report are provided for illustrative purposes only, and are not intended to provide, nor should they be interpreted as providing any facts regarding, or prediction or forecast of, any environmental risk for any property. Only a Phase I Environmental Site Assessment performed by an environmental professional can provide information regarding the environmental risk for any property. Additionally, the information provide in this Report is not to be construed as legal advice.

Copyright 2021 by Environmental Data Resources, Inc. All rights reserved. Reproduction in any media or format, in whole or in part, of any report or map of Environmental Data Resources, Inc., or its affiliates, is prohibited without prior written permission.

EDR and its logos (including Sanborn and Sanborn Map) are trademarks of Environmental Data Resources, Inc. or its affiliates. All other trademarks used herein are the property of their respective owners.



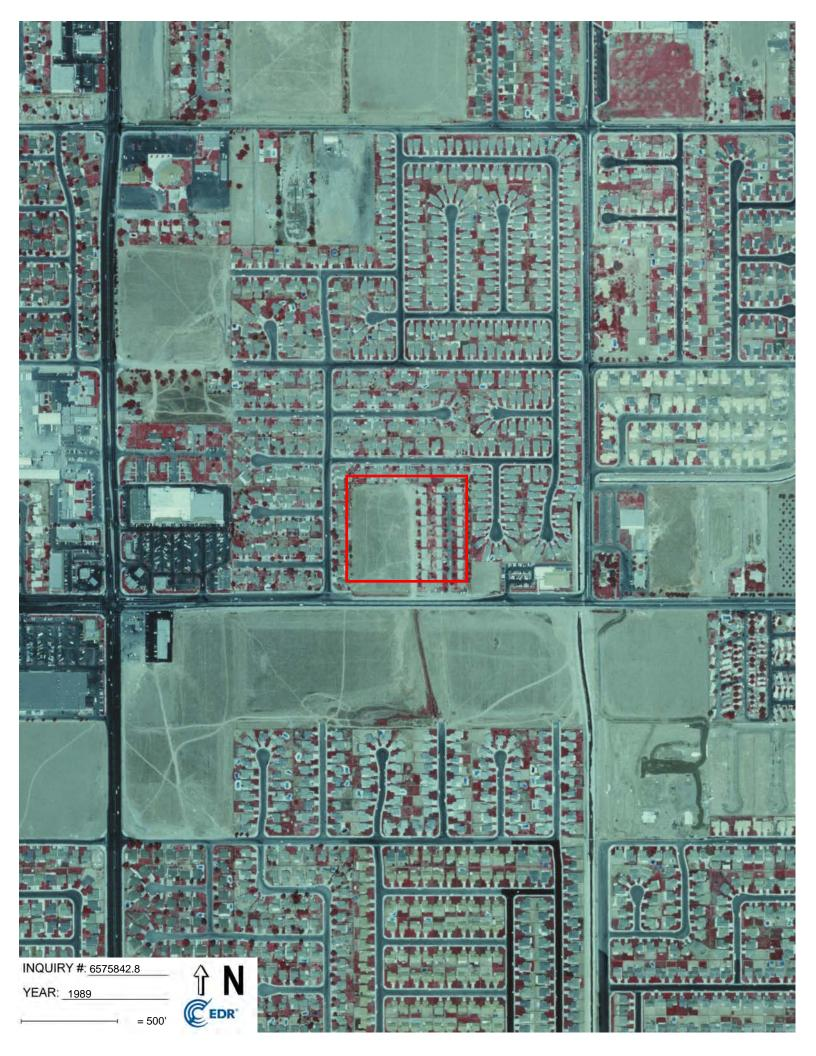














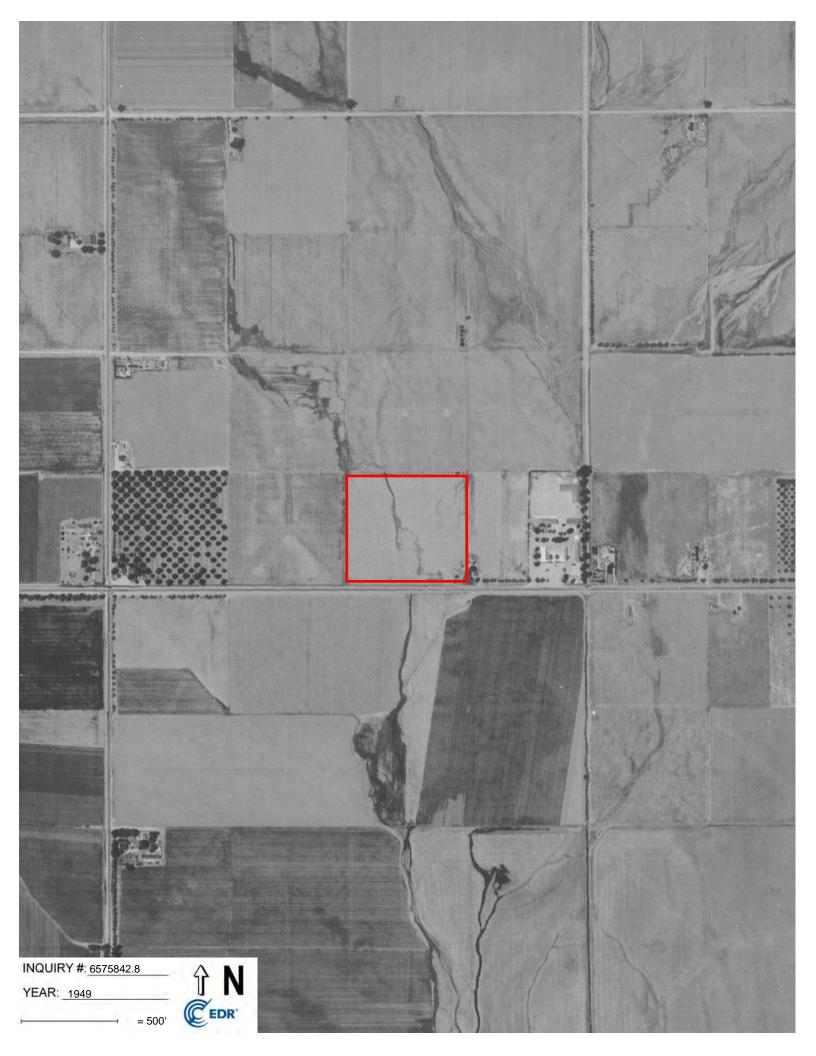














P1E-21-07-12 13989 MORENO ROSE PL MORENO VALLEY, CA 92553

Inquiry Number: 6575842.2s July 13, 2021

The EDR Radius Map[™] Report with GeoCheck[®]



6 Armstrong Road, 4th floor Shelton, CT 06484 Toll Free: 800.352.0050 www.edrnet.com

FORM-LBC-KKT

TABLE OF CONTENTS

SECTION

PAGE

Executive Summary	ES1
Overview Map	2
Detail Map	3
Map Findings Summary	4
Map Findings	9
Orphan Summary	197
Government Records Searched/Data Currency Tracking	GR-1

GEOCHECK ADDENDUM

Physical Setting Source Addendum	A-1
Physical Setting Source Summary	A-2
Physical Setting SSURGO Soil Map	A-5
Physical Setting Source Map	A-12
Physical Setting Source Map Findings	A-14
Physical Setting Source Records Searched	PSGR-1

Thank you for your business. Please contact EDR at 1-800-352-0050 with any questions or comments.

Disclaimer - Copyright and Trademark Notice

This Report contains certain information obtained from a variety of public and other sources reasonably available to Environmental Data Resources, Inc. It cannot be concluded from this Report that coverage information for the target and surrounding properties does not exist from other sources. NO WARRANTY EXPRESSED OR IMPLIED, IS MADE WHATSOEVER IN CONNECTION WITH THIS REPORT. ENVIRONMENTAL DATA RESOURCES, INC. SPECIFICALLY DISCLAIMS THE MAKING OF ANY SUCH WARRANTIES, INCLUDING WITHOUT LIMITATION, MERCHANTABILITY OR FITNESS FOR A PARTICULAR USE OR PURPOSE. ALL RISK IS ASSUMED BY THE USER. IN NO EVENT SHALL ENVIRONMENTAL DATA RESOURCES, INC. BE LIABLE TO ANYONE, WHETHER ARISING OUT OF ERRORS OR OMISSIONS, NEGLIGENCE, ACCIDENT OR ANY OTHER CAUSE, FOR ANY LOSS OF DAMAGE, INCLUDING, WITHOUT LIMITATION, SPECIAL, INCIDENTAL, CONSEQUENTIAL, OR EXEMPLARY DAMAGES. ANY LIABILITY ON THE PART OF ENVIRONMENTAL DATA RESOURCES, INC. IS STRICTLY LIMITED TO A REFUND OF THE AMOUNT PAID FOR THIS REPORT. Purchaser accepts this Report "AS IS". Any analyses, estimates, ratings, environmental risk levels or risk codes provided in this Report are provided for illustrative purposes only, and are not intended to provide, nor should they be interpreted as providing any facts regarding, or prediction or forecast of, any environmental risk for any property. Only a Phase I Environmental St Assessment performed by an environmental professional can provide information regarding the environmental risk for any property. Additionally, the information provided in this Report is not to be construed as legal advice.

Copyright 2020 by Environmental Data Resources, Inc. All rights reserved. Reproduction in any media or format, in whole or in part, of any report or map of Environmental Data Resources, Inc., or its affiliates, is prohibited without prior written permission.

EDR and its logos (including Sanborn and Sanborn Map) are trademarks of Environmental Data Resources, Inc. or its affiliates. All other trademarks used herein are the property of their respective owners.

A search of available environmental records was conducted by Environmental Data Resources, Inc (EDR). The report was designed to assist parties seeking to meet the search requirements of EPA's Standards and Practices for All Appropriate Inquiries (40 CFR Part 312), the ASTM Standard Practice for Environmental Site Assessments (E 1527-13), the ASTM Standard Practice for Environmental Site Assessments for Forestland or Rural Property (E 2247-16), the ASTM Standard Practice for Limited Environmental Due Diligence: Transaction Screen Process (E 1528-14) or custom requirements developed for the evaluation of environmental risk associated with a parcel of real estate.

TARGET PROPERTY INFORMATION

ADDRESS

13989 MORENO ROSE PL MORENO VALLEY, CA 92553

COORDINATES

Latitude (North):	33.9183270 - 33° 55' 5.97"
Longitude (West):	117.2208850 - 117° 13' 15.18"
Universal Tranverse Mercator:	Zone 11
UTM X (Meters):	479581.8
UTM Y (Meters):	3752928.0
Elevation:	1567 ft. above sea level

USGS TOPOGRAPHIC MAP ASSOCIATED WITH TARGET PROPERTY

Target Property Map: Version Date: 5641326 SUNNYMEAD, CA 2012

AERIAL PHOTOGRAPHY IN THIS REPORT

Portions of Photo from: Source:

20140603 USDA

Target Property Address: 13989 MORENO ROSE PL MORENO VALLEY, CA 92553

Click on Map ID to see full detail.

MAP	SITE NAME	ADDRESS	DATABASE ACRONYMS	RELATIVE ELEVATION	DIST (ft. & mi.) DIRECTION
ID A1	SKILLED NURSING FACI	NORTH CORNER SIDE OF	CIWQS	Higher	1 ft.
A2	SKILLED NURSING FACI	NORTH CORNER SIDE OF	NPDES, CERS	Higher	1 ft.
A3	JERELYN RIBEIRO	13974 SARAH STREET	FINDS, ECHO	Lower	1 ft.
A4	JERELYN RIBEIRO	13974 SARAH STREET	RCRA NonGen / NLR	Lower	1 ft.
5	BLUE BANNER CLEANERS	13911 ELMWOOD CT	EDR Hist Cleaner	Higher	86, 0.016, ENE
B 6	ROSS STORES INC	25070 ALESSANDRO BLV	RCRA NonGen / NLR	Higher	798, 0.151, West
B7	CVS PHARMACY #9224	25070 ALESSANDRO BLV	RCRA NonGen / NLR, FINDS, ECHO	Higher	798, 0.151, West
C8	DOLLAR TREE #05497	25050 ALESSANDRO BLV	CERS HAZ WASTE, CERS	Higher	929, 0.176, WSW
C 9	SMART & FINAL #719	25050 ALESSANDRO BLV	RCRA NonGen / NLR	Higher	929, 0.176, WSW
C10	DOLLAR TREE #05497	25050 ALESSANDRO BLV	RCRA NonGen / NLR	Higher	929, 0.176, WSW
C11	UNOCAL #6962	25025 ALESSANDRO BLV	SWEEPS UST, CA FID UST	Higher	1079, 0.204, WSW
D12	WALGREENS #5527	25011 ALESSANDRO BLV	CERS HAZ WASTE, HAZNET, HWTS	Higher	1162, 0.220, WSW
D13	WALGREENS #5527	25011 ALESSANDRO BLV	RCRA-SQG, RCRA-VSQG	Higher	1162, 0.220, WSW
C14	BEAR VALLEY CLEANERS	25030 ALLESSANGRED B	RCRA-SQG, FINDS, ECHO	Higher	1176, 0.223, WSW
E15	BEAR VALLEY CLEANERS	25030 ALLESSANDRA BL	DRYCLEANERS, HWTS	Higher	1187, 0.225, West
E16	STEPHEN S. YANG, D.D	25030 ALESSANDRO BLV	RCRA NonGen / NLR	Higher	1187, 0.225, West
E17	BEAR VALLEY CLEANERS	25030 ALESSANDRO BLV	DRYCLEANERS	Higher	1187, 0.225, West
E18	BEAR VALLEY CLEANERS	25030 ALESSANDRO BLV	DRYCLEANERS	Higher	1187, 0.225, West
E19	SALLY BEAUTY SUPPLIE	25030 ALESSANDRO BLV	RCRA NonGen / NLR	Higher	1187, 0.225, West
E20	BEAR VALLEY CLEANERS	25030 ALESSANDRO BLV	DRYCLEANERS	Higher	1187, 0.225, West
E21	BEAR VALLEY CLEANERS	25030 ALESSANDRO BLV	RCRA NonGen / NLR	Higher	1187, 0.225, West
E22	BEAR VALLEY CLEANERS	25030 ALESSANDRO BLV	DRYCLEANERS, HAZNET, HWTS	Higher	1187, 0.225, West
E23	SALLY BEAUTY SUPPLIE	25030 ALESSANDRO BLV	CERS HAZ WASTE, EMI, HAZNET, CERS, HWTS	Higher	1187, 0.225, West
C24	MORENO VALLEY UNION	25020 ALESSANDRO BLV	RCRA NonGen / NLR	Higher	1187, 0.225, West
C25	MORENO VALLEY 76 #69	25020 ALESSANDRO BLV	UST	Higher	1187, 0.225, West
C26	MORENO VALLEY UNION,	25020 ALESSANDRO BLV	CERS HAZ WASTE, CERS TANKS, CERS	Higher	1187, 0.225, West
C27	TOSCO / 76 STATION #	25020 ALESSANDRO BLV	LUST, Cortese, CERS	Higher	1187, 0.225, West
C28	TOSCO/ 76 STATION #6	25020	LUST, HIST CORTESE	Higher	1187, 0.225, West
29	MORENO VALLEY REGION	NEC PERRIS BOULEVARD	ENVIROSTOR, SCH	Higher	1301, 0.246, NW
F30	ARCO #5208	24994 ALESSANDRO BLV	LUST, CA FID UST, CERS	Higher	1477, 0.280, West
F31	ARCO #5208	24994 ALESSANDRO BOU	LUST, Cortese	Higher	1477, 0.280, West
G32	SUNNYMEAD DISTRICT M	25241 COTTONWOOD	LUST, HIST CORTESE, CERS	Higher	1961, 0.371, North
G33	SUNNYMEAD DISTRICT M	25241 COTTONWOOD AVE	LUST, Cortese	Higher	1961, 0.371, North
34	PROPOSED ALESSANDRO	ALESSANDRO BOULEVARD	ENVIROSTOR, SCH	Higher	2025, 0.384, East
35	ECOGEN RECYCLING CEN	24875 ALESSANDRO BLV	SWRCY	Higher	2105, 0.399, WSW
36	BAY AVENUE ELEMENTAR	24801 BAY AVENUE	ENVIROSTOR, SCH, CERS	Higher	2401, 0.455, WNW
37	CHAPARRAL ELEMENTARY	24850 DELPHINIUM AVE	ENVIROSTOR, SCH	Lower	4587, 0.869, SSW
38	PROPOSED ALTERNATIVE	SEC CACTUS AVENUE AN	ENVIROSTOR, SCH	Lower	4738, 0.897, SW
39	BADGER SPRINGS MIDDL	24750 DELPHINIUM AVE	ENVIROSTOR, SCH, NPDES, CERS	Lower	4829, 0.915, SW

TARGET PROPERTY SEARCH RESULTS

The target property was not listed in any of the databases searched by EDR.

DATABASES WITH NO MAPPED SITES

No mapped sites were found in EDR's search of available ("reasonably ascertainable ") government records either on the target property or within the search radius around the target property for the following databases:

STANDARD ENVIRONMENTAL RECORDS

Federal NPL site list

NPL	National Priority List
	Proposed National Priority List Sites
NPL LIENS	Federal Superfund Liens

Federal Delisted NPL site list

Delisted NPL_____ National Priority List Deletions

Federal CERCLIS list

FEDERAL FACILITY______ Federal Facility Site Information listing SEMS______ Superfund Enterprise Management System

Federal CERCLIS NFRAP site list

SEMS-ARCHIVE...... Superfund Enterprise Management System Archive

Federal RCRA CORRACTS facilities list

CORRACTS..... Corrective Action Report

Federal RCRA non-CORRACTS TSD facilities list

RCRA-TSDF..... RCRA - Treatment, Storage and Disposal

Federal RCRA generators list

RCRA-LQG_____ RCRA - Large Quantity Generators

Federal institutional controls / engineering controls registries

LUCIS______Land Use Control Information System US ENG CONTROLS______Engineering Controls Sites List US INST CONTROLS______Institutional Controls Sites List

Federal ERNS list

ERNS..... Emergency Response Notification System

State- and tribal - equivalent NPL

RESPONSE..... State Response Sites

State and tribal landfill and/or solid waste disposal site lists

SWF/LF..... Solid Waste Information System

State and tribal leaking storage tank lists

INDIAN LUST...... Leaking Underground Storage Tanks on Indian Land CPS-SLIC...... Statewide SLIC Cases

State and tribal registered storage tank lists

FEMA UST	Underground Storage Tank Listing
AST	Aboveground Petroleum Storage Tank Facilities
INDIAN UST	Underground Storage Tanks on Indian Land

State and tribal voluntary cleanup sites

INDIAN VCP	Voluntary Cleanup Priority Listing
VCP	Voluntary Cleanup Program Properties

State and tribal Brownfields sites

BROWNFIELDS..... Considered Brownfieds Sites Listing

ADDITIONAL ENVIRONMENTAL RECORDS

Local Brownfield lists

US BROWNFIELDS..... A Listing of Brownfields Sites

Local Lists of Landfill / Solid Waste Disposal Sites

WMUDS/SWAT	Waste Management Unit Database
HAULERS	Registered Waste Tire Haulers Listing
INDIAN ODI	Report on the Status of Open Dumps on Indian Lands
ODI	Open Dump Inventory
DEBRIS REGION 9	Torres Martinez Reservation Illegal Dump Site Locations
IHS OPEN DUMPS	Open Dumps on Indian Land

Local Lists of Hazardous waste / Contaminated Sites

US HIST CDL	Delisted National Clandestine Laboratory Register
HIST Cal-Sites	Historical Calsites Database
CDL	Clandestine Drug Labs
Toxic Pits	Toxic Pits Cleanup Act Sites
US CDL	National Clandestine Laboratory Register
PFAS	PFAS Contamination Site Location Listing

Local Lists of Registered Storage Tanks

HIST UST Hazardous Substance Storage Container Database

Local Land Records

LIENS	Environmental Liens Listing
LIENS 2	
DEED	Deed Restriction Listing

Records of Emergency Release Reports

HMIRS	Hazardous Materials Information Reporting System
CHMIRS	California Hazardous Material Incident Report System
LDS	Land Disposal Sites Listing
MCS	Military Cleanup Sites Listing
	SPILLS 90 data from FirstSearch

Other Ascertainable Records

DOD. SCRD DRYCLEANERS. US FIN ASSUR. EPA WATCH LIST. 2020 COR ACTION. TSCA. TRIS. SSTS. ROD. RMP. RAATS. PRP. PADS. ICIS. FTTS. MLTS. COAL ASH DOE. COAL ASH DOE. COAL ASH DOE. COAL ASH EPA. PCB TRANSFORMER. RADINFO. HIST FTTS. DOT OPS. CONSENT. INDIAN RESERV. FUSRAP. UMTRA. LEAD SMELTERS. US AIRS. US MINES. ABANDONED MINES. UXO. DOCKET HWC. FUELS PROGRAM. CA BOND EXP. PLAN. CUPA Listings.	. 2020 Corrective Action Program List Toxic Substances Control Act Toxic Chemical Release Inventory System Section 7 Tracking Systems Records Of Decision Risk Management Plans RCRA Administrative Action Tracking System Potentially Responsible Parties PCB Activity Database System Integrated Compliance Information System Integrated Compliance Information System Integrated Compliance Information System Integrated Compliance Information System Steam-Electric Plant Operation Data Coal Combustion Residues Surface Impoundments List PCB Transformer Registration Database Radiation Information Database FIFRA/TSCA Tracking System Administrative Case Listing Incident and Accident Data Superfund (CERCLA) Consent Decrees Indian Reservations Formerly Utilized Sites Remedial Action Program Uranium Mill Tailings Sites Lead Smelter Sites Aerometric Information Retrieval System Facility Subsystem Mines Master Index File Abandoned Mines Unexploded Ordnance Sites Hazardous Waste Compliance Docket Listing EPA Fuels Program Registered Listing EPA Fuels Program Registered Listing EPA Fuels Program Registered Listing EPA Fuels Program Registered Listing EDA Fuels Program Registered Listing EDA Fuels Program Registered Listing EDA Fuels Program Registered Listing Bond Expenditure Plan CUPA Resources List
EMI.	

HAZNET ICE	 Financial Assurance Information Listing Facility and Manifest Data ICE EnviroStor Permitted Facilities Listing Registered Hazardous Waste Transporter Database Mines Site Location Listing Medical Waste Management Program Listing Pesticide Regulation Licenses Listing Certified Processors Database Proposition 65 Records UIC Listing UIC GEO (GEOTRACKER) Oil Wastewater Pits Listing Waste Discharge System Well Investigation Program Case List MILITARY PRIV SITES (GEOTRACKER) PROJECT (GEOTRACKER) Waste Discharge Requirements Listing NON-CASE INFO (GEOTRACKER) OTHER OIL & GAS (GEOTRACKER) PROD WATER PONDS (GEOTRACKER)
OTHER OIL GAS	OTHER OIL & GAS (GEOTRACKER)
PROD WATER PONDS	PROD WATER PONDS (GEOTRACKER)
SAMPLING POINT	SAMPLING POINT (GEOTRACKER)
WELL STIM PROJ	Well Stimulation Project (GEOTRACKER)
HWTS	Hazardous Waste Tracking System
MINES MRDS	Mineral Resources Data System

EDR HIGH RISK HISTORICAL RECORDS

EDR Exclusive Records

EDR MGP.....EDR Proprietary Manufactured Gas Plants EDR Hist Auto.....EDR Exclusive Historical Auto Stations

EDR RECOVERED GOVERNMENT ARCHIVES

Exclusive Recovered Govt. Archives

RGA LF	Recovered Government Archive Solid Waste Facilities List
RGA LUST	Recovered Government Archive Leaking Underground Storage Tank

SURROUNDING SITES: SEARCH RESULTS

Surrounding sites were identified in the following databases.

Elevations have been determined from the USGS Digital Elevation Model and should be evaluated on a relative (not an absolute) basis. Relative elevation information between sites of close proximity should be field verified. Sites with an elevation equal to or higher than the target property have been differentiated below from sites with an elevation lower than the target property. Page numbers and map identification numbers refer to the EDR Radius Map report where detailed data on individual sites can be reviewed.

Sites listed in *bold italics* are in multiple databases.

Unmappable (orphan) sites are not considered in the foregoing analysis.

STANDARD ENVIRONMENTAL RECORDS

Federal RCRA generators list

RCRA-SQG: RCRAInfo is EPA's comprehensive information system, providing access to data supporting the Resource Conservation and Recovery Act (RCRA) of 1976 and the Hazardous and Solid Waste Amendments (HSWA) of 1984. The database includes selective information on sites which generate, transport, store, treat and/or dispose of hazardous waste as defined by the Resource Conservation and Recovery Act (RCRA). Small quantity generators (SQGs) generate between 100 kg and 1,000 kg of hazardous waste per month.

A review of the RCRA-SQG list, as provided by EDR, and dated 03/22/2021 has revealed that there are 2 RCRA-SQG sites within approximately 0.25 miles of the target property.

Equal/Higher Elevation	Address	Direction / Distance	Map ID	Page
WALGREENS #5527 EPA ID:: CAL000323524	25011 ALESSANDRO BLV	WSW 1/8 - 1/4 (0.220 mi.)	D13	83
BEAR VALLEY CLEANERS EPA ID:: CAD983582479	25030 ALLESSANGRED B	WSW 1/8 - 1/4 (0.223 mi.)	C14	99

RCRA-VSQG: RCRAInfo is EPA's comprehensive information system, providing access to data supporting the Resource Conservation and Recovery Act (RCRA) of 1976 and the Hazardous and Solid Waste Amendments (HSWA) of 1984. The database includes selective information on sites which generate, transport, store, treat and/or dispose of hazardous waste as defined by the Resource Conservation and Recovery Act (RCRA). Very small quantity generators (VSQGs) generate less than 100 kg of hazardous waste, or less than 1 kg of acutely hazardous waste per month.

A review of the RCRA-VSQG list, as provided by EDR, and dated 03/22/2021 has revealed that there is 1 RCRA-VSQG site within approximately 0.25 miles of the target property.

Equal/Higher Elevation	Address	Direction / Distance	Map ID	Page
WALGREENS #5527	25011 ALESSANDRO BLV	WSW 1/8 - 1/4 (0.220 mi.)	D13	83
EPA ID:: CAL000323524				

State- and tribal - equivalent CERCLIS

ENVIROSTOR: The Department of Toxic Substances Control's (DTSC's) Site Mitigation and Brownfields Reuse Program's (SMBRP's) EnviroStor database identifes sites that have known contamination or sites for which there may be reasons to investigate further. The database includes the following site types: Federal Superfund sites (National Priorities List (NPL)); State Response, including Military Facilities and State Superfund; Voluntary Cleanup; and School sites. EnviroStor provides similar information to the information that was available in CalSites, and provides additional site information, including, but not limited to, identification of formerly-contaminated properties that have been released for reuse, properties where environmental deed restrictions have been recorded to prevent inappropriate land uses, and risk characterization information that is used to assess potential impacts to public health and the environment at contaminated sites.

A review of the ENVIROSTOR list, as provided by EDR, and dated 04/23/2021 has revealed that there are 6 ENVIROSTOR sites within approximately 1 mile of the target property.

Equal/Higher Elevation	Address	Direction / Distance	Map ID	Page
MORENO VALLEY REGION Facility Id: 60000502 Status: No Further Action	NEC PERRIS BOULEVARD	NW 1/8 - 1/4 (0.246 mi.)	29	169
PROPOSED ALESSANDRO Facility Id: 60000944 Status: No Further Action	ALESSANDRO BOULEVARD	E 1/4 - 1/2 (0.384 mi.)	34	181
BAY AVENUE ELEMENTAR Facility Id: 33820010 Status: No Further Action	24801 BAY AVENUE	WNW 1/4 - 1/2 (0.455 mi.)	36	184
Lower Elevation	Address	Direction / Distance	Map ID	Page
CHAPARRAL ELEMENTARY Facility Id: 33010055 Status: No Action Required	24850 DELPHINIUM AVE	SSW 1/2 - 1 (0.869 mi.)	37	187
PROPOSED ALTERNATIVE Facility Id: 60000563 Status: No Further Action	SEC CACTUS AVENUE AN	SW 1/2 - 1 (0.897 mi.)	38	190
BADGER SPRINGS MIDDL Facility Id: 60000826 Status: No Further Action	24750 DELPHINIUM AVE	SW 1/2 - 1 (0.915 mi.)	39	193

State and tribal leaking storage tank lists

LUST: Leaking Underground Storage Tank (LUST) Sites included in GeoTracker. GeoTracker is the Water Boards data management system for sites that impact, or have the potential to impact, water quality in California, with emphasis on groundwater.

A review of the LUST list, as provided by EDR, has revealed that there are 6 LUST sites within approximately 0.5 miles of the target property.

Equal/Higher Elevation	Address	Direction / Distance	Map ID	Page
<i>TOSCO / 76 STATION #</i> Database: RIVERSIDE CO. LUST, Data Database: LUST, Date of Government V Status: Completed - Case Closed Facility Status: 9 Facility Id: 980609 Facility Id: 200622573 Global Id: T0606504503 Global Id: T0606500535		W 1/8 - 1/4 (0.225 mi.) 21	C27	158
TOSCO/ 76 STATION #6 Database: LUST REG 8, Date of Gover Facility Status: Preliminary site assess Global ID: T0606500535		W 1/8 - 1/4 (0.225 mi.)	C28	168
ARCO #5208 Database: RIVERSIDE CO. LUST, Data Database: LUST, Date of Government		W 1/4 - 1/2 (0.280 mi.) 21	F30	172

Status: Completed - Case Closed Facility Status: 9 Facility Id: 200218405 Global Id: T0606562779				
ARCO #5208 Database: LUST REG 8, Date of Governi Facility Status: Preliminary site assessme Global ID: T0606562779		W 1/4 - 1/2 (0.280 mi.)	F31	176
SUNNYMEAD DISTRICT M Database: LUST, Date of Government Ve Status: Completed - Case Closed Global Id: T0606500098	25241 COTTONWOOD ersion: 03/08/2021	N 1/4 - 1/2 (0.371 mi.)	G32	177
SUNNYMEAD DISTRICT M Database: LUST REG 8, Date of Govern Facility Status: Case Closed Global ID: T0606500098	25241 COTTONWOOD AVE ment Version: 02/14/2005	N 1/4 - 1/2 (0.371 mi.)	G33	179

State and tribal registered storage tank lists

UST: The Underground Storage Tank database contains registered USTs. USTs are regulated under Subtitle I of the Resource Conservation and Recovery Act (RCRA). The data come from the State Water Resources Control Board's Hazardous Substance Storage Container Database.

A review of the UST list, as provided by EDR, has revealed that there is 1 UST site within approximately 0.25 miles of the target property.

Equal/Higher Elevation	Address	Direction / Distance	Map ID	Page
MORENO VALLEY 76 #69 Database: RIVERSIDE CO. UST, I Database: UST, Date of Governme Facility Id: FA0027744 Facility Id: 530	25020 ALESSANDRO BLV Date of Government Version: 01/13/202 ent Version: 03/08/2021	W 1/8 - 1/4 (0.225 mi.) 1	C25	141

ADDITIONAL ENVIRONMENTAL RECORDS

Local Lists of Landfill / Solid Waste Disposal Sites

SWRCY: A listing of recycling facilities in California.

A review of the SWRCY list, as provided by EDR, and dated 03/09/2021 has revealed that there is 1 SWRCY site within approximately 0.5 miles of the target property.

Equal/Higher Elevation	Address	Direction / Distance	Map ID	Page
ECOGEN RECYCLING CEN Cert Id: RC247933.001	24875 ALESSANDRO BLV	WSW 1/4 - 1/2 (0.399 mi.)	35	183

Local Lists of Hazardous waste / Contaminated Sites

SCH: This category contains proposed and existing school sites that are being evaluated by DTSC for possible hazardous materials contamination. In some cases, these properties may be listed in the CalSites category. depending on the level of threat to public health and safety or the. environment they pose.

A review of the SCH list, as provided by EDR, and dated 04/23/2021 has revealed that there is 1 SCH site within approximately 0.25 miles of the target property.

Equal/Higher Elevation	Address	Direction / Distance	Map ID	Page
MORENO VALLEY REGION Facility Id: 60000502 Status: No Further Action	NEC PERRIS BOULEVARD	NW 1/8 - 1/4 (0.246 mi.)	29	169

CERS HAZ WASTE: List of sites in the California Environmental Protection Agency (CalEPA) Regulated Site Portal which fall under the Hazardous Chemical Management, Hazardous Waste Onsite Treatment, Household Hazardous Waste Collection, Hazardous Waste Generator, and RCRA LQ HW Generator programs.

A review of the CERS HAZ WASTE list, as provided by EDR, and dated 04/19/2021 has revealed that there are 4 CERS HAZ WASTE sites within approximately 0.25 miles of the target property.

Equal/Higher Elevation	Address	Direction / Distance	Map ID	Page
DOLLAR TREE #05497	25050 ALESSANDRO BLV	WSW 1/8 - 1/4 (0.176 mi.)	C8	25
WALGREENS #5527	25011 ALESSANDRO BLV	WSW 1/8 - 1/4 (0.220 mi.)	D12	38
SALLY BEAUTY SUPPLIE	25030 ALESSANDRO BLV	W 1/8 - 1/4 (0.225 mi.)	E23	124
MORENO VALLEY UNION,	25020 ALESSANDRO BLV	W 1/8 - 1/4 (0.225 mi.)	C26	142

Local Lists of Registered Storage Tanks

SWEEPS UST: Statewide Environmental Evaluation and Planning System. This underground storage tank listing was updated and maintained by a company contacted by the SWRCB in the early 1990's. The listing is no longer updated or maintained. The local agency is the contact for more information on a site on the SWEEPS list.

A review of the SWEEPS UST list, as provided by EDR, and dated 06/01/1994 has revealed that there is 1 SWEEPS UST site within approximately 0.25 miles of the target property.

Equal/Higher Elevation	Address	Direction / Distance	Map ID	Page
UNOCAL #6962	25025 ALESSANDRO BLV	WSW 1/8 - 1/4 (0.204 mi.)	C11	37
Status: A				
Tank Status: A				
Comp Number: 13580				

CERS TANKS: List of sites in the California Environmental Protection Agency (CalEPA) Regulated Site Portal which fall under the Aboveground Petroleum Storage and Underground Storage Tank regulatory programs.

A review of the CERS TANKS list, as provided by EDR, and dated 04/19/2021 has revealed that there is 1 CERS TANKS site within approximately 0.25 miles of the target property.

Equal/Higher Elevation	Address	Direction / Distance	Map ID	Page
MORENO VALLEY UNION,	25020 ALESSANDRO BLV	W 1/8 - 1/4 (0.225 mi.)	C26	142

CA FID UST: The Facility Inventory Database contains active and inactive underground storage tank locations. The source is the State Water Resource Control Board.

A review of the CA FID UST list, as provided by EDR, and dated 10/31/1994 has revealed that there is 1 CA FID UST site within approximately 0.25 miles of the target property.

Equal/Higher Elevation	Address	Direction / Distance	Map ID	Page
UNOCAL #6962 Facility Id: 33006891 Status: A	25025 ALESSANDRO BLV	WSW 1/8 - 1/4 (0.204 mi.)	C11	37

Other Ascertainable Records

RCRA NonGen / NLR: RCRAInfo is EPA's comprehensive information system, providing access to data supporting the Resource Conservation and Recovery Act (RCRA) of 1976 and the Hazardous and Solid Waste Amendments (HSWA) of 1984. The database includes selective information on sites which generate, transport, store, treat and/or dispose of hazardous waste as defined by the Resource Conservation and Recovery Act (RCRA). Non-Generators do not presently generate hazardous waste.

A review of the RCRA NonGen / NLR list, as provided by EDR, and dated 03/22/2021 has revealed that there are 9 RCRA NonGen / NLR sites within approximately 0.25 miles of the target property.

Equal/Higher Elevation	Address	Direction / Distance	Map ID	Page
ROSS STORES INC EPA ID:: CAC003052701	25070 ALESSANDRO BLV	W 1/8 - 1/4 (0.151 mi.)	B6	14
CVS PHARMACY #9224 EPA ID:: CAR000235374	25070 ALESSANDRO BLV	W 1/8 - 1/4 (0.151 mi.)	B7	17
SMART & FINAL #719 EPA ID:: CAL000407963	25050 ALESSANDRO BLV	WSW 1/8 - 1/4 (0.176 mi.)	C9	32
DOLLAR TREE #05497 EPA ID:: CAL000394439	25050 ALESSANDRO BLV	WSW 1/8 - 1/4 (0.176 mi.)	C10	34
STEPHEN S. YANG, D.D EPA ID:: CAL000098606	25030 ALESSANDRO BLV	W 1/8 - 1/4 (0.225 mi.)	E16	103
SALLY BEAUTY SUPPLIE EPA ID:: CAL000411845	25030 ALESSANDRO BLV	W 1/8 - 1/4 (0.225 mi.)	E19	107
BEAR VALLEY CLEANERS EPA ID:: CAL000287998	25030 ALESSANDRO BLV	W 1/8 - 1/4 (0.225 mi.)	E21	110
MORENO VALLEY UNION EPA ID:: CAL000182930	25020 ALESSANDRO BLV	W 1/8 - 1/4 (0.225 mi.)	C24	139
Lower Elevation	Address	Direction / Distance	Map ID	Page
JERELYN RIBEIRO	13974 SARAH STREET	0 - 1/8 (0.000 mi.)	A4	12

FINDS: The Facility Index System contains both facility information and "pointers" to other sources of information that contain more detail. These include: RCRIS; Permit Compliance System (PCS); Aerometric Information Retrieval System (AIRS); FATES (FIFRA [Federal Insecticide Fungicide Rodenticide Act] and TSCA Enforcement System, FTTS [FIFRA/TSCA Tracking System]; CERCLIS; DOCKET (Enforcement Docket used to manage and track information on civil judicial enforcement cases for all environmental statutes); Federal Underground Injection Control (FURS); Federal Reporting Data System (FRDS); Surface Impoundments (SIA); TSCA Chemicals in Commerce Information System (CICS); PADS; RCRA-J (medical waste transporters/disposers); TRIS; and TSCA. The source of this database is the U.S. EPA/NTIS.

A review of the FINDS list, as provided by EDR, and dated 02/03/2021 has revealed that there is 1 FINDS site within approximately 0.001 miles of the target property.

Lower Elevation	Address	Direction / Distance	Map ID	Page
JERELYN RIBEIRO	13974 SARAH STREET	0 - 1/8 (0.000 mi.)	A3	11

ECHO: ECHO provides integrated compliance and enforcement information for about 800,000 regulated facilities nationwide.

A review of the ECHO list, as provided by EDR, and dated 04/04/2021 has revealed that there is 1 ECHO site within approximately 0.001 miles of the target property.

Lower Elevation	Address	Direction / Distance	Map ID	Page
JERELYN RIBEIRO	13974 SARAH STREET	0 - 1/8 (0.000 mi.)	A3	11
Registry ID: 110070856562				

Cortese: The sites for the list are designated by the State Water Resource Control Board (LUST), the Integrated Waste Board (SWF/LS), and the Department of Toxic Substances Control (Cal-Sites).

A review of the Cortese list, as provided by EDR, and dated 03/22/2021 has revealed that there are 3 Cortese sites within approximately 0.5 miles of the target property.

Equal/Higher Elevation	Address	Direction / Distance	Map ID	Page
TOSCO / 76 STATION # Cleanup Status: COMPLETED - CASE C	25020 ALESSANDRO BLV SLOSED	W 1/8 - 1/4 (0.225 mi.)	C27	158
ARCO #5208 Cleanup Status: COMPLETED - CASE C	24994 ALESSANDRO BOU CLOSED	W 1/4 - 1/2 (0.280 mi.)	F31	176
SUNNYMEAD DISTRICT M Cleanup Status: COMPLETED - CASE C	25241 COTTONWOOD AVE CLOSED	N 1/4 - 1/2 (0.371 mi.)	G33	179

DRYCLEANERS: A list of drycleaner related facilities that have EPA ID numbers. These are facilities with certain SIC codes: power laundries, family and commercial; garment pressing and cleaners' agents; linen supply; coin-operated laundries and cleaning; drycleaning plants except rugs; carpet and upholster cleaning; industrial launderers; laundry and garment services.

A review of the DRYCLEANERS list, as provided by EDR, has revealed that there are 5 DRYCLEANERS sites within approximately 0.25 miles of the target property.

Equal/Higher Elevation	Address	Direction / Distance	Map ID	Page
BEAR VALLEY CLEANERS	25030 ALLESSANDRA BL	W 1/8 - 1/4 (0.225 mi.)	E15	102
Database: DRYCLEANERS, Date	of Government Version: 03/01/2021			

EPA Id: CAL000045514				
BEAR VALLEY CLEANERS Database: DRYCLEAN SOUTH COAST	25030 ALESSANDRO BLV , Date of Government Version: 02	W 1/8 - 1/4 (0.225 mi.) /23/2021	E17	106
BEAR VALLEY CLEANERS Database: DRYCLEAN SOUTH COAST	25030 ALESSANDRO BLV , Date of Government Version: 02		E18	106
BEAR VALLEY CLEANERS Database: DRYCLEAN SOUTH COAST	25030 ALESSANDRO BLV , Date of Government Version: 02		E20	109
BEAR VALLEY CLEANERS Database: DRYCLEAN SOUTH COAST	25030 ALESSANDRO BLV , Date of Government Version: 02	W 1/8 - 1/4 (0.225 mi.) /23/2021	E22	113

HIST CORTESE: The sites for the list are designated by the State Water Resource Control Board [LUST], the Integrated Waste Board [SWF/LS], and the Department of Toxic Substances Control [CALSITES]. This listing is no longer updated by the state agency.

A review of the HIST CORTESE list, as provided by EDR, and dated 04/01/2001 has revealed that there are 2 HIST CORTESE sites within approximately 0.5 miles of the target property.

Equal/Higher Elevation	Address	Direction / Distance	Map ID	Page
<i>TOSCO/ 76 STATION #6</i> Reg Id: 083303232T	25020	W 1/8 - 1/4 (0.225 mi.)	C28	168
SUNNYMEAD DISTRICT M Reg Id: 083300979T	25241 COTTONWOOD	N 1/4 - 1/2 (0.371 mi.)	G32	177

NPDES: A listing of NPDES permits, including stormwater.

A review of the NPDES list, as provided by EDR, and dated 02/08/2021 has revealed that there is 1 NPDES site within approximately 0.001 miles of the target property.

Equal/Higher Elevation	Address	Direction / Distance	Map ID	Page
SKILLED NURSING FACI Facility Status: Terminated	NORTH CORNER SIDE OF	0 - 1/8 (0.000 mi.)	A2	9

CIWQS: The California Integrated Water Quality System (CIWQS) is a computer system used by the State and Regional Water Quality Control Boards to track information about places of environmental interest, manage permits and other orders, track inspections, and manage violations and enforcement activities.

A review of the CIWQS list, as provided by EDR, and dated 11/30/2020 has revealed that there is 1 CIWQS site within approximately 0.001 miles of the target property.

Equal/Higher Elevation	Address	Direction / Distance	Map ID	Page
SKILLED NURSING FACI	NORTH CORNER SIDE OF	0 - 1/8 (0.000 mi.)	A1	9

CERS: The CalEPA Regulated Site Portal database combines data about environmentally regulated sites and facilities in California into a single database. It combines data from a variety of state and federal databases, and provides an overview of regulated activities across the spectrum of environmental programs for any given location in California. These activities include hazardous materials and waste, state and federal cleanups, impacted ground and surface waters, and toxic materials

A review of the CERS list, as provided by EDR, and dated 04/19/2021 has revealed that there is 1 CERS site within approximately 0.001 miles of the target property.

Equal/Higher Elevation	Address	Direction / Distance	Map ID	Page
SKILLED NURSING FACI	NORTH CORNER SIDE OF	0 - 1/8 (0.000 mi.)	A2	9

EDR HIGH RISK HISTORICAL RECORDS

EDR Exclusive Records

EDR Hist Cleaner: EDR has searched selected national collections of business directories and has collected listings of potential dry cleaner sites that were available to EDR researchers. EDR's review was limited to those categories of sources that might, in EDR's opinion, include dry cleaning establishments. The categories reviewed included, but were not limited to dry cleaners, cleaners, laundry, laundromat, cleaning/laundry, wash & dry etc. This database falls within a category of information EDR classifies as "High Risk Historical Records", or HRHR. EDR's HRHR effort presents unique and sometimes proprietary data about past sites and operations that typically create environmental concerns, but may not show up in current government records searches.

A review of the EDR Hist Cleaner list, as provided by EDR, has revealed that there is 1 EDR Hist Cleaner site within approximately 0.125 miles of the target property.

Equal/Higher Elevation	Address	Direction / Distance	Map ID	Page
BLUE BANNER CLEANERS	13911 ELMWOOD CT	ENE 0 - 1/8 (0.016 mi.)	5	14

Due to poor or inadequate address information, the following sites were not mapped. Count: 3 records.

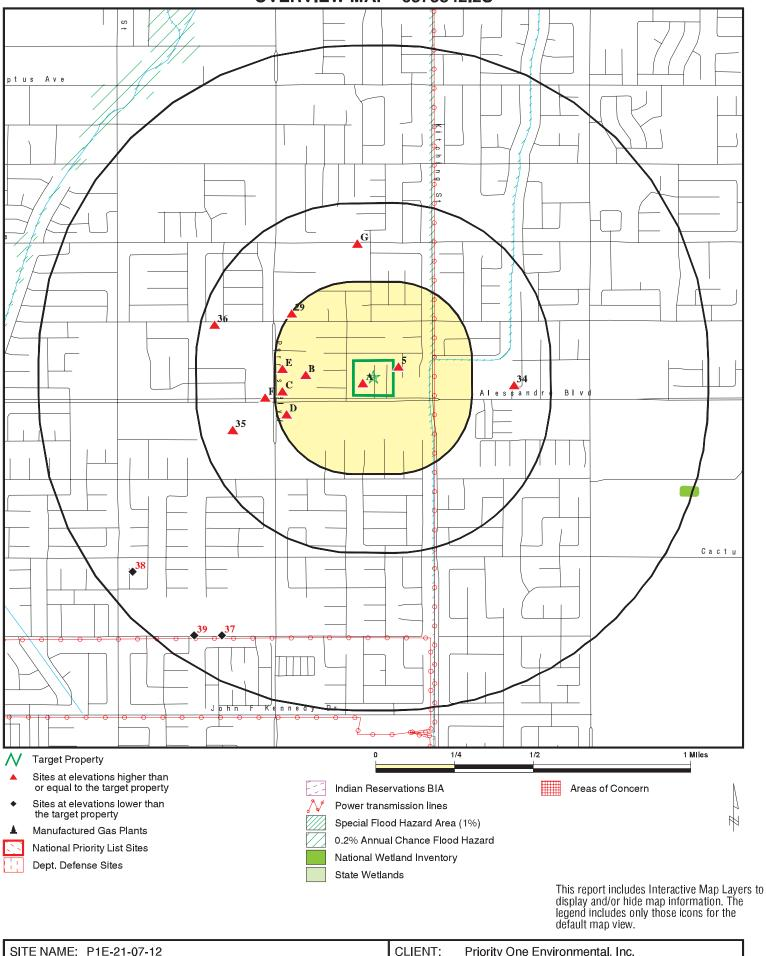
Site Name

Database(s)

ALESSANDRO PROPERTIES

CDL CDL ENVIROSTOR, VCP

OVERVIEW MAP - 6575842.2S

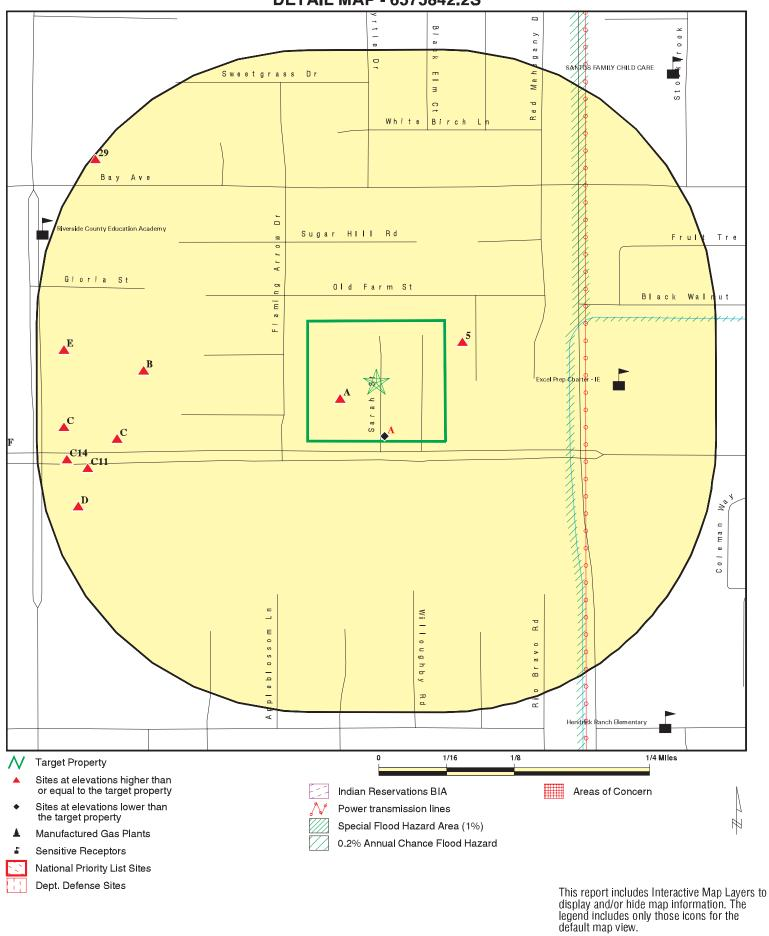


011 - 10 01 -	
ADDRESS:	13989 MORENO ROSE PL
	MORENO VALLEY CA 92553
LAT/LONG:	33.918327 / 117.220885

CLIENT: Priority One Environmental, Inc. CONTACT: Paul Robinson INQUIRY #: 6575842.2s DATE: July 13, 2021 7:17 pm

Copyright © 2021 EDR, Inc. © 2015 TomTom Rel. 2015.

DETAIL MAP - 6575842.2S



Database	Search Distance (Miles)	Target Property	< 1/8	1/8 - 1/4	1/4 - 1/2	1/2 - 1	> 1	Total Plotted
STANDARD ENVIRONMEN	TAL RECORDS							
Federal NPL site list								
NPL Proposed NPL NPL LIENS	1.000 1.000 1.000		0 0 0	0 0 0	0 0 0	0 0 0	NR NR NR	0 0 0
Federal Delisted NPL sit	te list							
Delisted NPL	1.000		0	0	0	0	NR	0
Federal CERCLIS list								
FEDERAL FACILITY SEMS	0.500 0.500		0 0	0 0	0 0	NR NR	NR NR	0 0
Federal CERCLIS NFRA	P site list							
SEMS-ARCHIVE	0.500		0	0	0	NR	NR	0
Federal RCRA CORRAC	TS facilities li	st						
CORRACTS	1.000		0	0	0	0	NR	0
Federal RCRA non-COR	RACTS TSD f	acilities list						
RCRA-TSDF	0.500		0	0	0	NR	NR	0
Federal RCRA generato	rs list							
RCRA-LQG RCRA-SQG RCRA-VSQG	0.250 0.250 0.250		0 0 0	0 2 1	NR NR NR	NR NR NR	NR NR NR	0 2 1
Federal institutional cor engineering controls re								
LUCIS US ENG CONTROLS US INST CONTROLS	0.500 0.500 0.500		0 0 0	0 0 0	0 0 0	NR NR NR	NR NR NR	0 0 0
Federal ERNS list								
ERNS	0.001		0	NR	NR	NR	NR	0
State- and tribal - equiva	alent NPL							
RESPONSE	1.000		0	0	0	0	NR	0
State- and tribal - equiva	alent CERCLIS	5						
ENVIROSTOR	1.000		0	1	2	3	NR	6
State and tribal landfill a solid waste disposal site								
SWF/LF	0.500		0	0	0	NR	NR	0
State and tribal leaking	storage tank l	ists						
LUST	0.500		0	2	4	NR	NR	6

Database	Search Distance (Miles)	Target Property	< 1/8	1/8 - 1/4	1/4 - 1/2	1/2 - 1	> 1	Total Plotted
INDIAN LUST CPS-SLIC	0.500 0.500		0 0	0 0	0 0	NR NR	NR NR	0 0
State and tribal registere	ed storage tar	nk lists						
FEMA UST UST AST INDIAN UST	0.250 0.250 0.250 0.250		0 0 0 0	0 1 0 0	NR NR NR NR	NR NR NR NR	NR NR NR NR	0 1 0 0
State and tribal voluntar	y cleanup site	es						
INDIAN VCP VCP	0.500 0.500		0 0	0 0	0 0	NR NR	NR NR	0 0
State and tribal Brownfie	elds sites							
BROWNFIELDS	0.500		0	0	0	NR	NR	0
	NTAL RECORD	<u>s</u>						
Local Brownfield lists								
US BROWNFIELDS	0.500		0	0	0	NR	NR	0
Local Lists of Landfill / S Waste Disposal Sites	Solid							
WMUDS/SWAT SWRCY HAULERS INDIAN ODI ODI DEBRIS REGION 9 IHS OPEN DUMPS	0.500 0.500 0.001 0.500 0.500 0.500 0.500		0 0 0 0 0 0	0 0 NR 0 0 0 0	0 1 NR 0 0 0 0	NR NR NR NR NR NR	NR NR NR NR NR NR	0 1 0 0 0 0 0
Local Lists of Hazardou Contaminated Sites	s waste /							
US HIST CDL HIST Cal-Sites SCH CDL Toxic Pits CERS HAZ WASTE US CDL PFAS	0.001 1.000 0.250 0.001 1.000 0.250 0.001 0.500		0 0 0 0 0 0 0 0	NR 0 1 NR 0 4 NR 0	NR 0 NR 0 NR 0 NR 0	NR 0 NR 0 NR NR NR	NR NR NR NR NR NR	0 0 1 0 0 4 0 0
Local Lists of Registere	d Storage Tar	nks						
SWEEPS UST HIST UST CERS TANKS CA FID UST	0.250 0.250 0.250 0.250		0 0 0 0	1 0 1 1	NR NR NR NR	NR NR NR NR	NR NR NR NR	1 0 1 1
Local Land Records								
LIENS	0.001		0	NR	NR	NR	NR	0

Database	Search Distance (Miles)	Target Property	< 1/8	1/8 - 1/4	1/4 - 1/2	1/2 - 1	> 1	Total Plotted
LIENS 2 DEED	0.001 0.500		0 0	NR 0	NR 0	NR NR	NR NR	0 0
Records of Emergency I	Release Repo	rts						
HMIRS CHMIRS LDS MCS SPILLS 90 Other Ascertainable Rec	0.001 0.001 0.001 0.001 0.001		0 0 0 0	NR NR NR NR	NR NR NR NR NR	NR NR NR NR NR	NR NR NR NR NR	0 0 0 0
				0				0
RCRA NonGen / NLR FUDS DOD SCRD DRYCLEANERS US FIN ASSUR EPA WATCH LIST 2020 COR ACTION TSCA TRIS SSTS ROD RMP RAATS PRP PADS ICIS FTTS MLTS COAL ASH DOE COAL ASH DOE COAL ASH EPA PCB TRANSFORMER RADINFO HIST FTTS DOT OPS CONSENT INDIAN RESERV FUSRAP UMTRA LEAD SMELTERS US AIRS US MINES ABANDONED MINES	0.250 1.000 1.000 0.500 0.001 0		$ \begin{array}{c} 1\\ 0\\ 0\\ 0\\ 0\\ 0\\ 0\\ 0\\ 0\\ 0\\ 0\\ 0\\ 0\\ 0\\$	8 0 0 0 RR 0 RR N 0 RR N N N N N N N N N	NR O O O RR R R R N O R R R R R R R R N O O O O	NR 0 0 NR NR NR N 0 R R R R R R NR NR NR N 0 0 0 NR	NR R R R R R R R R R R R R R R R R R R	
FINDS UXO DOCKET HWC ECHO FUELS PROGRAM CA BOND EXP. PLAN Cortese CUPA Listings	0.001 1.000 0.001 0.250 1.000 0.500 0.250		1 0 1 0 0 0	NR 0 NR 0 0 1 0	NR 0 NR NR 0 2 NR	NR 0 NR NR 0 NR NR	NR NR NR NR NR NR NR	1 0 1 0 3 0

Database	Search Distance (Miles)	Target Property	< 1/8	1/8 - 1/4	1/4 - 1/2	1/2 - 1	> 1	Total Plotted
DRYCLEANERS	0.250		0	5	NR	NR	NR	5
EMI	0.001		0	NR	NR	NR	NR	0
ENF	0.001		0	NR	NR NR	NR	NR	0
Financial Assurance HAZNET	0.001 0.001		0 0	NR NR	NR	NR NR	NR NR	0 0
ICE	0.001		0	NR	NR	NR	NR	0
HIST CORTESE	0.500		0	1	1	NR	NR	2
HWP	1.000		0	0	0	0	NR	0
HWT	0.250		0	0	NR	NR	NR	0
MINES	0.250		0	Ő	NR	NR	NR	0
MWMP	0.250		Ő	Ő	NR	NR	NR	Ő
NPDES	0.001		1	NR	NR	NR	NR	1
PEST LIC	0.001		0	NR	NR	NR	NR	0
PROC	0.500		Õ	0	0	NR	NR	Õ
Notify 65	1.000		0	0	Ō	0	NR	0
UIC	0.001		0	NR	NR	NR	NR	0
UIC GEO	0.001		0	NR	NR	NR	NR	0
WASTEWATER PITS	0.500		0	0	0	NR	NR	0
WDS	0.001		0	NR	NR	NR	NR	0
WIP	0.250		0	0	NR	NR	NR	0
MILITARY PRIV SITES	0.001		0	NR	NR	NR	NR	0
PROJECT	0.001		0	NR	NR	NR	NR	0
WDR	0.001		0	NR	NR	NR	NR	0
CIWQS	0.001		1	NR	NR	NR	NR	1
CERS	0.001		1	NR	NR	NR	NR	1
NON-CASE INFO	0.001		0	NR	NR	NR	NR	0
OTHER OIL GAS	0.001		0	NR	NR	NR	NR	0
PROD WATER PONDS	0.001		0	NR	NR	NR	NR	0
SAMPLING POINT	0.001		0	NR	NR	NR	NR	0
WELL STIM PROJ	0.001		0	NR	NR	NR	NR	0
	TP		NR	NR	NR	NR	NR	0
MINES MRDS	0.001		0	NR	NR	NR	NR	0
EDR HIGH RISK HISTORICA	L RECORDS							
EDR Exclusive Records								
EDR MGP	1.000		0	0	0	0	NR	0
EDR Hist Auto	0.125		0	NR	NR	NR	NR	0
EDR Hist Cleaner	0.125		1	NR	NR	NR	NR	1
EDIT HISt Cleaner	0.125		I				INIX	I
EDR RECOVERED GOVERN		/ES						
Exclusive Recovered Go	vt. Archives							
RGA LF	0.001		0	NR	NR	NR	NR	0
RGA LUST	0.001		0	NR	NR	NR	NR	0
	0.001		U				INIX	0
- Totals		0	7	30	10	3	0	50

	Search							
Database	Distance (Miles)	Target Property	< 1/8	1/8 - 1/4	1/4 - 1/2	1/2 - 1	> 1	Total Plotted
2 4142400	(<u></u>		

NOTES:

TP = Target Property

NR = Not Requested at this Search Distance

Sites may be listed in more than one database

Database(s)

EDR ID Number EPA ID Number

A1	SKILLED NURSING FACILITY		CIWQS	S123169287
	NORTH CORNER SIDE OF ALESSANDRA BO	DULEVARD		N/A
< 1/8	MORENO VALLEY, CA 92553			
1 ft.				
	Site 1 of 4 in cluster A			
Relative:	CIWQS:			
Higher	Name:	SKILLED NURSING FACILITY		
Actual:	Address:	NORTH CORNER SIDE OF ALESSANDRA BOUL	EVARD	
1567 ft.	City,State,Zip:	MORENO VALLEY, CA 92553		
	Agency:	T&C SNF Moreno Valley LLC		
	Agency Address:	PO Box 8070, Rowland Heights, CA 91748		
	Place/Project Type: SIC/NAICS:	Construction - Commercial		
	Region:	Not reported 8		
	Program:	CONSTW		
	Regulatory Measure Status:	Terminated		
	Regulatory Measure Type:	Storm water construction		
	Order Number:	2009-0009-DWQ		
	WDID:	8 33C384553		
	NPDES Number:	CAS000002		
	Adoption Date:	01/01/1900		
	Effective Date:	09/12/2018		
	Termination Date:	10/15/2020		
	Expiration/Review Date:	01/01/1900		
	Design Flow:	Not reported		
	Major/Minor:	Not reported		
	Complexity: TTWQ:	Not reported Not reported		
	Enforcement Actions within 5 years:	0		
	Violations within 5 years:	0		
	Latitude:	33.918093		
	Longitude:	-117.221466		
A2	SKILLED NURSING FACILITY		NPDES	S123143378
. 4 /0	NORTH CORNER SIDE OF ALESSANDRA BO	DULEVARD	CERS	N/A
< 1/8 1 ft.	MORENO VALLEY, CA 92553			
1	Site 2 of 4 in cluster A			
Relative:	NPDES:			
Higher	Name:	SKILLED NURSING FACILITY		
Actual:	Address: City,State,Zip:	NORTH CORNER SIDE OF ALESSANDRA BOUL MORENO VALLEY, CA 92553	EVARD	
1567 ft.	Facility Status:	Not reported		
	NPDES Number:	Not reported		
	Region:	Not reported		
	Agency Number:	Not reported		
	Regulatory Measure ID:	Not reported		
	Place ID:	Not reported		
	Order Number:	Not reported		
	WDID:	8 33C384553		
	Regulatory Measure Type:	Construction		
	Program Type: Adaption Date Of Regulatory Massure:	Not reported		
	Adoption Date Of Regulatory Measure: Effective Date Of Regulatory Measure:	Not reported		
	Termination Date Of Regulatory Measure:	Not reported		
	Expiration Date Of Regulatory Measure:	Not reported		
	Discharge Address:	Not reported		
	Discharge Name:	Not reported		

Database(s)

EDR ID Number EPA ID Number

SKILLED NURSING FACILITY (Continued)

S123143378

Discharge City: Not reported Not reported **Discharge State:** Discharge Zip: Not reported Status: Terminated Status Date: 10/15/2020 **Operator Name:** T&C SNF Moreno Valley LLC Operator Address: PO Box 8070 Operator City: **Rowland Heights Operator State:** California Operator Zip: 91748 SKILLED NURSING FACILITY Name: NORTH CORNER SIDE OF ALESSANDRA BOULEVARD Address: City,State,Zip: MORENO VALLEY, CA 92553 Facility Status: Terminated NPDES Number: CAS000002 Region: 8 Agency Number: 0 **Regulatory Measure ID:** 501136 Not reported Place ID: 2009-0009-DWQ Order Number: WDID: 8 33C384553 Regulatory Measure Type: Enrollee Program Type: Construction Adoption Date Of Regulatory Measure: Not reported Effective Date Of Regulatory Measure: 09/12/2018 Termination Date Of Regulatory Measure: 10/15/2020 Expiration Date Of Regulatory Measure: Not reported **Discharge Address:** PO Box 8070 Discharge Name: T&C SNF Moreno Valley LLC Discharge City: **Rowland Heights Discharge State:** California Discharge Zip: 91748 Status: Not reported Status Date: Not reported Operator Name: Not reported Operator Address: Not reported **Operator City:** Not reported **Operator State:** Not reported Operator Zip: Not reported CERS: Name: SKILLED NURSING FACILITY NORTH CORNER SIDE OF ALESSANDRA BOULEVARD Address: City,State,Zip: MORENO VALLEY, CA 92553 Site ID: 542619 CERS ID: 866647 **CERS** Description: Construction Storm Water Evaluation: Other/Unknown Eval General Type: Eval Date: 05-02-2019 Violations Found: No Eval Type: Construction Storm Water Compliance Evaluation **Eval Notes:** Drive-by inspection. Weather was sunny. Land undisturbed. No equipment, personnel, or activity observable. Two unprotected material stockpiles on site; unclear if connected with potential construction

Database(s)

EDR ID Number EPA ID Number

SKILLED NURSING FACILITY (Continued)

	activities, however.
Division:	Water Boards
Program:	CONSTW
Source:	SMARTS

Affiliation:

Eval Eval Eval

Affiliation Type Desc: Entity Name: Entity Title: Affiliation Address: Affiliation City: Affiliation State: Affiliation Country: Affiliation Zip: Affiliation Phone:

Owner/Operator T&C SNF Moreno Valley LLC Operator PO Box 8070 Rowland Heights CA Not reported 91748 Not reported

A3 JERELYN RIBEIRO 13974 SARAH STREET

FINDS:

< 1/8 MORENO VALLEY, CA 92553

1 ft.

Site 3 of 4 in cluster A

Relative: Lower

Registry ID: 110070856562

Actual: 1565 ft.

Click Here:

Environmental Interest/Information System:

RCRAInfo is a national information system that supports the Resource Conservation and Recovery Act (RCRA) program through the tracking of events and activities related to facilities that generate, transport, and treat, store, or dispose of hazardous waste. RCRAInfo allows RCRA program staff to track the notification, permit, compliance, and corrective action activities required under RCRA.

<u>Click this hyperlink</u> while viewing on your computer to access additional FINDS: detail in the EDR Site Report.

ECHO: Envi

Envid:	1026555799
Registry ID:	110070856562
DFR URL:	http://echo.epa.gov/detailed-facility-report?fid=110070856562
Name:	JERELYN RIBEIRO
Address:	13974 SARAH STREET
City,State,Zip:	MORENO VALLEY, CA 92553

FINDS 1026555799 ECHO N/A

Database(s)

EDR ID Number EPA ID Number

A4 < 1/8 1 ft.	JERELYN RIBEIRO 13974 SARAH STREET MORENO VALLEY, CA 92553		RCRA NonGen / NLR	1026472302 CAC003077935
	Site 4 of 4 in cluster A			
	Site 4 of 4 in cluster A RCRA NonGen / NLR: Date Form Received by Agency: Handler Name: Handler Address: Handler City,State,Zip: EPA ID: Contact Name: Contact Address: Contact City,State,Zip: Contact City,State,Zip: Contact Telephone: Contact Fax: Contact Email: Contact Email: Contact Title: EPA Region: Land Type: Federal Waste Generator Description Non-Notifier: Biennial Report Cycle: Accessibility: Active Site Indicator: State District Owner:	JERELYN RIBEIRO	2020-08-05 00:00:00.0 13974 SARAH STREET MORENO VALLEY, CA 92553 CAC003077935 JERELYN RIBEIRO 13974 SARAH STREET MORENO VALLEY, CA 92553 503-569-7476 Not reported JERELYNDR@COMCAST.NET Not reported Not reported Not reported Not a generator, verified Not reported Not reported	
	State District:		Not reported	
	Mailing Address: Mailing City,State,Zip: Owner Name:		13974 SARAH STREET MORENO VALLEY, CA 92553 JERELYN RIBEIRO	
	Owner Type:		Other	
	Operator Name:		JERELYN RIBEIRO	
	Operator Type: Short-Term Generator Activity:		Other No	
	Importer Activity:		No	
	Mixed Waste Generator:		No	
	Transporter Activity:		No	
	Transfer Facility Activity:		No	
	Recycler Activity with Storage:		No	
	Small Quantity On-Site Burner Exen		No	
	Smelting Melting and Refining Furna	ace Exemption:	No	
	Underground Injection Control: Off-Site Waste Receipt:		No	
	Universal Waste Receipt:		No No	
	Universal Waste Destination Facility		No	
	Federal Universal Waste:		No	
	Active Site Fed-Reg Treatment Stor	age and Disposal Facility:	Not reported	
	Active Site Converter Treatment sto		Not reported	
	Active Site State-Reg Treatment Sto	orage and Disposal Facility:	Not reported	
	Active Site State-Reg Handler:		 Net repeted	
	Federal Facility Indicator:	ootor:	Not reported	
	Hazardous Secondary Material Indic Sub-Part K Indicator:	aur.	N Not reported	
	Commercial TSD Indicator:		No	
	Treatment Storage and Disposal Ty	pe:	Not reported	
	2018 GPRA Permit Baseline:		Not on the Baseline	
	2018 GPRA Renewals Baseline:		Not on the Baseline	
	Permit Renewals Workload Universe	9:	Not reported	

Database(s)

EDR ID Number EPA ID Number

JERELYN RIBEIRO (Continued)

Permit Workload Universe:	Not reported
Permit Progress Universe:	Not reported
Post-Closure Workload Universe:	Not reported
Closure Workload Universe:	Not reported
202 GPRA Corrective Action Baseline:	No
Corrective Action Workload Universe:	No
Subject to Corrective Action Universe:	No
Non-TSDFs Where RCRA CA has Been Imposed Universe:	No
TSDFs Potentially Subject to CA Under 3004 (u)/(v) Universe:	No
TSDFs Only Subject to CA under Discretionary Auth Universe:	No
Corrective Action Priority Ranking:	No NCAPS ranking
Environmental Control Indicator:	No
Institutional Control Indicator:	No
Human Exposure Controls Indicator:	N/A
Groundwater Controls Indicator:	N/A
Operating TSDF Universe:	Not reported
Full Enforcement Universe:	Not reported
Significant Non-Complier Universe:	No
Unaddressed Significant Non-Complier Universe:	No
Addressed Significant Non-Complier Universe:	No
Significant Non-Complier With a Compliance Schedule Universe:	No
Financial Assurance Required:	Not reported
Handler Date of Last Change:	2020-08-14 15:10:05.0
Recognized Trader-Importer:	No
Recognized Trader-Exporter:	No
Importer of Spent Lead Acid Batteries:	No
Exporter of Spent Lead Acid Batteries:	No
Recycler Activity Without Storage:	No
Manifest Broker:	No
Sub-Part P Indicator:	No

Handler - Owner Operator: Owner/Operator Indicator: Owner/Operator Name: Legal Status: Date Became Current: Date Ended Current: Owner/Operator Address: Owner/Operator City,State,Zip: Owner/Operator Telephone: Owner/Operator Telephone Ext: Owner/Operator Fax: Owner/Operator Email:

Owner/Operator Indicator: Owner/Operator Name: Legal Status: Date Became Current: Date Ended Current: Owner/Operator Address: Owner/Operator City,State,Zip: Owner/Operator Telephone: Owner/Operator Telephone Ext: Owner/Operator Fax: Owner/Operator Email: Operator JERELYN RIBEIRO Other Not reported 13974 SARAH STREET MORENO VALLEY, CA 92553 503-569-7476 Not reported Not reported Not reported

Owner JERELYN RIBEIRO Other Not reported 13974 SARAH STREET MORENO VALLEY, CA 92553 503-569-7476 Not reported Not reported Not reported

1026472302

Database(s)

EDR ID Number EPA ID Number

	JERELYN RIBEIRO (Continued)		1026472302
	Historic Generators: Receive Date: Handler Name: JERELYN RIBEIRO Federal Waste Generator Description: State District Owner: Large Quantity Handler of Universal Waste: Recognized Trader Importer: Recognized Trader Exporter: Spent Lead Acid Battery Importer: Spent Lead Acid Battery Exporter: Current Record: Non Storage Recycler Activity: Electronic Manifest Broker: List of NAICS Codes and Descriptions:	2020-08-05 00:00:00.0 Not a generator, verified Not reported No No No No Yes Not reported Not reported	
	NAICS Code: 56299 NAICS Description: ALL OTHE Facility Has Received Notices of Violations:	R WASTE MANAGEMENT SERVICES	
	Violations:	No Violations Found	
	Evaluation Action Summary: Evaluations:	No Evaluations Found	
5		EDR Hist Cleaner	1019940644
ENE < 1/8 0.016 mi. 86 ft.	BLUE BANNER CLEANERS & SE 13911 ELMWOOD CT MORENO VALLEY, CA 92553		N/A
ENE < 1/8 0.016 mi.	13911 ELMWOOD CT	EDR hist cleaner	
ENE < 1/8 0.016 mi. 86 ft. Relative:	13911 ELMWOOD CT MORENO VALLEY, CA 92553	Type: Drycleaning Plants, Except Rugs, NEC Drycleaning Plants, Except Rugs, NEC Drycleaning Plants, Except Rugs, NEC	
ENE < 1/8 0.016 mi. 86 ft. Relative: Higher Actual:	13911 ELMWOOD CT MORENO VALLEY, CA 92553 EDR Hist Cleaner Year: Name: 2006 BLUE BANNER CLEANERS & SE 2007 BLUE BANNER CLEANERS & SE	Type: Drycleaning Plants, Except Rugs, NEC Drycleaning Plants, Except Rugs, NEC	

Database(s) EPA ID

EDR ID Number EPA ID Number

1026046242

ROSS STORES INC (Continued)

Contact Fax: Contact Email: Contact Title: EPA Region: Land Type: Federal Waste Generator Description: Non-Notifier: **Biennial Report Cycle:** Accessibility: Active Site Indicator: State District Owner: State District: Mailing Address: Mailing City, State, Zip: Owner Name: Owner Type: **Operator Name:** Operator Type: Short-Term Generator Activity: Importer Activity: Mixed Waste Generator: Transporter Activity: Transfer Facility Activity: Recycler Activity with Storage: Small Quantity On-Site Burner Exemption: Smelting Melting and Refining Furnace Exemption: **Underground Injection Control:** Off-Site Waste Receipt: Universal Waste Indicator: Universal Waste Destination Facility: Federal Universal Waste: Active Site Fed-Reg Treatment Storage and Disposal Facility: Active Site Converter Treatment storage and Disposal Facility: Active Site State-Reg Treatment Storage and Disposal Facility: Active Site State-Reg Handler: Federal Facility Indicator: Hazardous Secondary Material Indicator: Sub-Part K Indicator: Commercial TSD Indicator: Treatment Storage and Disposal Type: 2018 GPRA Permit Baseline: 2018 GPRA Renewals Baseline: Permit Renewals Workload Universe: Permit Workload Universe: Permit Progress Universe: Post-Closure Workload Universe: Closure Workload Universe: 202 GPRA Corrective Action Baseline: Corrective Action Workload Universe: Subject to Corrective Action Universe: Non-TSDFs Where RCRA CA has Been Imposed Universe: TSDFs Potentially Subject to CA Under 3004 (u)/(v) Universe: TSDFs Only Subject to CA under Discretionary Auth Universe: Corrective Action Priority Ranking: Environmental Control Indicator: Institutional Control Indicator: Human Exposure Controls Indicator: N/A

Not reported LYLE@KNOCKOUTDEMO.COM Not reported 09 Not reported Not a generator, verified Not reported Not reported Not reported Not reported Not reported Not reported 25070 ALESSANDRO BLVD MORENO VALLEY, CA 92553 ROSS STORES, INC Other KNOCKOUT DEMOLITION Other No Not reported Not reported Not reported Not reported Ν Not reported No Not reported Not on the Baseline Not on the Baseline Not reported Not reported Not reported Not reported Not reported No No No No No No No NCAPS ranking No No

Database(s)

EDR ID Number EPA ID Number

ROSS STORES INC (Continued)

Groundwater Controls Indicator:	N/A
Operating TSDF Universe:	Not reported
Full Enforcement Universe:	Not reported
Significant Non-Complier Universe:	No
Unaddressed Significant Non-Complier Universe:	No
Addressed Significant Non-Complier Universe:	No
Significant Non-Complier With a Compliance Schedule Universe:	No
Financial Assurance Required:	Not reported
Handler Date of Last Change:	2020-02-10 17:53:07.0
Recognized Trader-Importer:	No
Recognized Trader-Exporter:	No
Importer of Spent Lead Acid Batteries:	No
Exporter of Spent Lead Acid Batteries:	No
Recycler Activity Without Storage:	No
Manifest Broker:	No
Sub-Part P Indicator:	No

Handler - Owner Operator: Owner/Operator Indicator: Operator Owner/Operator Name: Legal Status: Other Date Became Current: Date Ended Current: Owner/Operator Address: Owner/Operator City,State,Zip: Owner/Operator Telephone: Owner/Operator Telephone Ext: Owner/Operator Fax: Owner/Operator Email: Owner/Operator Indicator: Owner Owner/Operator Name: Legal Status: Other Date Became Current: Date Ended Current: Owner/Operator Address: Owner/Operator City,State,Zip: Owner/Operator Telephone: Owner/Operator Telephone Ext: Owner/Operator Fax: Owner/Operator Email: Historic Generators: Receive Date: Handler Name: ROSS STORES INC Federal Waste Generator Description: State District Owner: Large Quantity Handler of Universal Waste: No Recognized Trader Importer: No Recognized Trader Exporter: No Spent Lead Acid Battery Importer: No Spent Lead Acid Battery Exporter:

Current Record:

Non Storage Recycler Activity:

Electronic Manifest Broker:

KNOCKOUT DEMOLITION Not reported Not reported 1490 W RINCON STREET CORONA, CA 92880 909-322-6224 Not reported Not reported Not reported ROSS STORES, INC Not reported Not reported 5130 HACIENDA DR **DUBLIN, CA 94568** 925-965-4400 Not reported Not reported Not reported 2020-01-24 00:00:00.0

Not a generator, verified Not reported No No No No Yes Not reported Not reported

Database(s)

EDR ID Number EPA ID Number

	ROSS STORES INC (Continued)				1026046242
	List of NAICS Codes and Descriptions: NAICS Code: NAICS Description:	448120 WOMEN'S CLOT	THING STOF	RES	
	Facility Has Received Notices of Violat Violations:	ions:	No Violatic	ons Found	
	Evaluation Action Summary: Evaluations:		No Evalua	tions Found	
B7 West 1/8-1/4 0.151 mi. 708 ft	CVS PHARMACY #9224 25070 ALESSANDRO BLVD MORENO VALLEY, CA 92553 Site 2 of 2 in cluster B			RCRA NonGen / NLF FINDS ECHO	CAR000235374
798 ft. Relative:	RCRA NonGen / NLR:				
Relative: Higher Actual: 1571 ft.	RCRA NonGen / NER: Date Form Received by Agency: Handler Name: Handler City,State,Zip: EPA ID: Contact Name: Contact Address: Contact City,State,Zip: Contact Telephone: Contact Telephone: Contact Tax: Contact Email: Contact Title: EPA Region: Land Type: Federal Waste Generator Descriptic Non-Notifier: Biennial Report Cycle: Accessibility: Active Site Indicator: State District Owner: State District: Mailing Address: Mailing City,State,Zip: Owner Name: Owner Type: Operator Name: Operator Type: Short-Term Generator Activity: Importer Activity: Mixed Waste Generator: Transporter Activity: Transfer Facility Activity: Recycler Activity with Storage: Small Quantity On-Site Burner Exen Smelting Melting and Refining Furna Underground Injection Control: Off-Site Waste Receipt:	nption:	Y #9224	2018-12-17 00:00:00.0 25070 ALESSANDRO BLVD MORENO VALLEY, CA 92553 CAR000235374 NICOLE WILKINSON CVS DR WOONSOCKET, RI 02895 401-770-7132 401-652-1901 NICOLE.WILKINSON@CVSHEAI SR. MANAGER, CORPORATE E 09 Private Not a generator, verified Not reported Not reported Not reported Not reported Not reported Not reported Not reported Not reported Not reported Not reported CVS DR WOONSOCKET, RI 02895 LONGS DRUG STORES CALIFO Private LONGS DRUG STORES CALIFO Private No No No No No No No No No No	NVIRONMENTAL RNIA, L.L.C

Database(s)

EDR ID Number EPA ID Number

CVS PHARMACY #9224 (Continued)

	Universal Waste Destination Facility:		No
	Federal Universal Waste:		No
	Active Site Fed-Reg Treatment Storage and	I Disposal Facility:	Not reported
	Active Site Converter Treatment storage and	d Disposal Facility:	Not reported
	Active Site State-Reg Treatment Storage an	nd Disposal Facility:	Not reported
	Active Site State-Reg Handler:		
	Federal Facility Indicator:		Not reported
	Hazardous Secondary Material Indicator:		NN
	Sub-Part K Indicator:		Not reported
	Commercial TSD Indicator:		No
	Treatment Storage and Disposal Type:		Not reported
	2018 GPRA Permit Baseline:		Not on the Baseline
	2018 GPRA Renewals Baseline:		Not on the Baseline
	Permit Renewals Workload Universe:		Not reported
	Permit Workload Universe:		Not reported
	Permit Progress Universe:		Not reported
	Post-Closure Workload Universe:		Not reported
	Closure Workload Universe:		Not reported
	202 GPRA Corrective Action Baseline:		No
	Corrective Action Workload Universe:		No
	Subject to Corrective Action Universe:		No
	Non-TSDFs Where RCRA CA has Been Imp	posed Universe:	No
	TSDFs Potentially Subject to CA Under 300	4 (u)/(v) Universe:	No
	TSDFs Only Subject to CA under Discretion	ary Auth Universe:	No
	Corrective Action Priority Ranking:		No NCAPS ranking
	Environmental Control Indicator:		No
	Institutional Control Indicator:		No
	Human Exposure Controls Indicator:		N/A
	Groundwater Controls Indicator:		N/A
	Operating TSDF Universe:		Not reported
	Full Enforcement Universe:		Not reported
	Significant Non-Complier Universe:		No
	Unaddressed Significant Non-Complier Univ		No
	Addressed Significant Non-Complier University	se:	No
	Significant Non-Complier With a Compliance	e Schedule Universe:	No
	Financial Assurance Required:		Not reported
	Handler Date of Last Change:		2018-12-21 15:21:34.0
	Recognized Trader-Importer:		No
	Recognized Trader-Exporter:		No
	Importer of Spent Lead Acid Batteries:		No
	Exporter of Spent Lead Acid Batteries:		No
	Recycler Activity Without Storage:		No
	Manifest Broker:		No
	Sub-Part P Indicator:		No
В	ennial: List of Years		
_		2015	

1016139957

Year:	2015

Click Here for Biennial Reporting System Data: Year: 2013

Click Here for Biennial Reporting System Data:

Hazardous Waste Summary:

Waste Code:	D001
Waste Description:	IGNITABLE WASTE

Database(s)

EDR ID Number EPA ID Number

CVS PHARMACY #9224 (Continued)		1016139957
Waste Code: Waste Description:	D002 CORROSIVE WASTE	
Waste Code: Waste Description:	D004 ARSENIC	
Waste Code: Waste Description:	D005 BARIUM	
Waste Code: Waste Description:	D006 CADMIUM	
Waste Code: Waste Description:	D007 CHROMIUM	
Waste Code: Waste Description:	D008 LEAD	
Waste Code: Waste Description:	D009 MERCURY	
Waste Code: Waste Description:	D010 SELENIUM	
Waste Code: Waste Description:	D011 SILVER	
Waste Code: Waste Description:	D016 2,4-D (2,4-DICHLOROPHENOXYACETIC ACID)	
Waste Code: Waste Description:	D018 BENZENE	
Waste Code: Waste Description:	D024 M-CRESOL	
Waste Code: Waste Description:	D027 1,4-DICHLOROBENZENE	
Waste Code: Waste Description:	D035 METHYL ETHYL KETONE	
Waste Code: Waste Description:	D039 TETRACHLOROETHYLENE	
Waste Code: Waste Description:	P001 2H-1-BENZOPYRAN-2-ONE, 4-HYDROXY-3-(3-OXO-1-PHENYLBU WHEN PRESENT AT CONCENTRATIONS GREATER THAN 0.3% SALTS, WHEN PRESENT AT CONCENTRATIONS GREATER THA	(OR) WARFARIN, &
Waste Code: Waste Description:	P012 ARSENIC OXIDE AS2O3 (OR) ARSENIC TRIOXIDE	
Waste Code: Waste Description:	P042 1,2-BENZENEDIOL, 4-[1-HYDROXY-2-(METHYLAMINO)ETHYL]-, EPINEPHRINE	(R)- (OR)

EDR ID Number Database(s) EPA ID Number

CVS PHARMACY #9224 (Continued)	1016139957
Waste Code: Waste Description:	P075 NICOTINE, & SALTS (OR) PYRIDINE, 3-(1-METHYL-2-PYRROLIDINYL)-,(S)-, & SALTS
Waste Code:	P081
Waste Description:	1,2,3-PROPANETRIOL, TRINITRATE (R) (OR) NITROGLYCERINE (R)
Waste Code: Waste Description:	P188 BENZOIC ACID, 2-HYDROXY-, COMPD. WITH (3AS-CIS)-1,2,3,3A,8,8A-HEXAHYDRO-1,3A,8-TRIMETHYLPYRROLO[2,3-B]INDOL- 5-YL METHYLCARBAMATE ESTER (1:1) (OR) PHYSOSTIGMINE SALICYLATE
Waste Code:	U002
Waste Description:	2-PROPANONE (I) (OR) ACETONE (I)
Waste Code: Waste Description:	U010 AZIRINO [2',3':3,4]PYRROLO[1,2-A]INDOLE-4,7-DIONE, 6-AMINO-8-[[(AMINOCARBONYL)OXY]METHYL]-1,1A,2,8,8A,8B-HEXAHYDRO-8A-MET HOXY-5-METHYL-, [1AS-(1AALPHA, 8BETA, 8AALPHA, 8BALPHA)]- (OR) MITOMYCIN C
Waste Code:	U031
Waste Description:	1-BUTANOL (I) (OR) N-BUTYL ALCOHOL (I)
Waste Code:	U034
Waste Description:	ACETALDEHYDE, TRICHLORO- (OR) CHLORAL
Waste Code:	U035
Waste Description:	BENZENEBUTANOIC ACID, 4-[BIS(2-CHLOROETHYL)AMINO]- (OR) CHLORAMBUCIL
Waste Code:	U044
Waste Description:	CHLOROFORM (OR) METHANE, TRICHLORO-
Waste Code: Waste Description:	U058 2H-1,3,2-OXAZAPHOSPHORIN-2-AMINE, N,N-BIS(2-CHLOROETHYL)TETRAHYDRO-, 2-OXIDE (OR) CYCLOPHOSPHAMIDE
Waste Code: Waste Description:	U059 5,12-NAPHTHACENEDIONE, 8-ACETYL-10-[(3-AMINO-2,3,6-TRIDEOXY)-ALPHA-L-LYXO-HEXOPYRANOSYL)OXY]- 7,8,9,10-TETRAHYDRO-6,8,11-TRIHYDROXY-1-METHOXY-, (8S-CIS)- (OR) DAUNOMYCIN
Waste Code:	U070
Waste Description:	BENZENE, 1,2-DICHLORO- (OR) O-DICHLOROBENZENE
Waste Code:	U072
Waste Description:	BENZENE, 1,4-DICHLORO- (OR) P-DICHLOROBENZENE
Waste Code: Waste Description:	U089 DIETHYLSTILBESTEROL (OR) PHENOL, 4,4'-(1,2-DIETHYL-1,2-ETHENEDIYL)BIS, (E)-
Waste Code:	U122
Waste Description:	FORMALDEHYDE
Waste Code:	U129

EDR ID Number Database(s) EPA ID Number

CVS PHARMACY #9224 (Continued)	1016139957
Waste Description:	CYCLOHEXANE, 1,2,3,4,5,6-HEXACHLORO-, (1ALPHA, 2ALPHA, 3BETA, 4ALPHA, 5ALPHA, 6BETA)- (OR) LINDANE
Waste Code:	U132
Waste Description:	HEXACHLOROPHENE (OR) PHENOL, 2,2'-METHYLENEBIS[3,4,6-TRICHLORO-
Waste Code:	U150
Waste Description:	L-PHENYLALANINE, 4-[BIS(2-CHLOROETHYL)AMINO]- (OR) MELPHALAN
Waste Code:	U151
Waste Description:	MERCURY
Waste Code:	U154
Waste Description:	METHANOL (I) (OR) METHYL ALCOHOL (I)
Waste Code:	U165
Waste Description:	NAPHTHALENE
Waste Code:	U188
Waste Description:	PHENOL
Waste Code: Waste Description:	U200 RESERPINE (OR) YOHIMBAN-16-CARBOXYLIC ACID, 11,17-DIMETHOXY-18-[(3,4,5-TRIMETHOXYBENZOYL)OXY]-, METHYL ESTER, (3BETA, 16BETA, 17ALPHA, 18BETA, 20ALPHA)-
Waste Code:	U201
Waste Description:	1,3-BENZENEDIOL (OR) RESORCINOL
Waste Code:	U204
Waste Description:	SELENIOUS ACID (OR) SELENIUM DIOXIDE
Waste Code:	U205
Waste Description:	SELENIUM SULFIDE (OR) SELENIUM SULFIDE SES2 (R,T)
Waste Code: Waste Description:	U206 D-GLUCOSE, 2-DEOXY-2-[[(METHYLNITROSOAMINO)-CARBONYL]AMINO]- (OR) GLUCOPYRANOSE, 2-DEOXY-2-(3-METHYL-3-NITROSOUREIDO)-,D- (OR) STREPTOZOTOCIN
Waste Code:	U210
Waste Description:	ETHENE, TETRACHLORO- (OR) TETRACHLOROETHYLENE
Waste Code:	U279
Waste Description:	U279
Waste Code:	U411
Waste Description:	U411
Handler - Owner Operator: Owner/Operator Indicator: Owner/Operator Name: Legal Status: Date Became Current: Date Ended Current: Owner/Operator Address: Owner/Operator City,State,Zip:	Operator LONGS DRUG STORES CALIFORNIA LLC Private 1986-01-29 00:00:00. Not reported Not reported Not reported

Database(s)

EDR ID Number EPA ID Number

1016139957

CVS PHARMACY #9224 (Continued)

Owner/Operator Telephone: Owner/Operator Telephone Ext: Owner/Operator Fax: Owner/Operator Email:

Owner/Operator Indicator: Owner/Operator Name: Legal Status: Date Became Current: Date Ended Current: Owner/Operator Address: Owner/Operator City,State,Zip: Owner/Operator Telephone: Owner/Operator Telephone Ext: Owner/Operator Fax: Owner/Operator Email:

Owner/Operator Indicator: Owner/Operator Name: Legal Status: Date Became Current: Date Ended Current: Owner/Operator Address: Owner/Operator Telephone: Owner/Operator Telephone Ext: Owner/Operator Fax: Owner/Operator Email:

Owner/Operator Indicator: Owner/Operator Name: Legal Status: Date Became Current: Date Ended Current: Owner/Operator Address: Owner/Operator City,State,Zip: Owner/Operator Telephone: Owner/Operator Telephone Ext: Owner/Operator Fax: Owner/Operator Email:

Owner/Operator Indicator: Owner/Operator Name: Legal Status: Date Became Current: Date Ended Current: Owner/Operator Address: Owner/Operator Telephone: Owner/Operator Telephone Ext: Owner/Operator Fax: Owner/Operator Email:

Owner/Operator Indicator: Owner/Operator Name: Legal Status: Date Became Current: Not reported Not reported Not reported Not reported

Operator LONGS DRUG STORES CALIFORNIA LLC Private 1986-01-28 00:00:00. Not reported Not reported

Operator LONGS DRUG STORES CALIFORNIA, L.L.C Private 1986-01-29 00:00:00. Not reported 1 CVS DR WOONSOCKET, RI 02895 Not reported Not reported Not reported Not reported Not reported

Owner LONGS DRUGS STORES CALIFORNIA LLC Private 2005-07-28 00:00:00. Not reported ONE CVS DRIVE WOONSOCKET, RI 02895 401-765-1500 Not reported Not reported Not reported Not reported

Operator LONGS DRUG STORES CALIFORNIA, L.L.C Private 1986-01-29 00:00:00. Not reported Not reported

Owner LONGS DRUG STORES CALIFORNIA, L.L.C Private 2005-07-28 00:00:00.

Database(s)

EDR ID Number EPA ID Number

1016139957

CVS PHARMACY #9224 (Continued)

Date Ended Current: Owner/Operator Address: Owner/Operator City,State,Zip: Owner/Operator Telephone: Owner/Operator Telephone Ext: Owner/Operator Fax: Owner/Operator Email:

Owner/Operator Indicator: Owner/Operator Name: Legal Status: Date Became Current: Date Ended Current: Owner/Operator Address: Owner/Operator Telephone: Owner/Operator Telephone Ext: Owner/Operator Fax: Owner/Operator Email:

Owner/Operator Indicator: Owner/Operator Name: Legal Status: Date Became Current: Date Ended Current: Owner/Operator Address: Owner/Operator City,State,Zip: Owner/Operator Telephone: Owner/Operator Telephone Ext: Owner/Operator Fax: Owner/Operator Email:

Historic Generators:

Receive Date: Handler Name: CVS PHARMACY #9224 Federal Waste Generator Description: State District Owner: Large Quantity Handler of Universal Waste: Recognized Trader Importer: Recognized Trader Exporter: Spent Lead Acid Battery Importer: Spent Lead Acid Battery Exporter: Current Record: Non Storage Recycler Activity: Electronic Manifest Broker:

Receive Date: Handler Name: CVS PHARMACY #9224 Federal Waste Generator Description: State District Owner: Large Quantity Handler of Universal Waste: Recognized Trader Importer: Recognized Trader Exporter: Spent Lead Acid Battery Importer: Spent Lead Acid Battery Exporter: Current Record: Non Storage Recycler Activity: Not reported 1 CVS DR WOONSOCKET, RI 02895 Not reported Not reported Not reported Not reported

Owner LONGS DRUG STORES CALIFORNIA LLC Private 2005-07-27 00:00:00. Not reported ONE CVS DR WOONSOCKET, RI 02895 401-765-1500 Not reported Not reported Not reported Not reported

Owner LONGS DRUG STORES CALIFORNIA, L.L.C Private 2005-07-28 00:00:00. Not reported 1 CVS DR WOONSOCKET, RI 02895 Not reported Not reported Not reported Not reported Not reported

2014-03-25 00:00:00.0

Large Quantity Generator Not reported No No No No No Not reported Not reported

2016-08-30 00:00:00.0

Large Quantity Generator Not reported No No No No No No Not reported

Not reported

Database(s)

EDR ID Number **EPA ID Number**

Electronic Manifest Broker: Receive Date: Handler Name:

CVS PHARMACY #9224 (Continued)

2013-01-03 00:00:00.0 **CVS PHARMACY NO 9224** Federal Waste Generator Description: Not a generator, verified State District Owner: Not reported Large Quantity Handler of Universal Waste: No Recognized Trader Importer: No Recognized Trader Exporter: No Spent Lead Acid Battery Importer: No Spent Lead Acid Battery Exporter: No Current Record: No Non Storage Recycler Activity: Not reported Electronic Manifest Broker: Not reported Receive Date: 2018-12-17 00:00:00.0 Handler Name: CVS PHARMACY #9224 Federal Waste Generator Description: Not a generator, verified State District Owner: Not reported Large Quantity Handler of Universal Waste: No Recognized Trader Importer: No Recognized Trader Exporter: No Spent Lead Acid Battery Importer: No Spent Lead Acid Battery Exporter: No Current Record: Yes Non Storage Recycler Activity: No Electronic Manifest Broker: No List of NAICS Codes and Descriptions: NAICS Code: 44611 NAICS Description: PHARMACIES AND DRUG STORES Facility Has Received Notices of Violations: Violations: No Violations Found **Evaluation Action Summary: Evaluations:** No Evaluations Found FINDS: Registry ID: 110055438021 Click Here: Environmental Interest/Information System: RCRAInfo is a national information system that supports the Resource Conservation and Recovery Act (RCRA) program through the tracking of events and activities related to facilities that generate, transport, and treat, store, or dispose of hazardous waste. RCRAInfo allows RCRA program staff to track the notification, permit, compliance, and corrective action activities required under RCRA. HAZARDOUS WASTE BIENNIAL REPORTER STATE MASTER

Registry ID:

110070718723

1016139957

Database(s)

EDR ID Number EPA ID Number

CVS PHARMACY #9224 (Continued)

Click Here:

Environmental Interest/Information System:

RCRAInfo is a national information system that supports the Resource Conservation and Recovery Act (RCRA) program through the tracking of events and activities related to facilities that generate, transport, and treat, store, or dispose of hazardous waste. RCRAInfo allows RCRA program staff to track the notification, permit, compliance, and corrective action activities required under RCRA.

<u>Click this hyperlink</u> while viewing on your computer to access additional FINDS: detail in the EDR Site Report.

ECHO:

Envid: Registry ID: DFR URL: Name: Address: City,State,Zip: 1016139957 110055438021 http://echo.epa.gov/detailed-facility-report?fid=110055438021 CVS PHARMACY NO 9224 25070 ALESSANDRO BLVD MORENO VALLEY, CA 92553

C8 WSW 1/8-1/4 0.176 mi. 929 ft.	DOLLAR TREE #05497 25050 ALESSANDRO BLVD STE A MORENO VALLEY, CA 92553 Site 1 of 10 in cluster C	CERS HAZ WASTE S118235632 CERS N/A
Relative: Higher Actual: 1569 ft.	CERS HAZ WASTE: Name: Address: City,State,Zip: Site ID: CERS ID: CERS Description: Name: Address: City,State,Zip: Site ID: CERS ID: CERS ID: CERS Description:	DOLLAR TREE #05497 25050 ALESSANDRO BLVD STE A MORENO VALLEY, CA 92553 25961 10481650 Hazardous Waste Generator SMART & FINAL CC719 25050 ALESSANDRO BLVD STE B MORENO VALLEY, CA 92553 333798 10634359 Hazardous Waste Generator
	CERS: Name: Address: City,State,Zip: Site ID: CERS ID: CERS Description: Violations:	DOLLAR TREE #05497 25050 ALESSANDRO BLVD STE A MORENO VALLEY, CA 92553 25961 10481650 Chemical Storage Facilities
	Site ID: Site Name: Violation Date: Citation: Violation Description:	25961 Dollar Tree #05497 07-30-2014 HSC 6.11 25404.1 - California Health and Safety Code, Chapter 6.11, Section(s) 25404.1 Failure to obtain and/or maintain an active hazardous waste generator permit.

1016139957

Database(s)

EDR ID Number EPA ID Number

DOLLAR TREE #05497 (Continued)

S118235632

OLLAR TREE #05497 (Continued)		S 1
Violation Notes: Violation Division:	Returned to compliance on 08/06/2014. Riverside County Department of Env Health	
Violation Program:	HW	
Violation Source:	CERS	
Site ID:	25961	
Site Name: Violation Date:	Dollar Tree #05497 07-30-2014	
Citation:	HSC 6.95 25507 - California Health and Safety Code, Chapter 6.95,	
Citation.	Section(s) 25507	,
Violation Description:	Failure to adequately establish and implement a business plan when storing/handling a hazardous material at or above reportable quantities.	n
Violation Notes:	Returned to compliance on 08/06/2014.	
Violation Division:	Riverside County Department of Env Health	
Violation Program:	HMRRP	
Violation Source:	CERS	
Evaluation:		
Eval General Type:	Compliance Evaluation Inspection	
Eval Date:	04-12-2018	
Violations Found:	No	
Eval Type:	Routine done by local agency	
Eval Notes:	Not reported	
Eval Division:	Riverside County Department of Env Health	
Eval Program:	HMRRP	
Eval Source:	CERS	
Eval General Type:	Compliance Evaluation Inspection	
Eval Date:	04-12-2018	
Violations Found:	No	
Eval Type:	Routine done by local agency	
Eval Notes:	Not reported	
Eval Division:	Riverside County Department of Env Health HW	
Eval Program: Eval Source:	CERS	
Eval General Type:	Compliance Evaluation Inspection	
Eval Date:	07-30-2014	
Violations Found:	Yes	
Eval Type:	Routine done by local agency	
Eval Notes:	Not reported	
Eval Division:	Riverside County Department of Env Health	
Eval Program:	HMRRP	
Eval Source:	CERS	
Eval General Type:	Compliance Evaluation Inspection	
Eval Date:	07-30-2014	
Violations Found:	Yes	
Eval Type:	Routine done by local agency	
Eval Notes:	Not reported	
Eval Division:	Riverside County Department of Env Health	
Eval Program: Eval Source:	HW CERS	
Eval Concret Type:	Compliance Evaluation Inspection	
Eval General Type: Eval Date:	Compliance Evaluation Inspection 09-10-2020	
	03-10-2020	

EDR ID Number Database(s) EPA ID Number

DOLLAR TREE #05497 (Continued)

S118235632

00	LLAR TREE #05497 (Continued)		S
	Violations Found:	No	
	Eval Type:	Routine done by local agency	
	Eval Notes:	Facility is a retail store. Hazardous materials stored on site: Helium	
	Eval Division:	Riverside County Department of Env Health	
	Eval Program:	HMRRP	
	Eval Source:	CERS	
	Eval General Type:	Compliance Evaluation Inspection	
	Eval Date:	09-10-2020	
	Violations Found:	No	
	Eval Type:	Routine done by local agency	
	Eval Notes:	Facility is a retail store. Hazardous waste generated on site: various retail waste, contaminated absorbent material and universal waste.	
	Eval Division:	Riverside County Department of Env Health	
	Eval Program:	HW	
	Eval Source:	CERS	
E	Enforcement Action:		
	Site ID:	25961	
	Site Name:	Dollar Tree #05497	
	Site Address:	25050 ALESSANDRO BLVD STE A	
	Site City:	MORENO VALLEY	
	Site Zip:	92553	
	Enf Action Date:	07-30-2014	
	Enf Action Type:	Notice of Violation (Unified Program)	
	Enf Action Description:	Notice of Violation Issued by the Inspector at the Time of Inspection	
	Enf Action Notes:	Not reported	
	Enf Action Division:	Riverside County Department of Env Health	
	Enf Action Program: Enf Action Source:	HMRRP CERS	
	Site ID:	25961	
	Site Name:	Dollar Tree #05497	
	Site Address:	25050 ALESSANDRO BLVD STE A	
	Site City:	MORENO VALLEY	
	Site Zip: Enf Action Date:	92553	
	Enf Action Type:	07-30-2014 Notice of Violation (Unified Program)	
	Enf Action Description:	Notice of Violation Issued by the Inspector at the Time of Inspection	
	Enf Action Notes:	Not reported	
	Enf Action Division:	Riverside County Department of Env Health	
	Enf Action Program:	HW	
	Enf Action Source:	CERS	
/	Affiliation:		
	Affiliation Type Desc:	Identification Signer	
	Entity Name:	Jose Figueroa	
	Entity Title:	EH&S Specialist	
	Affiliation Address:	Not reported	
	Affiliation City:	Not reported	
	Affiliation State:	Not reported	
	Affiliation Country:	Not reported	
	Affiliation Zip:	Not reported	
	Affiliation Phone:	Not reported	
	Affiliation Type Desc:	Legal Owner	

Dollar Tree Stores, Inc.

Not reported

Chesapeake

United States

VA

23320

500 Volvo Pkwy

Database(s)

EDR ID Number **EPA ID Number**

S118235632

DOLLAR TREE #05497 (Continued)

Entity Name:

Affiliation City:

Affiliation State:

Affiliation Address:

Affiliation Country: Affiliation Zip:

Entity Title:

Entity Title:

Entity Title:

Entity Title:

Entity Title:

Affiliation Country:

Affiliation Zip:

Affiliation Phone: (757) 321-5000 Affiliation Type Desc: Operator Entity Name: Dollar Tree Stores, Inc. Not reported Affiliation Address: Not reported Affiliation City: Not reported Affiliation State: Not reported Not reported Affiliation Country: Affiliation Zip: Not reported (757) 321-5000 Affiliation Phone: Affiliation Type Desc: Parent Corporation Entity Name: Dollar Tree Stores, Inc. Not reported Affiliation Address: Not reported Affiliation City: Not reported Not reported Affiliation State: Affiliation Country: Not reported Affiliation Zip: Not reported Affiliation Phone: Not reported Affiliation Type Desc: Property Owner Entity Name: GBF Investment LLC c/o CAM Commercial Properties, Inc. Not reported Affiliation Address: 12763 War Horse Street Affiliation City: San Diego Affiliation State: CA Affiliation Country: United States Affiliation Zip: 92129 (858) 484-3070 Affiliation Phone: Affiliation Type Desc: **CUPA** District Entity Name: Riverside Cnty Env Health Not reported Affiliation Address: 4065 County Circle Drive, Room 104 Affiliation City: Riverside Affiliation State: CA

Affiliation Phone: Affiliation Type Desc: Entity Name: Entity Title: Affiliation Address: Affiliation City: Affiliation State: Affiliation Country: Affiliation Zip:

92503 (951) 358-5055 **Document Preparer** JOSE FIGUEROA Not reported Not reported Not reported Not reported

Not reported

Not reported

Not reported

Database(s)

EDR ID Number **EPA ID Number**

DOLLAR TREE #05497 (Continued)

S118235632 Affiliation Phone: Not reported Affiliation Type Desc: **Environmental Contact** Entity Name: Stephanie Caiati Entity Title: Not reported Affiliation Address: 500 Volvo Pkwy Affiliation City: Chesapeake Affiliation State: VA Affiliation Country: Not reported Affiliation Zip: 23320 Affiliation Phone: Not reported Affiliation Type Desc: Facility Mailing Address Entity Name: Mailing Address Entity Title: Not reported Affiliation Address: 500 Volvo Pkwy EH&S Affiliation City: Chesapeake Affiliation State: VA Affiliation Country: Not reported Affiliation Zip: 23320 Affiliation Phone: Not reported Name: SMART & FINAL CC719 Address: 25050 ALESSANDRO BLVD STE B City,State,Zip: MORENO VALLEY, CA 92553 Site ID: 333798 CERS ID: 10634359 CERS Description: **Chemical Storage Facilities** Violations: Site ID: 333798 Site Name: Smart & Final cc719 Violation Date: 01-15-2020 22 CCR 12 66262.40(a) - California Code of Regulations, Title 22, Citation: Chapter 12, Section(s) 66262.40(a) Violation Description: Failure to keep a copy of each properly signed manifest for at least three years from the date the waste was accepted by the initial transporter. The manifest signed at the time the waste was accepted for transport shall be kept until receiving a signed copy from the designated facility which received the waste. Returned to compliance on 01/15/2020. OBSERVATION: Observed manifest Violation Notes: number 012440345 & 012440346 dated 1-24-2019, 010799505 dated 2-21-2018 with no matching TSDF-signed copy. CORRECTIVE ACTION: Owner/operator shall locate TSDF-signed copy of aforementioned manifest. Violation Division: Riverside County Department of Env Health Violation Program: HW CERS Violation Source: Site ID: 333798 Site Name: Smart & Final cc719 Violation Date: 03-10-2016 Citation: 22 CCR 12 66262.12 - California Code of Regulations, Title 22, Chapter 12, Section(s) 66262.12 Violation Description: Failure to obtain and/or maintain an Active EPA ID. Violation Notes: Returned to compliance on 04/13/2016. Violation Division: Riverside County Department of Env Health

Database(s)

EDR ID Number EPA ID Number

DOLLAR TREE #05497 (Continued)

Violation Program: Violation Source:	HW CERS
Evaluation:	
Eval General Type:	Compliance Evaluation Inspection
Eval Date:	01-15-2020
Violations Found:	Yes
Eval Type:	Routine done by local agency
Eval Notes:	Facility is a grocery store. Hazardous waste stored on site: Various
Eval Notes.	retail hazardous waste. Hazardous waste is handled by management only.
Eval Division:	Riverside County Department of Env Health
Eval Program:	HW
Eval Source:	CERS
Eval Source.	CENS
Eval General Type:	Compliance Evaluation Inspection
Eval Date:	03-10-2016
Violations Found:	Yes
Eval Type:	Routine done by local agency
Eval Notes:	New Facility Inspection
Eval Division:	Riverside County Department of Env Health
Eval Program:	HW
Eval Source:	CERS
Eval General Type:	Other/Unknown
Eval Date:	04-13-2016
Violations Found:	No
Eval Type:	Other, not routine, done by local agency
Eval Notes:	Cleared violations
Eval Division:	Riverside County Department of Env Health
Eval Program:	HW
Eval Source:	CERS
Enforcement Action:	
Site ID:	333798
Site Name:	Smart & Final cc719
Site Address:	25050 ALESSANDRO BLVD STE B
Site City:	MORENO VALLEY
Site Zip:	92553
Enf Action Date:	03-10-2016
Enf Action Type:	Notice of Violation (Unified Program)
Enf Action Description:	
Enf Action Notes:	Notice of Violation Issued by the Inspector at the Time of Inspection Not reported
Enf Action Division:	Riverside County Department of Env Health
Enf Action Program:	HW
Enf Action Source:	CERS
Affiliation:	
Affiliation Type Desc:	Environmental Contact
Entity Name:	Darryl Dinson
Entity Title:	Not reported
Affiliation Address:	P.O. Box 512377
Affiliation City:	Los Angeles
Affiliation State:	CA
Affiliation Country:	Not reported
Affiliation Zip:	90051-0377
Affiliation Phone:	Not reported

Database(s)

EDR ID Number **EPA ID Number**

DOLLAR TREE #05497 (Continued)

Affiliation Type Desc: Identification Signer Darryl Dinson Entity Name: Entity Title: Environmental Health Compliance Manager Affiliation Address: Not reported Affiliation City: Not reported Affiliation State: Not reported Affiliation Country: Not reported Affiliation Zip: Not reported Affiliation Phone: Not reported Affiliation Type Desc: **Document Preparer** Entity Name: Darryl Dinson Entity Title: Not reported Affiliation Address: Not reported Affiliation City: Not reported Not reported Affiliation State: Affiliation Country: Not reported Affiliation Zip: Not reported Affiliation Phone: Not reported Affiliation Type Desc: Legal Owner SMART & FINAL STORES LLC Entity Name: Entity Title: Not reported Affiliation Address: P.O. Box 512377 Affiliation City: Los Angeles Affiliation State: CA Affiliation Country: United States Affiliation Zip: 90051-0377 (323) 869-7500 Affiliation Phone: Affiliation Type Desc: Operator Entity Name: Smart & Final #719 Entity Title: Not reported Affiliation Address: Not reported Affiliation City: Not reported Affiliation State: Not reported Affiliation Country: Not reported Affiliation Zip: Not reported (951) 242-3787 Affiliation Phone: Parent Corporation Affiliation Type Desc: Entity Name: Smart and Final Stores Entity Title: Not reported Affiliation Address: Not reported Affiliation City: Not reported Affiliation State: Not reported Affiliation Country: Not reported Affiliation Zip: Not reported Affiliation Phone: Not reported **CUPA** District Affiliation Type Desc: Entity Name: **Riverside Cnty Env Health** Entity Title: Not reported Affiliation Address: 4065 County Circle Drive, Room 104 Affiliation City: Riverside Affiliation State: CA Affiliation Country: Not reported

Database(s)

EDR ID Number **EPA ID Number**

Affiliation Zip:
Affiliation Phone:

Affiliation Type Desc: Entity Name: Entity Title: Affiliation Address: Affiliation City: Affiliation State: Affiliation Country: Affiliation Zip: Affiliation Phone:

Transporter Activity:

Transfer Facility Activity:

Off-Site Waste Receipt:

Recycler Activity with Storage:

Underground Injection Control:

Small Quantity On-Site Burner Exemption:

Smelting Melting and Refining Furnace Exemption:

92503 (951) 358-5055

Facility Mailing Address Mailing Address Not reported P.O. Box 512377 Los Angeles CA Not reported 90051-0377 Not reported

C9 WSW 1/8-1/4 0.176 mi. 929 ft.	SMART & FINAL #719 25050 ALESSANDRO BLVD MORENO VALLEY, CA 92553 Site 2 of 10 in cluster C		RCRA NonGen / NLR	1024850423 CAL000407963
Relative: Higher Actual: 1569 ft.	RCRA NonGen / NLR: Date Form Received by Agency: Handler Name: Handler Address: Handler City,State,Zip: EPA ID: Contact Name: Contact Address: Contact City,State,Zip: Contact Telephone: Contact Telephone: Contact Fax: Contact Title: EPA Region: Land Type: Federal Waste Generator Description Non-Notifier: Biennial Report Cycle: Accessibility: Active Site Indicator: State District Owner: State District: Mailing Address: Mailing City,State,Zip: Owner Name: Owner Type: Short-Term Generator Activity: Importer Activity: Mixed Waste Generator:	SMART & FINAL #719	2015-06-24 00:00:00.0 25050 ALESSANDRO BLVD MORENO VALLEY, CA 92553-4388 CAL000407963 DARRYL DINSON 600 CITADEL DR COMMERCE, CA 90040-1562 323-869-7704 323-869-7704 323-869-7864 DARRYL.DINSON@SMARTANDFINNOT reported Not RESCA 90051-0000 SMART & FINAL STORES CORP Other DARRYL DINSON Other No No	

No

No

No

No

No

No

No

Database(s)

EDR ID Number EPA ID Number

1024850423

SMART & FINAL #719 (Continued)

Handler - Owner Operator: Owner/Operator Indicator:

Legal Status:

Owner/Operator Name:

Date Became Current:

Owner/Operator Address:

Owner/Operator City,State,Zip:

Owner/Operator Telephone Ext:

Owner/Operator Telephone:

Date Ended Current:

Universal Waste Indicator:	Yes
Universal Waste Destination Facility:	Yes
Federal Universal Waste:	No
Active Site Fed-Reg Treatment Storage and Disposal Facility:	Not reported
Active Site Converter Treatment storage and Disposal Facility:	Not reported
Active Site State-Reg Treatment Storage and Disposal Facility:	Not reported
Active Site State-Reg Handler:	
Federal Facility Indicator:	Not reported
Hazardous Secondary Material Indicator:	N
Sub-Part K Indicator:	Not reported
Commercial TSD Indicator:	No
Treatment Storage and Disposal Type:	Not reported
2018 GPRA Permit Baseline:	Not on the Baseline
2018 GPRA Renewals Baseline:	Not on the Baseline
Permit Renewals Workload Universe:	Not reported
Permit Workload Universe:	Not reported
Permit Progress Universe:	Not reported
Post-Closure Workload Universe:	Not reported
Closure Workload Universe:	Not reported
202 GPRA Corrective Action Baseline:	No
Corrective Action Workload Universe:	No
Subject to Corrective Action Universe:	No
Non-TSDFs Where RCRA CA has Been Imposed Universe:	No
TSDFs Potentially Subject to CA Under 3004 (u)/(v) Universe:	No
TSDFs Only Subject to CA under Discretionary Auth Universe:	No
Corrective Action Priority Ranking:	No NCAPS ranking
Environmental Control Indicator:	No
Institutional Control Indicator:	No
Human Exposure Controls Indicator:	N/A
Groundwater Controls Indicator:	N/A
Operating TSDF Universe:	Not reported
Full Enforcement Universe:	Not reported
Significant Non-Complier Universe:	No
Unaddressed Significant Non-Complier Universe:	No
Addressed Significant Non-Complier Universe:	No
Significant Non-Complier With a Compliance Schedule Universe:	No
Financial Assurance Required:	Not reported
Handler Date of Last Change:	2018-09-06 17:06:19.0
Recognized Trader-Importer:	No
Recognized Trader-Exporter:	No
Importer of Spent Lead Acid Batteries:	No
Exporter of Spent Lead Acid Batteries:	No
Recycler Activity Without Storage:	No
Manifest Broker:	No
Sub-Part P Indicator:	No

Not reported Not reported 600 CITADEL DR COMMERCE, CA 90040-1562 323-869-7704 Not reported

Operator DARRYL DINSON

Other

TC6575842.2s Page 33

C10

wsw

1/8-1/4

0.176 mi. 929 ft.

MAP FINDINGS

Database(s)

EDR ID Number **EPA ID Number**

SMART & FINAL #719 (Continued)

Owner/Operator Fax: Not reported Not reported Owner/Operator Email: Owner/Operator Indicator: Owner Owner/Operator Name: SMART & FINAL STORES CORP Legal Status: Other Date Became Current: Not reported Not reported Date Ended Current: Owner/Operator Address: 600 CITADEL DR Owner/Operator City,State,Zip: COMMERCE, CA 90040-0000 323-869-6210 Owner/Operator Telephone: Owner/Operator Telephone Ext: Not reported Owner/Operator Fax: Not reported Owner/Operator Email: Not reported Historic Generators: Receive Date: 2015-06-24 00:00:00.0 Handler Name: SMART & FINAL #719 Federal Waste Generator Description: Not a generator, verified State District Owner: Not reported Large Quantity Handler of Universal Waste: No Recognized Trader Importer: No Recognized Trader Exporter: No Spent Lead Acid Battery Importer: No Spent Lead Acid Battery Exporter: No Current Record: Yes Non Storage Recycler Activity: Not reported Electronic Manifest Broker: Not reported List of NAICS Codes and Descriptions: NAICS Code: 45291 NAICS Description: WAREHOUSE CLUBS AND SUPERCENTERS Facility Has Received Notices of Violations: Violations: No Violations Found **Evaluation Action Summary: Evaluations:** No Evaluations Found DOLLAR TREE #05497 RCRA NonGen / NLR 1024843241 25050 ALESSANDRO BLVD STE A **MORENO VALLEY, CA 92553** Site 3 of 10 in cluster C

Relative: RCRA NonGen / NLR: Higher Date Form Received by Agency: 2014-02-26 00:00:00.0 Handler Name: DOLLAR TREE #05497 Actual: 25050 ALESSANDRO BLVD STE A 1569 ft. Handler Address: Handler City,State,Zip: MORENO VALLEY, CA 92553-4313 EPA ID: CAL000394439 Contact Name: ANGELA JONES Contact Address: 500 VOLVO PKWY Contact City,State,Zip: CHESAPEAKE, VA 23320-1604 Contact Telephone: 757-321-5761

1024850423

CAL000394439

Database(s) EPA ID N

EDR ID Number EPA ID Number

DOLLAR TREE #05497 (Continued)

Contact Fax: Contact Email: Contact Title: EPA Region: Land Type: Federal Waste Generator Description: Non-Notifier: **Biennial Report Cycle:** Accessibility: Active Site Indicator: State District Owner: State District: Mailing Address: Mailing City, State, Zip: Owner Name: Owner Type: **Operator Name:** Operator Type: Short-Term Generator Activity: Importer Activity: Mixed Waste Generator: Transporter Activity: Transfer Facility Activity: Recycler Activity with Storage: Small Quantity On-Site Burner Exemption: Smelting Melting and Refining Furnace Exemption: **Underground Injection Control:** Off-Site Waste Receipt: Universal Waste Indicator: Universal Waste Destination Facility: Federal Universal Waste: Active Site Fed-Reg Treatment Storage and Disposal Facility: Active Site Converter Treatment storage and Disposal Facility: Active Site State-Reg Treatment Storage and Disposal Facility: Active Site State-Reg Handler: Federal Facility Indicator: Hazardous Secondary Material Indicator: Ν Sub-Part K Indicator: Commercial TSD Indicator: Treatment Storage and Disposal Type: 2018 GPRA Permit Baseline: 2018 GPRA Renewals Baseline: Permit Renewals Workload Universe: Permit Workload Universe: Permit Progress Universe: Post-Closure Workload Universe: Closure Workload Universe: 202 GPRA Corrective Action Baseline: Corrective Action Workload Universe: Subject to Corrective Action Universe: Non-TSDFs Where RCRA CA has Been Imposed Universe: TSDFs Potentially Subject to CA Under 3004 (u)/(v) Universe: TSDFs Only Subject to CA under Discretionary Auth Universe: Corrective Action Priority Ranking: Environmental Control Indicator: Institutional Control Indicator: No Human Exposure Controls Indicator: N/A 1024843241

757-321-5160 AJONES@DOLLARTREE.COM Not reported 09 Not reported Not a generator, verified Not reported Not reported Not reported Handler Activities Not reported Not reported 500 VOLVO PKWY CHESAPEAKE, VA 23320-1604 DOLLAR TREE STORES, INC. Other ANGELA JONES Other No Yes Yes No Not reported Not reported Not reported Not reported Not reported No Not reported Not on the Baseline Not on the Baseline Not reported Not reported Not reported Not reported Not reported No No No No No No No NCAPS ranking No

A

Database(s)

EDR ID Number EPA ID Number

DOLLAR TREE #05497 (Continued)

Groundwater Controls Indicator:	N/A
Operating TSDF Universe:	Not reported
Full Enforcement Universe:	Not reported
Significant Non-Complier Universe:	No
Unaddressed Significant Non-Complier Universe:	No
Addressed Significant Non-Complier Universe:	No
Significant Non-Complier With a Compliance Schedule Universe:	No
Financial Assurance Required:	Not reported
Handler Date of Last Change:	2018-09-06 17:03:59.0
Recognized Trader-Importer:	No
Recognized Trader-Exporter:	No
Importer of Spent Lead Acid Batteries:	No
Exporter of Spent Lead Acid Batteries:	No
Recycler Activity Without Storage:	No
Manifest Broker:	No
Sub-Part P Indicator:	No

Handler - Owner Operator: Owner/Operator Indicator: Owner/Operator Name: Legal Status: Date Became Current: Date Ended Current: Owner/Operator Address: Owner/Operator City,State,Zip: Owner/Operator Telephone: Owner/Operator Telephone Ext: Owner/Operator Fax: Owner/Operator Email:

Owner/Operator Indicator: Owner/Operator Name: Legal Status: Date Became Current: Date Ended Current: Owner/Operator Address: Owner/Operator City,State,Zip: Owner/Operator Telephone: Owner/Operator Telephone Ext: Owner/Operator Fax: Owner/Operator Email:

Historic Generators: Receive Date: Handler Name: DOLLAR TREE #05497 Federal Waste Generator Description: State District Owner: Large Quantity Handler of Universal Waste: Recognized Trader Importer: Recognized Trader Exporter: Spent Lead Acid Battery Importer: Spent Lead Acid Battery Exporter: Current Record: Non Storage Recycler Activity: Electronic Manifest Broker: Operator ANGELA JONES Other Not reported 500 VOLVO PKWY CHESAPEAKE, VA 23320-1604 757-321-5761 Not reported Not reported Not reported

Owner DOLLAR TREE STORES, INC. Other Not reported 500 VOLVO PKWY CHESAPEAKE, VA 23320-1604 757-321-5000 Not reported Not reported Not reported

2014-02-26 00:00:00.0

Not a generator, verified Not reported No No No No Yes Not reported Not reported

Map ID		MAP FINE	DINGS		
Direction Distance Elevation	Site			Database(s)	EDR ID Number EPA ID Number
	DOLLAR TREE #05497 (Co List of NAICS Codes and I NAICS Code: NAICS Description:	Descriptions: 45299	NERAL MERCHANDISE S	TORES	1024843241
	Facility Has Received Noti Violations:		No Violations Found		
	Evaluation Action Summar Evaluations:	y:	No Evaluations Found		
C11 WSW 1/8-1/4 0.204 mi. 1079 ft.	UNOCAL #6962 25025 ALESSANDRO BLVD MORENO VALLEY, CA 923 Site 4 of 10 in cluster C			SWEEPS UST CA FID UST	S101590260 N/A
Relative: Higher Actual: 1569 ft.	SWEEPS UST: Name: Address: City: Status: Comp Number: Number: Board Of Equalization: Referral Date: Action Date: Created Date: Owner Tank Id: SWRCB Tank Id: Tank Status: Capacity: Active Date: Tank Use: STG: Content: Number Of Tanks: Name: Address: City: Status: Comp Number: Number: Board Of Equalization: Referral Date: Action Date: Created Date: Owner Tank Id: SWRCB Tank Id: SWRCB Tank Id: Tank Status: Capacity: Active Date: Tank Use: STG: Owner Tank Id: SWRCB Tank Id: Tank Status: Capacity: Active Date: Tank Use: STG:	11-19-92 11-19-92 06-14-89 6962-34 33-000-013580-000001 A 500 11-19-92 OIL W WASTE OIL 3 UNOCAL #6962 25025 ALESSANDRO BLVD MORENO VALLEY Active 13580 1			

P REG UNLEADED

Content:

Database(s)

EDR ID Number EPA ID Number

UNOCAL #6962 (Continued)

Number Of Tanks:	Not reported
Name: Address: City: Status: Comp Number: Number: Board Of Equalization Referral Date: Action Date: Created Date: Owner Tank Id: SWRCB Tank Id: Tank Status: Capacity: Active Date: Tank Use: STG: Content: Number Of Tanks:	UNOCAL #6962 25025 ALESSANDRO BLVD MORENO VALLEY Active 13580 1 44-001057 11-19-92 11-19-92 06-14-89 6962-11 33-000-013580-000003 A 12000 11-19-92 M.V. FUEL P REG UNLEADED Not reported
CA FID UST: Facility ID: Regulated By: Regulated ID: Cortese Code: SIC Code: Facility Phone: Mail To: Mailing Address: Mailing Address 2: Mailing Address 2: Mailing Address 2: Mailing City,St,Zip: Contact: Contact Phone: DUNs Number: NPDES Number: EPA ID: Comments: Status:	33006891 UTNKA Not reported Not reported Not reported Not reported P O BOX 7600 Not reported MORENO VALLEY 92388 Not reported Not reported Active

D12 WALGREENS #5527

	WALGREENS #3327
WSW	25011 ALESSANDRO BLVD
1/8-1/4	MORENO VALLEY, CA 92553
0.220 mi.	
1162 ft.	Site 1 of 2 in cluster D
Relative:	CERS HAZ WASTE:
Higher	Name:
Actual:	Address:
1569 ft.	City,State,Zip:
	Site ID:
	CERS ID:
	CERS Description:

Violations: Site ID: Site Name: WALGREENS #5527 25011 ALESSANDRO BLVD MORENO VALLEY, CA 92553 170003 10316233 Hazardous Waste Generator

170003 Walgreens #5527 CERS HAZ WASTE S113149206 HAZNET N/A HWTS

EDR ID Number Database(s) EPA ID Number

06

WALGREENS #5527 (Continued)	S11314920
Violation Date:	04-01-2019
Citation:	Un-Specified
Violation Description:	Business Plan Program - Operations/Maintenance - General Local Ordinance
Violation Notes:	Returned to compliance on 06/04/2019. OBSERVATION: Required NFPA-704 signs were not posted. CORRECTIVE ACTION: Owner/operator shall research chemical safety data sheets and post proper NFPA-704 signs. Signs shall be posted outside of the store and on the door leading to the office where the helium is store. Submit photos to this department.
Violation Division:	Riverside County Department of Env Health
Violation Program:	HMRRP
Violation Source:	CERS
Evaluation:	
Eval General Type:	Compliance Evaluation Inspection
Eval Date:	04-01-2019
Violations Found:	No
Eval Type:	Routine done by local agency
Eval Notes:	Facility is a retail store with pharmacy. Hazardous waste stored on site: various retail and pharmaceutical waste.
Eval Division:	Riverside County Department of Env Health
Eval Program:	HW
Eval Source:	CERS
Eval General Type:	Compliance Evaluation Inspection
Eval Date:	04-01-2019
Violations Found:	Yes
Eval Type:	Routine done by local agency
Eval Notes:	Facility is a retail store. Hazardous Materials stored on site: Helium
Eval Division:	Riverside County Department of Env Health HMRRP
Eval Program: Eval Source:	CERS
Eval Source.	CERS
Eval General Type:	Other/Unknown
Eval Date:	06-04-2019
Violations Found:	No
Eval Type:	Other, not routine, done by local agency
Eval Notes:	Reinspection following iriginal ispection on 4/1/2019
Eval Division: Eval Program:	Riverside County Department of Env Health HMRRP
Eval Source:	CERS
Eval General Type: Eval Date:	Compliance Evaluation Inspection 12-29-2015
Violations Found:	No
Eval Type:	Routine done by local agency
Eval Notes:	Not reported
Eval Division:	Riverside County Department of Env Health
Eval Program:	HMRRP
Eval Source:	CERS
Eval General Type:	Compliance Evaluation Inspection
Eval Date:	12-29-2015
Violations Found:	No
Eval Type:	Routine done by local agency
Eval Notes:	Not reported

Database(s)

EDR ID Number EPA ID Number

WALGREENS #5527 (Continued) S113149206 Eval Division: Riverside County Department of Env Health HW Eval Program: Eval Source: CERS Coordinates: Site ID: 170003 Walgreens #5527 Facility Name: Env Int Type Code: HWĞ Program ID: 10316233 Coord Name: Not reported Ref Point Type Desc: Center of a facility or station. 33.916660 Latitude: -117.225680 Longitude: Affiliation: Affiliation Type Desc: Identification Signer Entity Name: Tristan Guison, on behalf of Walgreen Co. Entity Title: Regulatory Compliance Specialist, Verisk 3E Affiliation Address: Not reported Affiliation City: Not reported Affiliation State: Not reported Affiliation Country: Not reported Affiliation Zip: Not reported Not reported Affiliation Phone: Affiliation Type Desc: Operator Entity Name: Walgreen Co. Entity Title: Not reported Affiliation Address: Not reported Affiliation City: Not reported Not reported Affiliation State: Affiliation Country: Not reported Affiliation Zip: Not reported Affiliation Phone: (847) 914-2264 Affiliation Type Desc: **CUPA** District Entity Name: **Riverside Cnty Env Health** Entity Title: Not reported Affiliation Address: 4065 County Circle Drive, Room 104 Affiliation City: Riverside Affiliation State: CA Affiliation Country: Not reported Affiliation Zip: 92503 Affiliation Phone: (951) 358-5055 Affiliation Type Desc: **Document Preparer** Entity Name: Tristan Guison, On behalf of Walgreen Co. Entity Title: Not reported Affiliation Address: Not reported Affiliation City: Not reported Affiliation State: Not reported Affiliation Country: Not reported Affiliation Zip: Not reported Affiliation Phone: Not reported Affiliation Type Desc: Parent Corporation

Database(s)

EDR ID Number EPA ID Number

S113149206

WALGREENS #5527 (Continued)

Year:

Tons:

Gepaid:

TSD EPA ID:

CA Waste Code:

Disposal Method:

Entity Name: Walgreens Not reported Entity Title: Affiliation Address: Not reported Affiliation City: Not reported Affiliation State: Not reported Affiliation Country: Not reported Affiliation Zip: Not reported Affiliation Phone: Not reported Affiliation Type Desc: Legal Owner Entity Name: Walgreen Co. Entity Title: Not reported 200 Wilmot Road Affiliation Address: Affiliation City: Deerfield Affiliation State: IL United States Affiliation Country: Affiliation Zip: 60015 (847) 914-2264 Affiliation Phone: Affiliation Type Desc: **Environmental Contact** Entity Name: Verisk3E, Regulatory Department/Walgreen Co. Entity Title: Not reported Affiliation Address: 3207 Grey Hawk Court, Suite 200 Affiliation City: Carlsbad Affiliation State: CA Affiliation Country: Not reported Affiliation Zip: 92010 Affiliation Phone: Not reported Affiliation Type Desc: Facility Mailing Address Entity Name: Mailing Address Entity Title: Not reported Affiliation Address: Verisk 3E, Regulatory Dept/Walgreen Co., 3207 Grey Hawk Ct, Ste 200 Affiliation City: Carlsbad Affiliation State: CA Affiliation Country: Not reported 92010 Affiliation Zip: Affiliation Phone: Not reported HAZNET: Name: WALGREENS #5527 Address: 25011 ALESSANDRO BLVD Address 2: Not reported City,State,Zip: MORENO VALLEY, CA 920100000 **KARINA ROMERO** Contact: Telephone: 7606028700 Mailing Name: Not reported 3207 GREY HAWK CT. SUITE 200 Mailing Address:

> 2019 CAL000323524 CAD008364432 311 - Pharmaceutical waste H141 - Storage, Bulking, And/Or Transfer Off Site--No Treatment/Reovery (H010-H129) Or (H131-H135) 0.25600

Database(s)

EDR ID Number **EPA ID Number**

WALGREENS #5527 (Continued)

S113149206 Year: 2019 Gepaid: CAL000323524 TSD EPA ID: AZR000515924 CA Waste Code: 331 - Off-specification, aged or surplus organics **Disposal Method:** H141 - Storage, Bulking, And/Or Transfer Off Site--No Treatment/Reovery (H010-H129) Or (H131-H135) Tons: 0.26400 2019 Year: Gepaid: CAL000323524 CAD008364432 TSD EPA ID: CA Waste Code: 122 - Alkaline solution without metals pH >= 12.5 H141 - Storage, Bulking, And/Or Transfer Off Site--No **Disposal Method:** Treatment/Reovery (H010-H129) Or (H131-H135) Tons: 0.01400 2019 Year: CAL000323524 Gepaid: TSD EPA ID: CAD008364432 CA Waste Code: 331 - Off-specification, aged or surplus organics **Disposal Method:** H141 - Storage, Bulking, And/Or Transfer Off Site--No Treatment/Reovery (H010-H129) Or (H131-H135) Tons: 0.03700 Year: 2019 CAL000323524 Gepaid: TSD EPA ID: NVD980895338 CA Waste Code: 131 - Aqueous solution (2 < pH < 12.5) containing reactive anions ... **Disposal Method:** H070 -0.00150 Tons: Year: 2019 Gepaid: CAL000323524 TSD EPA ID: NVD980895338 CA Waste Code: 331 - Off-specification, aged or surplus organics H141 - Storage, Bulking, And/Or Transfer Off Site--No **Disposal Method:** Treatment/Reovery (H010-H129) Or (H131-H135) Tons: 0.03150 Year: 2019 Gepaid: CAL000323524 TSD EPA ID: AZR000515924 CA Waste Code: 352 - Other organic solids **Disposal Method:** H141 - Storage, Bulking, And/Or Transfer Off Site--No Treatment/Reovery (H010-H129) Or (H131-H135) Tons: 0.17200 Year: 2019 Gepaid: CAL000323524 TSD EPA ID: CAD008364432 131 - Aqueous solution (2 < pH < 12.5) containing reactive anions ... CA Waste Code: **Disposal Method:** H141 - Storage, Bulking, And/Or Transfer Off Site--No Treatment/Reovery (H010-H129) Or (H131-H135) Tons: 0.00900 Year: 2019 Gepaid: CAL000323524

EDR ID Number Database(s) **EPA ID Number**

S113149206

WALGREENS #5527 (Continued)

TSD EPA ID:

Tons:

Year:

Tons:

Gepaid: TSD EPA ID:

INR000110197 311 - Pharmaceutical waste CA Waste Code: H141 - Storage, Bulking, And/Or Transfer Off Site--No **Disposal Method:** Treatment/Reovery (H010-H129) Or (H131-H135) 0.00100 2018 CAL000323524 CAD008364432 CA Waste Code: 331 - Off-specification, aged or surplus organics **Disposal Method:** H141 - Storage, Bulking, And/Or Transfer Off Site--No Treatment/Reovery (H010-H129) Or (H131-H135) 0.01200

> Click this hyperlink while viewing on your computer to access 82 additional CA HAZNET: record(s) in the EDR Site Report.

Additional Info: Year: Gen EPA ID:

> Shipment Date: Creation Date: Receipt Date: Manifest ID: Trans EPA ID: Trans Name: Trans 2 EPA ID: Trans 2 Name: TSDF EPA ID: Trans Name: TSDF Alt EPA ID: TSDF Alt Name: Waste Code Description: RCRA Code: Meth Code: Quantity Tons: Waste Quantity: Quantity Unit:

Additional Code 1: Additional Code 2: Additional Code 3: Additional Code 4: Additional Code 5:

Shipment Date: Creation Date: Receipt Date: Manifest ID: Trans EPA ID: Trans Name: Trans 2 EPA ID: Trans 2 Name: TSDF EPA ID: Trans Name:

2014 CAL000323524

20141205 3/19/2015 22:14:50 20141211 007330492FLE MNS000110924 STERICYCLE SPECIALTY WASTE SOLUTIONS INC CAD983649880 PSC ENVIRONMENTAL SERVICES OF POMONA LP CAD008364432 RHO CHEM LLC Not reported Not reported 311 - Pharmaceutical waste P075 H141 - Storage, Bulking, And/Or Transfer Off Site--No Treatment/Reovery (H010-H129) Or (H131-H135) 0.0005 1 Ρ Not reported Not reported Not reported Not reported Not reported 20141205 Not reported Not reported 007330492FLE MNS000110924 STERICYCLE SPECIALTY WASTE SOLUTIONS INC CAD983649880 PSC ENVIRONMENTAL SERVICES OF POMONA LP CAD008364432 RHO CHEM LLC

Database(s) EP/

EDR ID Number EPA ID Number

WALGREENS #5527 (Continued)

TSDF Alt EPA ID: TSDF Alt Name: Waste Code Description: RCRA Code: Meth Code: Quantity Tons: Waste Quantity: Quantity Unit: Additional Code 1: Additional Code 2: Additional Code 3: Additional Code 4: Additional Code 5: Shipment Date: Creation Date: Receipt Date: Manifest ID: Trans EPA ID: Trans Name: Trans 2 EPA ID: Trans 2 Name: TSDF EPA ID: Trans Name: TSDF Alt EPA ID: TSDF Alt Name: Waste Code Description: RCRA Code: Meth Code: Quantity Tons: Waste Quantity: Quantity Unit: Additional Code 1: Additional Code 2: Additional Code 3: Additional Code 4: Additional Code 5: Shipment Date: Creation Date: Receipt Date: Manifest ID: Trans EPA ID: Trans Name: Trans 2 EPA ID: Trans 2 Name: TSDF EPA ID: Trans Name: TSDF Alt EPA ID: **TSDF Alt Name:** Waste Code Description: RCRA Code: Meth Code:

S113149206 Not reported Not reported 181 - Other inorganic solid waste Organics Not reported H141 - Storage, Bulking, And/Or Transfer Off Site--No Treatment/Reovery (H010-H129) Or (H131-H135) 0.0105 21 Ρ Not reported Not reported Not reported Not reported Not reported 20141205 Not reported Not reported 007330492FLE MNS000110924 STERICYCLE SPECIALTY WASTE SOLUTIONS INC CAD983649880 PSC ENVIRONMENTAL SERVICES OF POMONA LP CAD008364432 RHO CHEM LLC Not reported Not reported 311 - Pharmaceutical waste P001 H141 - Storage, Bulking, And/Or Transfer Off Site--No Treatment/Reovery (H010-H129) Or (H131-H135) 0.0005 1 Ρ Not reported Not reported Not reported Not reported Not reported 20141205 Not reported Not reported 007330492FLE MNS000110924 STERICYCLE SPECIALTY WASTE SOLUTIONS INC CAD983649880 PSC ENVIRONMENTAL SERVICES OF POMONA LP CAD008364432 RHO CHEM LLC Not reported Not reported 131 - Aqueous solution (2 < pH < 12.5) containing reactive anions (azide, bromate, chlorate, cyanide, fluoride, hypochlorite, nitrite, perchlorate, and sulfide anions D001 H141 - Storage, Bulking, And/Or Transfer Off Site--No

0.001

Database(s)

EDR ID Number EPA ID Number

WALGREENS #5527 (Continued)

S113149206

Quantity Tons: Waste Quantity: Quantity Unit: Additional Code 1: Additional Code 2: Additional Code 3: Additional Code 4: Additional Code 5: Shipment Date: Creation Date: Receipt Date: Manifest ID: Trans EPA ID: Trans Name: Trans 2 EPA ID: Trans 2 Name: TSDF EPA ID: Trans Name: TSDF Alt EPA ID: TSDF Alt Name: Waste Code Description: RCRA Code: Meth Code: Quantity Tons: Waste Quantity: Quantity Unit: Additional Code 1: Additional Code 2: Additional Code 3: Additional Code 4: Additional Code 5: Shipment Date: Creation Date: Receipt Date: Manifest ID: Trans EPA ID: Trans Name: Trans 2 EPA ID: Trans 2 Name: TSDF EPA ID: Trans Name: TSDF Alt EPA ID: TSDF Alt Name: Waste Code Description: RCRA Code: Meth Code: Quantity Tons: Waste Quantity: Quantity Unit: Additional Code 1: Additional Code 2: Additional Code 3:

2 Ρ Not reported Not reported Not reported Not reported Not reported 20141205 Not reported Not reported 007330492FLE MNS000110924 STERICYCLE SPECIALTY WASTE SOLUTIONS INC CAD983649880 PSC ENVIRONMENTAL SERVICES OF POMONA LP CAD008364432 RHO CHEM LLC Not reported Not reported 311 - Pharmaceutical waste D024 H141 - Storage, Bulking, And/Or Transfer Off Site--No Treatment/Reovery (H010-H129) Or (H131-H135) 0.0005 1 Р Not reported Not reported Not reported Not reported Not reported 20141205 Not reported Not reported 007330492FLE MNS000110924 STERICYCLE SPECIALTY WASTE SOLUTIONS INC CAD983649880 PSC ENVIRONMENTAL SERVICES OF POMONA LP CAD008364432 RHO CHEM LLC Not reported Not reported 141 - Off-specification, aged, or surplus inorganics Not reported H141 - Storage, Bulking, And/Or Transfer Off Site--No Treatment/Reovery (H010-H129) Or (H131-H135) 0.0885 177 Р Not reported Not reported Not reported

Treatment/Reovery (H010-H129) Or (H131-H135)

Database(s)

EDR ID Number EPA ID Number

S113149206

WALGREENS #5527 (Continued)

Additional Code 4: Additional Code 5: Shipment Date: Creation Date: Receipt Date: Manifest ID: Trans EPA ID: Trans Name: Trans 2 EPA ID: Trans 2 Name: TSDF EPA ID: Trans Name: TSDF Alt EPA ID: **TSDF Alt Name:** Waste Code Description: RCRA Code: Meth Code: Quantity Tons: Waste Quantity: Quantity Unit: Additional Code 1: Additional Code 2: Additional Code 3: Additional Code 4: Additional Code 5: Shipment Date: Creation Date: Receipt Date: Manifest ID: Trans EPA ID: Trans Name: Trans 2 EPA ID: Trans 2 Name: TSDF EPA ID: Trans Name: TSDF Alt EPA ID: TSDF Alt Name: Waste Code Description: RCRA Code: Meth Code: Quantity Tons: Waste Quantity: Quantity Unit: Additional Code 1: Additional Code 2: Additional Code 3: Additional Code 4: Additional Code 5: Shipment Date:

Creation Date: Receipt Date: Manifest ID: Not reported Not reported 20141205 3/19/2015 22:14:50 20141211 007330492FLE MNS000110924 STERICYCLE SPECIALTY WASTE SOLUTIONS INC CAD983649880 PSC ENVIRONMENTAL SERVICES OF POMONA LP CAD008364432 RHO CHEM LLC Not reported Not reported 311 - Pharmaceutical waste D010 H141 - Storage, Bulking, And/Or Transfer Off Site--No Treatment/Reovery (H010-H129) Or (H131-H135) 0.0005 1 Ρ D007 Not reported Not reported Not reported Not reported 20141205 3/19/2015 22:14:50 20141211 007330492FLE MNS000110924 STERICYCLE SPECIALTY WASTE SOLUTIONS INC CAD983649880 PSC ENVIRONMENTAL SERVICES OF POMONA LP CAD008364432 RHO CHEM LLC Not reported Not reported 214 - Unspecified solvent mixture D001 H141 - Storage, Bulking, And/Or Transfer Off Site--No Treatment/Reovery (H010-H129) Or (H131-H135) 0.0015 3 Ρ Not reported Not reported Not reported Not reported Not reported 20141205 3/19/2015 22:14:50 20141211

007330492FLE

EDR ID Number Database(s) **EPA ID Number**

WALGREENS #5527 (Continued)

Year:

S113149206

Trans EPA ID: MNS000110924 STERICYCLE SPECIALTY WASTE SOLUTIONS INC Trans Name: Trans 2 EPA ID: CAD983649880 Trans 2 Name: PSC ENVIRONMENTAL SERVICES OF POMONA LP TSDF EPA ID: CAD008364432 RHO CHEM LLC Trans Name: TSDF Alt EPA ID: Not reported TSDF Alt Name: Not reported Waste Code Description: 214 - Unspecified solvent mixture RCRA Code: D001 H141 - Storage, Bulking, And/Or Transfer Off Site--No Meth Code: Treatment/Reovery (H010-H129) Or (H131-H135) Quantity Tons: 0.002 Waste Quantity: 4 Quantity Unit: Ρ Additional Code 1: Not reported Additional Code 2: Not reported Additional Code 3: Not reported Additional Code 4: Not reported Additional Code 5: Not reported Shipment Date: 20141110 Creation Date: Not reported Receipt Date: Not reported Manifest ID: 007330399FLE Trans EPA ID: MNS000110924 Trans Name: STERICYCLE SPECIALTY WASTE SOLUTIONS INC Trans 2 EPA ID: CAD983649880 PSC ENVIRONMENTAL SERVICES OF POMONA LP Trans 2 Name: TSDF EPA ID: CAD008364432 RHO CHEM LLC Trans Name: TSDF Alt EPA ID: Not reported **TSDF Alt Name:** Not reported Waste Code Description: 141 - Off-specification, aged, or surplus inorganics RCRA Code: Not reported Meth Code: H141 - Storage, Bulking, And/Or Transfer Off Site--No Treatment/Reovery (H010-H129) Or (H131-H135) Quantity Tons: 0.0245 Waste Quantity: 49 Quantity Unit: Ρ Additional Code 1: Not reported Additional Code 2: Not reported Additional Code 3: Not reported Additional Code 4: Not reported Additional Code 5: Not reported Additional Info: 2015 Gen EPA ID: CAL000323524 Shipment Date: 20151207 Creation Date: Not reported Receipt Date: Not reported Manifest ID: 008563277FLE Trans EPA ID: MNS000110924 Trans Name: STERICYCLE SPECIALTY WASTE SOLUTIONS INC Trans 2 EPA ID: CAD983649880

Database(s) EPA

EDR ID Number EPA ID Number

S113149206

WALGREENS #5527 (Continued)

Trans 2 Name: PSC ENVIRONMENTAL SERVICES LP TSDF EPA ID: CAD008364432 Trans Name: RHO CHEM LLC TSDF Alt EPA ID: Not reported **TSDF Alt Name:** Not reported - Not reported Waste Code Description: RCRA Code: Not reported Meth Code: H141 - Storage, Bulking, And/Or Transfer Off Site--No Treatment/Reovery (H010-H129) Or (H131-H135) Quantity Tons: 0.002 Waste Quantity: 4 Quantity Unit: Ρ Additional Code 1: Not reported Additional Code 2: Not reported Additional Code 3: Not reported Additional Code 4: Not reported Additional Code 5: Not reported Shipment Date: 20151207 3/22/2016 22:15:44 Creation Date: Receipt Date: 20151216 Manifest ID: 008563277FLE Trans EPA ID: MNS000110924 Trans Name: STERICYCLE SPECIALTY WASTE SOLUTIONS INC Trans 2 EPA ID: CAD983649880 Trans 2 Name: PSC ENVIRONMENTAL SERVICES LP TSDF EPA ID: CAD008364432 Trans Name: RHO CHEM LLC TSDF Alt EPA ID: Not reported TSDF Alt Name: Not reported 311 - Pharmaceutical waste Waste Code Description: RCRA Code: D024 Meth Code: H141 - Storage, Bulking, And/Or Transfer Off Site--No Treatment/Reovery (H010-H129) Or (H131-H135) Quantity Tons: 0.0005 Waste Quantity: 1 Quantity Unit: Ρ Additional Code 1: Not reported Additional Code 2: Not reported Additional Code 3: Not reported Additional Code 4: Not reported Additional Code 5: Not reported Shipment Date: 20151207 Creation Date: 3/22/2016 22:15:44 Receipt Date: 20151216 Manifest ID: 008563277FLE Trans EPA ID: MNS000110924 Trans Name: STERICYCLE SPECIALTY WASTE SOLUTIONS INC Trans 2 EPA ID: CAD983649880 Trans 2 Name: PSC ENVIRONMENTAL SERVICES LP TSDF EPA ID: CAD008364432 RHO CHEM LLC Trans Name: TSDF Alt EPA ID: Not reported TSDF Alt Name: Not reported Waste Code Description: 214 - Unspecified solvent mixture RCRA Code: D001

Not reported

EDR ID Number EPA ID Number

S113149206

Database(s)

WALGREENS #5527 (Continued)

Meth Code: Quantity Tons: Waste Quantity: Quantity Unit: Additional Code 1: Additional Code 2: Additional Code 3: Additional Code 4: Additional Code 5: Shipment Date: Creation Date: Receipt Date: Manifest ID: Trans EPA ID: Trans Name: Trans 2 EPA ID: Trans 2 Name: TSDF EPA ID: Trans Name: TSDF Alt EPA ID: TSDF Alt Name: Waste Code Description: RCRA Code: Meth Code: Quantity Tons: Waste Quantity: Quantity Unit: Additional Code 1: Additional Code 2: Additional Code 3: Additional Code 4: Additional Code 5: Shipment Date: Creation Date: Receipt Date: Manifest ID: Trans EPA ID: Trans Name: Trans 2 EPA ID: Trans 2 Name: TSDF EPA ID: Trans Name: TSDF Alt EPA ID: TSDF Alt Name: Waste Code Description: RCRA Code:

Quantity Tons: Waste Quantity: Quantity Unit: Additional Code 1: Additional Code 2:

Meth Code:

H141 - Storage, Bulking, And/Or Transfer Off Site--No Treatment/Reovery (H010-H129) Or (H131-H135) 0.003 6 Ρ Not reported Not reported Not reported Not reported Not reported 20151207 3/22/2016 22:15:44 20151216 008563277FLE MNS000110924 STERICYCLE SPECIALTY WASTE SOLUTIONS INC CAD983649880 PSC ENVIRONMENTAL SERVICES LP CAD008364432 RHO CHEM LLC Not reported Not reported 214 - Unspecified solvent mixture D001 H141 - Storage, Bulking, And/Or Transfer Off Site--No Treatment/Reovery (H010-H129) Or (H131-H135) 0.0025 5 Ρ Not reported Not reported Not reported Not reported Not reported 20151207 Not reported Not reported 008563277FLE MNS000110924 STERICYCLE SPECIALTY WASTE SOLUTIONS INC CAD983649880 PSC ENVIRONMENTAL SERVICES LP CAD008364432 RHO CHEM LLC Not reported Not reported 331 - Off-specification, aged, or surplus organics Not reported H141 - Storage, Bulking, And/Or Transfer Off Site--No Treatment/Reovery (H010-H129) Or (H131-H135) 0.04 80 Ρ Not reported

Not reported

Database(s)

EDR ID Number EPA ID Number

S113149206

WALGREENS #5527 (Continued)

Additional Code 3: Additional Code 4: Additional Code 5: Shipment Date: Creation Date: Receipt Date: Manifest ID: Trans EPA ID: Trans Name: Trans 2 EPA ID: Trans 2 Name: TSDF EPA ID: Trans Name: TSDF Alt EPA ID: **TSDF Alt Name:** Waste Code Description: RCRA Code: Meth Code: Quantity Tons: Waste Quantity: Quantity Unit: Additional Code 1: Additional Code 2: Additional Code 3: Additional Code 4: Additional Code 5: Shipment Date: Creation Date: Receipt Date: Manifest ID: Trans EPA ID: Trans Name: Trans 2 EPA ID: Trans 2 Name: TSDF EPA ID: Trans Name: TSDF Alt EPA ID: TSDF Alt Name: Waste Code Description: RCRA Code: Meth Code: Quantity Tons: Waste Quantity: Quantity Unit: Additional Code 1: Additional Code 2: Additional Code 3: Additional Code 4: Additional Code 5:

Shipment Date: Creation Date: Receipt Date:

Not reported Not reported 20151207 Not reported Not reported 008563277FLE MNS000110924 STERICYCLE SPECIALTY WASTE SOLUTIONS INC CAD983649880 PSC ENVIRONMENTAL SERVICES LP CAD008364432 RHO CHEM LLC Not reported Not reported - Not reported Not reported H141 - Storage, Bulking, And/Or Transfer Off Site--No Treatment/Reovery (H010-H129) Or (H131-H135) 0.028 56 Р Not reported Not reported Not reported Not reported Not reported 20151207 3/22/2016 22:15:44 20151216 008563277FLE MNS000110924 STERICYCLE SPECIALTY WASTE SOLUTIONS INC CAD983649880 PSC ENVIRONMENTAL SERVICES LP CAD008364432 RHO CHEM LLC Not reported Not reported 311 - Pharmaceutical waste D010 H141 - Storage, Bulking, And/Or Transfer Off Site--No Treatment/Reovery (H010-H129) Or (H131-H135) 0.0005 1 Ρ D007 Not reported Not reported Not reported Not reported 20151207 Not reported Not reported

EDR ID Number Database(s) EPA ID Number

WALGREENS #5527 (Continued)

Manifest ID: 008563277FLE MNS000110924 Trans EPA ID: Trans Name: Trans 2 EPA ID: CAD983649880 Trans 2 Name: TSDF EPA ID: CAD008364432 RHO CHEM LLC Trans Name: TSDF Alt EPA ID: Not reported TSDF Alt Name: Not reported Waste Code Description: RCRA Code: D002 Meth Code: Quantity Tons: 0.001 Waste Quantity: 2 Quantity Unit: Ρ Additional Code 1: Not reported Additional Code 2: Not reported Additional Code 3: Not reported Additional Code 4: Not reported Additional Code 5: Not reported Shipment Date: 20151207 Creation Date: Not reported Receipt Date: Not reported Manifest ID: 008563277FLE Trans EPA ID: MNS000110924 Trans Name: Trans 2 EPA ID: CAD983649880 Trans 2 Name: TSDF EPA ID: CAD008364432 Trans Name: RHO CHEM LLC TSDF Alt EPA ID: Not reported **TSDF Alt Name:** Not reported Waste Code Description: RCRA Code: P001 Meth Code: Quantity Tons: 0.0005 Waste Quantity: 1 Ρ Quantity Unit: Additional Code 1: Not reported Additional Code 2: Not reported Additional Code 3: Not reported Additional Code 4: Not reported Additional Code 5: Not reported Shipment Date: 20151109 Creation Date: 1/19/2016 22:15:12 Receipt Date: 20151116 Manifest ID: 008563145FLE Trans EPA ID: MNS000110924 Trans Name: Trans 2 EPA ID: CAD983649880 Trans 2 Name: TSDF EPA ID: CAD008364432 Trans Name: RHO CHEM LLC

STERICYCLE SPECIALTY WASTE SOLUTIONS INC PSC ENVIRONMENTAL SERVICES LP 122 - Alkaline solution without metals (pH > 12.5 H141 - Storage, Bulking, And/Or Transfer Off Site--No Treatment/Reovery (H010-H129) Or (H131-H135) STERICYCLE SPECIALTY WASTE SOLUTIONS INC PSC ENVIRONMENTAL SERVICES LP 311 - Pharmaceutical waste H141 - Storage, Bulking, And/Or Transfer Off Site--No Treatment/Reovery (H010-H129) Or (H131-H135) STERICYCLE SPECIALTY WASTE SOLUTIONS INC PSC ENVIRONMENTAL SERVICES LP

Database(s)

EDR ID Number EPA ID Number

S113149206

WALGREENS #5527 (Continued)

TSDF Alt EPA ID: TSDF Alt Name: Waste Code Description: RCRA Code: Meth Code: Quantity Tons: Waste Quantity: Quantity Unit: Additional Code 1: Additional Code 2: Additional Code 3: Additional Code 4: Additional Code 5: Additional Info: Year: Gen EPA ID: Shipment Date: Creation Date: Receipt Date: Manifest ID: Trans EPA ID: Trans Name: Trans 2 EPA ID: Trans 2 Name: TSDF EPA ID: Trans Name: TSDF Alt EPA ID: TSDF Alt Name: Waste Code Description: RCRA Code: Meth Code: Quantity Tons: Waste Quantity: Quantity Unit: Additional Code 1: Additional Code 2: Additional Code 3: Additional Code 4: Additional Code 5: Shipment Date: Creation Date: Receipt Date: Manifest ID: Trans EPA ID: Trans Name: Trans 2 EPA ID: Trans 2 Name: TSDF EPA ID: Trans Name: TSDF Alt EPA ID: **TSDF Alt Name:** Waste Code Description: Not reported Not reported 214 - Unspecified solvent mixture D001 H141 - Storage, Bulking, And/Or Transfer Off Site--No Treatment/Reovery (H010-H129) Or (H131-H135) 0.006 12 Ρ Not reported Not reported Not reported Not reported Not reported 2008 CAL000323524 20081103 4/3/2009 18:30:35 20081118 001109981FLE SCD987584778 SUMTER TRANSPORT COMPANY OKD981588791 TRIAD OHD083377010 ENVIRONMENTAL ENTERPRISES INC Not reported Not reported 214 - Unspecified solvent mixture D001 H141 - Storage, Bulking, And/Or Transfer Off Site--No Treatment/Reovery (H010-H129) Or (H131-H135) 0.004 8 Ρ Not reported Not reported Not reported Not reported Not reported 20080804 1/15/2009 18:30:42 20080822 001109708FLE SCD987584778 SUMTER TRANSPORT COMPANY OKD981588791 TRIAD TRANSPORT OHD083377010 ENVIRONMENTAL ENTERPRISES INC Not reported Not reported 135 - Unspecified aqueous solution

Database(s)

EDR ID Number EPA ID Number

S113149206

WALGREENS #5527 (Continued)

RCRA Code:

Meth Code: Quantity Tons: Waste Quantity: Quantity Unit: Additional Code 1: Additional Code 2: Additional Code 3: Additional Code 4: Additional Code 5: Shipment Date: Creation Date: Receipt Date: Manifest ID: Trans EPA ID: Trans Name: Trans 2 EPA ID: Trans 2 Name: TSDF EPA ID: Trans Name: TSDF Alt EPA ID: TSDF Alt Name: Waste Code Description: RCRA Code: Meth Code: Quantity Tons: Waste Quantity: Quantity Unit: Additional Code 1: Additional Code 2: Additional Code 3: Additional Code 4: Additional Code 5: Additional Info: Year: Gen EPA ID: Shipment Date: Creation Date: Receipt Date: Manifest ID: Trans EPA ID: Trans Name: Trans 2 EPA ID:

> Trans 2 Name: TSDF EPA ID:

Trans Name:

RCRA Code:

Meth Code:

TSDF Alt EPA ID:

Waste Code Description:

TSDF Alt Name:

Not reported - Not reported 0.0075 15 Ρ Not reported Not reported Not reported Not reported Not reported 20080222 8/20/2008 18:30:17 20080312 001105764FLE SCD987584778 SUMTER TRANSPORT COMPANY Not reported Not reported OHD083377010 ENVIRONMENTAL ENTERPRISES INC Not reported Not reported 135 - Unspecified aqueous solution Not reported - Not reported 0.004 8 Ρ Not reported Not reported Not reported Not reported Not reported 2013 CAL000323524 20131211 5/20/2014 22:14:51 20131231 005826719FLE MNS000110924 STERICYCLE SPECIALTY WASTE SOLUTIONS INC OKD981588791 TRIAD TRANSPORT INC INR000110197 STERICYCLE INC Not reported Not reported 131 - Aqueous solution (2 < pH < 12.5) containing reactive anions (azide, bromate, chlorate, cyanide, fluoride, hypochlorite, nitrite, perchlorate, and sulfide anions D001

H141 - Storage, Bulking, And/Or Transfer Off Site--No Treatment/Reovery (H010-H129) Or (H131-H135)

0.001

2

Database(s)

EDR ID Number EPA ID Number

WALGREENS #5527 (Continued)

Quantity Tons:

Waste Quantity:

Quantity Unit: Additional Code 1: Additional Code 2: Additional Code 3: Additional Code 4: Additional Code 5: Shipment Date: Creation Date: Receipt Date: Manifest ID: Trans EPA ID: Trans Name: Trans 2 EPA ID: Trans 2 Name: TSDF EPA ID: Trans Name: TSDF Alt EPA ID: TSDF Alt Name: Waste Code Description: RCRA Code: Meth Code: Quantity Tons: Waste Quantity: Quantity Unit: Additional Code 1: Additional Code 2: Additional Code 3: Additional Code 4: Additional Code 5: Shipment Date: Creation Date: Receipt Date: Manifest ID: Trans EPA ID: Trans Name: Trans 2 EPA ID: Trans 2 Name: TSDF EPA ID: Trans Name: TSDF Alt EPA ID: **TSDF Alt Name:** Waste Code Description: RCRA Code: Meth Code: Quantity Tons: Waste Quantity:

Quantity Unit: Additional Code 1: Additional Code 2: Additional Code 3: Additional Code 4: Ρ Not reported Not reported Not reported Not reported Not reported 20131211 5/20/2014 22:14:51 20131231 005826719FLE MNS000110924 STERICYCLE SPECIALTY WASTE SOLUTIONS INC OKD981588791 TRIAD TRANSPORT INC INR000110197 STERICYCLE INC Not reported Not reported 214 - Unspecified solvent mixture D001 H141 - Storage, Bulking, And/Or Transfer Off Site--No Treatment/Reovery (H010-H129) Or (H131-H135) 0.002 4 Ρ Not reported Not reported Not reported Not reported Not reported 20131211 5/20/2014 22:14:51 20131231 005826719FLE MNS000110924 STERICYCLE SPECIALTY WASTE SOLUTIONS INC OKD981588791 TRIAD TRANSPORT INC INR000110197 STERICYCLE INC Not reported Not reported 311 - Pharmaceutical waste P001 H141 - Storage, Bulking, And/Or Transfer Off Site--No Treatment/Reovery (H010-H129) Or (H131-H135) 0.0005 Ρ Not reported Not reported Not reported Not reported

5

Р

Database(s)

EDR ID Number **EPA ID Number**

WALGREENS #5527 (Continued)

Additional Code 5: Shipment Date: Creation Date: Receipt Date: Manifest ID: Trans EPA ID: Trans Name: Trans 2 EPA ID: Trans 2 Name: TSDF EPA ID: Trans Name: TSDF Alt EPA ID: **TSDF Alt Name:** Waste Code Description: RCRA Code: Meth Code: Quantity Tons: Waste Quantity: Quantity Unit: Additional Code 1: Additional Code 2: Additional Code 3: Additional Code 4: Additional Code 5: Shipment Date: Creation Date: Receipt Date: Manifest ID: Trans EPA ID: Trans Name: Trans 2 EPA ID: Trans 2 Name: TSDF EPA ID: Trans Name: TSDF Alt EPA ID: TSDF Alt Name: Waste Code Description: RCRA Code: Meth Code: Quantity Tons: Waste Quantity: Quantity Unit: Additional Code 1: Additional Code 2: Additional Code 3: Additional Code 4: Additional Code 5: Shipment Date: Creation Date: Receipt Date: Manifest ID: Trans EPA ID:

Trans Name:

Not reported 20131211 5/20/2014 22:14:51 20131231 005826719FLE MNS000110924 STERICYCLE SPECIALTY WASTE SOLUTIONS INC OKD981588791 TRIAD TRANSPORT INC INR000110197 STERICYCLE INC Not reported Not reported 214 - Unspecified solvent mixture D001 H141 - Storage, Bulking, And/Or Transfer Off Site--No Treatment/Reovery (H010-H129) Or (H131-H135) 0.0025 Not reported Not reported Not reported Not reported Not reported 20131118 3/31/2014 22:15:09 20131204 005139210FLE MNS000110924 STERICYCLE SPECIALTY WASTE SOLUTIONS INC

OKD981588791 TRIAD TRANSPORT INC INR000110197 STERICYCLE INC Not reported Not reported 331 - Off-specification, aged, or surplus organics Not reported - Not reported 0.0055 11 Ρ Not reported Not reported Not reported Not reported Not reported

20131118 Not reported Not reported 005139210FLE MNS000110924 STERICYCLE SPECIALTY WASTE SOLUTIONS INC

Database(s)

EDR ID Number EPA ID Number

S113149206

WALGREENS #5527 (Continued)

Trans 2 EPA ID: Trans 2 Name: TSDF EPA ID: Trans Name: TSDF Alt EPA ID: **TSDF Alt Name:** Waste Code Description: RCRA Code: Meth Code: Quantity Tons: Waste Quantity: Quantity Unit: Additional Code 1: Additional Code 2: Additional Code 3: Additional Code 4: Additional Code 5: Shipment Date: Creation Date: Receipt Date: Manifest ID: Trans EPA ID: Trans Name: Trans 2 EPA ID: Trans 2 Name: TSDF EPA ID: Trans Name: TSDF Alt EPA ID: TSDF Alt Name: Waste Code Description: RCRA Code: Meth Code: Quantity Tons: Waste Quantity: Quantity Unit: Additional Code 1: Additional Code 2: Additional Code 3: Additional Code 4: Additional Code 5: Shipment Date: Creation Date: Receipt Date: Manifest ID: Trans EPA ID: Trans Name: Trans 2 EPA ID: Trans 2 Name: TSDF EPA ID: Trans Name: TSDF Alt EPA ID: **TSDF Alt Name:** Waste Code Description: RCRA Code: Meth Code:

OKD981588791 TRIAD TRANSPORT INC INR000110197 STERICYCLE INC Not reported Not reported 331 - Off-specification, aged, or surplus organics Not reported - Not reported 0.01 20 Р Not reported Not reported Not reported Not reported Not reported 20131118 Not reported Not reported 005139210FLE MNS000110924 STERICYCLE SPECIALTY WASTE SOLUTIONS INC OKD981588791 TRIAD TRANSPORT INC INR000110197 STERICYCLE INC Not reported Not reported - Not reported Not reported - Not reported 0.06 120 Ρ Not reported Not reported Not reported Not reported Not reported 20131118 3/31/2014 22:15:09 20131204 005139210FLE MNS000110924 STERICYCLE SPECIALTY WASTE SOLUTIONS INC OKD981588791 TRIAD TRANSPORT INC INR000110197 STERICYCLE INC Not reported Not reported 214 - Unspecified solvent mixture D001 H141 - Storage, Bulking, And/Or Transfer Off Site--No

0.0055

11

Ρ

D001

0.007

14 Р

Database(s)

EDR ID Number **EPA ID Number**

WALGREENS #5527 (Continued)

Quantity Tons:

Quantity Unit:

Waste Quantity:

Additional Code 1:

Additional Code 2:

Additional Code 3:

Additional Code 4:

Additional Code 5:

Shipment Date:

Creation Date:

Receipt Date:

Trans EPA ID:

Trans 2 EPA ID:

Trans 2 Name: TSDF EPA ID:

Trans Name:

RCRA Code:

Quantity Tons:

Quantity Unit: Additional Code 1:

Waste Quantity:

Additional Code 2:

Additional Code 3:

Additional Code 4:

Additional Code 5:

Shipment Date:

Creation Date:

Receipt Date:

Trans EPA ID:

Trans 2 EPA ID:

Trans 2 Name:

TSDF EPA ID:

TSDF Alt EPA ID:

Waste Code Description:

TSDF Alt Name:

Trans Name:

RCRA Code:

Quantity Tons:

Quantity Unit:

Waste Quantity:

Additional Code 1: Additional Code 2:

Additional Code 3:

Meth Code:

Trans Name:

Manifest ID:

Meth Code:

TSDF Alt EPA ID:

Waste Code Description:

TSDF Alt Name:

Trans Name:

Manifest ID:

S113149206 Treatment/Reovery (H010-H129) Or (H131-H135) Not reported Not reported Not reported Not reported Not reported 20131118 3/31/2014 22:15:09 20131204 005139210FLE MNS000110924 STERICYCLE SPECIALTY WASTE SOLUTIONS INC OKD981588791 TRIAD TRANSPORT INC INR000110197 STERICYCLE INC Not reported Not reported 214 - Unspecified solvent mixture H141 - Storage, Bulking, And/Or Transfer Off Site--No Treatment/Reovery (H010-H129) Or (H131-H135) Not reported Not reported Not reported Not reported Not reported 20131118 3/31/2014 22:15:09 20131204 005139210FLE MNS000110924 STERICYCLE SPECIALTY WASTE SOLUTIONS INC OKD981588791 TRIAD TRANSPORT INC INR000110197 STERICYCLE INC Not reported Not reported 311 - Pharmaceutical waste H141 - Storage, Bulking, And/Or Transfer Off Site--No Treatment/Reovery (H010-H129) Or (H131-H135)

Р Not reported Not reported

P001

0.0005

1

Not reported

Database(s)

EDR ID Number EPA ID Number

S113149206

WALGREENS #5527 (Continued)

Additional Code 4: Additional Code 5:

Additional Info: Year: Gen EPA ID:

> Shipment Date: Creation Date: Receipt Date: Manifest ID: Trans EPA ID: Trans Name: Trans 2 EPA ID: Trans 2 Name: TSDF EPA ID: Trans Name: TSDF Alt EPA ID: TSDF Alt Name: Waste Code Description: RCRA Code: Meth Code: Quantity Tons: Waste Quantity: Quantity Unit: Additional Code 1: Additional Code 2: Additional Code 3: Additional Code 4: Additional Code 5:

> Shipment Date: Creation Date: Receipt Date: Manifest ID: Trans EPA ID: Trans 2 EPA ID: Trans 2 EPA ID: Trans 2 Name: TSDF EPA ID: Trans Name: TSDF Alt EPA ID: TSDF Alt Name: Waste Code Description: RCRA Code: Meth Code:

Quantity Tons: Waste Quantity: Quantity Unit: Additional Code 1: Additional Code 2: Additional Code 3: Additional Code 4: Additional Code 5: Not reported Not reported

> 2017 CAL000323524 20171206

7/19/2018 18:30:11 20171214 011323937FLE MNS000110924 STERICYCLE SPECIALTY WASTE SOLUTIONS INC CAR000217554 CRUZ CONTAINERS LOGISTICS INC CAD008364432 RHO CHEM LLC Not reported Not reported 311 - Pharmaceutical waste D010 H141 - Storage, Bulking, And/Or Transfer Off Site--No Treatment/Reovery (H010-H129) Or (H131-H135) 0.001 2 Ρ D007 Not reported Not reported Not reported Not reported 20171206 7/19/2018 18:30:11 20171214 011323937FLE MNS000110924 STERICYCLE SPECIALTY WASTE SOLUTIONS INC CAR000217554 CRUZ CONTAINERS LOGISTICS INC CAD008364432 RHO CHEM LLC Not reported Not reported 331 - Off-specification, aged, or surplus organics D001 H141 - Storage, Bulking, And/Or Transfer Off Site--No Treatment/Reovery (H010-H129) Or (H131-H135) 0.004 8 Ρ Not reported Not reported Not reported Not reported Not reported

Database(s)

EDR ID Number EPA ID Number

S113149206

WALGREENS #5527 (Continued)

Shipment Date: Creation Date: Receipt Date: Manifest ID: Trans EPA ID: Trans Name: Trans 2 EPA ID: Trans 2 Name: TSDF EPA ID: Trans Name: TSDF Alt EPA ID: TSDF Alt Name: Waste Code Description: RCRA Code: Meth Code: Quantity Tons: Waste Quantity: Quantity Unit: Additional Code 1: Additional Code 2: Additional Code 3: Additional Code 4: Additional Code 5: Shipment Date: Creation Date: Receipt Date: Manifest ID: Trans EPA ID: Trans Name: Trans 2 EPA ID: Trans 2 Name: TSDF EPA ID: Trans Name: TSDF Alt EPA ID: **TSDF Alt Name:** Waste Code Description: RCRA Code: Meth Code: Quantity Tons: Waste Quantity: Quantity Unit: Additional Code 1: Additional Code 2: Additional Code 3: Additional Code 4: Additional Code 5: Shipment Date: Creation Date: Receipt Date: Manifest ID: Trans EPA ID: Trans Name: Trans 2 EPA ID:

20171206 Not reported Not reported 011323937FLE MNS000110924 STERICYCLE SPECIALTY WASTE SOLUTIONS INC CAR000217554 CRUZ CONTAINERS LOGISTICS INC CAD008364432 RHO CHEM LLC Not reported Not reported 331 - Off-specification, aged, or surplus organics Not reported H141 - Storage, Bulking, And/Or Transfer Off Site--No Treatment/Reovery (H010-H129) Or (H131-H135) 0.0205 41 Р Not reported Not reported Not reported Not reported Not reported 20171206 Not reported Not reported 011323937FLE MNS000110924 STERICYCLE SPECIALTY WASTE SOLUTIONS INC CAR000217554 CRUZ CONTAINERS LOGISTICS INC CAD008364432 RHO CHEM LLC Not reported Not reported 352 - Other organic solids Not reported H141 - Storage, Bulking, And/Or Transfer Off Site--No Treatment/Reovery (H010-H129) Or (H131-H135) 0.005 10 Ρ Not reported Not reported Not reported Not reported Not reported 20171206 7/19/2018 18:30:11 20171214 011323937FLE MNS000110924 STERICYCLE SPECIALTY WASTE SOLUTIONS INC CAR000217554

Database(s)

EDR ID Number EPA ID Number

S113149206

WALGREENS #5527 (Continued)

Trans 2 Name: CRUZ CONTAINERS LOGISTICS INC TSDF EPA ID: CAD008364432 RHO CHEM LLC Trans Name: TSDF Alt EPA ID: Not reported **TSDF Alt Name:** Not reported 311 - Pharmaceutical waste Waste Code Description: RCRA Code: P001 Meth Code: H141 - Storage, Bulking, And/Or Transfer Off Site--No Treatment/Reovery (H010-H129) Or (H131-H135) Quantity Tons: 0.0005 Waste Quantity: 1 Quantity Unit: Ρ Additional Code 1: Not reported Additional Code 2: Not reported Additional Code 3: Not reported Additional Code 4: Not reported Additional Code 5: Not reported Shipment Date: 20171206 Creation Date: 7/19/2018 18:30:11 Receipt Date: 20171214 Manifest ID: 011323937FLE Trans EPA ID: MNS000110924 Trans Name: STERICYCLE SPECIALTY WASTE SOLUTIONS INC Trans 2 EPA ID: CAR000217554 Trans 2 Name: CRUZ CONTAINERS LOGISTICS INC TSDF EPA ID: CAD008364432 Trans Name: RHO CHEM LLC TSDF Alt EPA ID: Not reported TSDF Alt Name: Not reported Waste Code Description: 331 - Off-specification, aged, or surplus organics RCRA Code: D001 Meth Code: H141 - Storage, Bulking, And/Or Transfer Off Site--No Treatment/Reovery (H010-H129) Or (H131-H135) Quantity Tons: 0.0015 Waste Quantity: 3 Quantity Unit: Р Additional Code 1: Not reported Additional Code 2: Not reported Additional Code 3: Not reported Additional Code 4: Not reported Additional Code 5: Not reported 20171106 Shipment Date: Creation Date: Not reported Receipt Date: Not reported Manifest ID: 011322413FLE Trans EPA ID: MNS000110924 Trans Name: STERICYCLE SPECIALTY WASTE SOLUTIONS INC Trans 2 EPA ID: CAR000217554 CRUZ CONTAINERS LOGISTICS INC Trans 2 Name: TSDF EPA ID: CAD008364432 RHO CHEM LLC Trans Name: TSDF Alt EPA ID: Not reported TSDF Alt Name: Not reported 311 - Pharmaceutical waste Waste Code Description: RCRA Code: D010

EDR ID Number EPA ID Number

S113149206

Database(s)

WALGREENS #5527 (Continued)

Meth Code: Quantity Tons: Waste Quantity: Quantity Unit: Additional Code 1: Additional Code 2: Additional Code 3: Additional Code 4: Additional Code 5: Shipment Date: Creation Date: Receipt Date: Manifest ID: Trans EPA ID: Trans Name: Trans 2 EPA ID: Trans 2 Name: TSDF EPA ID: Trans Name: TSDF Alt EPA ID: TSDF Alt Name: Waste Code Description: RCRA Code: Meth Code: Quantity Tons: Waste Quantity: Quantity Unit: Additional Code 1: Additional Code 2: Additional Code 3: Additional Code 4: Additional Code 5: Shipment Date: Creation Date: Receipt Date: Manifest ID: Trans EPA ID: Trans Name: Trans 2 EPA ID: Trans 2 Name: TSDF EPA ID: Trans Name: TSDF Alt EPA ID: TSDF Alt Name: Waste Code Description: RCRA Code: Meth Code:

Quantity Tons: Waste Quantity: Quantity Unit: Additional Code 1: Additional Code 2: H141 - Storage, Bulking, And/Or Transfer Off Site--No Treatment/Reovery (H010-H129) Or (H131-H135) 0.0035 7 Р D007 Not reported Not reported Not reported Not reported 20171106 Not reported Not reported 011322413FLE MNS000110924 STERICYCLE SPECIALTY WASTE SOLUTIONS INC CAR000217554 CRUZ CONTAINERS LOGISTICS INC CAD008364432 RHO CHEM LLC Not reported Not reported 352 - Other organic solids Not reported H141 - Storage, Bulking, And/Or Transfer Off Site--No Treatment/Reovery (H010-H129) Or (H131-H135) 0.0095 19 Р Not reported Not reported Not reported Not reported Not reported 20171106 8/27/2018 18:30:14 20171115 011322413FLE MNS000110924 STERICYCLE SPECIALTY WASTE SOLUTIONS INC CAR000217554 CRUZ CONTAINERS LOGISTICS INC CAD008364432 RHO CHEM LLC Not reported Not reported 331 - Off-specification, aged, or surplus organics D001 H141 - Storage, Bulking, And/Or Transfer Off Site--No Treatment/Reovery (H010-H129) Or (H131-H135) 0.002 4 Р Not reported Not reported

Database(s)

EDR ID Number EPA ID Number

S113149206

WALGREENS #5527 (Continued)

Additional Code 3: Additional Code 4: Additional Code 5: Shipment Date: Creation Date: Receipt Date: Manifest ID: Trans EPA ID: Trans Name: Trans 2 EPA ID: Trans 2 Name: TSDF EPA ID: Trans Name: TSDF Alt EPA ID: TSDF Alt Name: Waste Code Description: RCRA Code: Meth Code: Quantity Tons: Waste Quantity: Quantity Unit: Additional Code 1: Additional Code 2: Additional Code 3: Additional Code 4: Additional Code 5: Additional Info: Year: Gen EPA ID: Shipment Date: Creation Date: Receipt Date: Manifest ID: Trans EPA ID: Trans Name: Trans 2 EPA ID: Trans 2 Name: TSDF EPA ID: Trans Name: TSDF Alt EPA ID: TSDF Alt Name: Waste Code Description: RCRA Code: Meth Code: Quantity Tons: Waste Quantity: Quantity Unit: Additional Code 1: Additional Code 2: Additional Code 3: Additional Code 4: Additional Code 5:

Not reported Not reported Not reported 20171106 8/27/2018 18:30:14 20171115 011322413FLE MNS000110924 STERICYCLE SPECIALTY WASTE SOLUTIONS INC CAR000217554 CRUZ CONTAINERS LOGISTICS INC CAD008364432 RHO CHEM LLC Not reported Not reported 331 - Off-specification, aged, or surplus organics D001 H141 - Storage, Bulking, And/Or Transfer Off Site--No Treatment/Reovery (H010-H129) Or (H131-H135) 0.002 4 Ρ Not reported Not reported Not reported Not reported Not reported 2010 CAL000323524 20101130 5/24/2011 18:30:12 20101213 004210604FLE MNS000110924 STERICYCLE SPECIALTY WASTE SOLUTIONS INC OKD981588791 TRIAD TRANSPORT INC OHD083377010 ENVIRONMENTAL ENTERPRISES INC Not reported Not reported 122 - Alkaline solution without metals (pH > 12.5 D002 H121 - Neutralization Only 0.0025 5 Ρ Not reported Not reported Not reported Not reported Not reported

Database(s) El

EDR ID Number EPA ID Number

S113149206

WALGREENS #5527 (Continued)

Shipment Date: Creation Date: Receipt Date: Manifest ID: Trans EPA ID: Trans Name: Trans 2 EPA ID: Trans 2 Name: TSDF EPA ID: Trans Name: TSDF Alt EPA ID: TSDF Alt Name: Waste Code Description: RCRA Code: Meth Code: Quantity Tons: Waste Quantity: Quantity Unit: Additional Code 1: Additional Code 2: Additional Code 3: Additional Code 4: Additional Code 5: Shipment Date: Creation Date: Receipt Date: Manifest ID: Trans EPA ID: Trans Name: Trans 2 EPA ID: Trans 2 Name: TSDF EPA ID: Trans Name: TSDF Alt EPA ID: TSDF Alt Name: Waste Code Description: RCRA Code: Meth Code: Quantity Tons: Waste Quantity: Quantity Unit: Additional Code 1: Additional Code 2: Additional Code 3: Additional Code 4: Additional Code 5: Shipment Date: Creation Date: Receipt Date: Manifest ID: Trans EPA ID: Trans Name:

Trans 2 EPA ID:

Trans 2 Name: TSDF EPA ID: 20101130 Not reported Not reported 004210604FLE MNS000110924 STERICYCLE SPECIALTY WASTE SOLUTIONS INC OKD981588791 TRIAD TRANSPORT INC OHD083377010 ENVIRONMENTAL ENTERPRISES INC Not reported Not reported - Not reported Not reported - Not reported 0.0015 3 Ρ Not reported Not reported Not reported Not reported Not reported 20101130 Not reported Not reported 004210604FLE MNS000110924 STERICYCLE SPECIALTY WASTE SOLUTIONS INC OKD981588791 TRIAD TRANSPORT INC OHD083377010 ENVIRONMENTAL ENTERPRISES INC Not reported Not reported - Not reported Not reported - Not reported 0.0035 7 Ρ Not reported Not reported Not reported Not reported Not reported 20101130 Not reported Not reported 004210604FLE MNS000110924 STERICYCLE SPECIALTY WASTE SOLUTIONS INC OKD981588791 TRIAD TRANSPORT INC OHD083377010

Database(s)

EDR ID Number EPA ID Number

S113149206

WALGREENS #5527 (Continued)

Trans Name: TSDF Alt EPA ID: TSDF Alt Name: Waste Code Description: RCRA Code: Meth Code: Quantity Tons: Waste Quantity: Quantity Unit: Additional Code 1: Additional Code 2: Additional Code 3: Additional Code 4: Additional Code 5: Shipment Date: Creation Date: Receipt Date: Manifest ID: Trans EPA ID: Trans Name: Trans 2 EPA ID: Trans 2 Name: TSDF EPA ID: Trans Name: TSDF Alt EPA ID: TSDF Alt Name: Waste Code Description: RCRA Code: Meth Code: Quantity Tons: Waste Quantity: Quantity Unit: Additional Code 1: Additional Code 2: Additional Code 3: Additional Code 4: Additional Code 5: Shipment Date: Creation Date: Receipt Date: Manifest ID: Trans EPA ID: Trans Name: Trans 2 EPA ID: Trans 2 Name: TSDF EPA ID: Trans Name: TSDF Alt EPA ID: TSDF Alt Name: Waste Code Description: RCRA Code: Meth Code: Quantity Tons: Waste Quantity: Quantity Unit:

ENVIRONMENTAL ENTERPRISES INC Not reported Not reported - Not reported Not reported - Not reported 0.0395 79 Р Not reported Not reported Not reported Not reported Not reported 20101130 Not reported Not reported 004210604FLE MNS000110924 STERICYCLE SPECIALTY WASTE SOLUTIONS INC OKD981588791 TRIAD TRANSPORT INC OHD083377010 ENVIRONMENTAL ENTERPRISES INC Not reported Not reported 135 - Unspecified aqueous solution Not reported - Not reported 0.0555 111 Not reported Not reported Not reported Not reported Not reported 20101130 Not reported Not reported 004210604FLE MNS000110924 STERICYCLE SPECIALTY WASTE SOLUTIONS INC OKD981588791 TRIAD TRANSPORT INC OHD083377010 ENVIRONMENTAL ENTERPRISES INC Not reported Not reported 311 - Pharmaceutical waste Not reported - Not reported 0.0215 43 Ρ

Not reported

Database(s)

EDR ID Number EPA ID Number

S113149206

WALGREENS #5527 (Continued)

Additional Code 1: Additional Code 2: Additional Code 3: Additional Code 4: Additional Code 5: Shipment Date: Creation Date: Receipt Date: Manifest ID: Trans EPA ID: Trans Name: Trans 2 EPA ID: Trans 2 Name: TSDF EPA ID: Trans Name: TSDF Alt EPA ID: TSDF Alt Name: Waste Code Description: RCRA Code: Meth Code: Quantity Tons: Waste Quantity: Quantity Unit: Additional Code 1: Additional Code 2: Additional Code 3: Additional Code 4: Additional Code 5: Shipment Date: Creation Date: Receipt Date: Manifest ID: Trans EPA ID: Trans Name: Trans 2 EPA ID: Trans 2 Name: TSDF EPA ID: Trans Name: TSDF Alt EPA ID: **TSDF Alt Name:** Waste Code Description: RCRA Code: Meth Code: Quantity Tons: Waste Quantity: Quantity Unit: Additional Code 1: Additional Code 2: Additional Code 3: Additional Code 4: Additional Code 5:

Shipment Date:

Not reported Not reported Not reported Not reported 20101130 5/24/2011 18:30:12 20101213 004210604FLE MNS000110924 STERICYCLE SPECIALTY WASTE SOLUTIONS INC OKD981588791 TRIAD TRANSPORT INC OHD083377010 ENVIRONMENTAL ENTERPRISES INC Not reported Not reported 214 - Unspecified solvent mixture D001 H061 - Fuel Blending Prior To Energy Recovery At Another Site 0.0095 19 Ρ Not reported Not reported Not reported Not reported Not reported 20101130 5/24/2011 18:30:12 20101213 004210604FLE MNS000110924 STERICYCLE SPECIALTY WASTE SOLUTIONS INC OKD981588791 TRIAD TRANSPORT INC OHD083377010 ENVIRONMENTAL ENTERPRISES INC Not reported Not reported 131 - Aqueous solution (2 < pH < 12.5) containing reactive anions (azide, bromate, chlorate, cyanide, fluoride, hypochlorite, nitrite, perchlorate, and sulfide anions D001 H071 - Chemical Reduction With Or Without Precipitation 0.0045 9 Ρ Not reported Not reported Not reported Not reported Not reported 20101130

Database(s) EPA ID N

EDR ID Number EPA ID Number

S113149206

WALGREENS #5527 (Continued)

Creation Date: Receipt Date: Manifest ID: Trans EPA ID: Trans Name: Trans 2 EPA ID: Trans 2 Name: TSDF EPA ID: Trans Name: TSDF Alt EPA ID: TSDF Alt Name: Waste Code Description: RCRA Code: Meth Code: Quantity Tons: Waste Quantity: Quantity Unit: Additional Code 1: Additional Code 2: Additional Code 3: Additional Code 4: Additional Code 5: Shipment Date: Creation Date: Receipt Date: Manifest ID: Trans EPA ID: Trans Name: Trans 2 EPA ID: Trans 2 Name: TSDF EPA ID: Trans Name: TSDF Alt EPA ID: TSDF Alt Name: Waste Code Description: RCRA Code: Meth Code: Quantity Tons: Waste Quantity: Quantity Unit: Additional Code 1: Additional Code 2: Additional Code 3: Additional Code 4: Additional Code 5: Additional Info: Year:

Shipment Date: Creation Date: Receipt Date: Manifest ID: Trans EPA ID:

Gen EPA ID:

5/24/2011 18:30:12 20101213 004210604FLE MNS000110924 STERICYCLE SPECIALTY WASTE SOLUTIONS INC OKD981588791 TRIAD TRANSPORT INC OHD083377010 ENVIRONMENTAL ENTERPRISES INC Not reported Not reported 214 - Unspecified solvent mixture D001 H050 - Energy Recovery At This Site--Use As Fuel(Includes On-Site Fuel Blending) 0.019 38 Ρ Not reported Not reported Not reported Not reported Not reported 20100825 2/8/2011 18:30:17 20100908 007263500JJK MNS000110924 STERICYCLE SPECIALTY WASTE SOLUTIONS INC OKD981588791 TRIAD TRANSPORT INC OHD083377010 ENVIRONMENTAL ENTERPRISES INC Not reported Not reported - Not reported Not reported - Not reported 0.006 12 Р Not reported Not reported Not reported Not reported Not reported 2016 CAL000323524 20151207 Not reported Not reported 008563277FLE MNS000110924

EDR ID Number Database(s) EPA ID Number

WALGREENS #5527 (Continued)

Trans Name: STERICYCLE SPECIALTY WASTE SOLUTIONS INC Trans 2 EPA ID: CAD983649880 Trans 2 Name: PSC ENVIRONMENTAL SERVICES LP TSDF EPA ID: CAD008364432 Trans Name: RHO CHEM LLC TSDF Alt EPA ID: Not reported **TSDF Alt Name:** Not reported 331 - Off-specification, aged, or surplus organics Waste Code Description: RCRA Code: Not reported Meth Code: H141 - Storage, Bulking, And/Or Transfer Off Site--No Treatment/Reovery (H010-H129) Or (H131-H135) Quantity Tons: 0.04 Waste Quantity: 80 Quantity Unit: Ρ Additional Code 1: Not reported Additional Code 2: Not reported Additional Code 3: Not reported Additional Code 4: Not reported Additional Code 5: Not reported Shipment Date: 20151207 Creation Date: 3/22/2016 22:15:44 Receipt Date: 20151216 Manifest ID: 008563277FLE Trans EPA ID: MNS000110924 Trans Name: STERICYCLE SPECIALTY WASTE SOLUTIONS INC Trans 2 EPA ID: CAD983649880 Trans 2 Name: PSC ENVIRONMENTAL SERVICES LP TSDF EPA ID: CAD008364432 RHO CHEM LLC Trans Name: TSDF Alt EPA ID: Not reported TSDF Alt Name: Not reported Waste Code Description: 311 - Pharmaceutical waste RCRA Code: D024 Meth Code: H141 - Storage, Bulking, And/Or Transfer Off Site--No Treatment/Reovery (H010-H129) Or (H131-H135) Quantity Tons: 0.0005 Waste Quantity: 1 Quantity Unit: Р Additional Code 1: Not reported Additional Code 2: Not reported Additional Code 3: Not reported Additional Code 4: Not reported Additional Code 5: Not reported Shipment Date: 20151207 Creation Date: 3/22/2016 22:15:44 Receipt Date: 20151216 Manifest ID: 008563277FLE Trans EPA ID: MNS000110924 Trans Name: STERICYCLE SPECIALTY WASTE SOLUTIONS INC Trans 2 EPA ID: CAD983649880 PSC ENVIRONMENTAL SERVICES LP Trans 2 Name: TSDF EPA ID: CAD008364432 Trans Name: RHO CHEM LLC TSDF Alt EPA ID: Not reported **TSDF Alt Name:** Not reported

S113149206

Database(s) EP

EDR ID Number EPA ID Number

S113149206

WALGREENS #5527 (Continued)

Waste Code Description: RCRA Code: Meth Code: Quantity Tons: Waste Quantity: Quantity Unit: Additional Code 1: Additional Code 2: Additional Code 3: Additional Code 4: Additional Code 5: Shipment Date: Creation Date: Receipt Date: Manifest ID: Trans EPA ID: Trans Name: Trans 2 EPA ID: Trans 2 Name: TSDF EPA ID: Trans Name: TSDF Alt EPA ID: **TSDF Alt Name:** Waste Code Description: RCRA Code: Meth Code: Quantity Tons: Waste Quantity: Quantity Unit: Additional Code 1: Additional Code 2: Additional Code 3: Additional Code 4: Additional Code 5: Shipment Date: Creation Date: Receipt Date: Manifest ID: Trans EPA ID: Trans Name: Trans 2 EPA ID: Trans 2 Name: TSDF EPA ID: Trans Name: TSDF Alt EPA ID: TSDF Alt Name: Waste Code Description: RCRA Code: Meth Code: Quantity Tons: Waste Quantity: Quantity Unit:

214 - Unspecified solvent mixture D001 H141 - Storage, Bulking, And/Or Transfer Off Site--No Treatment/Reovery (H010-H129) Or (H131-H135) 0.003 6 Ρ Not reported Not reported Not reported Not reported Not reported 20151207 3/22/2016 22:15:44 20151216 008563277FLE MNS000110924 STERICYCLE SPECIALTY WASTE SOLUTIONS INC CAD983649880 PSC ENVIRONMENTAL SERVICES LP CAD008364432 RHO CHEM LLC Not reported Not reported 214 - Unspecified solvent mixture D001 H141 - Storage, Bulking, And/Or Transfer Off Site--No Treatment/Reovery (H010-H129) Or (H131-H135) 0.0025 5 Р Not reported Not reported Not reported Not reported Not reported 20151207 3/22/2016 22:15:44 20151216 008563277FLE MNS000110924 STERICYCLE SPECIALTY WASTE SOLUTIONS INC CAD983649880 PSC ENVIRONMENTAL SERVICES LP CAD008364432 RHO CHEM LLC Not reported Not reported 311 - Pharmaceutical waste D010 H141 - Storage, Bulking, And/Or Transfer Off Site--No Treatment/Reovery (H010-H129) Or (H131-H135) 0.0005 1 Ρ

D007

Not reported

Database(s)

EDR ID Number EPA ID Number

WALGREENS #5527 (Continued)

Additional Code 1:

Additional Code 2: Additional Code 3: Additional Code 4: Additional Code 5: Shipment Date: Creation Date: Receipt Date: Manifest ID: Trans EPA ID: Trans Name: Trans 2 EPA ID: Trans 2 Name: TSDF EPA ID: Trans Name: TSDF Alt EPA ID: TSDF Alt Name: Waste Code Description: RCRA Code: Meth Code: Quantity Tons: Waste Quantity: Quantity Unit: Additional Code 1: Additional Code 2: Additional Code 3: Additional Code 4: Additional Code 5: Shipment Date: Creation Date: Receipt Date: Manifest ID: Trans EPA ID: Trans Name: Trans 2 EPA ID: Trans 2 Name: TSDF EPA ID: Trans Name: TSDF Alt EPA ID: **TSDF Alt Name:** Waste Code Description: RCRA Code: Meth Code: Quantity Tons: Waste Quantity: Quantity Unit: Additional Code 1: Additional Code 2: Additional Code 3: Additional Code 4: Additional Code 5:

Shipment Date:

Not reported Not reported Not reported 20151207 Not reported Not reported 008563277FLE MNS000110924 STERICYCLE SPECIALTY WASTE SOLUTIONS INC CAD983649880 PSC ENVIRONMENTAL SERVICES LP CAD008364432 RHO CHEM LLC Not reported Not reported 122 - Alkaline solution without metals (pH > 12.5 D002 H141 - Storage, Bulking, And/Or Transfer Off Site--No Treatment/Reovery (H010-H129) Or (H131-H135) 0.001 2 Р Not reported Not reported Not reported Not reported Not reported 20151207 Not reported Not reported 008563277FLE MNS000110924 STERICYCLE SPECIALTY WASTE SOLUTIONS INC CAD983649880 PSC ENVIRONMENTAL SERVICES LP CAD008364432 RHO CHEM LLC Not reported Not reported - Not reported Not reported H141 - Storage, Bulking, And/Or Transfer Off Site--No Treatment/Reovery (H010-H129) Or (H131-H135) 0.002 4 Ρ Not reported Not reported Not reported Not reported Not reported 20151207

S113149206

Database(s)

EDR ID Number EPA ID Number

S113149206

WALGREENS #5527 (Continued)

Creation Date: Receipt Date: Manifest ID: Trans EPA ID: Trans Name: Trans 2 EPA ID: Trans 2 Name: TSDF EPA ID: Trans Name: TSDF Alt EPA ID: TSDF Alt Name: Waste Code Description: RCRA Code: Meth Code: Quantity Tons: Waste Quantity: Quantity Unit: Additional Code 1: Additional Code 2: Additional Code 3: Additional Code 4: Additional Code 5: Shipment Date: Creation Date: Receipt Date: Manifest ID: Trans EPA ID: Trans Name: Trans 2 EPA ID: Trans 2 Name: TSDF EPA ID: Trans Name: TSDF Alt EPA ID: TSDF Alt Name: Waste Code Description: RCRA Code: Meth Code: Quantity Tons: Waste Quantity: Quantity Unit: Additional Code 1: Additional Code 2: Additional Code 3: Additional Code 4: Additional Code 5: Shipment Date: Creation Date: Receipt Date: Manifest ID: Trans EPA ID: Trans Name: Trans 2 EPA ID: Trans 2 Name:

Not reported Not reported 008563277FLE MNS000110924 STERICYCLE SPECIALTY WASTE SOLUTIONS INC CAD983649880 PSC ENVIRONMENTAL SERVICES LP CAD008364432 RHO CHEM LLC Not reported Not reported - Not reported Not reported H141 - Storage, Bulking, And/Or Transfer Off Site--No Treatment/Reovery (H010-H129) Or (H131-H135) 0.028 56 Ρ Not reported Not reported Not reported Not reported Not reported 20151207 Not reported Not reported 008563277FLE MNS000110924 STERICYCLE SPECIALTY WASTE SOLUTIONS INC CAD983649880 PSC ENVIRONMENTAL SERVICES LP CAD008364432 RHO CHEM LLC Not reported Not reported 311 - Pharmaceutical waste P001 H141 - Storage, Bulking, And/Or Transfer Off Site--No Treatment/Reovery (H010-H129) Or (H131-H135) 0.0005 1 Ρ Not reported Not reported Not reported Not reported Not reported 20151109 Not reported Not reported 008563145FLE MNS000110924 STERICYCLE SPECIALTY WASTE SOLUTIONS INC CAD983649880 PSC ENVIRONMENTAL SERVICES LP

Database(s)

EDR ID Number **EPA ID Number**

WALGREENS #5527 (Continued)

Year:

S113149206 CAD008364432 TSDF EPA ID: RHO CHEM LLC Trans Name: TSDF Alt EPA ID: Not reported TSDF Alt Name: Not reported Waste Code Description: 181 - Other inorganic solid waste Organics D009 RCRA Code: Meth Code: H141 - Storage, Bulking, And/Or Transfer Off Site--No Treatment/Reovery (H010-H129) Or (H131-H135) Quantity Tons: 0.0005 Waste Quantity: 1 Quantity Unit: Р Additional Code 1: Not reported Additional Code 2: Not reported Additional Code 3: Not reported Additional Code 4: Not reported Additional Code 5: Not reported Additional Info: 2009 Gen EPA ID: CAL000323524 Shipment Date: 20091109 Creation Date: 6/29/2010 18:30:32 Receipt Date: 20091124 Manifest ID: 005859895JJK Trans EPA ID: MNS000100924 STERICYCLE SPECIALTY SOLUTIONS INC Trans Name: Trans 2 EPA ID: OKD981588791 Trans 2 Name: TRIAD TRANSPORT TSDF EPA ID: OHD083377010 Trans Name: ENVIRONMENTAL ENTERPRISES INC TSDF Alt EPA ID: Not reported **TSDF Alt Name:** Not reported 214 - Unspecified solvent mixture Waste Code Description: RCRA Code: D001 Meth Code: H061 - Fuel Blending Prior To Energy Recovery At Another Site Quantity Tons: 0.005 Waste Quantity: 10 Quantity Unit: Ρ Additional Code 1: Not reported Additional Code 2: Not reported Additional Code 3: Not reported Additional Code 4: Not reported Additional Code 5: Not reported Shipment Date: 20090811 Creation Date: 3/5/2010 18:30:08 Receipt Date: 20090824 Manifest ID: 002553918FLE Trans EPA ID: MNS000100924 Trans Name: STERICYCLE SPECIALTY WASTE SOLUTIONS INC Trans 2 EPA ID: OKD981588791 TRIAD TRANSPORT INC Trans 2 Name: TSDF EPA ID: OHD083377010 Trans Name: ENVIRONMENTAL ENTERPRISES INC TSDF Alt EPA ID: Not reported **TSDF Alt Name:** Not reported

EDR ID Number Database(s) EPA ID Number

WALGREENS #5527 (Continued) Waste Code Description:

RCRA Code: Meth Code: Quantity Tons: Waste Quantity: Quantity Unit: Additional Code 1: Additional Code 2: Additional Code 3: Additional Code 4: Additional Code 5: Shipment Date: Creation Date: Receipt Date: Manifest ID: Trans EPA ID: Trans Name: Trans 2 EPA ID: Trans 2 Name: TSDF EPA ID: Trans Name: TSDF Alt EPA ID: **TSDF Alt Name:** Waste Code Description: RCRA Code: Meth Code: Quantity Tons: Waste Quantity: Quantity Unit: Additional Code 1: Additional Code 2: Additional Code 3: Additional Code 4: Additional Code 5: Shipment Date: Creation Date: Receipt Date: Manifest ID: Trans EPA ID: Trans Name: Trans 2 EPA ID: Trans 2 Name: TSDF EPA ID: Trans Name: TSDF Alt EPA ID: TSDF Alt Name: Waste Code Description: RCRA Code: Meth Code: Quantity Tons: Waste Quantity: Quantity Unit: Additional Code 1:

S113149206 141 - Off-specification, aged, or surplus inorganics D001 H061 - Fuel Blending Prior To Energy Recovery At Another Site 0.0025 5 Ρ Not reported Not reported Not reported Not reported Not reported 20090209 6/16/2009 18:30:09 20090217 002321866FLE SCD987584778 SUMTER TRANSPORT COMPANY OKD981588791 TRIAD TRANSPORT OHD083377010 ENVIRONMENTAL ENTERPRISES INC Not reported Not reported 131 - Aqueous solution (2 < pH < 12.5) containing reactive anions (azide, bromate, chlorate, cyanide, fluoride, hypochlorite, nitrite, perchlorate, and sulfide anions D001 H071 - Chemical Reduction With Or Without Precipitation 0.0075 15 Ρ Not reported Not reported Not reported Not reported Not reported 20090209 6/16/2009 18:30:09 20090217 002321866FLE SCD987584778 SUMTER TRANSPORT COMPANY OKD981588791 TRIAD TRANSPORT OHD083377010 ENVIRONMENTAL ENTERPRISES INC Not reported Not reported 135 - Unspecified aqueous solution Not reported - Not reported 0.0085 17 Ρ Not reported

Database(s)

EDR ID Number EPA ID Number

WALGREENS #5527 (Continued)

Additional Code 2: Additional Code 3: Additional Code 4: Additional Code 5: Shipment Date: Creation Date: Receipt Date: Manifest ID: Trans EPA ID: Trans Name: Trans 2 EPA ID: Trans 2 Name: TSDF EPA ID: Trans Name: TSDF Alt EPA ID: TSDF Alt Name: Waste Code Description: RCRA Code: Meth Code: Quantity Tons: Waste Quantity: Quantity Unit: Additional Code 1: Additional Code 2: Additional Code 3: Additional Code 4: Additional Code 5: Additional Info: Year: Gen EPA ID: Shipment Date: Creation Date: Receipt Date: Manifest ID: Trans EPA ID: Trans Name: Trans 2 EPA ID: Trans 2 Name: TSDF EPA ID: Trans Name: TSDF Alt EPA ID: TSDF Alt Name: Waste Code Description: RCRA Code: Meth Code: Quantity Tons: Waste Quantity: Quantity Unit: Additional Code 1: Additional Code 2: Additional Code 3: Additional Code 4:

Additional Code 5:

Not reported Not reported Not reported 20090209 6/16/2009 18:30:09 20090217 002321866FLE

20090217 002321866FLE SCD987584778 SUMTER TRANSPORT COMPANY OKD981588791 TRIAD TRANSPORT OHD083377010 ENVIRONMENTAL ENTERPRISES INC Not reported Not reported 135 - Unspecified aqueous solution Not reported - Not reported 0.0115 23 Ρ Not reported Not reported Not reported Not reported Not reported 2012 CAL000323524 20121207 Not reported Not reported 005525791FLE MNS000110924 STERICYCLE SPECIALTY WASTE SOLUTIONS INC OKD981588791 TRIAD TRANSPORT INC INR000110197 STERICYCLE INC Not reported Not reported 214 - Unspecified solvent mixture D001 H141 - Storage, Bulking, And/Or Transfer Off Site--No Treatment/Reovery (H010-H129) Or (H131-H135) 0.0055 11 Ρ Not reported Not reported Not reported Not reported Not reported

Database(s) EPA

EDR ID Number EPA ID Number

S113149206

WALGREENS #5527 (Continued)

Shipment Date: Creation Date: Receipt Date: Manifest ID: Trans EPA ID: Trans Name: Trans 2 EPA ID: Trans 2 Name: TSDF EPA ID: Trans Name: TSDF Alt EPA ID: TSDF Alt Name: Waste Code Description: RCRA Code: Meth Code: Quantity Tons: Waste Quantity: Quantity Unit: Additional Code 1: Additional Code 2: Additional Code 3: Additional Code 4: Additional Code 5: Shipment Date: Creation Date: Receipt Date: Manifest ID: Trans EPA ID: Trans Name: Trans 2 EPA ID: Trans 2 Name: TSDF EPA ID: Trans Name: TSDF Alt EPA ID: TSDF Alt Name: Waste Code Description: RCRA Code: Meth Code: Quantity Tons: Waste Quantity: Quantity Unit: Additional Code 1: Additional Code 2: Additional Code 3: Additional Code 4: Additional Code 5: Shipment Date: Creation Date: Receipt Date: Manifest ID: Trans EPA ID: Trans Name: Trans 2 EPA ID:

Trans 2 Name:

20121207 Not reported Not reported 005525791FLE MNS000110924 STERICYCLE SPECIALTY WASTE SOLUTIONS INC OKD981588791 TRIAD TRANSPORT INC INR000110197 STERICYCLE INC Not reported Not reported - Not reported Not reported - Not reported 0.0015 3 Ρ Not reported Not reported Not reported Not reported Not reported 20121207 Not reported Not reported 005525791FLE MNS000110924 STERICYCLE SPECIALTY WASTE SOLUTIONS INC OKD981588791 TRIAD TRANSPORT INC INR000110197 STERICYCLE INC Not reported Not reported 214 - Unspecified solvent mixture D001 H141 - Storage, Bulking, And/Or Transfer Off Site--No Treatment/Reovery (H010-H129) Or (H131-H135) 0.002 4 Ρ Not reported Not reported Not reported Not reported Not reported 20121207 Not reported Not reported 005525791FLE MNS000110924 STERICYCLE SPECIALTY WASTE SOLUTIONS INC OKD981588791 TRIAD TRANSPORT INC

Database(s)

EDR ID Number EPA ID Number

S113149206

WALGREENS #5527 (Continued)

TSDF EPA ID: Trans Name: TSDF Alt EPA ID: TSDF Alt Name: Waste Code Description: RCRA Code: Meth Code: Quantity Tons: Waste Quantity: Quantity Unit: Additional Code 1: Additional Code 2: Additional Code 3: Additional Code 4: Additional Code 5: Shipment Date: Creation Date: Receipt Date: Manifest ID: Trans EPA ID: Trans Name: Trans 2 EPA ID: Trans 2 Name: TSDF EPA ID: Trans Name: TSDF Alt EPA ID: **TSDF Alt Name:** Waste Code Description: RCRA Code: Meth Code: Quantity Tons: Waste Quantity: Quantity Unit: Additional Code 1: Additional Code 2: Additional Code 3: Additional Code 4: Additional Code 5: Shipment Date: Creation Date: Receipt Date: Manifest ID: Trans EPA ID: Trans Name: Trans 2 EPA ID: Trans 2 Name: TSDF EPA ID: Trans Name: TSDF Alt EPA ID: **TSDF Alt Name:** Waste Code Description: RCRA Code: Meth Code:

Quantity Tons:

INR000110197 STERICYCLE INC Not reported Not reported - Not reported Not reported - Not reported 0.0485 97 Ρ Not reported Not reported Not reported Not reported Not reported 20121207 Not reported Not reported 005525791FLE MNS000110924 STERICYCLE SPECIALTY WASTE SOLUTIONS INC OKD981588791 TRIAD TRANSPORT INC INR000110197 STERICYCLE INC Not reported Not reported 311 - Pharmaceutical waste Not reported - Not reported 0.015 30 Р Not reported Not reported Not reported Not reported Not reported 20121207 4/29/2013 22:15:06 20121218 005525791FLE MNS000110924 STERICYCLE SPECIALTY WASTE SOLUTIONS INC OKD981588791 TRIAD TRANSPORT INC INR000110197 STERICYCLE INC Not reported Not reported 311 - Pharmaceutical waste P001 H141 - Storage, Bulking, And/Or Transfer Off Site--No Treatment/Reovery (H010-H129) Or (H131-H135) 0.0005

1 P

Not reported

Not reported

Database(s)

EDR ID Number EPA ID Number

S113149206

WALGREENS #5527 (Continued)

Waste Quantity: Quantity Unit: Additional Code 1: Additional Code 2: Additional Code 3: Additional Code 4: Additional Code 5: Shipment Date: Creation Date: Receipt Date: Manifest ID: Trans EPA ID: Trans Name: Trans 2 EPA ID: Trans 2 Name: TSDF EPA ID: Trans Name: TSDF Alt EPA ID: TSDF Alt Name: Waste Code Description: RCRA Code: Meth Code: Quantity Tons: Waste Quantity: Quantity Unit: Additional Code 1: Additional Code 2: Additional Code 3: Additional Code 4: Additional Code 5: Shipment Date: Creation Date: Receipt Date: Manifest ID: Trans EPA ID: Trans Name: Trans 2 EPA ID: Trans 2 Name: TSDF EPA ID: Trans Name: TSDF Alt EPA ID: TSDF Alt Name: Waste Code Description: RCRA Code: Meth Code: Quantity Tons: Waste Quantity: Quantity Unit: Additional Code 1: Additional Code 2: Additional Code 3: Additional Code 4: Additional Code 5:

Not reported Not reported Not reported 20121207 4/29/2013 22:15:06 20121218 005525791FLE MNS000110924 STERICYCLE SPECIALTY WASTE SOLUTIONS INC OKD981588791 TRIAD TRANSPORT INC INR000110197 STERICYCLE INC Not reported Not reported 232 - Pesticides and other waste associated with pesticide production Not reported H141 - Storage, Bulking, And/Or Transfer Off Site--No Treatment/Reovery (H010-H129) Or (H131-H135) 0.0005 1 Ρ Not reported Not reported Not reported Not reported Not reported 20121207 4/29/2013 22:15:06 20121218 005525791FLE MNS000110924 STERICYCLE SPECIALTY WASTE SOLUTIONS INC OKD981588791 TRIAD TRANSPORT INC INR000110197 STERICYCLE INC Not reported Not reported 181 - Other inorganic solid waste Organics D009 H141 - Storage, Bulking, And/Or Transfer Off Site--No Treatment/Reovery (H010-H129) Or (H131-H135) 0.002 4 Р Not reported Not reported Not reported Not reported Not reported

TC6575842.2s Page 76

Database(s) EP

EDR ID Number EPA ID Number

S113149206

WALGREENS #5527 (Continued)

Shipment Date: Creation Date: Receipt Date: Manifest ID: Trans EPA ID: Trans Name: Trans 2 EPA ID: Trans 2 Name: TSDF EPA ID: Trans Name: TSDF Alt EPA ID: TSDF Alt Name: Waste Code Description: RCRA Code: Meth Code: Quantity Tons: Waste Quantity: Quantity Unit: Additional Code 1: Additional Code 2: Additional Code 3: Additional Code 4: Additional Code 5: Shipment Date: Creation Date: Receipt Date: Manifest ID: Trans EPA ID: Trans Name: Trans 2 EPA ID: Trans 2 Name: TSDF EPA ID: Trans Name: TSDF Alt EPA ID: TSDF Alt Name: Waste Code Description: RCRA Code: Meth Code: Quantity Tons: Waste Quantity: Quantity Unit: Additional Code 1: Additional Code 2: Additional Code 3: Additional Code 4: Additional Code 5: Additional Info: Year: Gen EPA ID: Shipment Date:

Shipment Date Creation Date: Receipt Date: Manifest ID: 20121207 Not reported Not reported 005525791FLE MNS000110924 STERICYCLE SPECIALTY WASTE SOLUTIONS INC OKD981588791 TRIAD TRANSPORT INC INR000110197 STERICYCLE INC Not reported Not reported 135 - Unspecified aqueous solution Not reported - Not reported 0.0285 57 Ρ Not reported Not reported Not reported Not reported Not reported 20121207 4/29/2013 22:15:06 20121218 005525791FLE MNS000110924 STERICYCLE SPECIALTY WASTE SOLUTIONS INC OKD981588791 TRIAD TRANSPORT INC INR000110197 STERICYCLE INC Not reported Not reported 122 - Alkaline solution without metals (pH > 12.5 D002 H141 - Storage, Bulking, And/Or Transfer Off Site--No Treatment/Reovery (H010-H129) Or (H131-H135) 0.003 6 Р Not reported Not reported Not reported Not reported Not reported 2011 CAL000323524

20111228 Not reported Not reported 005137953FLE

EDR ID Number Database(s) EPA ID Number

S113149206

WALGREENS #5527 (Continued)

Trans EPA ID:

Trans Name:

Trans 2 EPA ID: Trans 2 Name: TSDF EPA ID: Trans Name: TSDF Alt EPA ID: TSDF Alt Name: Waste Code Description: RCRA Code: Meth Code: Quantity Tons: Waste Quantity: Quantity Unit: Additional Code 1: Additional Code 2: Additional Code 3: Additional Code 4: Additional Code 5: Shipment Date: Creation Date: Receipt Date: Manifest ID: Trans EPA ID: Trans Name: Trans 2 EPA ID: Trans 2 Name: TSDF EPA ID: Trans Name: TSDF Alt EPA ID: TSDF Alt Name: Waste Code Description: RCRA Code: Meth Code: Quantity Tons: Waste Quantity: Quantity Unit: Additional Code 1: Additional Code 2: Additional Code 3: Additional Code 4: Additional Code 5: Shipment Date: Creation Date: Receipt Date: Manifest ID: Trans EPA ID: Trans Name: Trans 2 EPA ID: Trans 2 Name: TSDF EPA ID: Trans Name: TSDF Alt EPA ID: TSDF Alt Name:

Waste Code Description:

MNS000110924 STERICYCLE SPECIALTY WASTE SOLUTIONS INC OKD981588791 TRIAD TRANSPORT INC INR000110197 STERICYCLE INC Not reported Not reported - Not reported Not reported - Not reported 0.0025 5 Ρ Not reported Not reported Not reported Not reported Not reported 20111228 Not reported Not reported 005137953FLE MNS000110924 STERICYCLE SPECIALTY WASTE SOLUTIONS INC OKD981588791 TRIAD TRANSPORT INC INR000110197 STERICYCLE INC Not reported Not reported - Not reported Not reported - Not reported 0.0025 5 Ρ Not reported Not reported Not reported Not reported Not reported 20111228 Not reported Not reported 005137953FLE MNS000110924 STERICYCLE SPECIALTY WASTE SOLUTIONS INC OKD981588791 TRIAD TRANSPORT INC INR000110197 STERICYCLE INC Not reported Not reported - Not reported

Not reported

- Not reported

Database(s)

EDR ID Number EPA ID Number

S113149206

WALGREENS #5527 (Continued)

RCRA Code:

Meth Code:

Quantity Tons: Waste Quantity: Quantity Unit: Additional Code 1: Additional Code 2: Additional Code 3: Additional Code 4: Additional Code 5: Shipment Date: Creation Date: Receipt Date: Manifest ID: Trans EPA ID: Trans Name: Trans 2 EPA ID: Trans 2 Name: TSDF EPA ID: Trans Name: TSDF Alt EPA ID: TSDF Alt Name: Waste Code Description: RCRA Code: Meth Code: Quantity Tons: Waste Quantity: Quantity Unit: Additional Code 1: Additional Code 2: Additional Code 3: Additional Code 4: Additional Code 5: Shipment Date: Creation Date: Receipt Date: Manifest ID: Trans EPA ID: Trans Name: Trans 2 EPA ID: Trans 2 Name: TSDF EPA ID: Trans Name: TSDF Alt EPA ID: TSDF Alt Name: Waste Code Description: RCRA Code: Meth Code: Quantity Tons: Waste Quantity: Quantity Unit: Additional Code 1: Additional Code 2: Additional Code 3: Additional Code 4:

0.1215 243 Ρ Not reported Not reported Not reported Not reported Not reported 20111228 Not reported Not reported 005137953FLE MNS000110924 STERICYCLE SPECIALTY WASTE SOLUTIONS INC OKD981588791 TRIAD TRANSPORT INC INR000110197 STERICYCLE INC Not reported Not reported 135 - Unspecified aqueous solution Not reported - Not reported 0.0225 45 Р Not reported Not reported Not reported Not reported Not reported 20111228 Not reported Not reported 005137953FLE MNS000110924 STERICYCLE SPECIALTY WASTE SOLUTIONS INC OKD981588791 TRIAD TRANSPORT INC INR000110197 STERICYCLE INC Not reported Not reported 311 - Pharmaceutical waste Not reported - Not reported 0.008 16 Ρ Not reported Not reported Not reported Not reported

Database(s) EPA

EDR ID Number EPA ID Number

S113149206

WALGREENS #5527 (Continued)

Additional Code 5: Shipment Date: Creation Date: Receipt Date: Manifest ID: Trans EPA ID: Trans Name: Trans 2 EPA ID: Trans 2 Name: TSDF EPA ID: Trans Name: TSDF Alt EPA ID: **TSDF Alt Name:** Waste Code Description: RCRA Code: Meth Code: Quantity Tons: Waste Quantity: Quantity Unit: Additional Code 1: Additional Code 2: Additional Code 3: Additional Code 4: Additional Code 5: Shipment Date: Creation Date: Receipt Date: Manifest ID: Trans EPA ID: Trans Name: Trans 2 EPA ID: Trans 2 Name: TSDF EPA ID: Trans Name: TSDF Alt EPA ID: TSDF Alt Name: Waste Code Description: RCRA Code: Meth Code: Quantity Tons: Waste Quantity: Quantity Unit: Additional Code 1: Additional Code 2: Additional Code 3: Additional Code 4: Additional Code 5: Shipment Date: Creation Date: Receipt Date:

Manifest ID: Trans EPA ID: Not reported

20111228 12/3/2012 22:15:55 20120104 005137953FLE MNS000110924 STERICYCLE SPECIALTY WASTE SOLUTIONS INC OKD981588791 TRIAD TRANSPORT INC INR000110197 STERICYCLE INC Not reported Not reported 122 - Alkaline solution without metals (pH > 12.5 D002 H141 - Storage, Bulking, And/Or Transfer Off Site--No Treatment/Reovery (H010-H129) Or (H131-H135) 0.0065 13 Р Not reported Not reported Not reported Not reported Not reported 20111228 12/3/2012 22:15:55 20120104 005137953FLE MNS000110924 STERICYCLE SPECIALTY WASTE SOLUTIONS INC OKD981588791 TRIAD TRANSPORT INC INR000110197 STERICYCLE INC Not reported Not reported 232 - Pesticides and other waste associated with pesticide production Not reported H141 - Storage, Bulking, And/Or Transfer Off Site--No Treatment/Reovery (H010-H129) Or (H131-H135) 0.0005 1 Р Not reported Not reported Not reported Not reported Not reported 20111228 12/3/2012 22:15:55 20120104 005137953FLE MNS000110924

EDR ID Number Database(s) EPA ID Number

S113149206

WALGREENS #5527 (Continued)

Trans Name: Trans 2 EPA ID: Trans 2 Name: TSDF EPA ID: Trans Name: TSDF Alt EPA ID: Not reported **TSDF Alt Name:** Not reported Waste Code Description: RCRA Code: U165 Meth Code: Quantity Tons: 0.0005 Waste Quantity: 1 Quantity Unit: Ρ Additional Code 1: D001 Additional Code 2: Not reported Additional Code 3: Not reported Additional Code 4: Not reported Additional Code 5: Not reported Shipment Date: 20111228 Creation Date: Not reported Receipt Date: Not reported Manifest ID: Trans EPA ID: Trans Name: Trans 2 EPA ID: Trans 2 Name: TSDF EPA ID: Trans Name: TSDF Alt EPA ID: Not reported TSDF Alt Name: Not reported Waste Code Description: RCRA Code: D001 Meth Code: Quantity Tons: 0.011 Waste Quantity: 22 Quantity Unit: Р Additional Code 1: Not reported Additional Code 2: Not reported Additional Code 3: Not reported Additional Code 4: Not reported Additional Code 5: Not reported 20111228 Shipment Date: Creation Date: Not reported Receipt Date: Not reported Manifest ID: Trans EPA ID: Trans Name: Trans 2 EPA ID: Trans 2 Name: TSDF EPA ID: Trans Name: TSDF Alt EPA ID: Not reported **TSDF Alt Name:**

STERICYCLE SPECIALTY WASTE SOLUTIONS INC OKD981588791 TRIAD TRANSPORT INC INR000110197 STERICYCLE INC 352 - Other organic solids H141 - Storage, Bulking, And/Or Transfer Off Site--No Treatment/Reovery (H010-H129) Or (H131-H135) 005137953FLE MNS000110924 STERICYCLE SPECIALTY WASTE SOLUTIONS INC OKD981588791 TRIAD TRANSPORT INC INR000110197 STERICYCLE INC 214 - Unspecified solvent mixture H141 - Storage, Bulking, And/Or Transfer Off Site--No Treatment/Reovery (H010-H129) Or (H131-H135) 005137953FLE MNS000110924 STERICYCLE SPECIALTY WASTE SOLUTIONS INC OKD981588791 TRIAD TRANSPORT INC INR000110197 STERICYCLE INC Not reported

2

Ρ

EDR ID Number Database(s) **EPA ID Number**

WALGREENS #5527 (Continued)

Waste Code Description: RCRA Code: Meth Code:

Quantity Tons: Waste Quantity: Quantity Unit: Additional Code 1: Additional Code 2: Additional Code 3: Additional Code 4: Additional Code 5:

HWTS:

Name: Address: Address 2: City,State,Zip: EPA ID: Inactive Date: Create Date: Last Act Date: Mailing Name: Mailing Address: Mailing Address 2: Mailing City, State, Zip: Owner Name: **Owner Address:** Owner Address 2: Owner City, State, Zip: Contact Name: Contact Address: Contact Address 2: City,State,Zip:

NAICS:

EPA ID: Create Date: NAICS Code: NAICS Description: Issued EPA ID Date: Inactive Date: Facility Name: Facility Address: Facility Address 2: Facility City: Facility County: Facility State: Facility Zip:

Name: Address: Address 2: City,State,Zip: EPA ID: Inactive Date:

791 - Liquids with pH < 2 792 Liquids with pH < 2 with metals D002 H141 - Storage, Bulking, And/Or Transfer Off Site--No Treatment/Reovery (H010-H129) Or (H131-H135) 0.001 Not reported Not reported Not reported Not reported Not reported

WALGREENS #5527 25011 ALESSANDRO BLVD Not reported MORENO VALLEY, CA 92553 CAL000323524 09/28/2020 08/14/2007 04/06/2021 Not reported 104 WILMOT RD 5TH FLR MS 1450 Not reported DEERFIELD, IL 60015 WALGREEN CO. 200 WILMOT RD MS 2273 Not reported DEERFIELD, IL 600150000 KARINA ROMERO 3207 GREY HAWK CT., SUITE 200 Not reported CARLSBAD, CA 92010

CAL000323524 2007-08-14 12:17:46.123 99999 Not Otherwise Specified 2007-08-14 12:17:46.12300 2020-09-28 00:00:00 WALGREENS #5527 25011 ALESSANDRO BLVD Not reported MORENO VALLEY

Not reported CA 92553

WALGREENS #5527 25011 ALESSANDRO BLVD Not reported MORENO VALLEY, CA 92553 CAR000319806 Not reported

S113149206

02/22/2021

Database(s)

EDR ID Number **EPA ID Number**

WALGREENS #5527 (Continued)

Create Date: Last Act Date: Mailing Name: Mailing Address: Mailing Address 2: Mailing City, State, Zip: Owner Name: Owner Address: Owner Address 2: Owner City, State, Zip: Contact Name: Contact Address: Contact Address 2: City,State,Zip: NAICS: EPA ID:

Create Date: NAICS Code: NAICS Description: Issued EPA ID Date: Inactive Date: Facility Name: Facility Address: Facility Address 2: Facility City: Facility County: Facility State: Facility Zip:

02/22/2021 Not reported 104 WILMOT RD 5TH FL MS1434 Not reported DEERFIELD, IL 60015 WALGREEN CO. 200 WILMOT RD MS 2273 Not reported DEERFIELD, IL 600150000 AMBER DURKIN 104 WILMOT RD 5TH FL MS1434 Not reported DEERFIELD, IL 60015

CAR000319806 2021-02-22 10:31:49.370 446110 Pharmacies and Drug Stores 2021-02-22 10:31:49.37000 Not reported WALGREENS #5527 25011 ALESSANDRO BLVD Not reported MORENO VALLEY Not reported CA 92553

D13 WS

D13 WSW 1/8-1/4 0.220 mi. 1162 ft.	WALGREENS #5527 25011 ALESSANDRO BLVD MORENO VALLEY, CA 92553 Site 2 of 2 in cluster D
Relative: Higher Actual: 1569 ft.	RCRA-VSQG: Date Form Received by Agency: Handler Name: WALGREENS #5527 Handler Address: Handler City,State,Zip: EPA ID: Contact Name: Contact Address: Contact Address: Contact City,State,Zip: Contact Telephone: Contact Fax: Contact Email: Contact Title: EPA Region: Land Type: Federal Waste Generator Description: Non-Notifier: Biennial Report Cycle: Accessibility: Value Science

Active Site Indicator:

State District Owner:

2021-02-12 00:00:00.0

25011 ALESSANDRO BLVD MORENO VALLEY, CA 92553 CAR000319806 AMBER DURKIN 104 WILMOT ROAD 5TH FLOOR DEERFIELD, IL 60015 847-964-8816 Not reported AMBER.DURKIN@WALGREENS.COM APS SAFETY MGR 09 Private Conditionally Exempt Small Quantity Generator Not reported Not reported Not reported Handler Activities Not reported

S113149206

RCRA-SQG 1016954329 RCRA-VSQG CAL000323524

EDR ID Number Database(s) EPA ID Number

WALGREENS #5527 (Continued)

State District:	Not reported
Mailing Address:	104 WILMOT ROAD 5TH FLOOR
Mailing City, State, Zip:	DEERFIELD, IL 60015
Owner Name:	WALTRUST PROPERTIES INC
Owner Type:	Private
Operator Name:	WALGREEN CO
Operator Type:	Private
Short-Term Generator Activity:	No
Importer Activity:	No
Mixed Waste Generator:	No
Transporter Activity:	No
Transfer Facility Activity:	No
Recycler Activity with Storage:	No
Small Quantity On-Site Burner Exemption:	No
Smelting Melting and Refining Furnace Exemption:	No
Underground Injection Control:	No
Off-Site Waste Receipt:	No
Universal Waste Indicator:	No
Universal Waste Destination Facility:	No
Federal Universal Waste:	No Not reported
Active Site Fed-Reg Treatment Storage and Disposal Facility: Active Site Converter Treatment storage and Disposal Facility:	Not reported
Active Site State-Reg Treatment Storage and Disposal Facility:	Not reported
Active Site State-Reg Handler:	Not reported
Federal Facility Indicator:	Not reported
Hazardous Secondary Material Indicator:	N
Sub-Part K Indicator:	Not reported
Commercial TSD Indicator:	No
Treatment Storage and Disposal Type:	Not reported
2018 GPRA Permit Baseline:	Not on the Baseline
2018 GPRA Renewals Baseline:	Not on the Baseline
Permit Renewals Workload Universe:	Not reported
Permit Workload Universe:	Not reported
Permit Progress Universe:	Not reported
Post-Closure Workload Universe:	Not reported
Closure Workload Universe:	Not reported
202 GPRA Corrective Action Baseline:	No
Corrective Action Workload Universe:	No
Subject to Corrective Action Universe:	No
Non-TSDFs Where RCRA CA has Been Imposed Universe:	No
TSDFs Potentially Subject to CA Under 3004 (u)/(v) Universe:	No
TSDFs Only Subject to CA under Discretionary Auth Universe:	No
Corrective Action Priority Ranking:	No NCAPS ranking
Environmental Control Indicator:	No
Institutional Control Indicator:	No
Human Exposure Controls Indicator:	N/A
Groundwater Controls Indicator:	N/A
Operating TSDF Universe:	Not reported
Full Enforcement Universe:	Not reported
Significant Non-Complier Universe:	No
Unaddressed Significant Non-Complier Universe:	No
Addressed Significant Non-Complier Universe:	No
Significant Non-Complier With a Compliance Schedule Universe:	No Not reported
Financial Assurance Required: Handler Date of Last Change:	Not reported
Recognized Trader-Importer:	2021-02-22 13:32:10.0 No
Recognized Trader-Importer:	No
neognizou mader-Exponen.	

1016954329

Database(s)

EDR ID Number EPA ID Number

Importor of Sport Load Asid Potto	ries: No
Importer of Spent Lead Acid Batte Exporter of Spent Lead Acid Batte	
Recycler Activity Without Storage:	No
Manifest Broker:	No
Sub-Part P Indicator:	Νο
Landara Marta Orana an	
Hazardous Waste Summary:	D004
Waste Code:	
Waste Description:	IGNITABLE WASTE
Waste Code:	D002
Waste Description:	CORROSIVE WASTE
Waste Code:	D007
Waste Description:	CHROMIUM
Waste Code:	D009
Waste Description:	MERCURY
Waste Code:	D010
Waste Description:	SELENIUM
Waste Code:	D016
Waste Description:	2,4-D (2,4-DICHLOROPHENOXYACETIC ACID)
Waste Code:	D035
Waste Description:	METHYL ETHYL KETONE
Waste Code:	P001
Waste Description:	2H-1-BENZOPYRAN-2-ONE, 4-HYDROXY-3-(3-OXO-1-PHENYLBUTYL)-, & SAL WHEN PRESENT AT CONCENTRATIONS GREATER THAN 0.3% (OR) WARFAF SALTS, WHEN PRESENT AT CONCENTRATIONS GREATER THAN 0.3%
Waste Code:	P075
Waste Description:	NICOTINE, & SALTS (OR) PYRIDINE, 3-(1-METHYL-2-PYRROLIDINYL)-,(S)-, & SALTS
Handler - Owner Operator:	
Owner/Operator Indicator:	Owner
Owner/Operator Name:	WALTRUST PROPERTIES INC
Legal Status:	Private
Date Became Current:	Not reported
Date Ended Current:	Not reported
Owner/Operator Address:	104 WILMOT RD
Owner/Operator City,State,Zip:	DEERFIELD, IL 60015
Owner/Operator Telephone:	847-315-4139
Owner/Operator Telephone Ext:	Not reported
Owner/Operator Fax: Owner/Operator Email:	Not reported Not reported
Owner/Operator Indicator:	Operator
Owner/Operator Name:	WALGREEN CO
Legal Status:	Private
Date Became Current:	Not reported
	Not reported
Date Ended Current:	

Database(s)

EDR ID Number EPA ID Number

1016954329

WALGREENS #5527 (Continued)

Owner/Operator Address: 200 WILMOT ROAD DEERFIELD, IL 60015 Owner/Operator City,State,Zip: Owner/Operator Telephone: 847-964-8816 Owner/Operator Telephone Ext: Not reported **Owner/Operator Fax:** Not reported Owner/Operator Email: Not reported Historic Generators: Receive Date: 2021-02-12 00:00:00.0 Handler Name: WALGREENS #5527 Federal Waste Generator Description: Conditionally Exempt Small Quantity Generator Not reported State District Owner: Large Quantity Handler of Universal Waste: No Recognized Trader Importer: No Recognized Trader Exporter: No Spent Lead Acid Battery Importer: No Spent Lead Acid Battery Exporter: No Current Record: Yes Non Storage Recycler Activity: No Electronic Manifest Broker: No List of NAICS Codes and Descriptions: NAICS Code: 446110 NAICS Description: PHARMACIES AND DRUG STORES Facility Has Received Notices of Violations: Violations: No Violations Found **Evaluation Action Summary:** Evaluations: No Evaluations Found Date Form Received by Agency: 2020-08-03 00:00:00.0 WALGREENS #5527 Handler Name: Handler Address: 25011 ALESSANDRO BLVD Handler City, State, Zip: MORENO VALLEY, CA 92553 CAL000323524 EPA ID: Contact Name: AMBER DURKIN Contact Address: WILMOT RD, 5TH FL, MS#1450 Contact City,State,Zip: DEERFIELD, IL 60015 Contact Telephone: 847-964-8816 Contact Fax: 760-918-4025 Contact Email: AMBER.DURKIN@WALGREENS.COM APS SAFETY MANAGER, NON-RETAIL / SUPPLY CHAIN Contact Title: EPA Region: 09 Land Type: Private Federal Waste Generator Description: Small Quantity Generator Non-Notifier: Not reported 2019 **Biennial Report Cycle:** Accessibility: Not reported Active Site Indicator: Handler Activities State District Owner: Not reported State District: Not reported Mailing Address: **GREYHAWK CT. SUITE 200** Mailing City, State, Zip: CARLSBAD, CA 92010

Database(s) EPA

EDR ID Number EPA ID Number

1016954329

WALGREENS #5527 (Continued)

Owner Name:	WALTRUST PROPERTIES INC
Owner Type:	Private
Operator Name:	WALGREEN CO.
Operator Type:	Private
Short-Term Generator Activity:	No
Importer Activity:	No
Mixed Waste Generator:	No
Transporter Activity:	No
Transfer Facility Activity:	No
Recycler Activity with Storage:	No
Small Quantity On-Site Burner Exemption:	No
Smelting Melting and Refining Furnace Exemption:	No
Underground Injection Control:	No
Off-Site Waste Receipt:	No
Universal Waste Indicator:	No
Universal Waste Destination Facility:	No
Federal Universal Waste:	No
Active Site Fed-Reg Treatment Storage and Disposal Facility:	Not reported
Active Site Converter Treatment storage and Disposal Facility:	Not reported
Active Site State-Reg Treatment Storage and Disposal Facility:	Not reported
Active Site State-Reg Handler:	
Federal Facility Indicator:	Not reported
Hazardous Secondary Material Indicator:	N
Sub-Part K Indicator:	Not reported
Commercial TSD Indicator:	No
Treatment Storage and Disposal Type:	Not reported
2018 GPRA Permit Baseline:	Not on the Baseline
2018 GPRA Renewals Baseline:	Not on the Baseline
Permit Renewals Workload Universe:	Not reported
Permit Workload Universe:	Not reported
Permit Progress Universe:	Not reported
Post-Closure Workload Universe:	Not reported
Closure Workload Universe:	Not reported
202 GPRA Corrective Action Baseline:	No
Corrective Action Workload Universe:	No
Subject to Corrective Action Universe:	No
Non-TSDFs Where RCRA CA has Been Imposed Universe:	No
TSDFs Potentially Subject to CA Under 3004 (u)/(v) Universe:	No
TSDFs Only Subject to CA under Discretionary Auth Universe:	No
Corrective Action Priority Ranking:	No NCAPS ranking
Environmental Control Indicator:	No
Institutional Control Indicator:	No
Human Exposure Controls Indicator:	N/A
Groundwater Controls Indicator:	N/A
Operating TSDF Universe:	Not reported
Full Enforcement Universe:	Not reported
Significant Non-Complier Universe:	No
Unaddressed Significant Non-Complier Universe:	No
Addressed Significant Non-Complier Universe:	No
Significant Non-Complier With a Compliance Schedule Universe:	No
Financial Assurance Required:	Not reported
Handler Date of Last Change:	2020-10-09 18:27:19.0
Recognized Trader-Importer:	No
Recognized Trader-Exporter:	No
Importer of Spent Lead Acid Batteries:	No
Exporter of Spent Lead Acid Batteries:	No
Recycler Activity Without Storage:	No
,,	

EDR ID Number Database(s) EPA ID Number

Manifest Broker: Sub-Part P Indicator:	No No	
Biennial: List of Years		
Year:	2019	
Click Here for Biennial Report Year:	ing System Data: 2015	
Click Here for Biennial Report Year:	ing System Data: 2013	
Click Here for Biennial Report		
Hazardous Waste Summary:		
Waste Code:	D001	
Waste Description:	IGNITABLE WASTE	
Waste Code:	D002	
Waste Description:	CORROSIVE WASTE	
Waste Code:	D005	
Waste Description:	BARIUM	
Wasta Cada	D007	
Waste Code: Waste Description:	D007 CHROMIUM	
Waste Description.		
Waste Code:	D009	
Waste Description:	MERCURY	
Waste Code:	D010	
Waste Description:	SELENIUM	
Waste Code:	D016	
Waste Description:	2,4-D (2,4-DICHLOROPHENOXYACETIC ACID)	
Waste Code:	D022	
Waste Description:	CHLOROFORM	
Waste Code:	D024	
Waste Description:	M-CRESOL	
Waste Code:	P001	
Waste Description:	2H-1-BENZOPYRAN-2-ONE, 4-HYDROXY-3-(3-OXO-1-PF	IENYLBUTYL) & SALT
	WHEN PRESENT AT CONCENTRATIONS GREATER TH SALTS, WHEN PRESENT AT CONCENTRATIONS GREA	AN 0.3% (OR) WARFAR
Waste Code:	P075	
Waste Description:	NICOTINE, & SALTS (OR) PYRIDINE, 3-(1-METHYL-2-PY SALTS	RROLIDINYL)-,(S)-, &
Waste Code:	U034	
Waste Description:	ACETALDEHYDE, TRICHLORO- (OR) CHLORAL	
Wests Code:	1059	
Waste Code: Waste Description:	U058 2H-1,3,2-OXAZAPHOSPHORIN-2-AMINE, N,N-BIS(2-CHL	000571N//\\T5704.\N/

EDR ID Number Database(s) EPA ID Number

WALCREENS #5527 (Continued)	1040054320
WALGREENS #5527 (Continued)	2-OXIDE (OR) CYCLOPHOSPHAMIDE
Waste Code:	U129
Waste Description:	CYCLOHEXANE, 1,2,3,4,5,6-HEXACHLORO-, (1ALPHA, 2ALPHA, 3BETA, 4ALPHA, 5ALPHA, 6BETA)- (OR) LINDANE
Waste Code:	U150
Waste Description:	L-PHENYLALANINE, 4-[BIS(2-CHLOROETHYL)AMINO]- (OR) MELPHALAN
Waste Code:	U165
Waste Description:	NAPHTHALENE
Waste Code:	U188
Waste Description:	PHENOL
Waste Code:	U205
Waste Description:	SELENIUM SULFIDE (OR) SELENIUM SULFIDE SES2 (R,T)
Handler - Owner Operator:	
Owner/Operator Indicator:	Owner
Owner/Operator Name:	WALTRUST PROPERTIES
Legal Status:	Private
Date Became Current:	2005-09-02 00:00:00.
Date Ended Current:	Not reported
Owner/Operator Address:	300 WILMOT RD
Owner/Operator City,State,Zip:	DEERFIELD, IL 60015
Owner/Operator Telephone:	847-315-4139
Owner/Operator Telephone Ext:	Not reported
Owner/Operator Fax: Owner/Operator Email:	Not reported Not reported
Owner/Operator Indicator:	Operator
Owner/Operator Name:	WALGREEN CO
Legal Status:	Private
Date Became Current:	2005-09-02 00:00:00.
Date Ended Current:	Not reported
Owner/Operator Address:	Not reported
Owner/Operator City,State,Zip: Owner/Operator Telephone:	Not reported
Owner/Operator Telephone Ext:	Not reported Not reported
Owner/Operator Fax:	Not reported
Owner/Operator Email:	Not reported
Owner/Operator Indicator:	Operator
Owner/Operator Name:	WALGREEN CO.
Legal Status:	Private
Date Became Current:	2001-08-10 00:00:00.
Date Ended Current:	Not reported
Owner/Operator Address:	Not reported
Owner/Operator City,State,Zip:	Not reported
Owner/Operator Telephone:	Not reported
Owner/Operator Telephone Ext:	Not reported
Owner/Operator Fax:	Not reported
Owner/Operator Email:	Not reported
Owner/Operator Indicator:	Owner
Owner/Operator Name:	WALTRUST PROPERTIES INC
• • • •	

Map ID Direction Distance Elevation Site

MAP FINDINGS

Database(s)

EDR ID Number EPA ID Number

WALGREENS #5527 (Continued)

Legal Status: Date Became Current: Date Ended Current: Owner/Operator Address: Owner/Operator City,State,Zip: Owner/Operator Telephone: Owner/Operator Telephone Ext: Owner/Operator Fax: Owner/Operator Email:

Owner/Operator Indicator: Owner/Operator Name: Legal Status: Date Became Current: Date Ended Current: Owner/Operator Address: Owner/Operator City,State,Zip: Owner/Operator Telephone: Owner/Operator Telephone Ext: Owner/Operator Fax: Owner/Operator Email:

Owner/Operator Indicator: Owner/Operator Name: Legal Status: Date Became Current: Date Ended Current: Owner/Operator Address: Owner/Operator Telephone: Owner/Operator Telephone Ext: Owner/Operator Fax: Owner/Operator Email:

Historic Generators: Receive Date: Handler Name: WALGREENS #5527 Federal Waste Generator Description: State District Owner: Large Quantity Handler of Universal Waste: Recognized Trader Importer: Recognized Trader Exporter: Spent Lead Acid Battery Importer: Spent Lead Acid Battery Exporter: Current Record: Non Storage Recycler Activity: Electronic Manifest Broker:

Receive Date: Handler Name: WALGREENS #5527 Federal Waste Generator Description: State District Owner: Large Quantity Handler of Universal Waste: Recognized Trader Importer: Recognized Trader Exporter: Spent Lead Acid Battery Importer: Spent Lead Acid Battery Exporter: Private 2001-06-25 00:00:00. Not reported 104 WILMOT RD DEERFIELD, IL 60015 847-315-4139 Not reported Not reported Not reported

Operator WALGREEN CO. Private 2001-08-10 00:00:00. Not reported 200 WILMONT RD. DEERFIELD, IL 60015 Not reported Not reported Not reported Not reported

Owner WALTRUST PROPERTIES INC Private 2001-06-25 00:00:00. Not reported 104 WILMOT RD DEERFIELD, IL 60015 Not reported Not reported Not reported Not reported Not reported

2014-03-01 00:00:00.0

Conditionally Exempt Small Quantity Generator Not reported No No No No No No Not reported Not reported 2016-04-06 00:00:00.0

Conditionally Exempt Small Quantity Generator Not reported No No No No No

1016954329

WALGREENS #5527 (Continued)

MAP FINDINGS

Database(s)

EDR ID Number EPA ID Number

1016954329

Current Record: No Not reported Non Storage Recycler Activity: Electronic Manifest Broker: Not reported 2020-08-03 00:00:00.0 Receive Date: WALGREENS #5527 Handler Name: Federal Waste Generator Description: Small Quantity Generator State District Owner: Not reported Large Quantity Handler of Universal Waste: No Recognized Trader Importer: No Recognized Trader Exporter: No Spent Lead Acid Battery Importer: No Spent Lead Acid Battery Exporter: No Current Record: Yes Non Storage Recycler Activity: No Electronic Manifest Broker: No List of NAICS Codes and Descriptions: NAICS Code: 44611 NAICS Description: PHARMACIES AND DRUG STORES NAICS Code: 446110 NAICS Description: PHARMACIES AND DRUG STORES Facility Has Received Notices of Violations: Violations: No Violations Found **Evaluation Action Summary:** No Evaluations Found **Evaluations:** RCRA-VSQG: Date Form Received by Agency: 2021-02-12 00:00:00.0 WALGREENS #5527 Handler Name: 25011 ALESSANDRO BLVD Handler Address: Handler City, State, Zip: MORENO VALLEY, CA 92553 CAR000319806 EPA ID: Contact Name: AMBER DURKIN Contact Address: 104 WILMOT ROAD 5TH FLOOR Contact City,State,Zip: DEERFIELD, IL 60015 Contact Telephone: 847-964-8816 Contact Fax: Not reported Contact Email: AMBER.DURKIN@WALGREENS.COM Contact Title: APS SAFETY MGR EPA Region: 09 Land Type: Private Federal Waste Generator Description: Conditionally Exempt Small Quantity Generator Non-Notifier: Not reported **Biennial Report Cycle:** Not reported Accessibility: Not reported Active Site Indicator: Handler Activities State District Owner: Not reported State District: Not reported Mailing Address: 104 WILMOT ROAD 5TH FLOOR Mailing City, State, Zip: DEERFIELD, IL 60015

Database(s)

EDR ID Number EPA ID Number

WALGREENS #5527 (Continued)

Owner Name:	WALTRUST PROPERTIES INC
Owner Type:	Private
Operator Name:	WALGREEN CO
Operator Type:	Private
Short-Term Generator Activity:	No
Importer Activity:	No
Mixed Waste Generator:	No
Transporter Activity:	No
Transfer Facility Activity:	No
Recycler Activity with Storage:	No
Small Quantity On-Site Burner Exemption:	No
Smelting Melting and Refining Furnace Exemption:	No
Underground Injection Control:	No
Off-Site Waste Receipt:	No
Universal Waste Indicator:	No
Universal Waste Destination Facility:	No
Federal Universal Waste:	No
Active Site Fed-Reg Treatment Storage and Disposal Facility:	Not reported
Active Site Converter Treatment storage and Disposal Facility:	Not reported
Active Site State-Reg Treatment Storage and Disposal Facility:	Not reported
Active Site State-Reg Handler:	 Net was asted
Federal Facility Indicator:	Not reported
Hazardous Secondary Material Indicator:	N Net reported
Sub-Part K Indicator: Commercial TSD Indicator:	Not reported No
Treatment Storage and Disposal Type: 2018 GPRA Permit Baseline:	Not reported Not on the Baseline
2018 GPRA Renewals Baseline:	Not on the Baseline
Permit Renewals Workload Universe:	Not on the Dasenne Not reported
Permit Workload Universe:	Not reported
Permit Progress Universe:	Not reported
Post-Closure Workload Universe:	Not reported
Closure Workload Universe:	Not reported
202 GPRA Corrective Action Baseline:	No
Corrective Action Workload Universe:	No
Subject to Corrective Action Universe:	No
Non-TSDFs Where RCRA CA has Been Imposed Universe:	No
TSDFs Potentially Subject to CA Under 3004 (u)/(v) Universe:	No
TSDFs Only Subject to CA under Discretionary Auth Universe:	No
Corrective Action Priority Ranking:	No NCAPS ranking
Environmental Control Indicator:	No
Institutional Control Indicator:	No
Human Exposure Controls Indicator:	N/A
Groundwater Controls Indicator:	N/A
Operating TSDF Universe:	Not reported
Full Enforcement Universe:	Not reported
Significant Non-Complier Universe:	No
Unaddressed Significant Non-Complier Universe:	No
Addressed Significant Non-Complier Universe:	No
Significant Non-Complier With a Compliance Schedule Universe:	No
Financial Assurance Required:	Not reported
Handler Date of Last Change:	2021-02-22 13:32:10.0
Recognized Trader-Importer: Recognized Trader-Exporter:	No No
Importer of Spent Lead Acid Batteries:	No
Exporter of Spent Lead Acid Batteries:	No
Recycler Activity Without Storage:	No

Database(s)

EDR ID Number EPA ID Number

Manifest Broker: Sub-Part P Indicator:	No No
Hazardous Waste Summary:	
Waste Code:	D001
Waste Description:	IGNITABLE WASTE
Waste Code:	D002
Waste Description:	CORROSIVE WASTE
Waste Code:	D007
Waste Description:	CHROMIUM
Waste Code:	D009
Waste Description:	MERCURY
Waste Code:	D010
Waste Description:	SELENIUM
Waste Code:	D016
Waste Description:	2,4-D (2,4-DICHLOROPHENOXYACETIC ACID)
Waste Code:	D035
Waste Description:	METHYL ETHYL KETONE
Waste Code:	P001
Waste Description:	2H-1-BENZOPYRAN-2-ONE, 4-HYDROXY-3-(3-OXO-1-PHENYLBUTYL)-, & SAI
	WHEN PRESENT AT CONCENTRATIONS GREATER THAN 0.3% (OR) WARFA SALTS, WHEN PRESENT AT CONCENTRATIONS GREATER THAN 0.3%
Waste Code:	P075
Waste Description:	NICOTINE, & SALTS (OR) PYRIDINE, 3-(1-METHYL-2-PYRROLIDINYL)-,(S)-, & SALTS
Handler - Owner Operator:	
Owner/Operator Indicator:	Owner
Owner/Operator Name:	WALTRUST PROPERTIES INC
Legal Status:	Private
Date Became Current:	Not reported
Date Ended Current:	Not reported
Owner/Operator Address:	104 WILMOT RD
Owner/Operator City,State,Zip:	DEERFIELD, IL 60015
Owner/Operator Telephone:	847-315-4139
Owner/Operator Telephone Ext:	Not reported
Owner/Operator Fax:	Not reported
Owner/Operator Email:	Not reported
Owner/Operator Indicator:	Operator
Owner/Operator Name:	WALGREEN CO
Legal Status:	Private
Date Became Current:	Not reported
Date Ended Current:	Not reported
Owner/Operator Address:	200 WILMOT ROAD
Owner/Operator City,State,Zip: Owner/Operator Telephone:	DEERFIELD, IL 60015 847-964-8816

Database(s)

EDR ID Number EPA ID Number

1016954329

WALGREENS #5527 (Continued)		1016954329
Owner/Operator Telephone Ext:	Not report	ted
Owner/Operator Fax:	Not report	
Owner/Operator Email:	Not report	ted
Historic Generators:		
Receive Date:	2021-02-1	2 00:00:00.0
Handler Name: WALGREENS #5527	Canditian	
Federal Waste Generator Description: State District Owner:	Not report	ally Exempt Small Quantity Generator
Large Quantity Handler of Universal Waste:	No	
Recognized Trader Importer:	No	
Recognized Trader Exporter:	No	
Spent Lead Acid Battery Importer:	No	
Spent Lead Acid Battery Exporter: Current Record:	No Yes	
Non Storage Recycler Activity:	No	
Electronic Manifest Broker:	No	
List of NAICS Codes and Descriptions:		
NAICS Code: 446110		
NAICS Description: PHARMA	CIES AND DRUG S	STORES
Facility Has Received Notices of Violations:		
Violations:	No Violati	ons Found
Evaluation Action Summary:		
Evaluations:	No Evalua	ations Found
Date Form Received by Agency:		2020-08-03 00:00:00.0
	ENS #5527	
Handler Address:		25011 ALESSANDRO BLVD
Handler City,State,Zip: EPA ID:		MORENO VALLEY, CA 92553
Contact Name:		CAL000323524 AMBER DURKIN
Contact Address:		WILMOT RD, 5TH FL, MS#1450
Contact City,State,Zip:		DEERFIELD, IL 60015
Contact Telephone:		847-964-8816
Contact Fax: Contact Email:		760-918-4025 AMBER.DURKIN@WALGREENS.COM
Contact Title:		AMBER.DURKING WALGREENS.COM APS SAFETY MANAGER, NON-RETAIL / SUPPLY CHAIN
EPA Region:		09
Land Type:		Private
Federal Waste Generator Description:		Small Quantity Generator
Non-Notifier: Biennial Report Cycle:		Not reported 2019
Accessibility:		Not reported
Active Site Indicator:		Handler Activities
State District Owner:		Not reported
State District:		Not reported
Mailing Address:		GREYHAWK CT. SUITE 200
Mailing City,State,Zip: Owner Name:		CARLSBAD, CA 92010 WALTRUST PROPERTIES INC
Owner Type:		Private
Operator Name:		WALGREEN CO.

Database(s)

EDR ID Number EPA ID Number

1016954329

WALGREENS #5527 (Continued)

Operator Type:	Private
Short-Term Generator Activity:	No
Importer Activity:	No
Mixed Waste Generator:	No
Transporter Activity:	No
Transfer Facility Activity:	No
Recycler Activity with Storage:	No
Small Quantity On-Site Burner Exemption:	No
Smelting Melting and Refining Furnace Exemption:	No
Underground Injection Control:	No
Off-Site Waste Receipt:	No
Universal Waste Indicator:	No
Universal Waste Destination Facility:	No
Federal Universal Waste:	No
Active Site Fed-Reg Treatment Storage and Disposal Facility:	Not reported
Active Site Converter Treatment storage and Disposal Facility:	Not reported
Active Site State-Reg Treatment Storage and Disposal Facility:	Not reported
Active Site State-Reg Handler:	
Federal Facility Indicator:	Not reported
Hazardous Secondary Material Indicator:	N
Sub-Part K Indicator:	Not reported
Commercial TSD Indicator:	No
Treatment Storage and Disposal Type:	Not reported
2018 GPRA Permit Baseline:	Not on the Baseline
2018 GPRA Renewals Baseline:	Not on the Baseline
Permit Renewals Workload Universe:	Not reported
Permit Workload Universe:	Not reported
Permit Progress Universe:	Not reported
Post-Closure Workload Universe:	Not reported
Closure Workload Universe:	Not reported
202 GPRA Corrective Action Baseline:	No
Corrective Action Workload Universe:	No
Subject to Corrective Action Universe:	No
Non-TSDFs Where RCRA CA has Been Imposed Universe:	No
TSDFs Potentially Subject to CA Under 3004 (u)/(v) Universe:	No
TSDFs Only Subject to CA under Discretionary Auth Universe:	No
Corrective Action Priority Ranking:	No NCAPS ranking
Environmental Control Indicator:	No
Institutional Control Indicator:	No
Human Exposure Controls Indicator:	N/A
Groundwater Controls Indicator:	N/A
Operating TSDF Universe:	Not reported
Full Enforcement Universe:	Not reported
Significant Non-Complier Universe:	No
Unaddressed Significant Non-Complier Universe:	No
Addressed Significant Non-Complier Universe:	No
Significant Non-Complier With a Compliance Schedule Universe:	No
Financial Assurance Required:	Not reported
Handler Date of Last Change:	2020-10-09 18:27:19.0
Recognized Trader-Importer:	No
Recognized Trader-Exporter:	No
Importer of Spent Lead Acid Batteries:	No
Exporter of Spent Lead Acid Batteries:	No
Recycler Activity Without Storage:	No
Manifest Broker:	No
Sub-Part P Indicator:	No

Database(s)

EDR ID Number EPA ID Number

ALGREENS #5527 (Continue	ed) 1016954329
Biennial: List of Years Year:	2019
Click Lloro for Diannial Dan	arting Suptam Data
Click Here for Biennial Repo Year:	2015
Click Here for Biennial Repo	
Year:	2013
Click Here for Biennial Repo	orting System Data:
Hazardous Waste Summary:	
Waste Code:	D001
Waste Description:	IGNITABLE WASTE
Waste Code:	D002
Waste Description:	CORROSIVE WASTE
Waste Code:	D005
Waste Description:	BARIUM
Waste Code:	D007
Waste Description:	CHROMIUM
Waste Code:	D009
Waste Description:	MERCURY
Waste Code:	D010
Waste Description:	SELENIUM
Waste Code:	D016
Waste Description:	2,4-D (2,4-DICHLOROPHENOXYACETIC ACID)
Waste Code:	D022
Waste Description:	CHLOROFORM
Waste Code:	D024
Waste Description:	M-CRESOL
Waste Code:	P001
Waste Description:	2H-1-BENZOPYRAN-2-ONE, 4-HYDROXY-3-(3-OXO-1-PHENYLBUTYL)-, & SALT WHEN PRESENT AT CONCENTRATIONS GREATER THAN 0.3% (OR) WARFAR SALTS, WHEN PRESENT AT CONCENTRATIONS GREATER THAN 0.3%
Waste Code:	P075
Waste Description:	NICOTINE, & SALTS (OR) PYRIDINE, 3-(1-METHYL-2-PYRROLIDINYL)-,(S)-, & SALTS
Waste Code:	U034
Waste Description:	ACETALDEHYDE, TRICHLORO- (OR) CHLORAL
Waste Code:	U058
Waste Description:	2H-1,3,2-OXAZAPHOSPHORIN-2-AMINE, N,N-BIS(2-CHLOROETHYL)TETRAHYD 2-OXIDE (OR) CYCLOPHOSPHAMIDE
Waste Code:	U129

EDR ID Number Database(s) EPA ID Number

Waste Description:	1016954329 CYCLOHEXANE, 1,2,3,4,5,6-HEXACHLORO-, (1ALPHA, 2ALPHA, 3BETA, 4ALPHA,
Waste Description:	5ALPHA, 6BETA)- (OR) LINDANE
Waste Code:	U150
Waste Description:	L-PHENYLALANINE, 4-[BIS(2-CHLOROETHYL)AMINO]- (OR) MELPHALAN
Waste Code:	U165
Waste Description:	NAPHTHALENE
Waste Code:	U188
Waste Description:	PHENOL
Waste Code:	U205
Waste Description:	SELENIUM SULFIDE (OR) SELENIUM SULFIDE SES2 (R,T)
Handler - Owner Operator:	
Owner/Operator Indicator:	Owner
Owner/Operator Name:	WALTRUST PROPERTIES
Legal Status:	Private
Date Became Current:	2005-09-02 00:00:00.
Date Ended Current:	Not reported
Owner/Operator Address:	300 WILMOT RD
Owner/Operator City,State,Zip: Owner/Operator Telephone:	DEERFIELD, IL 60015 847-315-4139
Owner/Operator Telephone Ext:	Not reported
Owner/Operator Fax:	Not reported
Owner/Operator Email:	Not reported
Owner/Operator Indicator:	Operator
Owner/Operator Name:	WALGREEN CO
Legal Status:	Private
Date Became Current:	2005-09-02 00:00:00.
Date Ended Current: Owner/Operator Address:	Not reported Not reported
Owner/Operator City,State,Zip:	Not reported
Owner/Operator Telephone:	Not reported
Owner/Operator Telephone Ext:	Not reported
Owner/Operator Fax:	Not reported
Owner/Operator Email:	Not reported
Owner/Operator Indicator:	Operator
Owner/Operator Name:	WALGREEN CO.
Legal Status:	Private
Date Became Current:	2001-08-10 00:00:00.
Date Ended Current: Owner/Operator Address:	Not reported Not reported
Owner/Operator City,State,Zip:	Not reported
Owner/Operator Telephone:	Not reported
Owner/Operator Telephone Ext:	Not reported
Owner/Operator Fax:	Not reported
Owner/Operator Email:	Not reported
Owner/Operator Indicator:	Owner
Owner/Operator Name:	WALTRUST PROPERTIES INC
Legal Status:	Private
Date Became Current:	2001-06-25 00:00:00.
Date Ended Current:	Not reported

Database(s)

EDR ID Number EPA ID Number

1016954329

WALGREENS #5527 (Continued)

Owner/Operator Address: Owner/Operator City,State,Zip: Owner/Operator Telephone: Owner/Operator Telephone Ext: Owner/Operator Fax: Owner/Operator Email:

Owner/Operator Indicator: Owner/Operator Name: Legal Status: Date Became Current: Date Ended Current: Owner/Operator Address: Owner/Operator Telephone: Owner/Operator Telephone Ext: Owner/Operator Fax: Owner/Operator Email:

Owner/Operator Indicator: Owner/Operator Name: Legal Status: Date Became Current: Date Ended Current: Owner/Operator Address: Owner/Operator Telephone: Owner/Operator Telephone Ext: Owner/Operator Fax: Owner/Operator Email:

Historic Generators:

Receive Date: Handler Name: WALGREENS #5527 Federal Waste Generator Description: State District Owner: Large Quantity Handler of Universal Waste: Recognized Trader Importer: Recognized Trader Exporter: Spent Lead Acid Battery Importer: Spent Lead Acid Battery Exporter: Current Record: Non Storage Recycler Activity: Electronic Manifest Broker:

Receive Date: Handler Name: WALGREENS #5527 Federal Waste Generator Description: State District Owner: Large Quantity Handler of Universal Waste: Recognized Trader Importer: Recognized Trader Exporter: Spent Lead Acid Battery Importer: Spent Lead Acid Battery Exporter: Current Record: Non Storage Recycler Activity: Electronic Manifest Broker: 104 WILMOT RD DEERFIELD, IL 60015 847-315-4139 Not reported Not reported Not reported

Operator WALGREEN CO. Private 2001-08-10 00:00:00. Not reported 200 WILMONT RD. DEERFIELD, IL 60015 Not reported Not reported Not reported Not reported

Owner WALTRUST PROPERTIES INC Private 2001-06-25 00:00:00. Not reported 104 WILMOT RD DEERFIELD, IL 60015 Not reported Not reported Not reported Not reported Not reported

2014-03-01 00:00:00.0

Conditionally Exempt Small Quantity Generator Not reported No No No No No Not reported Not reported

2016-04-06 00:00:00.0

Conditionally Exempt Small Quantity Generator Not reported No No No No No Not reported Not reported Not reported

Database(s)

EDR ID Number EPA ID Number

	WALGREENS #5527 (Continued)					1016954329
	WALGREENS #5527 (Continued)					1010954529
	Receive Date:		2020-08-03	3 00:00:00.0		
	Handler Name: WALGREEN					
	Federal Waste Generator Description	ו:		ntity Generator		
	State District Owner:	A/	Not reporte	ed		
	Large Quantity Handler of Universal	Waste:	No			
	Recognized Trader Importer:		No No			
	Recognized Trader Exporter: Spent Lead Acid Battery Importer:		No			
	Spent Lead Acid Battery Exporter:		No			
	Current Record:		Yes			
	Non Storage Recycler Activity:		No			
	Electronic Manifest Broker:		No			
	List of NAICS Codes and Descriptions:					
	NAICS Code:	44611				
	NAICS Description:	PHARMACIES A	ND DRUG S	TORES		
	NAICS Code:	446110				
	NAICS Description: PHARMACIES AND DRUG STORES			TORES		
	-	Facility Has Received Notices of Violations:				
	Violations:		No Violatio	ons Found		
	Evaluation Action Summary:					
	Evaluations:	No Evaluations Found				
C14 WSW 1/8-1/4 0.223 mi. 1176 ft. Relative: Higher Actual: 1570 ft.	Handler Address: Handler City,State,Zip: EPA ID: Contact Name: Contact Address: Contact City,State,Zip: Contact Telephone: Contact Fax: Contact Fax: Contact Email: Contact Title:	BEAR VALLEY C	LEANERS	R(1991-05-07 00:00:00.0 25030 ALLESSANGREE MORENO VALLEY, CA CAD983582479 CHONG KIM 25030 ALLESSANGREE MORENO VALLEY, CA 714-242-0898 Not reported Not reported Not reported Not reported 09	92553) BLVD STE	
	EPA Region: Land Type: Federal Waste Generator Descriptior Non-Notifier: Biennial Report Cycle: Accessibility: Active Site Indicator: State District Owner:	1:		Other Small Quantity Generato Not reported Not reported Handler Activities CA	pr	
	Land Type: Federal Waste Generator Descriptior Non-Notifier: Biennial Report Cycle: Accessibility: Active Site Indicator:	n:		Small Quantity Generato Not reported Not reported Not reported Handler Activities		

Database(s)

EDR ID Number EPA ID Number

BEAR VALLEY CLEANERS (Continued)

Mailing City,State,Zip:	MORENO VALLEY, CA 92553		
Owner Name:	KIM CHONG WON		
Owner Type:	Private		
Operator Name:	NOT REQUIRED		
Operator Type:	Private		
Short-Term Generator Activity:	No		
Importer Activity:	No		
Mixed Waste Generator:	No		
Transporter Activity:	No		
Transfer Facility Activity:	No		
Recycler Activity with Storage:	No		
Small Quantity On-Site Burner Exemption:	No		
Smelting Melting and Refining Furnace Exemption:	No		
Underground Injection Control:	No		
Off-Site Waste Receipt:	No		
Universal Waste Indicator:	No		
	No		
Universal Waste Destination Facility:			
Federal Universal Waste:	No		
Active Site Fed-Reg Treatment Storage and Disposal Facility:	Not reported		
Active Site Converter Treatment storage and Disposal Facility:	Not reported		
Active Site State-Reg Treatment Storage and Disposal Facility:	Not reported		
Active Site State-Reg Handler:			
Federal Facility Indicator:	Not reported		
Hazardous Secondary Material Indicator:	NN		
Sub-Part K Indicator:	Not reported		
Commercial TSD Indicator:	No		
Treatment Storage and Disposal Type:	Not reported		
2018 GPRA Permit Baseline:	Not on the Baseline		
2018 GPRA Renewals Baseline:	Not on the Baseline		
Permit Renewals Workload Universe:	Not reported		
Permit Workload Universe:	Not reported		
Permit Progress Universe:	Not reported		
Post-Closure Workload Universe:	Not reported		
Closure Workload Universe:	Not reported		
202 GPRA Corrective Action Baseline:	No		
Corrective Action Workload Universe:	No		
Subject to Corrective Action Universe:	No		
Non-TSDFs Where RCRA CA has Been Imposed Universe:	No		
TSDFs Potentially Subject to CA Under 3004 (u)/(v) Universe:	No		
TSDFs Only Subject to CA under Discretionary Auth Universe:	No		
Corrective Action Priority Ranking:	No NCAPS ranking		
Environmental Control Indicator:	No		
Institutional Control Indicator:	No		
Human Exposure Controls Indicator:	N/A		
Groundwater Controls Indicator:	N/A		
Operating TSDF Universe:	Not reported		
Full Enforcement Universe:	Not reported		
Significant Non-Complier Universe:	No		
Unaddressed Significant Non-Complier Universe:	No		
Addressed Significant Non-Complier Universe:	No		
Significant Non-Complier With a Compliance Schedule Universe:	No		
Financial Assurance Required:	Not reported		
Handler Date of Last Change:	2002-06-27 03:35:09.0		
Recognized Trader-Importer:	No		
Recognized Trader-Exporter:	No		
Importer of Spent Lead Acid Batteries:	No		
Exporter of Spent Lead Acid Batteries:	No		

1000594418

Database(s)

EDR ID Number EPA ID Number

1000594418

BEAR VALLEY CLEANERS (Continued)

Recycler Activity Without Storage: Manifest Broker: Sub-Part P Indicator:

Handler - Owner Operator: Owner/Operator Indicator: Owner/Operator Name: Legal Status: Date Became Current: Date Ended Current: Owner/Operator Address: Owner/Operator City,State,Zip: Owner/Operator Telephone: Owner/Operator Telephone Ext: Owner/Operator Fax: Owner/Operator Email:

Owner/Operator Indicator: Owner/Operator Name: Legal Status: Date Became Current: Date Ended Current: Owner/Operator Address: Owner/Operator City,State,Zip: Owner/Operator Telephone: Owner/Operator Telephone Ext: Owner/Operator Fax: Owner/Operator Email:

Historic Generators: Receive Date: Handler Name: BEAR VALLEY CLEANERS Federal Waste Generator Description: State District Owner: Large Quantity Handler of Universal Waste: Recognized Trader Importer: Recognized Trader Exporter: Spent Lead Acid Battery Importer: Spent Lead Acid Battery Exporter: Current Record: Non Storage Recycler Activity: Electronic Manifest Broker:

List of NAICS Codes and Descriptions: NAICS Codes:

Facility Has Received Notices of Violations: Violations:

Evaluation Action Summary: Evaluations: Not reported Not reported No

Owner KIM CHONG WON Private Not reported Not reported NOT REQUIRED NOT REQUIRED, ME 99999 415-555-1212 Not reported Not reported Not reported Operator NOT REQUIRED Private Not reported Not reported NOT REQUIRED NOT REQUIRED, ME 99999 415-555-1212

NOT REQUIRED, ME 99 415-555-1212 Not reported Not reported Not reported

1991-05-07 00:00:00.0

Small Quantity Generator CA No No No Yes Not reported Not reported

No NAICS Codes Found

No Violations Found

No Evaluations Found

Database(s)

EDR ID Number **EPA ID Number**

1000594418

BEAR VALLEY CLEANERS (Continued)

FINDS:

Registry ID:

110006481075

Click Here:

Environmental Interest/Information System:

RCRAInfo is a national information system that supports the Resource Conservation and Recovery Act (RCRA) program through the tracking of events and activities related to facilities that generate, transport, and treat, store, or dispose of hazardous waste. RCRAInfo allows RCRA program staff to track the notification, permit, compliance, and corrective action activities required under RCRA. STATE MASTER

Click this hyperlink while viewing on your computer to access additional FINDS: detail in the EDR Site Report.

ECHO:

Envid: Registry ID: DFR URL: Name: Address: City.State.Zip:

1000594418 110006481075 http://echo.epa.gov/detailed-facility-report?fid=110006481075 BEAR VALLEY CLEANERS 25030 ALLESSANGRED BLVD STE K MORENO VALLEY, CA 92553

E15 **BEAR VALLEY CLEANERS**

West 1/8-1/4 0.225 mi. 1187 ft.	25030 ALLESSANDRA BLVD MORENO VALLEY, CA 92553 Site 1 of 9 in cluster E	
Relative:	DRYCLEANERS:	
Higher	Name:	BEAR VALLEY CLEANERS
Actual:	Address:	25030 ALLESSANDRA BLVE
1573 ft.	City,State,Zip:	MORENO VALLEY, CA 9255
	EPA Id:	CAL000045514
	NAICS Code:	81232
	NAICS Description:	Drycleaning and Laundry Ser
	SIC Code:	7211

SIC Description:

Create Date:

Facility Active:

Inactive Date: Facility Addr2:

Owner Name:

Owner Address:

Owner Address 2:

Owner Telephone: Contact Name:

Contact Address:

Mailing Name:

Mailing City: Mailing State:

Contact Address 2:

Contact Telephone: Contact Fax:

Mailing Address 1:

Mailing Address 2:

ESSANDRA BLVD ALLEY, CA 925530000 5514 and Laundry Services (except Coin-Operated) 7211 Power Laundries, Family and Commercial 06/25/1991 No 06/30/2003 Not reported KIM CHONG WON 1599 HIGHRIDGE ST Not reported 9097802984 CHONG WON KIM/OWNER 1599 HIGHRIDGE ST Not reported 9097802984 Not reported Not reported 25030 ALESSANDRO BLVD #K Not reported MORENO VALLEY CA

DRYCLEANERS S105030818 HWTS N/A

Database(s)

EDR ID Number **EPA ID Number**

BEAR VALLEY CLEANERS (Continued)

Mailing Zip:	925530000
Owner Fax:	Not reported
Region Code:	4
Latitude:	33.917348
Longitude:	-117.225769

HWTS:

Name: Address: Address 2: City,State,Zip: EPA ID: Inactive Date: Create Date: Last Act Date: Mailing Name: Mailing Address: Mailing Address 2: Mailing City, State, Zip: Owner Name: Owner Address: Owner Address 2: Owner City, State, Zip: Contact Name: Contact Address: Contact Address 2: City,State,Zip:

NAICS:

EPA ID: Create Date: NAICS Code: NAICS Description: Issued EPA ID Date: Inactive Date: Facility Name: Facility Address: Facility Address 2: Facility City: Facility County: Facility State: Facility Zip:

25030 ALLESSANDRA BLVD Not reported MORENO VALLEY, CA 925530000 CAL000045514 06/30/2003 06/25/1991 04/19/2004 Not reported 25030 ALESSANDRO BLVD #K Not reported MORENO VALLEY, CA 925530000 KIM CHONG WON 1599 HIGHRIDGE ST Not reported RIVERSIDE, CA 925060000 CHONG WON KIM/OWNER 1599 HIGHRIDGE ST Not reported **RIVERSIDE, CA 925060000**

BEAR VALLEY CLEANERS

CAL000045514 2002-03-14 16:36:27.000 81232 Drycleaning and Laundry Services (except Coin-Operated) 1991-06-25 00:00:00 2003-06-30 00:00:00 BEAR VALLEY CLEANERS 25030 ALLESSANDRA BLVD Not reported MORENO VALLEY Not reported CA 925530000

E16 STEPHEN S. YANG, D.D.S., INC. 25030 ALESSANDRO BLVD STE D West

1/8-1/4 **MORENO VALLEY, CA 92553**

1187 ft. Site 2 of 9 in cluster E

0.225 mi.

Relative: RCRA NonGen / NLR: Higher Date Form Received by Agency: Handler Name: Actual: Handler Address: 1573 ft. Handler City, State, Zip: EPA ID: Contact Name: Contact Address:

1993-05-10 00:00:00.0

STEPHEN S. YANG, D.D.S., INC. 25030 ALESSANDRO BLVD STE D MORENO VALLEY, CA 92553-0000 CAL000098606 STEPHEN YANG 25030 ALESSANDRO BLVD STE D

RCRA NonGen / NLR

S105030818

1024791148

CAL000098606

EDR ID Number Database(s) EPA ID Number

STEPHEN S. YANG, D.D.S., INC. (Continued)

Contact City, State, Zip: Contact Telephone: Contact Fax: Contact Email: Contact Title: EPA Region: Land Type: Federal Waste Generator Description: Non-Notifier: **Biennial Report Cycle:** Accessibility: Active Site Indicator: State District Owner: State District: Mailing Address: Mailing City, State, Zip: Owner Name: Owner Type: **Operator Name:** Operator Type: Short-Term Generator Activity: Importer Activity: Mixed Waste Generator: Transporter Activity: Transfer Facility Activity: Recycler Activity with Storage: Small Quantity On-Site Burner Exemption: Smelting Melting and Refining Furnace Exemption: Underground Injection Control: Off-Site Waste Receipt: Universal Waste Indicator: Universal Waste Destination Facility: Federal Universal Waste: Active Site Fed-Reg Treatment Storage and Disposal Facility: Active Site Converter Treatment storage and Disposal Facility: Active Site State-Reg Treatment Storage and Disposal Facility: Active Site State-Reg Handler: Federal Facility Indicator: Hazardous Secondary Material Indicator: Sub-Part K Indicator: Commercial TSD Indicator: Treatment Storage and Disposal Type: 2018 GPRA Permit Baseline: 2018 GPRA Renewals Baseline: Permit Renewals Workload Universe: Permit Workload Universe: Permit Progress Universe: Post-Closure Workload Universe: Closure Workload Universe: 202 GPRA Corrective Action Baseline: Corrective Action Workload Universe: Subject to Corrective Action Universe: Non-TSDFs Where RCRA CA has Been Imposed Universe: TSDFs Potentially Subject to CA Under 3004 (u)/(v) Universe: TSDFs Only Subject to CA under Discretionary Auth Universe: Corrective Action Priority Ranking: Environmental Control Indicator:

1024791148

MORENO VALLEY, CA 92553 951-924-0993 000-000-0000 ALESSANDROFAMILYDENTISTRY@GMAIL.COM Not reported 09 Not reported Not a generator, verified Not reported Not reported Not reported Handler Activities Not reported Not reported 25030 ALESSANDRO BLVD STE D MORENO VALLEY, CA 92553-0000 STEPHEN S. YANG, D.D.S., INC. Other STEPHEN YANG Other No Yes Yes No Not reported Not reported Not reported Not reported Ν Not reported No Not reported Not on the Baseline Not on the Baseline Not reported Not reported Not reported Not reported Not reported No No No No No No No NCAPS ranking

No

Database(s)

EDR ID Number EPA ID Number

STEPHEN S. YANG, D.D.S., INC. (Continued)

Institutional Control Indicator:	No
Human Exposure Controls Indicator:	N/A
Groundwater Controls Indicator:	N/A
Operating TSDF Universe:	Not reported
Full Enforcement Universe:	Not reported
Significant Non-Complier Universe:	No
Unaddressed Significant Non-Complier Universe:	No
Addressed Significant Non-Complier Universe:	No
Significant Non-Complier With a Compliance Schedule Universe:	No
Financial Assurance Required:	Not reported
Handler Date of Last Change:	2018-09-05 15:42:23.0
Recognized Trader-Importer:	No
Recognized Trader-Exporter:	No
Importer of Spent Lead Acid Batteries:	No
Exporter of Spent Lead Acid Batteries:	No
Recycler Activity Without Storage:	No
Manifest Broker:	No
Sub-Part P Indicator:	No

Handler - Owner Operator: Owner/Operator Indicator: Owner/Operator Name: Legal Status: Date Became Current: Date Ended Current: Owner/Operator Address: Owner/Operator City,State,Zip: Owner/Operator Telephone: Owner/Operator Telephone Ext: Owner/Operator Fax: Owner/Operator Email:

Owner/Operator Indicator: Owner/Operator Name: Legal Status: Date Became Current: Date Ended Current: Owner/Operator Address: Owner/Operator City,State,Zip: Owner/Operator Telephone: Owner/Operator Telephone Ext: Owner/Operator Fax: Owner/Operator Email: Operator STEPHEN YANG Other Not reported 25030 ALESSANDRO BLVD STE D MORENO VALLEY, CA 92553 951-924-0993 Not reported Not reported Not reported

Owner STEPHEN S. YANG, D.D.S., INC. Other Not reported 25030 ALESSANDRO BLVD STE D MORENO VALLEY, CA 92553-0000 951-924-0993 Not reported Not reported Not reported

Historic Generators:	
Receive Date:	1993-05-10 00:00:00.0
Handler Name: STEPHEN S. YA	NG, D.D.S., INC.
Federal Waste Generator Description:	Not a generator, verified
State District Owner:	Not reported
Large Quantity Handler of Universal Wast	e: No
Recognized Trader Importer:	No
Recognized Trader Exporter:	No
Spent Lead Acid Battery Importer:	No
Spent Lead Acid Battery Exporter:	No
Current Record:	Yes

1024791148

		Y		
Map ID Direction	MAP FINDINGS			
Distance Elevation	Site		Database(s)	EDR ID Number EPA ID Number
	STEPHEN S. YANG, D.D.S., INC. (Cont	tinued)		1024791148
	Non Storage Recycler Activity: Electronic Manifest Broker:	Not reported Not reported		
	List of NAICS Codes and Descriptions NAICS Code: NAICS Description:	62121 OFFICES OF DENTISTS		
	Facility Has Received Notices of Viola Violations:	tions: No Violations Found		
	Evaluation Action Summary: Evaluations:	No Evaluations Found		
E17 West 1/8-1/4 0.225 mi.	BEAR VALLEY CLEANERS, OCK HYU 25030 ALESSANDRO BLVD STE K MORENO VALLEY, CA 92553	N KIM DBA	DRYCLEANERS	S121695549 N/A
1187 ft.	Site 3 of 9 in cluster E			
Relative: Higher	DRYCLEAN SOUTH COAST: Name:	BEAR VALLEY CLEANERS, OCK HY	UN KIM DBA	
Actual: 1573 ft.	Address: City,State,Zip: Facility ID: Application Number: Permit Number:	25030 ALESSANDRO BLVD STE K MORENO VALLEY, CA 92553 142260 435710 F71641		
	Status: Representative Name: Representative Telephone: Permit Status:	S OCK HYUN KIM 951 2420898 INACTIVE		
	BCAT Number: BCAT Description: CCAT Number: CCAT Description:	000601 DRY CLEANING, DRY-TO-DRY NON Not reported Not reported	-VENT, PERC	
	UTM East: UTM North: Application Date:	479.1539917 3752.8220215 10/08/2004		
	PO Issue Date: NAICS Code: SIC Code:	11/02/2004 Not reported 7216		
E18 West 1/8-1/4 0.225 mi.	BEAR VALLEY CLEANERS 25030 ALESSANDRO BLVD #1K MORENO VALLEY, CA 92388		DRYCLEANERS	S121698264 N/A
1187 ft.	Site 4 of 9 in cluster E			
Relative: Higher Actual: 1573 ft.	DRYCLEAN SOUTH COAST: Name: Address: City,State,Zip: Facility ID: Application Number: Permit Number:	BEAR VALLEY CLEANERS 25030 ALESSANDRO BLVD #1K MORENO VALLEY, CA 92388 52091 142139		
		M51456	TOPEZE	842.2s Page 106

Map ID		MAP FINDINGS		
Direction Distance Elevation	Site		Database(s)	EDR ID Number EPA ID Number
	BEAR VALLEY CLEANERS (Continued) Status: Representative Name:	O FRED DOUGHERTY		S121698264
	Representative Telephone: Permit Status: BCAT Number: BCAT Description: CCAT Number: CCAT Description: UTM East: UTM North: Application Date: PO Issue Date: NAICS Code: SIC Code:	714 2420898 INACTIVE 000234 DRY CLEANING EQUII Not reported Not reported 0 0 03/03/1986 07/25/1986 Not reported 7216	P PERCHLOROETHYLENE	
E19 West 1/8-1/4 0.225 mi. 1187 ft.	SALLY BEAUTY SUPPLIES 25030 ALESSANDRO BLVD MORENO VALLEY, CA 92553 Site 5 of 9 in cluster E		RCRA NonGen / NLR	1024852599 CAL000411845
Relative: Higher Actual: 1573 ft.	RCRA NonGen / NLR: Date Form Received by Agency: Handler Name: SAL Handler Address: Handler City,State,Zip: EPA ID: Contact Name: Contact Address: Contact City,State,Zip: Contact City,State,Zip: Contact Tepphone: Contact Fax: Contact Fax: Contact Fax: Contact Title: EPA Region: Land Type: Federal Waste Generator Description: Non-Notifier: Biennial Report Cycle: Accessibility: Active Site Indicator: State District Owner: State District Owner: State District: Mailing Address: Mailing City,State,Zip: Owner Name: Owner Type: Operator Name: Operator Type: Short-Term Generator Activity: Importer Activity: Mixed Waste Generator: Transporter Activity: Transfer Facility Activity: Recycler Activity with Storage: Small Quantity On-Site Burner Exemption Smelting Melting and Refining Furnace Es Underground Injection Control:		2015-10-29 00:00:00.0 25030 ALESSANDRO BLVD MORENO VALLEY, CA 92553-438 CAL000411845 RANDY GOSS 3001 COLORADO BLVD DENTON, TX 76210 940-898-7500 Not reported RGOSS@SALLYBEAUTY.COM Not reported Not reported SALLY BEAUTY HOLDING LLC Other RANDY GOSS Other No No No No No No No No No No	

Database(s)

EDR ID Number EPA ID Number

SALLY BEAUTY SUPPLIES (Continued)

Off-Site Waste Receipt:	No
Universal Waste Indicator:	Yes
Universal Waste Destination Facility:	Yes
Federal Universal Waste:	No
Active Site Fed-Reg Treatment Storage and Disposal Facility:	Not reported
Active Site Converter Treatment storage and Disposal Facility:	Not reported
Active Site State-Reg Treatment Storage and Disposal Facility:	Not reported
Active Site State-Reg Handler:	'
Federal Facility Indicator:	Not reported
Hazardous Secondary Material Indicator:	N
Sub-Part K Indicator:	Not reported
Commercial TSD Indicator:	No
Treatment Storage and Disposal Type:	Not reported
2018 GPRA Permit Baseline:	Not on the Baseline
2018 GPRA Renewals Baseline:	Not on the Baseline
Permit Renewals Workload Universe:	Not reported
Permit Workload Universe:	Not reported
Permit Progress Universe:	Not reported
Post-Closure Workload Universe:	Not reported
Closure Workload Universe:	Not reported
202 GPRA Corrective Action Baseline:	No
Corrective Action Workload Universe:	No
Subject to Corrective Action Universe:	No
Non-TSDFs Where RCRA CA has Been Imposed Universe:	No
TSDFs Potentially Subject to CA Under 3004 (u)/(v) Universe:	No
TSDFs Only Subject to CA under Discretionary Auth Universe:	No
Corrective Action Priority Ranking:	No NCAPS ranking
Environmental Control Indicator:	No
Institutional Control Indicator:	No
Human Exposure Controls Indicator:	N/A
Groundwater Controls Indicator:	N/A
Operating TSDF Universe:	Not reported
Full Enforcement Universe:	Not reported
Significant Non-Complier Universe:	No
Unaddressed Significant Non-Complier Universe:	No
Addressed Significant Non-Complier Universe:	No
Significant Non-Complier With a Compliance Schedule Universe:	No
Financial Assurance Required:	Not reported
Handler Date of Last Change:	2018-09-06 17:07:01.0
Recognized Trader-Importer:	No
Recognized Trader-Exporter:	No
Importer of Spent Lead Acid Batteries:	No
Exporter of Spent Lead Acid Batteries:	No
Recycler Activity Without Storage:	No
Manifest Broker:	No
Sub-Part P Indicator:	No

Handler - Owner Operator: Owner/Operator Indicator: Owner/Operator Name: Legal Status: Date Became Current: Date Ended Current: Owner/Operator Address: Owner/Operator City,State,Zip: Owner/Operator Telephone:

Owner SALLY BEAUTY HOLDING LLC Other Not reported 3001 COLORADO BLVD DENTON, TX 76210 940-898-7500

1024852599

E20 West 1/8-1/4 0.225 mi. 1187 ft. Relative: Higher Actual: 1573 ft. MAP FINDINGS

Database(s)

EDR ID Number EPA ID Number

1024852599

SALLY BEAUTY SUPPLIES (Continued)

SALLI BLAOTI SOIT LILS (Continued)		1024032333
Owner/Operator Telephone Ext:	Not reported	
Owner/Operator Fax:	Not reported	
Owner/Operator Email:	Not reported	
	Not reported	
Owner/Operator Indicator:	Operator	
Owner/Operator Name:	RANDY GOSS	
•	Other	
Legal Status:		
Date Became Current:	Not reported	
Date Ended Current:	Not reported	
Owner/Operator Address:	3001 COLORADO BLVD	
Owner/Operator City,State,Zip:	DENTON, TX 76210	
Owner/Operator Telephone:	940-898-7500	
Owner/Operator Telephone Ext:	Not reported	
Owner/Operator Fax:	Not reported	
Owner/Operator Email:	Not reported	
Historic Generators:		
Receive Date:	2015-10-29 00:00:00.0	
Handler Name: SALLY BEAUTY	SUPPLIES	
Federal Waste Generator Description:	Not a generator, verified	
State District Owner:	Not reported	
Large Quantity Handler of Universal Waste	•	
Recognized Trader Importer:	No	
Recognized Trader Exporter:	No	
Spent Lead Acid Battery Importer:	No	
Spent Lead Acid Battery Exporter:	No	
Current Record:	Yes	
Non Storage Recycler Activity: Electronic Manifest Broker:	Not reported Not reported	
List of NAICS Codes and Descriptions: NAICS Code: 4461 NAICS Description: COS	2 METICS, BEAUTY SUPPLIES, AND PERFUME STORES	
Facility Has Received Notices of Violations:		
Violations:	No Violations Found	
Evaluation Action Summary:		
Evaluations:	No Evaluations Found	
BEAR VALLEY CLEANERS, SA HYUN KIM DI	BA DRYCLEANERS	S121695720
25030 ALESSANDRO BLVD STE K MORENO VALLEY, CA 92553		N/A
Site 6 of 9 in cluster E		
DRYCLEAN SOUTH COAST:		
Name:	BEAR VALLEY CLEANERS, SA HYUN KIM DBA	
Address:	25030 ALESSANDRO BLVD STE K	
City,State,Zip:	MORENO VALLEY, CA 92553	
Facility ID:	144991	
Application Number:	445423	
Permit Number:	F77746	
Status:	Δ.	
	A	
Representative Name:	A SA HYUN KIM	

E21

MAP FINDINGS

951 2420898 INACTIVE

000601

BEAR VALLEY CLEANERS, SA HYUN KIM DBA (Continued)

Representative Telephone:

Permit Status: BCAT Number:

EDR ID Number Database(s)

EPA ID Number

S121695720

BCAT Description: DRY CLEANING, DRY-TO-DRY NON-VENT, PERC CCAT Number: Not reported CCAT Description: Not reported UTM East: 479.1539917 UTM North: 3752.8220215 Application Date: 06/28/2005 PO Issue Date: 09/07/2005 NAICS Code: 812320 SIC Code: 7216 Name: BEAR VALLEY CLEANERS, SA HYUN KIM DBA Address: 25030 ALESSANDRO BLVD STE K City,State,Zip: MORENO VALLEY, CA 92553 Facility ID: 144991 Application Number: 451946 Permit Number: F80297 Status: А Representative Name: SA HYUN KIM Representative Telephone: 951 2420898 Permit Status: ACTIVE BCAT Number: 000233 BCAT Description: DRY CLEANING EQUIP PETROLEUM SOLVENT CCAT Number: Not reported CCAT Description: Not reported UTM East: 479.1539917 UTM North: 3752.8220215 Application Date: 01/03/2006 PO Issue Date: 01/24/2006 NAICS Code: 812320 SIC Code: 7216 **BEAR VALLEY CLEANERS RCRA NonGen / NLR** 1024810077 West 25030 ALESSANDRO BLVD STE K CAL000287998 MORENO VALLEY, CA 92553 1/8-1/4 0.225 mi. 1187 ft. Site 7 of 9 in cluster E **Relative:** RCRA NonGen / NLR: Higher Date Form Received by Agency: 2004-11-08 00:00:00.0 **BEAR VALLEY CLEANERS** Handler Name: Actual: Handler Address: 25030 ALESSANDRO BLVD STE K 1573 ft. MORENO VALLEY, CA 92553-4383 Handler City, State, Zip: EPA ID: CAL000287998 Contact Name: SA HYUN KIM Contact Address: 27730 BALBOA CT Contact City, State, Zip: MENIFEE, CA 92585 Contact Telephone: 951-990-7092 Contact Fax: 000-000-0000 Contact Email: 0110SAHYUN@HANMAIL.NET Not reported Contact Title: EPA Region: 09 Land Type: Not reported Federal Waste Generator Description: Not a generator, verified Non-Notifier: Not reported **Biennial Report Cycle:** Not reported TC6575842.2s Page 110

Database(s)

EDR ID Number EPA ID Number

BEAR VALLEY CLEANERS (Continued)

Accessibility:	Not reported
Active Site Indicator:	Handler Activities
State District Owner:	Not reported
State District:	Not reported
Mailing Address:	25030 ALESSANDRO BLVD #K
Mailing City,State,Zip:	MORENO VALLEY, CA 92553-0000
Owner Name:	SA HYUN KIM
Owner Type:	Other
Operator Name:	SA HYUN KIM
Operator Type:	Other
Short-Term Generator Activity:	No
Importer Activity:	No
Mixed Waste Generator:	No
Transporter Activity:	No
Transfer Facility Activity:	No
Recycler Activity with Storage:	No
Small Quantity On-Site Burner Exemption:	No
Smelting Melting and Refining Furnace Exemption:	No
Underground Injection Control:	No
Off-Site Waste Receipt:	No
Universal Waste Indicator:	Yes
Universal Waste Destination Facility:	Yes
Federal Universal Waste:	No
Active Site Fed-Reg Treatment Storage and Disposal Facility:	Not reported
Active Site Converter Treatment storage and Disposal Facility:	Not reported
Active Site State-Reg Treatment Storage and Disposal Facility:	Not reported
Active Site State-Reg Handler:	
Federal Facility Indicator:	Not reported
Hazardous Secondary Material Indicator:	N
Sub-Part K Indicator:	Not reported
Commercial TSD Indicator:	No
Treatment Storage and Disposal Type:	Not reported
2018 GPRA Permit Baseline:	Not on the Baseline
2018 GPRA Renewals Baseline:	Not on the Baseline
Permit Renewals Workload Universe:	Not reported
Permit Workload Universe:	· · ·
Permit Progress Universe:	Not reported Not reported
Post-Closure Workload Universe:	
	Not reported
Closure Workload Universe:	Not reported
202 GPRA Corrective Action Baseline:	No
Corrective Action Workload Universe:	No
Subject to Corrective Action Universe:	No
Non-TSDFs Where RCRA CA has Been Imposed Universe:	No
TSDFs Potentially Subject to CA Under 3004 (u)/(v) Universe:	No
TSDFs Only Subject to CA under Discretionary Auth Universe:	No
Corrective Action Priority Ranking:	No NCAPS ranking
Environmental Control Indicator:	No
Institutional Control Indicator:	No
Human Exposure Controls Indicator:	N/A
Groundwater Controls Indicator:	N/A
Operating TSDF Universe:	Not reported
Full Enforcement Universe:	Not reported
Significant Non-Complier Universe:	No
Unaddressed Significant Non-Complier Universe:	No
Addressed Significant Non-Complier Universe:	No
Significant Non-Complier With a Compliance Schedule Universe:	No
Financial Assurance Required:	Not reported

1024810077

MAP FINDINGS

Database(s)

EDR ID Number **EPA ID Number**

BEAR VALLEY CLEANERS (Continued)

Handler Date of Last Change:	2018-09-05 20:26:08.0
Recognized Trader-Importer:	No
Recognized Trader-Exporter:	No
Importer of Spent Lead Acid Batteries:	No
Exporter of Spent Lead Acid Batteries:	No
Recycler Activity Without Storage:	No
Manifest Broker:	No
Sub-Part P Indicator:	No

Handler - Owner Operator: Owner/Operator Indicator: Owner Owner/Operator Name: SA HYUN KIM Legal Status: Other Date Became Current: Not reported Date Ended Current: Not reported 25030 ALESSANDRO BLVD K Owner/Operator Address: Owner/Operator City,State,Zip: MORENO VALLEY, CA 92553-0000 951-990-7092 Owner/Operator Telephone: Owner/Operator Telephone Ext: Not reported Owner/Operator Fax: Not reported Owner/Operator Email: Not reported Owner/Operator Indicator: Operator Owner/Operator Name: SA HYUN KIM Legal Status: Other Date Became Current: Not reported Date Ended Current: Not reported 27730 BALBOA CT Owner/Operator Address: MENIFEE, CA 92585 Owner/Operator City,State,Zip: Owner/Operator Telephone: 951-990-7092 Owner/Operator Telephone Ext: Not reported **Owner/Operator Fax:** Not reported Owner/Operator Email: Not reported Historic Generators: Receive Date: 2004-11-08 00:00:00.0 BEAR VALLEY CLEANERS Handler Name: Federal Waste Generator Description: Not a generator, verified State District Owner: Not reported Large Quantity Handler of Universal Waste: No Recognized Trader Importer: No Recognized Trader Exporter: No Spent Lead Acid Battery Importer: No Spent Lead Acid Battery Exporter: No Current Record: Yes Non Storage Recycler Activity: Not reported Electronic Manifest Broker: Not reported List of NAICS Codes and Descriptions: NAICS Code: 56299 NAICS Description: ALL OTHER WASTE MANAGEMENT SERVICES

Facility Has Received Notices of Violations: Violations:

No Violations Found

Map ID			MAP FINDINGS		
Direction Distance Elevation	Site			Database(s)	EDR ID Number EPA ID Number
	BEAR VALLEY CLEANERS	(Continued)			1024810077
	Evaluation Action Summary Evaluations:	<i>r</i> .	No Evaluations Found		
E22 West 1/8-1/4 0.225 mi. 1187 ft	BEAR VALLEY CLEANERS 25030 ALESSANDRO BLVD MORENO VALLEY, CA 9255 Site 8 of 9 in cluster F			DRYCLEANERS HAZNET HWTS	S113134613 N/A
1187 ft. Relative: Higher Actual: 1573 ft.	Site 8 of 9 in cluster E DRYCLEAN SOUTH COAS Name: Address: City,State,Zip: Facility ID: Application Number: Permit Number: Status: Representative Name: Representative Telephon Permit Status: BCAT Number: BCAT Description: CCAT Number: CCAT Description: UTM East: UTM North: Application Date: PO Issue Date: NAICS Code: SIC Code: Name: Address: City,State,Zip: Facility ID: Application Number: Permit Number: Pe	ne:	BEAR VALLEY CLEANERS 25030 ALESSANDRO BLVD STE K MORENO VALLEY, CA 92553 60916 198650 D09465 S C KIM 714 2420898 INACTIVE 000234 DRY CLEANING EQUIP PERCHLOR 02 ADSORBER (DRY CLEANING) REGI 479.1539917 3752.8220215 05/19/1989 08/08/1989 812320 7216 BEAR VALLEY CLEANERS 25030 ALESSANDRO BLVD STE K MORENO VALLEY, CA 92553 60916 212172 D12109 S		
	Status: Representative Name: Representative Telephon Permit Status: BCAT Number: BCAT Description: CCAT Number: CCAT Description: UTM East: UTM North: Application Date: PO Issue Date: NAICS Code: SIC Code: HAZNET:	ne:	S C KIM 714 2420898 INACTIVE 000234 DRY CLEANING EQUIP PERCHLOR 04 VAPOR RECOVERY UNIT COMPRE 479.1539917 3752.8220215 09/25/1989 11/27/1989 812320 7216		
	Name: Address: Address 2:	:	BEAR VALLEY CLEANERS 25030 ALESSANDRO BLVD STE K Not reported		

Database(s) EP

EDR ID Number EPA ID Number

S113134613

BEAR VALLEY CLEANERS (Continued)

City,State,Zip: Contact: Telephone: Mailing Name: Mailing Address: Year: Gepaid: TSD EPA ID: CA Waste Code: **Disposal Method:** Tons: Year: Gepaid: TSD EPA ID: CA Waste Code: **Disposal Method:** Tons: Year: Gepaid: TSD EPA ID: CA Waste Code: **Disposal Method:**

Tons:

Year: Gepaid: TSD EPA ID: CA Waste Code: Disposal Method:

Tons:

Year: Gepaid: TSD EPA ID: CA Waste Code: Disposal Method:

Tons:

Year: Gepaid: TSD EPA ID: CA Waste Code: Disposal Method: Tons:

Year: Gepaid: TSD EPA ID: CA Waste Code: MORENO VALLEY, CA 925530000 SA HYUN KIM 9519907101 Not reported 25030 ALESSANDRO BLVD #K

2019 CAL000287998 CAT080013352 223 - Unspecified oil-containing waste H039 - Other Recovery Of Reclamation For Reuse Including Acid Regeneration, Organics Recovery Ect 0.22935

2018 CAL000287998 CAT080013352 223 - Unspecified oil-containing waste H039 - Other Recovery Of Reclamation For Reuse Including Acid Regeneration, Organics Recovery Ect 0.22935

2017 CAL000287998 CAT080013352 223 - Unspecified oil-containing waste H039 - Other Recovery Of Reclamation For Reuse Including Acid Regeneration, Organics Recovery Ect 0.2085

2016 CAL000287998 CAT080013352 343 - Unspecified organic liquid mixture H039 - Other Recovery Of Reclamation For Reuse Including Acid Regeneration, Organics Recovery Ect 0.187

2015 CAL000287998 CAT080013352 343 - Unspecified organic liquid mixture H039 - Other Recovery Of Reclamation For Reuse Including Acid Regeneration, Organics Recovery Ect 0.187

2008 CAL000287998 NVR000076158 213 - Hydrocarbon solvents (benzene, hexane, Stoddard, Etc.) H020 - Solvents Recovery 0.125

2008 CAL000287998 NVR000076158 134 - Aqueous solution with total organic residues less than 10

Database(s) EP

EDR ID Number EPA ID Number

S113134613

BEAR VALLEY CLEANERS (Continued)

Disposal Method: Tons:

Year: Gepaid: TSD EPA ID: CA Waste Code:

Disposal Method: Tons:

Year: Gepaid: TSD EPA ID: CA Waste Code:

Disposal Method: Tons:

Year: Gepaid: TSD EPA ID: CA Waste Code: Disposal Method: Tons: percent H020 - Solvents Recovery Not reported 2008

CAL000287998 NVR000076158 211 - Halogenated solvents (chloroforms, methyl chloride, perchloroethylene, etc) H020 - Solvents Recovery Not reported

2007 CAL000287998 NVR000076158 211 - Halogenated solvents (chloroforms, methyl chloride, perchloroethylene, etc) H020 - Solvents Recovery Not reported

2007 CAL000287998 NVR000076158 213 - Hydrocarbon solvents (benzene, hexane, Stoddard, Etc.) H020 - Solvents Recovery 0.3

<u>Click this hyperlink</u> while viewing on your computer to access 5 additional CA HAZNET: record(s) in the EDR Site Report.

Additional Info: Year: Gen EPA ID:

> Shipment Date: Creation Date: Receipt Date: Manifest ID: Trans EPA ID: Trans 2 EPA ID: Trans 2 EPA ID: Trans 2 Name: TSDF EPA ID: Trans Name: TSDF Alt EPA ID: TSDF Alt Name: Waste Code Description: RCRA Code: Meth Code:

Quantity Tons: Waste Quantity: Quantity Unit: Additional Code 1: Additional Code 2: Additional Code 3: 2015 CAL000287998

20150210 5/17/2015 22:15:06 20150220 014061168JJK CAD028277036 ASBURY ENVIRONMENTAL SERVICES Not reported Not reported CAT080013352 DEMENNO / KERDOON Not reported Not reported 343 - Unspecified organic liquid mixture Not reported H039 - Other Recovery Of Reclamation For Reuse Including Acid Regeneration, Organics Recovery Ect 0.187 55 G Not reported Not reported Not reported

Not reported

Not reported

20071106

Database(s)

EDR ID Number EPA ID Number

BEAR VALLEY CLEANERS (Continued)

Additional Code 4: Additional Code 5:

Additional Info: Year: Gen EPA ID:

> Shipment Date: Creation Date: Receipt Date: Manifest ID: Trans EPA ID: Trans Name: Trans 2 EPA ID: Trans 2 Name: TSDF EPA ID: Trans Name: TSDF Alt EPA ID: TSDF Alt Name: Waste Code Description: RCRA Code: Meth Code: Quantity Tons: Waste Quantity: Quantity Unit: Additional Code 1: Additional Code 2: Additional Code 3: Additional Code 4: Additional Code 5: Shipment Date: Creation Date: Receipt Date: Manifest ID: Trans EPA ID: Trans Name: Trans 2 EPA ID: Trans 2 Name: TSDF EPA ID: Trans Name: TSDF Alt EPA ID: **TSDF Alt Name:** Waste Code Description: RCRA Code: Meth Code: Quantity Tons: Waste Quantity: Quantity Unit: Additional Code 1: Additional Code 2: Additional Code 3: Additional Code 4: Additional Code 5:

Shipment Date:

2007 CAL000287998 20071106 5/15/2008 18:30:08 20071112 000272150GBF CAR000166827 AMERICAN INDUSTRIAL SERVICES CAR000161836 **TECHNICHEM INC** NVR000076158 RESOLVENT INC Not reported Not reported 134 - Aqueous solution with <10% total organic residues D039 H020 - Solvents Recovery Not reported 20071106 5/15/2008 18:30:08 20071112 000272150GBF CAR000166827 AMERICAN INDUSTRIAL SERVICES CAR000161836 **TECHNICHEM INC** NVR000076158 **RESOLVENT INC** Not reported Not reported 211 - Halogenated solvents (chloroform, methyl chloride, perchloroethylene, etc. F002 H020 - Solvents Recovery Not reported Not reported

Database(s)

EDR ID Number **EPA ID Number**

S113134613

BEAR VALLEY CLEANERS (Continued)

Creation Date: Receipt Date: Manifest ID: Trans EPA ID: Trans Name: Trans 2 EPA ID: Trans 2 Name: TSDF EPA ID: Trans Name: TSDF Alt EPA ID: TSDF Alt Name: Waste Code Description: RCRA Code: Meth Code: Quantity Tons: Waste Quantity: Quantity Unit: Additional Code 1: Additional Code 2: Additional Code 3: Additional Code 4: Additional Code 5: Shipment Date: Creation Date: Receipt Date: Manifest ID: Trans EPA ID: Trans Name: Trans 2 EPA ID: Trans 2 Name: TSDF EPA ID: Trans Name: TSDF Alt EPA ID: TSDF Alt Name: Waste Code Description: RCRA Code: Meth Code: Quantity Tons: Waste Quantity: Quantity Unit: Additional Code 1: Additional Code 2: Additional Code 3: Additional Code 4: Additional Code 5: Shipment Date: Creation Date: Receipt Date: Manifest ID: Trans EPA ID: Trans Name: Trans 2 EPA ID: Trans 2 Name:

TSDF EPA ID:

5/15/2008 18:30:08 20071112 000272150GBF CAR000166827 AMERICAN INDUSTRIAL SERVICES CAR000161836 **TECHNICHEM INC** NVR000076158 **RESOLVENT INC** Not reported Not reported 211 - Halogenated solvents (chloroform, methyl chloride, perchloroethylene, etc. F002 H020 - Solvents Recovery Not reported 20071106 5/15/2008 18:30:08 20071112 000272150GBF CAR000166827 AMERICAN INDUSTRIAL SERVICES CAR000161836 **TECHNICHEM INC** NVR000076158 **RESOLVENT INC** Not reported Not reported 213 - Hydrocarbon solvents (benzene, hexane, Stoddard, etc. Not reported H020 - Solvents Recovery 0.15 300 Р Not reported Not reported Not reported Not reported Not reported 20070126 12/10/2007 18:30:18 20070201 000237374GBF CAR000166827 AMERICAN INDUSTRIAL SERVICES CAR000161836 **TECHNICHEM INC** NVR000076158

Database(s) EPA ID

EDR ID Number EPA ID Number

S113134613

BEAR VALLEY CLEANERS (Continued)

Trans Name:

TSDF Alt EPA ID:

TSDF Alt Name:

Waste Code Description: RCRA Code: Meth Code: Quantity Tons: Waste Quantity: Quantity Unit: Additional Code 1: Additional Code 2: Additional Code 3: Additional Code 4: Additional Code 5: Shipment Date: Creation Date: Receipt Date: Manifest ID: Trans EPA ID: Trans Name: Trans 2 EPA ID: Trans 2 Name: TSDF EPA ID: Trans Name: TSDF Alt EPA ID: **TSDF Alt Name:** Waste Code Description: RCRA Code: Meth Code: Quantity Tons: Waste Quantity: Quantity Unit: Additional Code 1: Additional Code 2: Additional Code 3: Additional Code 4: Additional Code 5: Shipment Date: Creation Date: Receipt Date: Manifest ID: Trans EPA ID: Trans Name: Trans 2 EPA ID: Trans 2 Name: TSDF EPA ID: Trans Name: TSDF Alt EPA ID: **TSDF Alt Name:** Waste Code Description:

RCRA Code: Meth Code: Quantity Tons: RESOLVENT INC Not reported Not reported 134 - Aqueous solution with <10% total organic residues D039 H020 - Solvents Recovery Not reported 20070126 12/10/2007 18:30:18 20070201 000237374GBF CAR000166827 AMERICAN INDUSTRIAL SERVICES CAR000161836 **TECHNICHEM INC** NVR000076158 **RESOLVENT INC** Not reported Not reported 211 - Halogenated solvents (chloroform, methyl chloride, perchloroethylene, etc. F002 H020 - Solvents Recovery Not reported 20070126 12/10/2007 18:30:18 20070201 000237374GBF CAR000166827 AMERICAN INDUSTRIAL SERVICES CAR000161836 **TECHNICHEM INC** NVR000076158 **RESOLVENT INC** Not reported Not reported 211 - Halogenated solvents (chloroform, methyl chloride, perchloroethylene, etc. F002 H020 - Solvents Recovery Not reported

Not reported

Not reported

Not reported

Database(s)

EDR ID Number EPA ID Number

S113134613

BEAR VALLEY CLEANERS (Continued)

Waste Quantity: Quantity Unit: Additional Code 1: Additional Code 2: Additional Code 3: Additional Code 4: Additional Code 5: Shipment Date: Creation Date: Receipt Date: Manifest ID: Trans EPA ID: Trans Name: Trans 2 EPA ID: Trans 2 Name: TSDF EPA ID: Trans Name: TSDF Alt EPA ID: TSDF Alt Name: Waste Code Description: RCRA Code: Meth Code: Quantity Tons: Waste Quantity: Quantity Unit: Additional Code 1: Additional Code 2: Additional Code 3: Additional Code 4: Additional Code 5: Additional Info: Year: Gen EPA ID: Shipment Date: Creation Date: Receipt Date: Manifest ID: Trans EPA ID: Trans Name: Trans 2 EPA ID: Trans 2 Name: TSDF EPA ID: Trans Name: TSDF Alt EPA ID: TSDF Alt Name: Waste Code Description: RCRA Code: Meth Code: Quantity Tons: Waste Quantity: Quantity Unit: Additional Code 1: Additional Code 2:

Not reported Not reported Not reported Not reported 20070126 12/10/2007 18:30:18 20070201 000237374GBF CAR000166827 AMERICAN INDUSTRIAL SERVICES CAR000161836 **TECHNICHEM INC** NVR000076158 RESOLVENT INC Not reported Not reported 213 - Hydrocarbon solvents (benzene, hexane, Stoddard, etc. Not reported H020 - Solvents Recovery 0.15 300 Р Not reported Not reported Not reported Not reported Not reported 2016 CAL000287998 20150210 5/17/2015 22:15:06 20150220 014061168JJK CAD028277036 ASBURY ENVIRONMENTAL SERVICES Not reported Not reported CAT080013352 DEMENNO / KERDOON Not reported Not reported 343 - Unspecified organic liquid mixture Not reported H039 - Other Recovery Of Reclamation For Reuse Including Acid Regeneration, Organics Recovery Ect 0.187 55 G Not reported Not reported

Not reported

Not reported

Not reported

Not reported

Not reported

Database(s)

EDR ID Number EPA ID Number

BEAR VALLEY CLEANERS (Continued)

Additional Code 3: Additional Code 4: Additional Code 5:

Additional Info: Year: Gen EPA ID:

Shipment Date: Creation Date: Receipt Date: Manifest ID: Trans EPA ID: Trans Name: Trans 2 EPA ID: Trans 2 Name: TSDF EPA ID: Trans Name: TSDF Alt EPA ID: TSDF Alt Name: Waste Code Description: RCRA Code: Meth Code: Quantity Tons: Waste Quantity: Quantity Unit: Additional Code 1: Additional Code 2: Additional Code 3: Additional Code 4: Additional Code 5: Additional Info:

Year: Gen EPA ID:

Shipment Date: Creation Date: Receipt Date: Manifest ID: Trans EPA ID: Trans Name: Trans 2 EPA ID: Trans 2 Name: TSDF EPA ID: Trans Name: TSDF Alt EPA ID: TSDF Alt Name: Waste Code Description: RCRA Code: Meth Code: Quantity Tons: Waste Quantity: Quantity Unit: Additional Code 1:

2017 CAL000287998 20171005 6/20/2018 18:31:46 20171018 017794394JJK CAD028277036 ASBURY ENVIRONMENTAL SERVICES Not reported Not reported CAT080013352 DEMENNO / KERDOON Not reported Not reported 223 - Unspecified oil-containing waste Not reported H039 - Other Recovery Of Reclamation For Reuse Including Acid Regeneration, Organics Recovery Ect 0.2085 50 G Not reported Not reported Not reported Not reported Not reported 2006 CAL000287998 20060322 7/7/2006 18:30:36 Not reported 24800646 CAR000166827 AMERICAN INDUSTRIAL SERVICES CAR000161836 **TECHNICHEM INC** NVR000076158 **RESOLVENT INC** Not reported Not reported 213 - Hydrocarbon solvents (benzene, hexane, Stoddard, etc. Not reported - Not reported Not reported Not reported

Not reported

Database(s)

EDR ID Number EPA ID Number

BEAR VALLEY CLEANERS (Continued)

Additional Code 2:

Additional Code 3: Additional Code 4: Additional Code 5: Shipment Date: Creation Date: Receipt Date: Manifest ID: Trans EPA ID: Trans Name: Trans 2 EPA ID: Trans 2 Name: TSDF EPA ID: Trans Name: TSDF Alt EPA ID: TSDF Alt Name: Waste Code Description: RCRA Code: Meth Code: Quantity Tons: Waste Quantity: Quantity Unit: Additional Code 1: Additional Code 2: Additional Code 3: Additional Code 4: Additional Code 5: Shipment Date: Creation Date: Receipt Date: Manifest ID: Trans EPA ID: Trans Name: Trans 2 EPA ID: Trans 2 Name: TSDF EPA ID: Trans Name: TSDF Alt EPA ID: TSDF Alt Name: Waste Code Description: RCRA Code: Meth Code: Quantity Tons: Waste Quantity: Quantity Unit: Additional Code 1: Additional Code 2: Additional Code 3: Additional Code 4: Additional Code 5: Shipment Date: Creation Date: Receipt Date:

Not reported Not reported Not reported 20060322 7/7/2006 18:30:36 Not reported 24800646 CAR000166827 AMERICAN INDUSTRIAL SERVICES CAR000161836 **TECHNICHEM INC** NVR000076158 **RESOLVENT INC** Not reported Not reported 134 - Aqueous solution with <10% total organic residues D039 - Not reported Not reported Not reported G Not reported Not reported Not reported Not reported Not reported 20060322 7/7/2006 18:30:36 Not reported 24800646 CAR000166827 AMERICAN INDUSTRIAL SERVICES CAR000161836 **TECHNICHEM INC** NVR000076158 **RESOLVENT INC** Not reported Not reported 211 - Halogenated solvents (chloroform, methyl chloride, perchloroethylene, etc. F002 - Not reported 0.22935 55 G Not reported Not reported Not reported Not reported Not reported 20060322 7/7/2006 18:30:36

S113134613

Database(s) EPA

EDR ID Number EPA ID Number

S113134613

BEAR VALLEY CLEANERS (Continued)

Manifest ID: Trans EPA ID: Trans Name: Trans 2 EPA ID: Trans 2 Name: TSDF EPA ID: Trans Name: TSDF Alt EPA ID: TSDF Alt Name: Waste Code Description: RCRA Code: Meth Code: Quantity Tons: Waste Quantity: Quantity Unit: Additional Code 1: Additional Code 2: Additional Code 3: Additional Code 4: Additional Code 5: Additional Info: Year: Gen EPA ID: Shipment Date: Creation Date: Receipt Date: Manifest ID: Trans EPA ID: Trans Name: Trans 2 EPA ID: Trans 2 Name: TSDF EPA ID: Trans Name: TSDF Alt EPA ID: TSDF Alt Name: Waste Code Description: RCRA Code: Meth Code: Quantity Tons: Waste Quantity: Quantity Unit: Additional Code 1: Additional Code 2: Additional Code 3: Additional Code 4: Additional Code 5: Shipment Date: Creation Date: Receipt Date: Manifest ID: Trans EPA ID: Trans Name: Trans 2 EPA ID:

24800646 CAR000166827 AMERICAN INDUSTRIAL SERVICES CAR000161836 **TECHNICHEM INC** NVR000076158 **RESOLVENT INC** Not reported Not reported - Not reported Not reported - Not reported 2008 CAL000287998 20080709 6/27/2009 18:30:20 20080714 000403102GBF CAR000166827 AMERICAN INDUSTRIAL SERVICES CAR000161836 **TECHNICHEM INC** NVR000076158 **RESOLVENT INC** Not reported Not reported 211 - Halogenated solvents (chloroform, methyl chloride, perchloroethylene, etc. F002 H020 - Solvents Recovery Not reported Not reported Ρ Not reported Not reported Not reported Not reported Not reported 20080709 6/27/2009 18:30:20 20080714 000403102GBF CAR000166827 AMERICAN INDUSTRIAL SERVICES CAR000161836

Database(s) EPA II

EDR ID Number EPA ID Number

S113134613

BEAR VALLEY CLEANERS (Continued)

Trans 2 Name: TSDF EPA ID: Trans Name: TSDF Alt EPA ID: **TSDF Alt Name:** Waste Code Description: RCRA Code: Meth Code: Quantity Tons: Waste Quantity: Quantity Unit: Additional Code 1: Additional Code 2: Additional Code 3: Additional Code 4: Additional Code 5: Shipment Date: Creation Date: Receipt Date: Manifest ID: Trans EPA ID: Trans Name: Trans 2 EPA ID: Trans 2 Name: TSDF EPA ID: Trans Name: TSDF Alt EPA ID: **TSDF Alt Name:** Waste Code Description: RCRA Code: Meth Code: Quantity Tons: Waste Quantity: Quantity Unit: Additional Code 1: Additional Code 2: Additional Code 3: Additional Code 4: Additional Code 5: Shipment Date: Creation Date: Receipt Date: Manifest ID: Trans EPA ID: Trans Name: Trans 2 EPA ID: Trans 2 Name: TSDF EPA ID: Trans Name: TSDF Alt EPA ID: **TSDF Alt Name:** Waste Code Description: RCRA Code: Meth Code:

TECHNICHEM INC NVR000076158 **RESOLVENT INC** Not reported Not reported 213 - Hydrocarbon solvents (benzene, hexane, Stoddard, etc. Not reported H020 - Solvents Recovery 0.125 250 Ρ Not reported Not reported Not reported Not reported Not reported 20080709 6/27/2009 18:30:20 20080714 000403102GBF CAR000166827 AMERICAN INDUSTRIAL SERVICES CAR000161836 **TECHNICHEM INC** NVR000076158 RESOLVENT INC Not reported Not reported 134 - Aqueous solution with <10% total organic residues D039 H020 - Solvents Recovery Not reported Not reported G Not reported Not reported Not reported Not reported Not reported 20080709 6/27/2009 18:30:20 20080714 000403102GBF CAR000166827 AMERICAN INDUSTRIAL SERVICES CAR000161836 **TECHNICHEM INC** NVR000076158 **RESOLVENT INC** Not reported Not reported 211 - Halogenated solvents (chloroform, methyl chloride, perchloroethylene, etc. F002 H020 - Solvents Recovery

Not reported Not reported

Not reported

Not reported

Not reported

Not reported

Not reported

G

Database(s)

EDR ID Number **EPA ID Number**

S113134613

BEAR VALLEY CLEANERS (Continued)

Quantity Tons: Waste Quantity: Quantity Unit: Additional Code 1: Additional Code 2: Additional Code 3: Additional Code 4: Additional Code 5:

HWTS:

Name: Address: Address 2: City,State,Zip: EPA ID: Inactive Date: Create Date: Last Act Date: Mailing Name: Mailing Address: Mailing Address 2: Mailing City, State, Zip: **Owner Name:** Owner Address: Owner Address 2: Owner City, State, Zip: Contact Name: Contact Address: Contact Address 2: City,State,Zip: NAICS:

EPA ID: Create Date: NAICS Code: NAICS Description: Issued EPA ID Date: Inactive Date: Facility Name: Facility Address: Facility Address 2: Facility City: Facility County: Facility State: Facility Zip:

BEAR VALLEY CLEANERS 25030 ALESSANDRO BLVD STE K Not reported MORENO VALLEY, CA 925534383 CAL000287998 Not reported 11/08/2004 08/31/2020 Not reported 25030 ALESSANDRO BLVD #K Not reported MORENO VALLEY, CA 925530000 SA HYUN KIM 25030 ALESSANDRO BLVD K Not reported MORENO VALLEY, CA 925530000 SA HYUN KIM 27730 BALBOA CT Not reported MENIFEE, CA 92585

CAL000287998 2004-11-08 10:32:18.400 99999 Not Otherwise Specified 2004-11-08 10:32:18.34000 Not reported BEAR VALLEY CLEANERS 25030 ALESSANDRO BLVD STE K Not reported MORENO VALLEY Not reported CA 925534383

E23 West 1/8-1/4 0.225 mi. 1187 ft.	SALLY BEAUTY SUPPLIES #2361 25030 ALESSANDRO BLVD MORENO VALLEY, CA 92553 Site 9 of 9 in cluster E
Relative: Higher	CERS HAZ WASTE: Name:
Actual: 1573 ft.	Address: City,State,Zip: Site ID:

CERS HAZ WASTE S106826777 EMI N/A HAZNET CERS HWTS

BEAR VALLEY CLEANERS 25030 ALESSANDRO BLVD #K MORENO VALLEY, CA 92553 11422

Database(s)

EDR ID Number EPA ID Number

SALLY BEAUTY SUPPLIES #2361 (Continued)

CERS ID:	10315969
CERS Description:	Hazardous Waste Generator
Name:	SALLY BEAUTY SUPPLY #2361
Address:	25030 ALESSANDRO BLVD STE E
City,State,Zip:	MORENO VALLEY, CA 92553
Site ID:	366530

Audress.	20000 ALESSANDRO BLVD STE
City,State,Zip:	MORENO VALLEY, CA 92553
Site ID:	366530
CERS ID:	10664386
CERS Description:	Hazardous Waste Generator

EMI:

MI:	
Name:	BEAR VALLEY CLEANERS, DOUGHERTY
Address:	25030 ALESSANDRO BL #1K
City,State,Zip:	MORENO VALLEY, CA 92388
Year:	1987
County Code:	33
Air Basin:	SC
Facility ID:	52091
Air District Name:	SC
SIC Code:	7216
Air District Name:	SOUTH COAST AQMD
Community Health Air Pollution Info System:	Not reported
Consolidated Emission Reporting Rule:	Not reported
Total Organic Hydrocarbon Gases Tons/Yr:	2
Reactive Organic Gases Tons/Yr:	0
Carbon Monoxide Emissions Tons/Yr:	0
NOX - Oxides of Nitrogen Tons/Yr:	0
SOX - Oxides of Sulphur Tons/Yr:	0
Particulate Matter Tons/Yr:	0
Part. Matter 10 Micrometers and Smllr Tons/Yi	r:0
Name:	BEAR VALLEY CLEANERS, CHONG KI
Address:	25030 ALESSANDRO BLVD, STE K
City,State,Zip:	MORENO VALLEY, CA 92388
Year:	1990
County Code:	33
Air Basin:	SC
Facility ID:	60916
Air District Name:	SC
SIC Code:	7216
Air District Name:	SOUTH COAST AQMD
Community Health Air Pollution Info System:	Not reported
Consolidated Emission Reporting Rule:	Not reported
Total Organic Hydrocarbon Gases Tons/Yr:	1
Reactive Organic Gases Tons/Yr:	0
Carbon Monoxide Emissions Tons/Yr:	0
NOX - Oxides of Nitrogen Tons/Yr:	
	0
•	-
SOX - Oxides of Sulphur Tons/Yr: Particulate Matter Tons/Yr:	0

Part. Matter 10 Micrometers and Smllr Tons/Yr:0

HAZNET:	
Name:	SALLY BEAUTY SUPPLIES
Address:	25030 ALESSANDRO BLVD
Address 2:	Not reported
City,State,Zip:	MORENO VALLEY, CA 083500000

S106826777

EDR ID Number Database(s) **EPA ID Number**

SALLY BEAUTY SUPPLIES #2361 (Continued)

S106826777

Contact: DAVID EPSTEIN 8566928100 Telephone: Mailing Name: Not reported Mailing Address: PO BOX 339 Year: 2018 CAL000411845 Gepaid: TSD EPA ID: MXC130619001 CA Waste Code: 352 - Other organic solids **Disposal Method:** H050 - Energy Recovery At This Site--Use As Fuel(Includes On-Site Fuel Blending) 0.02250 Tons: Year: 2018 Gepaid: CAL000411845 TSD EPA ID: MXC130619001 561 - Detergent waste chemicals CA Waste Code: **Disposal Method:** H039 - Other Recovery Of Reclamation For Reuse Including Acid Regeneration, Organics Recovery Ect Tons: 0.04500 Year: 2018 Gepaid: CAL000411845 TSD EPA ID: MXC130619001 CA Waste Code: 331 - Off-specification, aged or surplus organics **Disposal Method:** H020 - Solvents Recovery Tons: 0.01250 Year: 2017 CAL000411845 Gepaid: TSD EPA ID: MXC130619001 CA Waste Code: 331 - Off-specification, aged or surplus organics **Disposal Method:** H020 - Solvents Recovery Tons: 0.039 2017 Year: Gepaid: CAL000411845 TSD EPA ID: MXC130619001 CA Waste Code: 352 - Other organic solids **Disposal Method:** H050 - Energy Recovery At This Site--Use As Fuel(Includes On-Site Fuel Blending) 0.039 Tons: Year: 2017 Gepaid: CAL000411845 TSD EPA ID: MXC130619001 CA Waste Code: 561 - Detergent waste chemicals **Disposal Method:** H039 - Other Recovery Of Reclamation For Reuse Including Acid Regeneration, Organics Recovery Ect 0.0925 Tons: Year: 2016 CAL000411845 Gepaid: TSD EPA ID: MXC130619001 CA Waste Code: 331 - Off-specification, aged or surplus organics **Disposal Method:** H020 - Solvents Recovery Tons: 0.056

Year:

Tons:

Year:

Tons:

Year:

Tons:

MAP FINDINGS

EDR ID Number Database(s) **EPA ID Number**

S106826777

SALLY BEAUTY SUPPLIES #2361 (Continued)

2016 Gepaid: CAL000411845 TSD EPA ID: MXC130619001 CA Waste Code: 352 - Other organic solids **Disposal Method:** H050 - Energy Recovery At This Site--Use As Fuel(Includes On-Site Fuel Blending) 0.015 2016 Gepaid: CAL000411845 TSD EPA ID: MXC130619001 CA Waste Code: 561 - Detergent waste chemicals **Disposal Method:** H039 - Other Recovery Of Reclamation For Reuse Including Acid Regeneration, Organics Recovery Ect 0.0385 2016 CAL000411845 Gepaid: TSD EPA ID: MXC130619001 CA Waste Code: 561 - Detergent waste chemicals **Disposal Method:** H123 - Settling Or Clarification

> Click this hyperlink while viewing on your computer to access additional CA HAZNET: detail in the EDR Site Report.

0.0685

Additional Info: Year: Gen EPA ID:

> Shipment Date: Creation Date: Receipt Date: Manifest ID: Trans EPA ID: Trans Name: Trans 2 EPA ID: Trans 2 Name: TSDF EPA ID: Trans Name: TSDF Alt EPA ID: **TSDF Alt Name:** Waste Code Description: RCRA Code: Meth Code: Quantity Tons: Waste Quantity: Quantity Unit: Additional Code 1: Additional Code 2: Additional Code 3: Additional Code 4: Additional Code 5: Shipment Date: Creation Date:

2017 CAL000411845 20171220

10/26/2018 18:30:27 20180105 017798990JJK CAD981377864 IDR ENVIRONMENTAL SERVICES CAR000194217 TEMARRY RECYCLING INC MXC130619001 RECICLADORA TEMARRY DE MEXICO SA DE CV Not reported Not reported 331 - Off-specification, aged, or surplus organics D035 H020 - Solvents Recovery 0.0075 15 Р D001 Not reported Not reported Not reported Not reported 20171220 10/26/2018 18:30:27

EDR ID Number Database(s) **EPA ID Number**

SALLY BEAUTY SUPPLIES #2361 (Continued)

S106826777

LY BEAUTY SUPPLIES #2361 (Co	ontinued)	S10
Receipt Date:	20180105	
Manifest ID:	017798990JJK	
Trans EPA ID:	CAD981377864	
Trans Name:	IDR ENVIRONMENTAL SERVICES	
Trans 2 EPA ID:	CAR000194217	
Trans 2 Name:	TEMARRY RECYCLING INC	
TSDF EPA ID:	MXC130619001	
Trans Name:	RECICLADORA TEMARRY DE MEXICO SA DE CV	
TSDF Alt EPA ID:	Not reported	
TSDF Alt Name:	Not reported	
Waste Code Description:	331 - Off-specification, aged, or surplus organics	
RCRA Code:	F003	
Meth Code:	H020 - Solvents Recovery	
Quantity Tons:	0.006	
Waste Quantity:	12	
Quantity Unit:	P	
Additional Code 1:	D035	
Additional Code 2:	D001	
Additional Code 3:	Not reported	
Additional Code 4:	Not reported	
Additional Code 5:	Not reported	
Shipment Date:	20171220	
Creation Date:	10/26/2018 18:30:27	
Receipt Date:	20180105	
Manifest ID:	017798990JJK	
Trans EPA ID:	CAD981377864	
Trans Name:	IDR ENVIRONMENTAL SERVICES	
Trans 2 EPA ID:	CAR000194217	
Trans 2 Name:	TEMARRY RECYCLING INC	
TSDF EPA ID:	MXC130619001	
Trans Name:	RECICLADORA TEMARRY DE MEXICO SA DE CV	
TSDF Alt EPA ID:	Not reported	
TSDF Alt Name:	Not reported	
Waste Code Description:	561 - Not reported	
RCRA Code:	Not reported	
Meth Code:	H039 - Other Recovery Of Reclamation For Reuse Including A Regeneration, Organics Recovery Ect	CID
Quantity Tons:	0.05	
Waste Quantity:	100	
Quantity Unit:	Р	
Additional Code 1:	Not reported	
Additional Code 2:	Not reported	
Additional Code 3:	Not reported	
Additional Code 4:	Not reported	
Additional Code 5:	Not reported	
Shipment Date:	20171220	
Creation Date:	10/26/2018 18:30:27	
Receipt Date:	20180105	
Manifest ID:	017798990JJK	
Trans EPA ID:	CAD981377864	
Trans Name:	IDR ENVIRONMENTAL SERVICES	
Trans 2 EPA ID:	CAR000194217	
Trans 2 Name:	TEMARRY RECYCLING INC	
TSDF EPA ID:	MXC130619001	
Trans Name:	RECICLADORA TEMARRY DE MEXICO SA DE CV	

EDR ID Number Database(s) **EPA ID Number**

SALLY BEAUTY SUPPLIES #2361 (Continued)

S106826777

TSDF Alt EPA ID: Not reported Not reported TSDF Alt Name: 352 - Other organic solids Waste Code Description: RCRA Code: Not reported Meth Code: H050 - Energy Recovery At This Site--Use As Fuel(Includes On-Site Fuel Blending) Quantity Tons: 0.005 Waste Quantity: 10 Quantity Unit: Ρ Additional Code 1: Not reported Additional Code 2: Not reported Additional Code 3: Not reported Additional Code 4: Not reported Additional Code 5: Not reported Shipment Date: 20170918 Creation Date: 10/10/2018 18:30:37 Receipt Date: 20170927 Manifest ID: 017126630JJK Trans EPA ID: CAD981377864 Trans Name: IDR ENVIRONMENTAL SERVICES CAR000194217 Trans 2 EPA ID: TEMARRY RECYCLING INC Trans 2 Name: TSDF EPA ID: MXC130619001 Trans Name: RECICLADORA TEMARRY DE MEXICO SA DE CV TSDF Alt EPA ID: Not reported TSDF Alt Name: Not reported Waste Code Description: 561 - Not reported RCRA Code: Not reported H039 - Other Recovery Of Reclamation For Reuse Including Acid Meth Code: Regeneration, Organics Recovery Ect Quantity Tons: 0.03 Waste Quantity: 60 Quantity Unit: Р Additional Code 1: Not reported Additional Code 2: Not reported Additional Code 3: Not reported Additional Code 4: Not reported Additional Code 5: Not reported Shipment Date: 20170918 Creation Date: 10/10/2018 18:30:37 Receipt Date: 20170927 Manifest ID: 017126630JJK Trans EPA ID: CAD981377864 Trans Name: IDR ENVIRONMENTAL SERVICES Trans 2 EPA ID: CAR000194217 Trans 2 Name: TEMARRY RECYCLING INC TSDF EPA ID: MXC130619001 RECICLADORA TEMARRY DE MEXICO SA DE CV Trans Name: TSDF Alt EPA ID: Not reported **TSDF Alt Name:** Not reported 352 - Other organic solids Waste Code Description: RCRA Code: Not reported Meth Code: H050 - Energy Recovery At This Site--Use As Fuel(Includes On-Site Fuel Blendina) Quantity Tons: 0.0075

15

20170627

Р

Database(s) EPA I

EDR ID Number EPA ID Number

S106826777

SALLY BEAUTY SUPPLIES #2361 (Continued)

Waste Quantity: Quantity Unit: Additional Code 1: Additional Code 2: Additional Code 3: Additional Code 4: Additional Code 5: Shipment Date: Creation Date: Receipt Date: Manifest ID: Trans EPA ID: Trans Name: Trans 2 EPA ID: Trans 2 Name: TSDF EPA ID: Trans Name: TSDF Alt EPA ID: TSDF Alt Name: Waste Code Description: RCRA Code: Meth Code: Quantity Tons: Waste Quantity: Quantity Unit: Additional Code 1: Additional Code 2: Additional Code 3: Additional Code 4: Additional Code 5: Shipment Date: Creation Date: Receipt Date: Manifest ID: Trans EPA ID: Trans Name: Trans 2 EPA ID: Trans 2 Name: TSDF EPA ID: Trans Name: TSDF Alt EPA ID: **TSDF Alt Name:** Waste Code Description: RCRA Code: Meth Code: Quantity Tons: Waste Quantity: Quantity Unit: Additional Code 1: Additional Code 2: Additional Code 3: Additional Code 4: Additional Code 5: Shipment Date:

Not reported Not reported Not reported Not reported Not reported 20170918 10/10/2018 18:30:37 20170927 017126630JJK CAD981377864 IDR ENVIRONMENTAL SERVICES CAR000194217 TEMARRY RECYCLING INC MXC130619001 RECICLADORA TEMARRY DE MEXICO SA DE CV Not reported Not reported 331 - Off-specification, aged, or surplus organics F003 H020 - Solvents Recovery 0.005 10 Р D035 D001 Not reported Not reported Not reported 20170918 10/10/2018 18:30:37 20170927 017126630JJK CAD981377864 IDR ENVIRONMENTAL SERVICES CAR000194217 TEMARRY RECYCLING INC MXC130619001 RECICLADORA TEMARRY DE MEXICO SA DE CV Not reported Not reported 331 - Off-specification, aged, or surplus organics D035 H020 - Solvents Recovery 0.0075 15 Р D001 Not reported Not reported Not reported Not reported

EDR ID Number Database(s) EPA ID Number

S106826777

SALLY BEAUTY SUPPLIES #2361 (Continued)

Creation Date: Receipt Date: Manifest ID: Trans EPA ID: Trans Name: Trans 2 EPA ID: Trans 2 Name: TSDF EPA ID: Trans Name: TSDF Alt EPA ID: TSDF Alt Name: Waste Code Description: RCRA Code: Meth Code: Quantity Tons: Waste Quantity: Quantity Unit: Additional Code 1: Additional Code 2: Additional Code 3: Additional Code 4: Additional Code 5: Shipment Date: Creation Date: Receipt Date: Manifest ID: Trans EPA ID: Trans Name: Trans 2 EPA ID: Trans 2 Name: TSDF EPA ID: Trans Name: TSDF Alt EPA ID: TSDF Alt Name: Waste Code Description: RCRA Code: Meth Code: Quantity Tons: Waste Quantity: Quantity Unit: Additional Code 1: Additional Code 2: Additional Code 3: Additional Code 4: Additional Code 5:

CERS:

Name: Address: City,State,Zip: Site ID: CERS ID: CERS Description:

Violations: Site ID: 8/1/2018 18:31:15 20170713 017126628JJK CAD981377864 IDR ENVIRONMENTAL SERVICES CAR000194217 TEMARRY RECYCLING INC MXC130619001 RECICLADORA TEMARRY DE MEXICO SA DE CV Not reported Not reported 331 - Off-specification, aged, or surplus organics D035 H020 - Solvents Recovery 0.01 20 Р D001 Not reported Not reported Not reported Not reported 20170627 8/1/2018 18:31:15 20170713 017126628JJK CAD981377864 IDR ENVIRONMENTAL SERVICES CAR000194217 TEMARRY RECYCLING INC MXC130619001 RECICLADORA TEMARRY DE MEXICO SA DE CV Not reported Not reported 331 - Off-specification, aged, or surplus organics F003 H020 - Solvents Recovery 0.009 18 Р D035 D001 Not reported Not reported Not reported

BEAR VALLEY CLEANERS 25030 ALESSANDRO BLVD #K MORENO VALLEY, CA 92553 11422 10315969 Chemical Storage Facilities

11422

EDR ID Number **EPA ID Number** Database(s)

SALLY BEAUTY SUPPLIES #2361 (Continued)

S106826777 Site Name: Bear Valley Cleaners Violation Date: 06-26-2014 HSC 6.95 25505(c) - California Health and Safety Code, Chapter 6.95, Citation: Section(s) 25505(c) Violation Description: Failure to review, revise, and recertify the business plan at least once every three years. Violation Notes: Returned to compliance on 08/28/2014. Violation Division: Riverside County Department of Env Health HMRRP Violation Program: Violation Source: CERS Site ID: 11422 Site Name: **Bear Valley Cleaners** Violation Date: 08-16-2017 Citation: HSC 6.95 25505(c) - California Health and Safety Code, Chapter 6.95, Section(s) 25505(c) Violation Description: Failure to have a business plan readily available to personnel of the business or the unified program facility with responsibilities for emergency response or training. Violation Notes: Returned to compliance on 11/17/2017. Violation Division: Riverside County Department of Env Health Violation Program: HMRRP Violation Source: CERS Site ID: 11422 Site Name: **Bear Valley Cleaners** Violation Date: 08-16-2017 Citation: 40 CFR 1 265.173 - U.S. Code of Federal Regulations, Title 40, Chapter 1, Section(s) 265.173 Failure to meet the following container management requirements: (a) A Violation Description: container holding hazardous waste must always be closed during storage, except when it is necessary to add or remove waste. (b) A container holding hazardous waste must not be opened, handled, or stored in a manner which may rupture the container or cause it to leak. Violation Notes: Returned to compliance on 11/17/2017. Riverside County Department of Env Health Violation Division: Violation Program: HW CERS Violation Source: Site ID: 11422 **Bear Valley Cleaners** Site Name: Violation Date: 08-16-2017 HSC 6.95 25505(a)(4) - California Health and Safety Code, Chapter Citation: 6.95, Section(s) 25505(a)(4) Violation Description: Failure to provide initial and annual training to all employees in safety procedures in the event of a release or threatened release of a hazardous material or failure to document and maintain training records for a minimum of three years. Violation Notes: Returned to compliance on 11/17/2017. Violation Division: Riverside County Department of Env Health Violation Program: HMRRP Violation Source: CERS Site ID: 11422 **Bear Valley Cleaners** Site Name: Violation Date: 01-11-2019

EDR ID Number Database(s) EPA ID Number

SALLY BEAUTY SUPPLIES #2361 (Continued) Citation: HSC 6.95 25508(a)(1) - California Health and Safety Code, Chapter 6.95, Section(s) 25508(a)(1) Failure to annually review and electronically certify that the Violation Description: business plan is complete and accurate on or before the annual due date. Violation Notes: Returned to compliance on 01/29/2020. Violation Division: Riverside County Department of Env Health Violation Program: HMRRP CERS Violation Source: Site ID: 11422 **Bear Valley Cleaners** Site Name: Violation Date: 08-16-2017 22 CCR 12 66262.34(f) - California Code of Regulations, Title 22, Citation: Chapter 12, Section(s) 66262.34(f) Violation Description: Failure to properly label hazardous waste accumulation containers and portable tanks with the following requirements: "Hazardous Waste", name and address of the generator, physical and chemical characteristics of the Hazardous Waste, and starting accumulation date. Violation Notes: Returned to compliance on 08/16/2017. Violation Division: Riverside County Department of Env Health Violation Program: HW Violation Source: CERS Site ID: 11422 Site Name: **Bear Valley Cleaners** Violation Date: 08-16-2017 Citation: HSC 6.95 25508(a)(1) - California Health and Safety Code, Chapter 6.95, Section(s) 25508(a)(1) Violation Description: Failure to complete and electronically submit a site map with all required content. Violation Notes: Returned to compliance on 11/17/2017. Violation Division: Riverside County Department of Env Health Violation Program: HMRRP Violation Source: CERS Site ID: 11422 **Bear Valley Cleaners** Site Name: Violation Date: 08-16-2017 Citation: HSC 6.5 25123.3(h)(1)(c) - California Health and Safety Code, Chapter 6.5, Section(s) 25123.3(h)(1)(c) Violation Description: Failure to send hazardous waste offsite for treatment, storage, or disposal of acute/extremely hazardous waste after the first 1-kilogram threshold amount was accumulated within a 90 day period. Violation Notes: Returned to compliance on 11/17/2017. Riverside County Department of Env Health Violation Division: Violation Program: HW Violation Source: CERS Site ID: 11422 Site Name: **Bear Valley Cleaners** Violation Date: 08-16-2017 HSC 6.95 25508(a)(1) - California Health and Safety Code, Chapter Citation: 6.95, Section(s) 25508(a)(1) Violation Description: Failure to complete and electronically submit a business plan when storing/handling a hazardous material at or above reportable

S106826777

EDR ID Number Database(s) EPA ID Number

SALLY BEAUTY SUPPLIES #2361 (Continued)

S106826777

quantities. Violation Notes: Returned to compliance on 11/17/2017. Riverside County Department of Env Health Violation Division: Violation Program: HMRRP Violation Source: CERS Site ID: 11422 Site Name: **Bear Valley Cleaners** 08-16-2017 Violation Date: Citation: 22 CCR 12 66262.12 - California Code of Regulations, Title 22, Chapter 12, Section(s) 66262.12 Failure to obtain an Identification Number prior to treating, storing, Violation Description: disposing of, transporting or offering for transportation any hazardous waste. Violation Notes: Returned to compliance on 11/17/2017. Violation Division: Riverside County Department of Env Health Violation Program: HW Violation Source: CERS Site ID: 11422 Site Name: **Bear Valley Cleaners** Violation Date: 09-12-2017 HSC 6.95 25508(a)(1) - California Health and Safety Code, Chapter Citation: 6.95, Section(s) 25508(a)(1) Violation Description: Failure to annually review and electronically certify that the business plan is complete and accurate on or before the annual due date Violation Notes: Returned to compliance on 09/18/2017. Violation Division: Riverside County Department of Env Health HMRRP Violation Program: CERS Violation Source: Site ID: 11422 Site Name: **Bear Valley Cleaners** 07-05-2017 Violation Date: HSC 6.95 25508(a)(1) - California Health and Safety Code, Chapter Citation: 6.95, Section(s) 25508(a)(1) Violation Description: Failure to annually review and electronically certify that the business plan is complete and accurate on or before the annual due date. Violation Notes: Returned to compliance on 11/09/2017. Riverside County Department of Env Health Violation Division: Violation Program: HMRRP Violation Source: CERS Site ID: 11422 Site Name: **Bear Valley Cleaners** Violation Date: 08-16-2017 Citation: HSC 6.95 25508(a)(1) - California Health and Safety Code, Chapter 6.95, Section(s) 25508(a)(1) Violation Description: Failure to complete and electronically submit hazardous material inventory information for all reportable hazardous materials on site at or above reportable quantities. Violation Notes: Returned to compliance on 11/17/2017. Violation Division: Riverside County Department of Env Health HMRRP Violation Program: Violation Source: CERS

Eval Notes:

Eval Division:

MAP FINDINGS

EDR ID Number Database(s) EPA ID Number

SALLY BEAUTY SUPPLIES #2361 (Continued) Site ID: 11422 **Bear Valley Cleaners** Site Name: 08-16-2017 Violation Date: HSC 6.95 25507 - California Health and Safety Code, Chapter 6.95, Citation: Section(s) 25507 Violation Description: Failure to adequately establish and implement a business plan when storing/handling a hazardous material at or above reportable quantities. Violation Notes: Returned to compliance on 11/17/2017. Violation Division: Riverside County Department of Env Health Violation Program: HMRRP Violation Source: CERS Evaluation: Eval General Type: Other/Unknown Eval Date: 01-11-2019 Violations Found: Yes Eval Type: Other, not routine, done by local agency **Eval Notes:** Not reported Riverside County Department of Env Health Eval Division: HMRRP Eval Program: **Eval Source:** CERS Eval General Type: **Compliance Evaluation Inspection** Eval Date: 05-14-2020 Violations Found: No Routine done by local agency Eval Type: **Eval Notes:** Facility is a dry cleaner. Hazardous waste found on site: waste solvent and waste contaminated absorbent material. Eval Division: Riverside County Department of Env Health Eval Program: нw Eval Source: CERS Eval General Type: **Compliance Evaluation Inspection** 06-26-2014 Eval Date: Violations Found: No Eval Type: Routine done by local agency **Eval Notes:** Not reported Riverside County Department of Env Health Eval Division: Eval Program: HW CERS Eval Source: Eval General Type: **Compliance Evaluation Inspection** Eval Date: 06-26-2014 Violations Found: Yes Eval Type: Routine done by local agency Eval Notes: Not reported Riverside County Department of Env Health Eval Division: Eval Program: HMRRP Eval Source: CERS Eval General Type: Other/Unknown Eval Date: 07-05-2017 Violations Found: Yes Other, not routine, done by local agency Eval Type:

Not reported

S106826777

Database(s)

EDR ID Number EPA ID Number

SALLY BEAUTY SUPPLIES #2361 (Continued)

Eval Program: HMRRP Eval Source: CERS Eval General Type: **Compliance Evaluation Inspection** Eval Date: 08-16-2017 Violations Found: Yes Eval Type: Routine done by local agency Eval Notes: Not reported Eval Division: Riverside County Department of Env Health Eval Program: HMRRP CERS Eval Source: Eval General Type: **Compliance Evaluation Inspection** Eval Date: 08-16-2017 Violations Found: Yes Eval Type: Routine done by local agency Eval Notes: Not reported Eval Division: Riverside County Department of Env Health Eval Program: HW CERS Eval Source: Eval General Type: Other/Unknown Eval Date: 09-12-2017 Violations Found: Yes Eval Type: Other, not routine, done by local agency Eval Notes: Not reported Eval Division: Riverside County Department of Env Health Eval Program: HMRRP CERS Eval Source: Eval General Type: Other/Unknown Eval Date: 11-17-2017 Violations Found: No Eval Type: Other, not routine, done by local agency Eval Notes: Not reported Eval Division: Riverside County Department of Env Health Eval Program: HMRRP Eval Source: CERS Eval General Type: Other/Unknown Eval Date: 11-17-2017 Violations Found: No Eval Type: Other, not routine, done by local agency **Eval Notes:** Not reported Eval Division: Riverside County Department of Env Health Eval Program: HW Eval Source: CERS **Enforcement Action:** Site ID: 11422 Site Name: **Bear Valley Cleaners** 25030 ALESSANDRO BLVD #K Site Address: Site City: MORENO VALLEY Site Zip: 92553 Enf Action Date: 06-26-2014 Enf Action Type: Notice of Violation (Unified Program)

Enf Action Description:

S106826777

TC6575842.2s Page 136

Notice of Violation Issued by the Inspector at the Time of Inspection

EDR ID Number Database(s)

EPA ID Number

SALLY BEAUTY SUPPLIES #2361 (Continued)

Not reported Riverside County Department of Env Health HMRRP CERS

4065 County Circle Drive, Room 104

CUPA District

Not reported

Not reported

(951) 358-5055

OCK HYUN KIM

Not reported

Moreno Valley

Not reported

Not reported

Sahyun Kim

Not reported

Not reported

Not reported

Not reported

Not reported

Not reported

Legal Owner

Sa Hyun Kim Not reported

Moreno Valley

United States

(951) 990-7092

Sahyun Ki Not reported

Document Preparer

CA

92553

25030 Alessandro Blvd

Identification Signer

Environmental Contact

25030 ALESSANDRO

Riverside

CA

CA

92553

Owner

92503

Riverside Cnty Env Health

Affiliation: Affiliation Type Desc: Entity Name: Entity Title: Affiliation Address: Affiliation City: Affiliation State: Affiliation Country: Affiliation Zip: Affiliation Phone:

Enf Action Notes:

Enf Action Division:

Enf Action Program:

Enf Action Source:

Affiliation Type Desc: Entity Name: Entity Title: Affiliation Address: Affiliation City: Affiliation State: Affiliation Country: Affiliation Zip: Affiliation Phone:

Affiliation Type Desc: Entity Name: Entity Title: Affiliation Address: Affiliation City: Affiliation State: Affiliation Country: Affiliation Zip: Affiliation Phone:

Affiliation Type Desc: Entity Name: Entity Title: Affiliation Address: Affiliation City: Affiliation State: Affiliation Country: Affiliation Zip: Affiliation Phone:

Affiliation Type Desc: Entity Name: Entity Title: Affiliation Address: Affiliation City: Affiliation State: Affiliation Country: Affiliation Zip: Affiliation Phone:

Affiliation Type Desc:

Facility Mailing Address

Database(s)

EDR ID Number EPA ID Number

SALLY BEAUTY SUPPLIES #2361 (Continued)

Entity Name: Entity Title: Affiliation Address: Affiliation City: Affiliation State: Affiliation Country: Affiliation Zip: Affiliation Phone:

Affiliation Type Desc: Entity Name: Entity Title: Affiliation Address: Affiliation City: Affiliation State: Affiliation Country: Affiliation Zip: Affiliation Phone:

Affiliation Type Desc: Entity Name: Entity Title: Affiliation Address: Affiliation City: Affiliation State: Affiliation Country: Affiliation Zip: Affiliation Phone:

HWTS:

Name: Address: Address 2: City,State,Zip: EPA ID: Inactive Date: Create Date: Last Act Date: Mailing Name: Mailing Address: Mailing Address 2: Mailing City, State, Zip: **Owner Name:** Owner Address: Owner Address 2: Owner City, State, Zip: Contact Name: Contact Address: Contact Address 2: City,State,Zip:

NAICS:

EPA ID: Create Date: NAICS Code: NAICS Description: Mailing Address Not reported 25030 Alessandro Blvd Moreno Valley CA Not reported 92553 Not reported

Parent Corporation Bear Valley Cleaners Not reported Not reported Not reported Not reported Not reported Not reported Not reported

Operator Sahyun Kim Not reported Not reported Not reported Not reported Not reported (951) 990-7101

> SALLY BEAUTY SUPPLIES #2361 25030 ALESSANDRO BLVD Not reported MORENO VALLEY, CA 925534383 CAL000411845 Not reported 10/29/2015 08/20/2020 Not reported PO BOX 339 Not reported RICHLAND, NJ 083500000 SALLY BEAUTY HOLDING LLC 3001 COLORADO BLVD Not reported DENTON, TX 76210 DEBBIE MIDDLETON 3001 COLORADO BLVD Not reported DENTON, TX 762100000

CAL000411845 2015-10-29 16:55:35.150 44612 Cosmetics, Beauty Supplies, and Perfume Stores

Database(s) El

EDR ID Number EPA ID Number

S106826777

SALLY BEAUTY SUPPLIES #2361 (Continued)

Issued EPA ID Date: Inactive Date: Facility Name: Facility Address: Facility Address 2: Facility City: Facility County: Facility State: Facility Zip:

Federal Universal Waste:

2015-10-29 16:55:35.14700 Not reported SALLY BEAUTY SUPPLIES #2361 25030 ALESSANDRO BLVD Not reported MORENO VALLEY Not reported CA 925534383

C24 West 1/8-1/4 0.225 mi.	MORENO VALLEY UNION 76 25020 ALESSANDRO BLVD MORENO VALLEY, CA 92553		RCRA NonGen / NLR	1024797193 CAL000182930
1187 ft.	Site 6 of 10 in cluster C			
Relative: Higher Actual: 1571 ft.	RCRA NonGen / NLR: Date Form Received by Agency: Handler Name: Handler Address: Handler City,State,Zip: EPA ID: Contact Name: Contact Address: Contact City,State,Zip: Contact Telephone: Contact Fax: Contact Fax: Contact Fax: Contact Fax: Contact Title: EPA Region: Land Type: Federal Waste Generator Description Non-Notifier: Biennial Report Cycle: Accessibility: Active Site Indicator: State District: Mailing Address: Mailing City,State,Zip: Owner Name: Owner Type: Operator Name: Operator Type: Short-Term Generator Activity: Importer Activity: Mixed Waste Generator: Transporter Activity: Mixed Waste Generator: Transporter Activity: Recycler Activity with Storage: Small Quantity On-Site Burner Exem Smelting Melting and Refining Furna Underground Injection Control: Off-Site Waste Destination Facility: Eadoral Universal Waste Destination Facility:	ption: ce Exemption:	2000-05-12 00:00:00.0 25020 ALESSANDRO BLVD MORENO VALLEY, CA 92553-0000 CAL000182930 RAY ZAREH 27320 ROSE CRIST CIR MISSION VIEJO, CA 92692 951-924-7600 951-485-2039 REZAZAREH@AOL.COM Not reported 09 Not reported Not a generator, verified Not reported Not reported Not reported Not reported Not reported Not reported Not reported Not reported 25020 ALESSANDRO BLVD MORENO VALLEY, CA 92553-0000 REZA ZAREH Other RAY ZAREH Other No No No No No No No No No No	
	FORATOL UNIVARIAL WASHA		NO	

No

Database(s)

EDR ID Number EPA ID Number

MORENO VALLEY UNION 76 (Continued)

Active Site Fed Bog Treatment Storage and Dispaced Fedility:	Not reported
Active Site Fed-Reg Treatment Storage and Disposal Facility: Active Site Converter Treatment storage and Disposal Facility:	Not reported Not reported
Active Site State-Reg Treatment Storage and Disposal Facility:	
5 5 7 7	Not reported
Active Site State-Reg Handler:	 Niet new enterd
Federal Facility Indicator:	Not reported
Hazardous Secondary Material Indicator: Sub-Part K Indicator:	N National states
	Not reported
Commercial TSD Indicator:	No
Treatment Storage and Disposal Type:	Not reported
2018 GPRA Permit Baseline:	Not on the Baseline
2018 GPRA Renewals Baseline:	Not on the Baseline
Permit Renewals Workload Universe:	Not reported
Permit Workload Universe:	Not reported
Permit Progress Universe:	Not reported
Post-Closure Workload Universe:	Not reported
Closure Workload Universe:	Not reported
202 GPRA Corrective Action Baseline:	No
Corrective Action Workload Universe:	No
Subject to Corrective Action Universe:	No
Non-TSDFs Where RCRA CA has Been Imposed Universe:	No
TSDFs Potentially Subject to CA Under 3004 (u)/(v) Universe:	No
TSDFs Only Subject to CA under Discretionary Auth Universe:	No
Corrective Action Priority Ranking:	No NCAPS ranking
Environmental Control Indicator:	No
Institutional Control Indicator:	No
Human Exposure Controls Indicator:	N/A
Groundwater Controls Indicator:	N/A
Operating TSDF Universe:	Not reported
Full Enforcement Universe:	Not reported
Significant Non-Complier Universe:	No
Unaddressed Significant Non-Complier Universe:	No
Addressed Significant Non-Complier Universe:	No
Significant Non-Complier With a Compliance Schedule Universe:	No
Financial Assurance Required:	Not reported
Handler Date of Last Change:	2018-11-20 16:31:27.0
Recognized Trader-Importer:	No
Recognized Trader-Exporter:	No
Importer of Spent Lead Acid Batteries:	No
Exporter of Spent Lead Acid Batteries:	No
Recycler Activity Without Storage:	No
Manifest Broker:	No
Sub-Part P Indicator:	No

1024797193

Handler - Owner Operator:	
Owner/Operator Indicator:	Owner
Owner/Operator Name:	REZA ZAREH
Legal Status:	Other
Date Became Current:	Not reported
Date Ended Current:	Not reported
Owner/Operator Address:	25020 ALESSANDRO BLVD
Owner/Operator City,State,Zip:	MORENO VALLEY, CA 92553-0000
Owner/Operator Telephone:	951-924-7600
Owner/Operator Telephone Ext:	Not reported
Owner/Operator Fax:	Not reported
Owner/Operator Email:	Not reported

MAP FINDINGS

Database(s)

EDR ID Number EPA ID Number

	MORENO VALLEY UNION 76 (C	ontinued)			1024797193
	Owner/Operator Indicator:	-	Operator		
	Owner/Operator Indicator:		Operator RAY ZAREH		
	Owner/Operator Name:				
	Legal Status:		Other		
	Date Became Current:		Not reported		
	Date Ended Current:		Not reported		
	Owner/Operator Address:		27320 ROSE CRIST CIR		
	Owner/Operator City,State,Zi	p:	MISSION VIEJO, CA 92692		
	Owner/Operator Telephone:		951-924-7600		
	Owner/Operator Telephone E	Ext:	Not reported		
	Owner/Operator Fax:		Not reported		
	Owner/Operator Email:		Not reported		
	Historic Generators:				
	Receive Date:		2000-05-12 00:00:00.0		
		RENO VALLEY UNION 7			
	Federal Waste Generator De		Not a generator, verified		
	State District Owner:		Not a generator, vermed		
	Large Quantity Handler of Ur	iversal Waster	No		
		וויכושמו יימשוע.			
	Recognized Trader Importer:		Not reported		
	Recognized Trader Exporter:		Not reported		
	Spent Lead Acid Battery Imp		Not reported		
	Spent Lead Acid Battery Exp	orter:	Not reported		
	Current Record:		Yes		
	Non Storage Recycler Activity	y:	Not reported		
	Electronic Manifest Broker:		Not reported		
	List of NAICS Codes and Descr NAICS Code: NAICS Description:	44719 OTHER GASOLI	NE STATIONS		
	Facility Has Received Notices o Violations:	f Violations:	No Violations Found		
	Evaluation Action Summary: Evaluations:		No Evaluations Found		
C25 West 1/8-1/4 0.225 mi.	MORENO VALLEY 76 #6962 25020 ALESSANDRO BLVD MORENO VALLEY, CA 92553			UST	U003886076 N/A
1187 ft.	Site 7 of 10 in cluster C				
Relative: Higher Actual: 1571 ft.	Address: 25020 ALE	VALLEY UNION, INC SSANDRO BLVD VALLEY, CA 92553 E			
	UST: Name: Address: City,State,Zip: Facility ID:	MORENO VALLEY 76 25020 ALESSANDRO MORENO VALLEY, CA 530	BLVD		

RIVERSIDE COUNTY

33.9189502

Database(s)

EDR ID Number EPA ID Number

U003886076

MORENO VALLEY 76 #6962 (Continued)

Permitting Agency: Latitude: Longitude:

Name: Address: City,State,Zip: Facility ID: Permitting Agency: Latitude: Longitude: -117.2246683 MORENO VALLEY UNION, INC 25020 ALESSANDRO BLVD MORENO VALLEY, CA 92553 FA0027744 Riverside County Department of Environmental Health 33.91771 -117.22591

C26	MORENO VALLEY UNION, INC	CERS HAZ WASTE S113097030
West 1/8-1/4	25020 ALESSANDRO BLVD MORENO VALLEY, CA 92553	CERS TANKS N/A CERS
0.225 mi.		
1187 ft.	Site 8 of 10 in cluster C	
Relative:	CERS HAZ WASTE:	
Higher	Name:	MORENO VALLEY UNION, INC
Actual:	Address:	25020 ALESSANDRO BLVD
1571 ft.	City,State,Zip:	MORENO VALLEY, CA 92553
	Site ID: CERS ID:	136337 10325608
	CERS Description:	Hazardous Waste Generator
	CERS TANKS:	
	Name:	MORENO VALLEY UNION, INC
	Address:	25020 ALESSANDRO BLVD
	City,State,Zip:	MORENO VALLEY, CA 92553
	Site ID:	136337
	CERS ID:	10325608
	CERS Description:	Underground Storage Tank
	CERS:	
	Name:	MORENO VALLEY UNION, INC
	Address:	25020 ALESSANDRO BLVD
	City,State,Zip:	MORENO VALLEY, CA 92553
	Site ID: CERS ID:	136337
	CERS ID: CERS Description:	10325608 Chemical Storage Facilities
		Chemical Storage Facilities
	Violations:	100007
	Site ID:	136337 Managa Vallau Unian Jac
	Site Name: Violation Date:	Moreno Valley Union, Inc 06-30-2020
	Citation:	22 CCR 12 66262.20 - California Code of Regulations, Title 22, Chapter
		12, Section(s) 66262.20
	Violation Description:	Failure to prepare a Uniform Hazardous Waste Manifest and, if
		necessary, a Continuation Sheet, before the transport of a hazardous
		waste off-site for transfer, treatment, storage, or disposal.
	Violation Notes:	OBSERVATION: No manifests available during inspection. Owner scheduled
		a pick up of waste with registered hazardous waste hauler while on
		site. CORRECTIVE ACTION: Owner/operator shall obtain all manifests for
		hazardous waste shipments which occurred in the past 3 years. Manifests shall be made available for inspection.
	Violation Division:	Riverside County Department of Env Health
	tolation Brillion.	

MAP FINDINGS

Database(s)

EDR ID Number EPA ID Number

MORENO VALLEY UNION, INC (Continued)

	initial in the second	211000100
Violation Program:	HW	
Violation Source:	CERS	
	OERO .	
Site ID:	136337	
Site Name:		
	Moreno Valley Union, Inc	
Violation Date:	06-06-2018	
Citation:	HSC 6.7 25294 - California Health and Safety Code, Chapter 6.7,	
	Section(s) 25294	
Violation Description:	Failure to record any unauthorized release from the primary	
	containment.	
Violation Notes:	Returned to compliance on 06/19/2018.	
Violation Division:	Riverside County Department of Env Health	
Violation Program:	UST	
Violation Source:	CERS	
Site ID:	136337	
Site Name:	Moreno Valley Union, Inc	
Violation Date:	06-15-2017	
Citation:	HSC 6.95 25507 - California Health and Safety Code, Chapter 6.95,	
	Section(s) 25507	
Violation Description:	Failure to adequately establish and implement a business plan when	
	storing/handling a hazardous material at or above reportable	
	quantities.	
Violation Notes:	Returned to compliance on 12/15/2017.	
Violation Division:	Riverside County Department of Env Health	
Violation Program:	HMRRP	
Violation Source:	CERS	
Site ID:	136337	
Site Name:	Moreno Valley Union, Inc	
Violation Date:	06-13-2019	
Citation:	23 CCR 16 2638(d) - California Code of Regulations, Title 23, Chapte	1
Malada Deservation	16, Section(s) 2638(d)	
Violation Description:	Failure to submit the G Monitoring System Certification FormG to the	
	UPA within 30 days of completion of the test.	
Violation Notes:	Returned to compliance on 06/13/2019.	
Violation Division:	Riverside County Department of Env Health	
Violation Program:	UST	
Violation Source:	CERS	
Site ID:	136337	
Site Name:	Moreno Valley Union, Inc	
Violation Date:	06-30-2020	
Citation:	Un-Specified	
Violation Description:	Business Plan Program - Operations/Maintenance - General Local	
Violation Description.	Ordinance	
Violation Notes:	Returned to compliance on 07/30/2020. OBSERVATION: Observed a	nronano
VIOIATION NOTES.		proparie
	cage located in front of store that is missing signs indicating what	
	is being stored inside. CORRECTIVE ACTION: Owner/operator shall	
	properly identify all hazardous materials storage areas appropriately.	
	Please ensure that the propane cage located in front of store is	
	labeled appropriately with what is stored inside. Submit photos to	
	this department.	
Violation Division:	Riverside County Department of Env Health	
Violation Program:	HMRRP	
Violation Source:	CERS	

EDR ID Number Database(s) EPA ID Number

MORENO VALLEY UNION, INC (Continued)

RENO VALLEY UNION, INC ((Continued) S113097030
Site ID:	136337
Site Name:	Moreno Valley Union, Inc
Violation Date:	06-15-2015
Citation:	HSC 6.75 25299.30-25299.34 - California Health and Safety Code,
	Chapter 6.75, Section(s) 25299.30-25299.34
Violation Description:	Failure to submit and maintain complete and current Certification of
Violation Besonption.	Financial Responsibility or other mechanism of financial assurance.
Violation Notes:	Returned to compliance on 06/15/2017.
Violation Division:	Riverside County Department of Env Health
Violation Program:	UST
Violation Source:	CERS
Site ID:	136337
Site Name:	Moreno Valley Union, Inc
Violation Date:	06-03-2014
Citation:	HSC 6.95 Multiple - California Health and Safety Code, Chapter 6.95,
	Section(s) Multiple
Violation Description:	Business Plan Program - Administration/Documentation - General
Violation Notes:	Returned to compliance on 07/10/2014. [LOCAL ORDINANCE VIOLATION 104A]
	NFPA 704 sign(s) have been posted appropriately.
Violation Division:	Riverside County Department of Env Health
Violation Program:	HMRRP
Violation Source:	CERS
Site ID:	136337
Site Name:	Moreno Valley Union, Inc
Violation Date:	06-15-2016
Citation:	23 CCR 16 2632(d)(1)(C), 2641(h), 2711(a)(8) - California Code of
	Regulations, Title 23, Chapter 16, Section(s) 2632(d)(1)(C), 2641(h),
	2711(a)(8)
Violation Description:	Failure to submit or update a plot plan.
Violation Notes:	Returned to compliance on 06/15/2017.
Violation Division:	Riverside County Department of Env Health
Violation Program:	UST
Violation Source:	CERS
Site ID:	136337
Site Name:	Moreno Valley Union, Inc
Violation Date:	03-10-2014
Citation:	HSC 6.95 25505(c) - California Health and Safety Code, Chapter 6.95,
Shallon.	Section(s) 25505(c)
Violation Description:	Failure to review, revise, and recertify the business plan at least
Violation Description.	once every three years.
Violation Notes:	Returned to compliance on 04/01/2014.
Violation Division:	Riverside County Department of Env Health
Violation Program:	HMRRP
Violation Source:	CERS
Site ID:	136337
Site Name:	Moreno Valley Union, Inc
Violation Date:	06-15-2016
Citation:	23 CCR 16 2712(i) - California Code of Regulations, Title 23, Chapter
	16, Section(s) 2712(i)
Violation Description:	Failure to have a UST Monitoring Plan available on site.
Violation Notes:	Returned to compliance on 06/15/2017.
Violation Division:	Riverside County Department of Env Health
Violation Program:	UST

Database(s)

EDR ID Number EPA ID Number

MORENO VALLEY UNION, INC (Continued)

CENO VALLET ONION, INC. (COIN		0110
Violation Source:	CERS	
Site ID:	136337	
Site Name:	Moreno Valley Union, Inc	
Violation Date:	06-15-2017	
Citation:	23 CCR 16 2715(f) - California Code of Regulations, Title 23, Chapte	or
Challon.	16, Section(s) 2715(f)	ei
Violation Departmention	Failure to have at least one employee present during operating hour	
Violation Description:	Failure to have at least one employee present during operating nour	5
	that has been trained in the proper operation and maintenance of the	е
	UST system by a designated operator (DO).	
Violation Notes:	Returned to compliance on 12/15/2017.	
Violation Division:	Riverside County Department of Env Health	
Violation Program:	UST	
Violation Source:	CERS	
	400007	
Site ID:	136337	
Site Name:	Moreno Valley Union, Inc	
Violation Date:	06-03-2014	
Citation:	HSC 6.7 25291 - California Health and Safety Code, Chapter 6.7,	
	Section(s) 25291	
Violation Description:	Failure to maintain under-dispenser containment, sumps, and/or oth	er
	secondary containment in good condition and/or free of debris/liquid	l .
Violation Notes:	Returned to compliance on 06/03/2014.	
Violation Division:	Riverside County Department of Env Health	
Violation Program:	UST	
Violation Source:	CERS	
Site ID:	136337	
Site Name:	Moreno Valley Union, Inc	
Violation Date:	06-06-2018	
Citation:	23 CCR 16 2641(h) - California Code of Regulations, Title 23, Chapt	ter
	16, Section(s) 2641(h)	
Violation Description:	Failure to have an approved UST Monitoring Plan.	
Violation Notes:	Returned to compliance on 06/19/2018.	
Violation Division:	Riverside County Department of Env Health	
Violation Program:	UST	
Violation Source:	CERS	
Site ID:	136337	
Site Name:	Moreno Valley Union, Inc	
Violation Date:	07-17-2019	
Citation:	HSC 6.7 25290.1(c),25290.2(c),25291(a)(2),2529.1(e) - California	
	Health and Safety Code, Chapter 6.7, Section(s)	
	25290.1(c),25290.2(c),25291(a)(2),2529.1(e)	
Violation Description:	Failure to maintain secondary containment (e.g., failure of secondary	v
	containment testing).	,
Violation Notes:	Returned to compliance on 01/09/2020.	
Violation Division:	Riverside County Department of Env Health	
Violation Program:	UST	
Violation Source:	CERS	
Site ID:	136337	
Site Name:	Moreno Valley Union, Inc	
Violation Date:	06-15-2016	
Citation:	23 CCR 16 2715(e) - California Code of Regulations, Title 23, Chapt	ter
Challon.	16, Section(s) 2715(e)	
Violation Description:	Failure to maintain a copy of the designated operator monthly	
	י מושרט עס וומווונמווי מ כסיף טי גווב שבאקוומנכע טייבומנטו וווטוונוווץ	

EDR ID Number Database(s) EPA ID Number

MORENO VALLEY UNION, INC (Continued)

Violation Notes: Violation Division: Violation Program: Violation Source:	inspections for the last 12 months on-site or off-site at a readily available location, if approved by the UPA. Returned to compliance on 06/15/2017. Riverside County Department of Env Health UST CERS
Site ID: Site Name: Violation Date: Citation: Violation Description: Violation Notes: Violation Division: Violation Program: Violation Source:	136337 Moreno Valley Union, Inc 06-06-2018 HSC 6.7 25284, 25286 - California Health and Safety Code, Chapter 6.7, Section(s) 25284, 25286 Failure to submit a complete and accurate application for a permit to operate a UST, or for renewal of the permit. Returned to compliance on 06/19/2018. Riverside County Department of Env Health UST CERS
Site ID: Site Name: Violation Date: Citation: Violation Description: Violation Notes: Violation Division: Violation Program: Violation Source:	136337 Moreno Valley Union, Inc 06-03-2014 HSC 6.7 Multiple Sections - California Health and Safety Code, Chapter 6.7, Section(s) Multiple Sections UST Program - Administration/Documentation - General Returned to compliance on 07/10/2014. Riverside County Department of Env Health UST CERS
Site ID: Site Name: Violation Date: Citation: Violation Description: Violation Notes: Violation Notes: Violation Program: Violation Source:	136337 Moreno Valley Union, Inc 06-13-2019 23 CCR 16 2637.1(e) - California Code of Regulations, Title 23, Chapter 16, Section(s) 2637.1(e) Failure to submit a copy of the spill containment test results on the G Spill Container Testing Report FormG to the UPA within 30 days after the test. Returned to compliance on 06/13/2019. Riverside County Department of Env Health UST CERS
Site ID: Site Name: Violation Date: Citation: Violation Description:	136337 Moreno Valley Union, Inc 02-02-2021 HSC 6.5 25123.3(h)(1) - California Health and Safety Code, Chapter 6.5, Section(s) 25123.3(h)(1) Failure to send hazardous waste offsite for treatment, storage, or disposal within 180 days (or 270 days if waste is transported over 200 miles) for a generator who generates less than 1000 kilogram per month if all of the following conditions are met: (1) The quantity of hazardous waste accumulated onsite never exceeds 6,000 kilograms. (2) The generator complies with the requirements of 40 Code of Federal Regulations section 262.34(d), (e) and (f). (3) The generator does not hold acutely hazardous waste or extremely hazardous waste in an amount greater than one kilogram for more than 90 days.

EDR ID Number Database(s) EPA ID Number

MORENO VALLEY UNION, INC (Continued)

RENO VALLEY UNION, INC (Continued) S11:				
Returned to compliance on 03/24/2021. Please reference original inspection on 6/30/2020 for violation details.				
Riverside County Department of Env Health				
HW				
CERS				
136337				
Moreno Valley Union, Inc				
06-15-2016				
Section(s) 2712	[.] 16,			
permit issued for the operation of the UST system.				
CERS				
136337				
-				
Section(s) 25284				
CERS				
136337				
Moreno Valley Union, Inc				
06-15-2017				
40 CFR 1 265.172 - U.S. Code of Federal Regulations, Title 40, Ch 1, Section(s) 265.172	apter			
Failure to accumulate or store hazardous waste in container made of lined with materials which will not react with, and are otherwise compatible with, the hazardous waste to be stored.	of or			
Returned to compliance on 11/20/2018.				
Riverside County Department of Env Health				
HW				
CERS				
136337				
•				
Ordinance				
UERS .				
136337				
40 CFK 1 205.172 - U.S. Code of Federal Regulations, Title 40, Ch	apter			
	Returned to compliance on 03/24/2021. Please reference original inspection on 6/30/2020 for violation details. Riverside County Department of Env Health HW CERS 136337 Moreno Valley Union, Inc 06-15-2016 23 CCR 16 2712 - California Code of Regulations, Title 23, Chapter Section(s) 2712 Failure to comply with any of the applicable requirements of the permit issued for the operation of the UST system. Returned to compliance on 05/15/2017. Riverside County Department of Env Health UST CERS 136337 Moreno Valley Union, Inc 06-15-2016 HSC 6.7 25284 - California Health and Safety Code, Chapter 6.7, Section(s) 25284 Failure to obtain a valid permit to operate from the CUPA. Returned to compliance on 06/15/2017. Riverside County Department of Env Health UST CERS 136337 Moreno Valley Union, Inc 06-15-2017 40 CFR 1 265.172 - U.S. Code of Federal Regulations, Title 40, Ch 1, Section(s) 265.172 Failure to accumulate or store hazardous waste in container made of lined with materials which will not react with, and are otherwise compatible with, the hazardous waste to be stored. Returned to compliance on 11/20/2018. Riverside County Department of Env Health HW CERS 136337 Moreno Valley Union, Inc 06-15-2017 Un-Specified Business Plan Program - Operations/Maintenance - General Local Ordinance Returned to compliance on 06/15/2017. Riverside County Department of Env Health HWRP CERS			

EDR ID Number Database(s) EPA ID Number

MORENO VALLEY UNION, INC (Continued)

KENO VALLET UNION, INC (CONT	inuea) STIS
	1, Section(s) 265.172
Violation Description:	Failure to accumulate or store hazardous waste in container made of or
· · · · · · · · · · · · · · · · · · ·	lined with materials which will not react with, and are otherwise
	compatible with, the hazardous waste to be stored.
Violation Notes:	Returned to compliance on 11/20/2018.
Violation Division:	Riverside County Department of Env Health
	HW
Violation Program:	
Violation Source:	CERS
Site ID:	106007
	136337
Site Name:	Moreno Valley Union, Inc
Violation Date:	06-03-2014
Citation:	23 CCR 16 2715(c)(2) - California Code of Regulations, Title 23,
	Chapter 16, Section(s) 2715(c)(2)
Violation Description:	Failure to comply with one or more of the following: maintain the
	spill bucket in good condition, containment free of debris/liquid,
	and/or to remove the contents of the spill bucket when a
	release/leak/spill was observed.
Violation Notes:	Returned to compliance on 06/03/2014.
Violation Division:	Riverside County Department of Env Health
Violation Program:	UST
Violation Source:	CERS
Site ID:	136337
Site Name:	Moreno Valley Union, Inc
Violation Date:	06-15-2017
Citation:	HSC 6.95 25505(a)(4) - California Health and Safety Code, Chapter
	6.95, Section(s) 25505(a)(4)
Violation Description:	Failure to provide initial and annual training to all employees in
	safety procedures in the event of a release or threatened release of a
	hazardous material or failure to document and maintain training
	records for a minimum of three years.
Violation Notes:	Returned to compliance on 12/15/2017.
Violation Division:	Riverside County Department of Env Health
Violation Program:	HMRRP
Violation Source:	CERS
violation Source.	GERG
Site ID:	136337
Site Name:	Moreno Valley Union, Inc
Violation Date:	06-15-2015
Citation:	23 CCR 16 2711(a)(8) - California Code of Regulations, Title 23,
Challon.	Chapter 16, Section(s) 2711(a)(8)
Violation Description:	
Violation Description:	Failure to submit, obtain approval, or maintain a complete/accurate
Malada a Nata	plot plan.
Violation Notes:	Returned to compliance on 06/15/2017.
Violation Division:	Riverside County Department of Env Health
Violation Program:	UST
Violation Source:	CERS
Site ID:	196997
Site ID:	136337 Morana Vallav Llaian, Inc.
Site Name:	Moreno Valley Union, Inc
Violation Date:	06-15-2016
Citation:	HSC 6.7 25294 - California Health and Safety Code, Chapter 6.7,
	Section(s) 25294
Violation Description:	Failure to record any unauthorized release from the primary
	containment.
Violation Notes:	Returned to compliance on 06/15/2017.

EDR ID Number Database(s) EPA ID Number

MORENO VALLEY UNION, INC (Continued)

Violation Division: Riverside County Department of Env Health Violation Program: UST CERS Violation Source: Site ID: 136337 Site Name: Moreno Valley Union, Inc Violation Date: 06-15-2016 Citation: 23 CCR 16 2715(f) - California Code of Regulations, Title 23, Chapter 16, Section(s) 2715(f) Violation Description: Failure to have at least one employee present during operating hours that has been trained in the proper operation and maintenance of the UST system by a designated operator (DO). Violation Notes: Returned to compliance on 12/15/2017. Violation Division: Riverside County Department of Env Health Violation Program: UST Violation Source: CERS Site ID: 136337 Site Name: Moreno Valley Union, Inc Violation Date: 06-03-2014 HSC 6.95 Multiple - California Health and Safety Code, Chapter 6.95, Citation: Section(s) Multiple Business Plan Program - Administration/Documentation - General Violation Description: Violation Notes: Returned to compliance on 07/10/2014. Violation Division: Riverside County Department of Env Health Violation Program: HMRRP Violation Source: CERS Site ID: 136337 Moreno Valley Union, Inc Site Name: 12-15-2017 Violation Date: Citation: 40 CFR 1 265.172 - U.S. Code of Federal Regulations, Title 40, Chapter 1, Section(s) 265.172 Violation Description: Failure to accumulate or store hazardous waste in container made of or lined with materials which will not react with, and are otherwise compatible with, the hazardous waste to be stored. Violation Notes: Returned to compliance on 11/20/2018. Violation Division: Riverside County Department of Env Health Violation Program: HW Violation Source: CERS Site ID: 136337 Site Name: Moreno Valley Union, Inc Violation Date: 06-30-2020 HSC 6.5 25123.3(h)(1) - California Health and Safety Code, Chapter Citation: 6.5, Section(s) 25123.3(h)(1) Violation Description: Failure to send hazardous waste offsite for treatment, storage, or disposal within 180 days (or 270 days if waste is transported over 200 miles) for a generator who generates less than 1000 kilogram per month if all of the following conditions are met: (1) The quantity of hazardous waste accumulated onsite never exceeds 6,000 kilograms. (2) The generator complies with the requirements of 40 Code of Federal Regulations section 262.34(d), (e) and (f). (3) The generator does not hold acutely hazardous waste or extremely hazardous waste in an amount greater than one kilogram for more than 90 days. Violation Notes: OBSERVATION: Observed 1 light blue 55 gallon steel drum and 1 black 55 gallon steel drum on site that are full and without an accumulation

EDR ID Number Database(s) EPA ID Number

MORENO VALLEY UNION, INC (Continued)

IORENO VALLEY UNION, INC (Continued)		
Violation Division: Violation Program:	start date. Owner called Safety Kleen during inspection to schedule a pick up. CORRECTIVE ACTION: Owner/operator shall ensure all hazardous wastes are transported off site within 180 days of the accumulation start date. Owner/operator shall have 1 light blue 55 gallon steel drum and 1 black 55 gallon steel drum of hazardous waste properly hauled off site by a registered hazardous waste transporter. Riverside County Department of Env Health HW	
Violation Source:	CERS	
Site ID:	136337	
Site Name:	Moreno Valley Union, Inc	
Violation Date:	02-02-2021	
Citation:	22 CCR 12 66262.20 - California Code of Regulations, Title 22, Chapter	
	12, Section(s) 66262.20	
Violation Description:	Failure to prepare a Uniform Hazardous Waste Manifest and, if necessary, a Continuation Sheet, before the transport of a hazardous waste off-site for transfer, treatment, storage, or disposal.	
Violation Notes:	Returned to compliance on 03/24/2021. Please reference original inspection on 6/30/2020 for violation details.	
Violation Division:	Riverside County Department of Env Health	
Violation Program:	HW	
Violation Source:	CERS	
Site ID:	136337	
Site Name:	Moreno Valley Union, Inc	
Violation Date:	06-03-2014	
Citation:	HSC 6.7 Multiple Sections - California Health and Safety Code, Chapter	
Chalon	6.7, Section(s) Multiple Sections	
Violation Description:	UST Program - Operations/Maintenance - General	
Violation Notes:	Returned to compliance on 07/10/2014.	
Violation Division:	Riverside County Department of Env Health	
Violation Program:	UST	
Violation Source:	CERS	
Evaluation:		
Eval General Type:	Other/Unknown	
Eval Date:	11-08-2018	
Violations Found:	No	
Eval Type:	Other, not routine, done by local agency	
Eval Notes:	Not reported	
Eval Division:	Riverside County Department of Env Health	
Eval Program:	UST	
Eval Source:	CERS	
Eval General Type:	Other/Unknown	
Eval Date:	12-15-2017	
Violations Found:	No	
Eval Type:	Other, not routine, done by local agency	
Eval Notes:	Not reported	
Eval Division:	Riverside County Department of Env Health	
Eval Program:	HMRRP	
Eval Source:	CERS	
Eval General Type:	Other/Unknown	
Eval Date:	12-15-2017	
Violations Found:	No	

Database(s)

EDR ID Number **EPA ID Number**

MORENO VALLEY UNION, INC (Continued)

Eval Type:

Eval Notes:

Eval Division:

Eval Program:

Eval Source:

Eval Date:

Eval Type:

Eval Notes:

Eval Division:

Eval Program:

Eval Source:

Eval Date:

Eval Type:

Eval Notes: Eval Division:

Eval Program:

Eval Source:

Eval Date:

Eval Type:

Eval Notes:

Eval Date:

Eval Type: **Eval Notes:**

Eval Division: Eval Program:

Eval Source:

Eval Date:

Eval Type:

Eval Notes:

Eval Division:

Eval Program:

Eval Source:

Eval Date:

Eval Type:

Eval Notes:

Eval Division:

Eval Division:

Eval Program: Eval Source:

Other, not routine, done by local agency Not reported Riverside County Department of Env Health UST CERS Other/Unknown Eval General Type: 12-15-2017 Violations Found: Yes Other, not routine, done by local agency Not reported Riverside County Department of Env Health HW CERS Eval General Type: Other/Unknown 02-02-2021 Violations Found: Yes Other, not routine, done by local agency Re-inspection following original inspection on 6/30/2020 Riverside County Department of Env Health HW CERS Eval General Type: **Compliance Evaluation Inspection** 03-10-2014 Violations Found: No Routine done by local agency Not reported Riverside County Department of Env Health нw CERS Eval General Type: **Compliance Evaluation Inspection** 03-10-2014 Violations Found: Yes Routine done by local agency Not reported Riverside County Department of Env Health HMRRP CERS Eval General Type: **Compliance Evaluation Inspection** 06-03-2014 Violations Found: No Routine done by local agency Generator inspection Riverside County Department of Env Health HW CERS Eval General Type: **Compliance Evaluation Inspection** 06-03-2014 Violations Found: Yes Routine done by local agency Annual monitoring certification Riverside County Department of Env Health

Database(s)

EDR ID Number EPA ID Number

MORENO VALLEY UNION, INC (Continued)

Eval Program: UST Eval Source: CERS Eval General Type: **Compliance Evaluation Inspection** Eval Date: 06-03-2014 Violations Found: Yes Routine done by local agency Eval Type: Eval Notes: Handler inspection Eval Division: Riverside County Department of Env Health Eval Program: HMRRP CERS Eval Source: Eval General Type: **Compliance Evaluation Inspection** Eval Date: 06-06-2018 Violations Found: Yes Eval Type: Routine done by local agency Eval Notes: Annual monitoring cert. Eval Division: Riverside County Department of Env Health Eval Program: UST CERS Eval Source: **Compliance Evaluation Inspection** Eval General Type: Eval Date: 06-13-2019 Violations Found: Yes Eval Type: Routine done by local agency Observed overfill and SB989 during cert. Eval Notes: Eval Division: Riverside County Department of Env Health Eval Program: UST Eval Source: CERS Compliance Evaluation Inspection Eval General Type: Eval Date: 06-15-2015 Violations Found: No Eval Type: Routine done by local agency Eval Notes: Joel Harris UST Training. Eval Division: Riverside County Department of Env Health Eval Program: UST Eval Source: CERS Eval General Type: **Compliance Evaluation Inspection** Eval Date: 06-15-2015 Violations Found: Yes Eval Type: Routine done by local agency **Eval Notes:** CERS, EPA ID review ... Eval Division: Riverside County Department of Env Health Eval Program: UST Eval Source: CERS Eval General Type: **Compliance Evaluation Inspection** Eval Date: 06-15-2016 Violations Found: Yes Eval Type: Routine done by local agency Eval Notes: Not reported Eval Division: Riverside County Department of Env Health Eval Program: UST Eval Source: CERS

Database(s)

EDR ID Number EPA ID Number

MORENO VALLEY UNION, INC (Continued)

RENO VALLEY UNION, INC (Co	ontinued)	S 1 ⁻
Eval General Type: Eval Date: Violations Found:	Compliance Evaluation Inspection 06-15-2017 Yes	
Eval Type:	Routine done by local agency	
Eval Notes:	Not reported	
Eval Division:	Riverside County Department of Env Health	
Eval Program:	HMRRP	
Eval Source:	CERS	
Eval General Type:	Compliance Evaluation Inspection	
Eval Date:	06-15-2017	
Violations Found:	Yes	
Eval Type:	Routine done by local agency	
Eval Notes:	Not reported	
Eval Division: Eval Program:	Riverside County Department of Env Health HW	
Eval Source:	CERS	
Eval General Type:	Compliance Evaluation Inspection	
Eval Date:	06-15-2017	
Violations Found:	Yes	
Eval Type:	Routine done by local agency	
Eval Notes:	Not reported	
Eval Division:	Riverside County Department of Env Health	
Eval Program:	UST	
Eval Source:	CERS	
Eval General Type:	Compliance Evaluation Inspection	
Eval Date:	06-30-2020	
Violations Found:	No Routing done by local agoney	
Eval Type: Eval Notes:	Routine done by local agency Annual Monitoring Certification today. Vasquez Maintenance on site	a to
	conduct testing.	5 10
Eval Division:	Riverside County Department of Env Health	
Eval Program:	UST	
Eval Source:	CERS	
Eval General Type:	Compliance Evaluation Inspection	
Eval Date:	06-30-2020	
Violations Found:	Yes	
Eval Type: Eval Notes:	Routine done by local agency	
Eval Notes:	Facility is a gasoline station. Hazardous materials on site: retail propane, gasoline and gaseous carbon dioxide.	
Eval Division:	Riverside County Department of Env Health	
Eval Program:	HMRRP	
Eval Source:	CERS	
Eval General Type:	Compliance Evaluation Inspection	
Eval Date:	06-30-2020	
Violations Found:	Yes Bouting damp by logal agapay	
Eval Type: Eval Notes:	Routine done by local agency Facility is a gasoline station. Hazardous waste stored on site:	
L val 110165.	contaminated absorbent material, used fuel filters, UST test water a	Ind
Eval Division:	break away nozzles. Riverside County Department of Env Health	
Eval Program:	HW	
Eval Source:	CERS	

Database(s)

EDR ID Number EPA ID Number

MORI

IORENO VALLEY UNION, INC (Continued)		
Eval General Type:	Other/Unknown	
Eval Date:	07-10-2014	
Violations Found:	No	
Eval Type:	Other, not routine, done by local agency	
Eval Notes:	Follow up inspection	
Eval Division:	Riverside County Department of Env Health	
Eval Program:	HMRRP	
Eval Source:	CERS	
Eval General Type:	Other/Unknown	
Eval Date:	07-10-2014	
Violations Found:	No	
Eval Type:	Other, not routine, done by local agency	
Eval Notes:	Follow up inspection	
Eval Division:	Riverside County Department of Env Health	
Eval Program:	UST	
Eval Source:	CERS	
Eval General Type:	Other/Unknown	
Eval Date:	07-17-2019	
Violations Found:	Yes	
Eval Type:	Other, not routine, done by local agency	
Eval Notes:	Notice of violation delivered.	
Eval Division:	Riverside County Department of Env Health	
Eval Program:	UST	
Eval Source:	CERS	
Eval General Type:	Compliance Evaluation Inspection	
Eval Date:	11-05-2018	
Violations Found:	No	
Eval Type:	Routine done by local agency	
Eval Notes:	Not reported	
Eval Division:	Riverside County Department of Env Health	
Eval Program:	UST	
Eval Source:	CERS	
Eval General Type:	Other/Unknown	
Eval Date:	11-05-2018	
Violations Found:	Yes	
Eval Type:	Other, not routine, done by local agency	
Eval Notes:	Not reported	
Eval Division:	Riverside County Department of Env Health HW	
Eval Program: Eval Source:	CERS	
Eval Source.	CEN3	
Enforcement Action:		
Site ID:	136337	
Site Name:	Moreno Valley Union, Inc	
Site Address:	25020 ALESSANDRO BLVD	
Site City:	MORENO VALLEY	
Site Zip:	92553	
Enf Action Date:	03-10-2014	
Enf Action Type:	Notice of Violation (Unified Program)	
Enf Action Description:	Notice of Violation Issued by the Inspector at the Time of Inspection	
Enf Action Notes:	Not reported Bivaraida County Department of Env Health	
Enf Action Division:	Riverside County Department of Env Health HMRRP	
Enf Action Program:		

Database(s)

EDR ID Number EPA ID Number

S113097030

MORENO VALLEY UNION, INC (Continued)

Enf Action Source:

CERS

136337

Site ID: Site Name: Site Address: Site City: Site Zip: Enf Action Date: Enf Action Type: Enf Action Description: Enf Action Notes: Enf Action Division: Enf Action Program: Enf Action Source: Site ID: Site Name: Site Address: Site City: Site Zip: Enf Action Date: Enf Action Type: Enf Action Description: Enf Action Notes: Enf Action Division: Enf Action Program: Enf Action Source: Site ID: Site Name: Site Address: Site City: Site Zip: Enf Action Date: Enf Action Type: Enf Action Description: Enf Action Notes: Enf Action Division: Enf Action Program: Enf Action Source: Coordinates: Site ID: Facility Name: Env Int Type Code: Program ID:

Env Int Type Code: Program ID: Coord Name: Ref Point Type Desc: Latitude: Longitude:

Affiliation: Affiliation Type Desc: Entity Name: Entity Title: Affiliation Address:

Moreno Valley Union, Inc 25020 ALESSANDRO BLVD MORENO VALLEY 92553 06-03-2014 Notice of Violation (Unified Program) Notice of Violation Issued by the Inspector at the Time of Inspection Not reported Riverside County Department of Env Health HMRRP CERS 136337 Moreno Valley Union, Inc 25020 ALESSANDRO BLVD MORENO VALLEY 92553 06-03-2014 Notice of Violation (Unified Program) Notice of Violation Issued by the Inspector at the Time of Inspection Not reported Riverside County Department of Env Health UST CERS 136337

Moreno Valley Union, Inc 25020 ALESSANDRO BLVD MORENO VALLEY 92553 06-15-2015 Notice of Violation (Unified Program) Notice of Violation Issued by the Inspector at the Time of Inspection Not reported Riverside County Department of Env Health UST CERS

136337 Moreno Valley Union, Inc HWG 10325608 Not reported Center of a facility or station. 33.917710 -117.225910

CUPA District Riverside Cnty Env Health Not reported 4065 County Circle Drive, Room 104

Database(s)

EDR ID Number EPA ID Number

MORENO VALLEY UNION, INC (Continued)

Affiliation City: Affiliation State: Affiliation Country: Affiliation Zip: Affiliation Phone: Affiliation Type Desc: Entity Name: Entity Title: Affiliation Address: Affiliation City: Affiliation State: Affiliation Country: Affiliation Zip: Affiliation Phone: Affiliation Type Desc: Entity Name: Entity Title: Affiliation Address: Affiliation City: Affiliation State: Affiliation Country: Affiliation Zip: Affiliation Phone: Affiliation Type Desc: Entity Name: Entity Title: Affiliation Address: Affiliation City: Affiliation State: Affiliation Country: Affiliation Zip: Affiliation Phone: Affiliation Type Desc: Entity Name: Entity Title: Affiliation Address: Affiliation City: Affiliation State: Affiliation Country: Affiliation Zip: Affiliation Phone: Affiliation Type Desc: Entity Name: Entity Title:

Affiliation Address: Affiliation City: Affiliation State: Affiliation Country: Affiliation Zip: Affiliation Phone:

Affiliation Type Desc:

Riverside CA Not reported 92503 (951) 358-5055

Document Preparer Brenda Puepke Not reported Not reported

Facility Mailing Address Mailing Address Not reported 25020 Alessandro Blvd Moreno Valley CA Not reported 92553 Not reported

UST Tank Owner REZA ZAREH Not reported 25020 Alessandro Blvd. Moreno Valley CA United States 92553 (951) 488-7600

Environmental Contact BRENDA PUEPKE Not reported PO Box 80777 Rancho Santa Margarita CA Not reported 92688-0777 Not reported

Identification Signer Reza Zareh Owner Not reported Not reported Not reported Not reported Not reported Not reported Not reported

Database(s)

EDR ID Number EPA ID Number

MORENO VALLEY UNION, INC (Continued)

Entity Name: Entity Title: Affiliation Address: Affiliation City: Affiliation State: Affiliation Country: Affiliation Zip: Affiliation Phone:

Affiliation Type Desc: Entity Name: Entity Title: Affiliation Address: Affiliation City: Affiliation State: Affiliation Country: Affiliation Zip: Affiliation Phone:

Affiliation Type Desc: Entity Name: Entity Title: Affiliation Address: Affiliation City: Affiliation State: Affiliation Country: Affiliation Zip: Affiliation Phone:

Affiliation Type Desc: Entity Name: Entity Title: Affiliation Address: Affiliation City: Affiliation State: Affiliation Country: Affiliation Zip: Affiliation Phone:

Affiliation Type Desc: Entity Name: Entity Title: Affiliation Address: Affiliation City: Affiliation State: Affiliation Country: Affiliation Zip: Affiliation Phone:

Affiliation Type Desc: Entity Name: Entity Title: Affiliation Address: Affiliation City: Affiliation State: Affiliation Country: Affiliation Zip:

REZA ZAREH Not reported Not reported Not reported Not reported Not reported Not reported (951) 488-7600 Parent Corporation Moreno Valley Union, Inc Not reported Property Owner Reza Zareh Not reported 25020 Alessandro Blvd Moreno Valley CA **United States** 92553 (951) 488-7600 Legal Owner Moreno Valley Union, Inc. Not reported 25020 Alessandro Blvd Moreno Valley CA United States

(951) 488-7600 UST Permit Applicant Reza Zareh Owner Not reported Not reported

Not reported Not reported

92553

Not reported (951) 448-7600 UST Property Owner Name Reza Zareh Not reported 25020 Alessandro Blvd. Moreno Valley CA United States 92553

C27

West

1/8-1/4

0.225 mi.

MAP FINDINGS

Database(s)

EDR ID Number EPA ID Number

MORENO VALLEY UNION, INC (Continued)

Δffi	liation	Phone:	
АШ	nauon	Phone:	

(951) 488-7600

Affiliation Type Desc: Entity Name: Entity Title: Affiliation Address: Affiliation City: Affiliation State: Affiliation Country: Affiliation Zip: Affiliation Phone:

TOSCO / 76 STATION #6962

25020 ALESSANDRO BLVD

MORENO VALLEY, CA 92553

UST Tank Operator REZA ZAREH Not reported 25020 Alessandro Blvd. Moreno Valley Ca United States 92553 (951) 488-7600

S113097030

LUST S107863276 Cortese N/A

CERS

1187 ft.	Site 9 of 10 in cluster C	
Relative: Higher Actual: 1571 ft.	RIVERSIDE CO. LUST: Name: Address: City,State,Zip: Region: Facility ID: Employee: Site Closed: Case Type: Facility Status: Casetype Decode: Fstatus Decode: Name: Address: City,State,Zip: Region: Facility ID: Employee: Site Closed: Case Type: Facility Status: Case Type: Facility Status: Case Type: Facility Status: Case Type: Facility Status: Casetype Decode: Fstatus Decode:	TOSCO/ 76 STATION #6962 25020 ALESSANDRO BLVD MORENO VALLEY, CA RIVERSIDE 980609 Shurlow-LOP Yes Drinking Water Aquifer affected closed/action completed An Aquifer used for Drinking Water supply has been contaminated. Closed/Action completed TOSCO #6962 - WASTE OIL 25020 ALESSANDRO BLVD MORENO VALLEY, CA RIVERSIDE 200622573 Boltinghous-LOP Yes Soil only closed/action completed Soil only is impacted Closed/Action completed
	LUST: Name: Address: City,State,Zip: Lead Agency: Case Type: Geo Track: Global Id: Latitude: Longitude: Status: Status Date: Case Worker:	TOSCO/ 76 STATION #6962 - WASTE OIL RELEASE 25020 ALESSANDRO BLVD MORENO VALLEY, CA 92553 RIVERSIDE COUNTY LOP LUST Cleanup Site http://geotracker.waterboards.ca.gov/profile_report.asp?global_id=T0606504503 T0606504503 33.917604 -117.225908 Completed - Case Closed 02/28/2007 SCB

Database(s)

EDR ID Number EPA ID Number

TOSCO / 76 STATION #6962 (Continued)

RB Case Number: Not reported RIVERSIDE COUNTY LOP Local Agency: File Location: Local Agency Local Case Number: 200622573 Potential Media Affect: Soil Potential Contaminants of Concern: Waste Oil / Motor / Hydraulic / Lubricating Not reported Site History: LUST: Global Id: T0606504503 Contact Type: Local Agency Caseworker SHARON BOLTINGHOUSE Contact Name: Organization Name: RIVERSIDE COUNTY LOP Address: 3880 LEMON ST SUITE 200 City: RIVERSIDE Email: sbolting@rivco.org 9519558980 Phone Number: LUST: Global Id: T0606504503 Action Type: RESPONSE Date: 08/04/2006 Action: Preliminary Site Assessment Report Global Id: T0606504503 Action Type: RESPONSE Date: 08/14/2006 Action: Preliminary Site Assessment Workplan Global Id: T0606504503 RESPONSE Action Type: Date: 08/18/2013 Action: Tank Removal Report / UST Sampling Report Global Id: T0606504503 ENFORCEMENT Action Type: Date: 06/14/2006 Action: Notice of Responsibility Global Id: T0606504503 Action Type: ENFORCEMENT Date: 02/28/2007 Action: Closure/No Further Action Letter Global Id: T0606504503 Action Type: Other Date: 05/25/2006 Action: Leak Discovery Global Id: T0606504503 Action Type: Other Date: 05/17/2006 Action: Leak Stopped T0606504503 Global Id: Action Type: Other Date: 05/25/2006

LUST:

File Location:

MAP FINDINGS

Database(s)

EDR ID Number **EPA ID Number**

TOSCO / 76 STATION #6962 (Continued)

Action: Leak Reported Global Id: T0606504503 Action Type: REMEDIATION Date: 05/17/2006 Other (Use Description Field) Action: Global Id: T0606504503 Action Type: ENFORCEMENT Date: 02/27/2007 File review - #RCDEG Site File 11/23/2010 Action: T0606504503 Global Id: Status: Open - Case Begin Date Status Date: 05/17/2006 Global Id: T0606504503 Status: **Open - Site Assessment** 06/01/2006 Status Date: T0606504503 Global Id: Status: **Open - Site Assessment** 06/08/2006 Status Date: Global Id: T0606504503 Open - Site Assessment Status: Status Date: 06/09/2006 Global Id: T0606504503 Status: **Open - Site Assessment** Status Date: 06/15/2006 Global Id: T0606504503 **Open - Site Assessment** Status: 11/08/2006 Status Date: Global Id: T0606504503 Status: Completed - Case Closed 02/28/2007 Status Date: Name: TOSCO / 76 STATION #6962 25020 ALESSANDRO BLVD Address: City,State,Zip: MORENO VALLEY, CA 92553 Lead Agency: **RIVERSIDE COUNTY LOP** Case Type: LUST Cleanup Site Geo Track: http://geotracker.waterboards.ca.gov/profile_report.asp?global_id=T0606500535 T0606500535 Global Id: Latitude: 33.9172373 Longitude: -117.2260607 Status: Completed - Case Closed Status Date: 12/09/2010 Case Worker: Not reported **RB** Case Number: 083303232T Local Agency: Not reported

Local Agency Warehouse

Database(s)

EDR ID Number EPA ID Number

TOSCO / 76 STATION #6962 (Continued)

Local Case Number:980609Potential Media Affect:Aquifer uPotential Contaminants of Concern:GasolineSite History:***Data p

980609 Aquifer used for drinking water supply

Data prior to 2005 does not appear in GeoTracker. Consult agency file for all site data September 1997 Soil Gas Survey: eight soil vapor samples were collected at the Site at a depth of approximately 3 feet bgs. The highest vapor concentrations detected were 941 ppmv TPHg and 1,940 ppbv benzene. MTBE was analyzed using GC method at 218,000 ppbv and GS/MC method at 844,000 ppbv. June 1998 UST System Upgrade: the USTs and fuel distribution system was upgraded with the installation of spill containment sumps on the fuel USTs, fill and vapor vent ports, spill containment beneath the dispensers, and replacement of fuel system product lines. Soil samples were collected from beneath the dispensers and product lines. The highest concentration detected in soil was 5,200 ppm TPHg from DI-3 at 2 feet bgs. October 1998 Soil Boring: One angle-boring (B-1) was drilled to a linear depth of 60 feet at an angle of approximately 10 degrees. The highest concentrations detected in soil were 0.87 ppm MTBE at 35 feet bgs, and 0.030 ppm total xylenes at 40 feet bgs. No TPHg, benzene, toluene, or ethyl-benzene were detected in any sample analyzed from boring B-1 December 1999 Site Investigation: Groundwater monitoring wells MW-1, MW-2, and MW-3 were installed to depths of 60 feet bas. MTBE was detected in soil from MW-3 at concentrations of 0.092 ppm at 20 feet bgs and 0.44 ppm at 30 feet bgs. No other concentrations were detected in any of the soil samples. The highest concentrations detected in groundwater were 1,500 ppb TPHg and 2,200 ppb MTBE from well MW-3. February 2001 Site Investigation: Monitoring wells MW-4, MW-5, and MW-6 were installed to a depth of 60 feet bgs each. Maximum concentrations detected in soil were 3.2 ppm TPHg, and 5.2 ppm MTBE from MW-4 at 45 feet bgs, 55 ppm ethanol from MW-6 at 35 feet bgs, and 22 ppm methanol from MW-6 at 55 feet bgs. No BTEX were detected in any soil sample analyzed. TBA was detected at concentrations of 0.180 ppm and 0.039 ppm in MW-4 at 45 and 50 feet bgs, respectively. June 2004 Site Investigation: Off-Site groundwater monitoring wells MW-7 and MW-8 were installed to a depth of approximately 50 feet bgs each in the Walgreens parking lot, located south of the Site across Alessandro Boulevard. No TPHg, BTEX, fuel oxygenates (including MTBE), or ethanol were detected in any of the soil samples. October 2004 Well Installation: Oxygen injection wells SP-4, SP-5, SP-6, and SP-8 and nested soil vapor extraction/oxygen injection wells VSP-1, VSP-2, VSP-3, and VSP-7 were installed to depths between 40 to 45 feet bgs. The maximum concentrations detected in soil samples analyzed were 13 ppm TPHg and 11 ppm MTBE from well VSP-3 at 35 feet bgs. March 2005 C-Sparge System Installation: A C-Sparge system was installed. C-Sparge system operation began on April 2, 2005 utilizing wells SP-4 through SP-6, SP-8, VSP-1 through VSP-3, and VSP-7. May 2006 Waste-Oil Site Assessment: Spill bucket replacement activities were conducted in association with the on-Site waste-oil UST. Two soil samples were collected. Total petroleum hydrocarbons as motor oil were detected at concentrations of 19,000 ppm in OW-1 at 3 feet bgs and 15,000 ppm in OW-2 at 4.5 feet bgs. TPHg was detected at 620 ppm in OW-1 at 3 feet bgs. No benzene, MTBE, or ethanol was detected in either sample. July 2006 Soil Confirmation Borings: Soil confirmation borings B-2, B-3, B-4, B-5, B-6, B-7, and B-8 were drilled to depths ranging between 46.0 to 47.5 feet bgs. Maximum concentrations detected in soil were 7.6 ppm TPHg from B-3 at 11 feet bgs, and 1.1 ppm MTBE from B-3 at 31

EDR ID Number Database(s) EPA ID Number

TOSCO / 76 STATION #6962 (Continued)

S107863276

feet bgs. No other petroleum hydrocarbons were detected in any of the samples. January 2008 Soil Confirmation Borings: Soil confirmation borings B-9 and B-10 were drilled to a depth of 45 feet bgs each. Maximum concentrations detected in soil were 2.1 ppm MTBE, 0.0079 ppm TAME, and 0.085 ppm TBA. These concentrations were detected in boring B-10 at a depth of 30 feet. No additional hydrocarbon constituents were detected in the soil samples analyzed. December 2008 Closure Request: A Closure Request Report to CRDEH dated December 22, 2008, detailing site conditions and all assessment and remediation efforts, and recommending the case for closure. The CRDEH requested the re-installation of MW-3, MW-4 and MW-5 due to the rise in the groundwater table at the Site. Further, they requested the installation of an additional monitoring well and additional groundwater monitoring and sampling activities, and denied the Site closure. July 2009 Well Installation: Wells MW-3, MW-4, and MW-5, were destroyed and wells MW-3A, MW-4A, MW-5A, and MW-9 were installed to a depth of 41 feet bgs. The maximum concentrations detected in soil were 5.4 ppm TPHg from MW-5A at 11 feet bgs, 0.0017 J ppm benzene, and 0.048 ppm MTBE from MW-3A at 26 feet bgs and 36 feet bgs, respectively. REMEDIATION ACTIVITIES Operation of the ozone injection system began in April 2005 and was shut down in October 2009. The system operated for a total of 8,165 hours, injecting a total of approximately 73.5 pounds of ozone into the groundwater. The ozone injection system was shut down between May 2006 and April 2009 to complete confirmation soil borings, post-remedial groundwater monitoring, and request closure. The ozone injection system was restarted on April 28, 2009 for continuous operation to further remediate any residual hydrocarbons in groundwater. The system was permanently shut down on October 27, 2009 GW Monitoring: GW monitoring has been conducted quarterly since 2000. GW flow has been predominantly to the south. The depth to gw has ranged from 35 to 25 ft below grade and is currently 25 to 27 ft below grade. GW was above the top of the well screens in wells MW-1 through MW-6 and wells MW-3, MW-4, and MW-5 were replaced with deeper-screened wells. Historically, the highest groundwater concentrations were detected in MW-3 and MW-4 near the UST cavity. Recent groundwater monitoring shows no TPHg or BTEX detections in any of the wells and 1.2 and 0.51 ppb MTBE detections in MW-4A and MW-9. Soil Confirmation: Jul 2006 Five confirmation soil borings were drilled to 46 ft below grade to verify the effectiveness of remediation associated with the gasoline release. Up to 7.6 ppm TPPH (B-3 at 36 ft) and 1.1 ppm MTBE (B-5 @ 31) were detected in the soil. No BTEX was detected. Jan 2008 Two additional confirmation soil borings were drilled to further assess area where elevated MTBE detected in confirmation boring B-5 (1.1 ppm). No TPHg or BTEX was detected. Up to 2.1 ppm MTBE (B-10 @ 30 ft) was detected. Closure request: February 2009 - Closure was denied by RCDEH based on elevated MTBE below the water table (2.1 ppm) and submerged well screens. Installation of a well southeast of the USTs and replacement of submerged wells MW-3, MW-4, and MW-5 was required. The highest soil sample below the water table near B-5 was required to be sampled for chromium. Further Soil & Groundwater Verification: July 2009 - Wells MW-3, MW-4, and MW-5, were destroyed by pressure grouting and wells MW-3A, MW-4A, MW-5A, and MW-9 were installed to a depth of 41 feet bgs. The wells were screened from 20-40 ft bgs. The maximum concentrations detected in soil were 5.4 ppm TPHg from MW-5A at 11 feet bos. 0.0017 J ppm benzene, and 0.048 ppm MTBE from MW-3A at 26 feet bgs and 36 feet bgs, respectively. The new wells were

EDR ID Number Database(s) EPA ID Number

TOSCO / 76 STATION #6962 (Continued)

(sampled for 3 quarters. During the last quarterly monitoring event, all wells were non-detect for TPHg and BTEX and 1.2 and 0.51 ppb MTBE was detected in MW-4A and MW-9. Sept-Oct. 2009 All wells associated with this UST cleanup were properly destroyed. Dec 9, 2010 Case closed/ NFA required by Riv Co LOP.
LUST:	
Global Id:	T0606500535
Action Type:	ENFORCEMENT
Date:	09/16/2009
Action:	Letter - Notice - #Riv Co 091609
Action.	Letter - Notice - #KN CO 091009
Global Id:	T0606500535
Action Type:	RESPONSE
Date:	04/15/2008
Action:	Monitoring Report - Quarterly
	5 1 3
Global Id:	T0606500535
Action Type:	ENFORCEMENT
Date:	12/08/2010
Action:	File review - #RCDEH Upload Site File 3/14/2011
Global Id:	T0606500535
Action Type:	ENFORCEMENT
Date:	08/17/2010
Action:	Staff Letter - #RCDEH 081710
Global Id:	T0606500535
Action Type:	RESPONSE
Date:	01/15/2008
Action:	Monitoring Report - Quarterly
Global Id:	T0606500535
Action Type:	RESPONSE
Date:	07/20/2007
Action:	Other Workplan
Clobal Ide	TOCOCEODEDE
Global Id:	T0606500535
Action Type:	RESPONSE
Date: Action:	10/15/2007 Monitoring Report - Quarterly
Action.	Monitoring Report - Quarterry
Global Id:	T0606500535
Action Type:	ENFORCEMENT
Date:	11/19/2007
Action:	File review
Global Id:	T0606500535
Action Type:	ENFORCEMENT
Date:	09/14/2007
Action:	Technical Correspondence / Assistance / Other - #RCDEH 091407
Global Id:	T0606500535
Action Type:	ENFORCEMENT
Date:	05/24/2007
Action:	Staff Letter - #RCDEH 052407
Global Id:	T0606500535

Database(s)

EDR ID Number EPA ID Number

TOSCO / 76 STATION #6962 (Continued)

SCO / 76 STATION #6962 (Continued)			
Action Type: Date:	ENFORCEMENT 03/24/2008		
Action:	Staff Letter - #RCDEH032408		
Global Id:	T0606500535		
Action Type: Date:	ENFORCEMENT 12/09/2010		
Action:	Closure/No Further Action Letter - #RCDEH Closure		
Global Id:	T0606500535		
Action Type:	ENFORCEMENT		
Date:	10/26/2004 File review		
Action:	File review		
Global Id:	T0606500535		
Action Type:	RESPONSE		
Date:	02/06/2009		
Action:	Request for Closure		
Global Id:	T0606500535		
Action Type:	Other		
Date:	07/16/1998		
Action:	Leak Discovery		
Global Id:	T0606500535		
Action Type:	Other		
Date:	06/24/1998		
Action:	Leak Stopped		
Global Id:	T0606500535		
Action Type:	Other		
Date:	07/21/1998		
Action:	Leak Reported		
Global Id:	T0606500535		
Action Type:	RESPONSE		
Date:	01/11/2008		
Action:	Other Report / Document		
Global Id:	T0606500535		
Action Type:	RESPONSE		
Date:	02/06/2009		
Action:	Request for Closure		
Global Id:	T0606500535		
Action Type:	RESPONSE		
Date:	07/15/2008		
Action:	Monitoring Report - Quarterly		
Global Id:	T0606500535		
Action Type:	RESPONSE		
Date:	01/15/2009		
Action:	Monitoring Report - Quarterly		
Global Id:	T0606500535		
Action Type:	RESPONSE		
Date:	08/14/2009		

Database(s)

EDR ID Number EPA ID Number

TOSCO / 76 STATION #6962 (Continued)

CO / 76 STATION #6962 (Continued)			
Action:	Well Installation Report		
Global Id:	T0606500535		
Action Type:	RESPONSE		
Date:	10/15/2008		
Action:	Monitoring Report - Quarterly		
Global Id:	T0606500535		
Action Type:	RESPONSE		
Date:	03/31/2009		
Action:	Well Installation Workplan		
Global Id:	T0606500535		
Action Type:	RESPONSE		
Date:	04/15/2009		
Action:	Monitoring Report - Quarterly		
Global Id:	T0606500535		
Action Type:	RESPONSE		
Date:	08/19/2009		
Action:	Site Assessment Report		
Global Id:	T0606500535		
Action Type:	RESPONSE		
Date:	10/15/2009		
Action:	Monitoring Report - Quarterly		
Global Id:	T0606500535		
Action Type:	RESPONSE		
Date:	01/15/2010		
Action:	Monitoring Report - Quarterly		
Global ld:	T0606500535		
Action Type:	RESPONSE		
Date:	04/15/2010		
Action:	Monitoring Report - Annually		
Global Id:	T0606500535		
Action Type:	RESPONSE		
Date:	07/15/2010		
Action:	Monitoring Report - Quarterly		
Global Id:	T0606500535		
Action Type:	RESPONSE		
Date:	10/15/2010		
Action:	Monitoring Report - Quarterly		
Global ld:	T0606500535		
Action Type:	RESPONSE		
Date:	07/15/2009		
Action:	Monitoring Report - Quarterly		
Global ld:	T0606500535		
Action Type:	REMEDIATION		
Date:	04/01/2005		
Action:	In Situ Physical/Chemical Treatment (other than SVE)		

Database(s)

EDR ID Number **EPA ID Number**

TOSCO / 76 STATION #6962 (Continued)

Date:

Date:

Date:

Date:

Date:

Date:

Date:

Date:

LUST:

Action:

Status Date:

Action:

Action:

T0606500535 Global Id: ENFORCEMENT Action Type: 11/06/2008 Action: File review Global Id: T0606500535 ENFORCEMENT Action Type: 09/16/2008 Action: File review T0606500535 Global Id: Action Type: ENFORCEMENT 02/24/2009 Action: Staff Letter - #RCDEH 022409 Global Id: T0606500535 ENFORCEMENT Action Type: 12/18/2008 Staff Letter - #RCDEH 121808 Action: Global Id: T0606500535 RESPONSE Action Type: 10/18/2010 Well Destruction Report Global Id: T0606500535 Action Type: ENFORCEMENT 06/19/2009 Staff Letter - #RCDEH 061909 Action: Global Id: T0606500535 Action Type: ENFORCEMENT 06/22/2009 Notice of Responsibility - #RCDEH 062209 Global Id: T0606500535 Action Type: ENFORCEMENT 08/13/2009 Staff Letter - #Riv Co 081309 Global Id: T0606500535 Status: Open - Case Begin Date 06/24/1998 Status Date: Global Id: T0606500535 Status: **Open - Site Assessment** Status Date: 10/23/1998 T0606500535 Global Id: Status: **Open - Remediation** 11/01/2004 Status Date: Global Id: T0606500535 Status: **Open - Verification Monitoring**

07/19/2006

Database(s)

EDR ID Number EPA ID Number

TOSCO / 76 STATION #6962 (Continued)

Global Id:	T0606500535
Status:	Completed - Case Closed
Status Date:	12/09/2010

CORTESE:

URIESE.	
Name:	TOSCO / 76 STATION #6962
Address:	25020 ALESSANDRO BLVD
City,State,Zip:	MORENO VALLEY, CA 92553
Region:	CORTESE
Envirostor Id:	Not reported
Global ID:	T0606500535
Site/Facility Type:	LUST CLEANUP SITE
Cleanup Status:	COMPLETED - CASE CLOSED
Status Date:	Not reported
Site Code:	Not reported
Latitude:	Not reported
Longitude:	Not reported
Owner:	Not reported
Enf Type:	Not reported
Swat R:	Not reported
Flag:	active
Order No:	Not reported
Waste Discharge System No:	Not reported
Effective Date:	Not reported
Region 2:	Not reported
WID Id:	Not reported
Solid Waste Id No:	Not reported
Waste Management Uit Name:	Not reported
File Name:	Active Open
Name	TOSCO/ 76 STATION #6962 - WASTE OIL RELEASE
Name:	TOSCO/ 76 STATION #6962 - WASTE OIL RELEASE
Address:	25020 ALESSANDRO BLVD
Address: City,State,Zip:	25020 ALESSANDRO BLVD MORENO VALLEY, CA 92553
Address: City,State,Zip: Region:	25020 ALESSANDRO BLVD MORENO VALLEY, CA 92553 CORTESE
Address: City,State,Zip: Region: Envirostor Id:	25020 ALESSANDRO BLVD MORENO VALLEY, CA 92553 CORTESE Not reported
Address: City,State,Zip: Region: Envirostor Id: Global ID:	25020 ALESSANDRO BLVD MORENO VALLEY, CA 92553 CORTESE Not reported T0606504503
Address: City,State,Zip: Region: Envirostor Id: Global ID: Site/Facility Type:	25020 ALESSANDRO BLVD MORENO VALLEY, CA 92553 CORTESE Not reported T0606504503 LUST CLEANUP SITE
Address: City,State,Zip: Region: Envirostor Id: Global ID: Site/Facility Type: Cleanup Status:	25020 ALESSANDRO BLVD MORENO VALLEY, CA 92553 CORTESE Not reported T0606504503 LUST CLEANUP SITE COMPLETED - CASE CLOSED
Address: City,State,Zip: Region: Envirostor Id: Global ID: Site/Facility Type: Cleanup Status: Status Date:	25020 ALESSANDRO BLVD MORENO VALLEY, CA 92553 CORTESE Not reported T0606504503 LUST CLEANUP SITE COMPLETED - CASE CLOSED Not reported
Address: City,State,Zip: Region: Envirostor Id: Global ID: Site/Facility Type: Cleanup Status: Status Date: Site Code:	25020 ALESSANDRO BLVD MORENO VALLEY, CA 92553 CORTESE Not reported T0606504503 LUST CLEANUP SITE COMPLETED - CASE CLOSED Not reported Not reported
Address: City,State,Zip: Region: Envirostor Id: Global ID: Site/Facility Type: Cleanup Status: Status Date: Site Code: Latitude:	25020 ALESSANDRO BLVD MORENO VALLEY, CA 92553 CORTESE Not reported T0606504503 LUST CLEANUP SITE COMPLETED - CASE CLOSED Not reported Not reported Not reported
Address: City,State,Zip: Region: Envirostor Id: Global ID: Site/Facility Type: Cleanup Status: Status Date: Site Code: Latitude: Longitude:	25020 ALESSANDRO BLVD MORENO VALLEY, CA 92553 CORTESE Not reported T0606504503 LUST CLEANUP SITE COMPLETED - CASE CLOSED Not reported Not reported Not reported Not reported
Address: City,State,Zip: Region: Envirostor Id: Global ID: Site/Facility Type: Cleanup Status: Status Date: Site Code: Latitude: Longitude: Owner:	25020 ALESSANDRO BLVD MORENO VALLEY, CA 92553 CORTESE Not reported T0606504503 LUST CLEANUP SITE COMPLETED - CASE CLOSED Not reported Not reported Not reported Not reported Not reported Not reported
Address: City,State,Zip: Region: Envirostor Id: Global ID: Site/Facility Type: Cleanup Status: Status Date: Site Code: Latitude: Longitude: Owner: Enf Type:	25020 ALESSANDRO BLVD MORENO VALLEY, CA 92553 CORTESE Not reported T0606504503 LUST CLEANUP SITE COMPLETED - CASE CLOSED Not reported Not reported Not reported Not reported Not reported Not reported Not reported Not reported
Address: City,State,Zip: Region: Envirostor Id: Global ID: Site/Facility Type: Cleanup Status: Status Date: Site Code: Latitude: Longitude: Owner: Enf Type: Swat R:	25020 ALESSANDRO BLVD MORENO VALLEY, CA 92553 CORTESE Not reported T0606504503 LUST CLEANUP SITE COMPLETED - CASE CLOSED Not reported Not reported
Address: City,State,Zip: Region: Envirostor Id: Global ID: Site/Facility Type: Cleanup Status: Status Date: Site Code: Latitude: Longitude: Owner: Enf Type: Swat R: Flag:	25020 ALESSANDRO BLVD MORENO VALLEY, CA 92553 CORTESE Not reported T0606504503 LUST CLEANUP SITE COMPLETED - CASE CLOSED Not reported Not reported Not reported Not reported Not reported Not reported Not reported Not reported Not reported active
Address: City,State,Zip: Region: Envirostor Id: Global ID: Site/Facility Type: Cleanup Status: Status Date: Site Code: Latitude: Longitude: Owner: Enf Type: Swat R: Flag: Order No:	25020 ALESSANDRO BLVD MORENO VALLEY, CA 92553 CORTESE Not reported T0606504503 LUST CLEANUP SITE COMPLETED - CASE CLOSED Not reported Not reported Not reported Not reported Not reported Not reported Not reported Not reported Not reported active Not reported
Address: City,State,Zip: Region: Envirostor Id: Global ID: Site/Facility Type: Cleanup Status: Status Date: Site Code: Latitude: Longitude: Owner: Enf Type: Swat R: Flag:	25020 ALESSANDRO BLVD MORENO VALLEY, CA 92553 CORTESE Not reported T0606504503 LUST CLEANUP SITE COMPLETED - CASE CLOSED Not reported Not reported
Address: City,State,Zip: Region: Envirostor Id: Global ID: Site/Facility Type: Cleanup Status: Status Date: Site Code: Latitude: Longitude: Owner: Enf Type: Swat R: Flag: Order No: Waste Discharge System No: Effective Date:	25020 ALESSANDRO BLVD MORENO VALLEY, CA 92553 CORTESE Not reported T0606504503 LUST CLEANUP SITE COMPLETED - CASE CLOSED Not reported Not reported
Address: City,State,Zip: Region: Envirostor Id: Global ID: Site/Facility Type: Cleanup Status: Status Date: Site Code: Latitude: Longitude: Owner: Enf Type: Swat R: Flag: Order No: Waste Discharge System No:	25020 ALESSANDRO BLVD MORENO VALLEY, CA 92553 CORTESE Not reported T0606504503 LUST CLEANUP SITE COMPLETED - CASE CLOSED Not reported Not reported
Address: City,State,Zip: Region: Envirostor Id: Global ID: Site/Facility Type: Cleanup Status: Status Date: Site Code: Latitude: Longitude: Owner: Enf Type: Swat R: Flag: Order No: Waste Discharge System No: Effective Date: Region 2:	25020 ALESSANDRO BLVD MORENO VALLEY, CA 92553 CORTESE Not reported T0606504503 LUST CLEANUP SITE COMPLETED - CASE CLOSED Not reported Not reported
Address: City,State,Zip: Region: Envirostor Id: Global ID: Site/Facility Type: Cleanup Status: Status Date: Site Code: Latitude: Longitude: Owner: Enf Type: Swat R: Flag: Order No: Waste Discharge System No: Effective Date: Region 2: WID Id: Solid Waste Id No:	25020 ALESSANDRO BLVD MORENO VALLEY, CA 92553 CORTESE Not reported T0606504503 LUST CLEANUP SITE COMPLETED - CASE CLOSED Not reported Not reported
Address: City,State,Zip: Region: Envirostor Id: Global ID: Site/Facility Type: Cleanup Status: Status Date: Site Code: Latitude: Longitude: Owner: Enf Type: Swat R: Flag: Order No: Waste Discharge System No: Effective Date: Region 2: WID Id:	25020 ALESSANDRO BLVD MORENO VALLEY, CA 92553 CORTESE Not reported T0606504503 LUST CLEANUP SITE COMPLETED - CASE CLOSED Not reported Not reported

C28

West

MAP FINDINGS

Database(s)

EDR ID Number EPA ID Number

TOSCO / 76 STATION #6962 (Continued)

CERS: Name: Address: City,State,Zip: Site ID: CERS ID: CERS Description:	TOSCO / 76 STATION #6962 25020 ALESSANDRO BLVD MORENO VALLEY, CA 92553 251187 T0606500535 Leaking Underground Storage Tank Cleanup Site	
Name: Address: City,State,Zip: Site ID: CERS ID: CERS Description:	TOSCO/ 76 STATION #6962 - WASTE OIL RELEASE 25020 ALESSANDRO BLVD MORENO VALLEY, CA 92553 187715 T0606504503 Leaking Underground Storage Tank Cleanup Site	
Affiliation: Affiliation Type Desc: Entity Name: Entity Title: Affiliation Address: Affiliation City: Affiliation State: Affiliation Country: Affiliation Zip: Affiliation Phone:	Local Agency Caseworker SHARON BOLTINGHOUSE - RIVERSIDE COUNTY LOP Not reported 3880 LEMON ST SUITE 200 RIVERSIDE CA Not reported Not reported 9519558980	
TOSCO/ 76 STATION #6962 25020 HIST C MORENO VALLEY, CA 92553		
Site 10 of 10 in cluster C LUST REG 8: Name:	TOSCO/ 76 STATION #6962	

1/8-1/4 0.225 mi.	MORENO VALLEY, CA 92553	
1187 ft.	Site 10 of 10 in cluster C	
	LUST REG 8: Name: Address: City: Region: County: Regional Board: Facility Status: Case Number: Local Case Num: Case Type: Substance: Qty Leaked: Abate Method: Cross Street: Enf Type: Funding: How Discovered: How Stopped:	TOSCO/ 76 STATION #6962 25020 ALESSANDRO BLVD MORENO VALLEY 8 Riverside Santa Ana Region Preliminary site assessment underway 083303232T 980609 Aquifer affected Gasoline Not reported Not reported
	Leak Cause: Leak Source: Global ID: How Stopped Date: Enter Date: Date Confirmation of Leak Began:	Not reported Not reported T0606500535 Not reported 9/25/1998 Not reported

LUST	S100944817
HIST CORTESE	N/A

Database(s)

EDR ID Number EPA ID Number

S100944817

TOSCO/ 76 STATION #6962 (Continued)

Date Preliminary Assessment Began: 3/16/2000 7/16/1998 Discover Date: Enforcement Date: Not reported Close Date: Not reported Date Prelim Assessment Workplan Submitted: Not reported Date Pollution Characterization Began: Not reported Date Remediation Plan Submitted: Not reported Date Remedial Action Underway: Not reported Date Post Remedial Action Monitoring: Not reported Enter Date: 9/25/1998 GW Qualifies: = Soil Qualifies: = Operator: Not reported Facility Contact: Not reported Interim: Not reported Oversite Program: LUST 33.9172373 Latitude: Longitude: -117.2260607 MTBE Date: 7/29/2002 59000 Max MTBE GW: MTBE Concentration: 2 Max MTBE Soil: .4 MTBE Fuel: 1 MTBE Tested: MTBE Detected. Site tested for MTBE & MTBE detected MTBE Class: В Staff: NOM Staff Initials: UNK Local Agency Lead Agency: 33000L Local Agency: SAN JACINTO (8-5) Hydr Basin #: Beneficial: Not reported Priority: Not reported Cleanup Fund Id: Not reported Work Suspended: Not reported Summary: Not reported

HIST CORTESE:

edr_fname: edr_fadd1: City,State,Zip: Region: Facility County Code: Reg By: Reg Id: TOSCO/ 76 STATION #6962 25020 MORENO VALLEY, CA 92553 CORTESE 33 LTNKA 083303232T

29MORENO VALLEY REGIONAL LEARNING CENTERNWNEC PERRIS BOULEVARD & BAY AVENUE1/8-1/4MORENO VALLEY, CA 925530.246 mi

0.246 mi. 1301 ft.

 Relative:
 ENVIROSTOR:

 Higher
 Name:

 Actual:
 Address:

 1580 ft.
 City,State,Zip:

 Facility ID:
 Status:

MORENO VALLEY REGIONAL LEARNING CENTER NEC PERRIS BOULEVARD & BAY AVENUE MORENO VALLEY, CA 92553 60000502 No Further Action ENVIROSTOR S108407586 SCH N/A

Database(s)

EDR ID Number EPA ID Number

S108407586

MORENO VALLEY REGIONAL LEARNING CENTER (Continued)						
	Status Date:	05/2	1/2007			
	Site Code:	4047	729			
	Site Type:	Scho	ool Investigation			
	Site Type Detailed:	Scho	loc			
	Acres:	4.26				
	NPL:	NO				
	Regulatory Agencies:	SME				
	Lead Agency:	SME	BRP			
	Program Manager:		reported			
	Supervisor:		hir Haddad			
	Division Branch:		thern California Schools & Brownfields Outreach			
	Assembly:	61				
	Senate:	31 Not	roported			
	Special Program: Restricted Use:	NO	reported			
	Site Mgmt Req:	-	IE SPECIFIED			
	Funding:		pol District			
	Latitude:	33.9				
	Longitude:		.2254			
	APN:		VE SPECIFIED			
	Past Use:		RICULTURAL - ROW CROPS, RESIDENTIAL AREA			
	Potential COC:		er Investigation			
	Confirmed COC:		er Investigation			
	Potential Description:	SOIL				
	Alias Name:		404729			
	Alias Type:		Project Code (Site Code)			
	Alias Name:		60000502			
	Alias Type:		Envirostor ID Number			
Co	mpleted Info:					
	Completed Area Name:		PROJECT WIDE			
	Completed Sub Area Nar	ne:	Not reported			
	Completed Document Ty	be:	Environmental Oversight Agreement			
	Completed Date:		12/11/2006			
	Comments:		Not reported			
Completed Area Name:			PROJECT WIDE			
	Completed Sub Area Nar	ne:	Not reported			
	Completed Document Ty		Cost Recovery Closeout Memo			
	Completed Date:		06/07/2007			
	Comments:		Project Complete.			
	Completed Area Nema		PROJECT WIDE			
	Completed Area Name: Completed Sub Area Nar					
	Completed Sub Area Nar Completed Document Ty		Preliminary Endangerment Assessment Workplan			
	Completed Date:		03/08/2007			
	Comments:		TM approved for implementation.			
	Completed Area Name:		PROJECT WIDE			
	Completed Sub Area Nar		Not reported			
	Completed Document Ty	be:	Preliminary Endangerment Assessment Report			
	Completed Date:		05/21/2007			
	Comments:		DTSC issued a "No Further Action determination" based on the			
			preliminary Environmental Assessment report.			
	Future Area Name:		Not reported			
	Future Sub Area Name:		Not reported			
	Future Document Type:		Not reported			

МО

TC6575842.2s Page 170

Map ID Direction Distance Elevation Site

EDR ID Number EPA ID Number

Database(s)

MORENO VALLEY REGIONAL LEARNING CENTER (Continued)

Future Due Date:	Not reported
Schedule Area Name:	Not reported
Schedule Sub Area Name:	Not reported
Schedule Document Type:	Not reported
Schedule Due Date:	Not reported
Schedule Revised Date:	Not reported

SCH:

Name: Address: City,State,Zip: Facility ID: Site Type Detail: Site Type Detail: Site Mgmt. Req.: Acres: National Priorities List: Cleanup Oversight Agencies: Lead Agency: Lead Agency: Lead Agency: Lead Agency: Lead Agency: Supervisor: Division Branch: Site Code: Assembly: Senate: Special Program Status: Status: Status Date: Restricted Use: Funding: Latitude: Longitude: APN: Past Use: Potential COC: Confirmed COC: Potential Description: Alias Name: Alias Type: Alias Name:	MORENO VALLEY REGIONAL LEARNING CENTER NEC PERRIS BOULEVARD & BAY AVENUE MORENO VALLEY, CA 92553 60000502 School Investigation School NONE SPECIFIED 4.26 NO SMBRP DTSC - Site Cleanup Program Not reported Shahir Haddad Southern California Schools & Brownfields Outreach 404729 61 31 Not reported No Further Action 05/21/2007 NO School District 33.9213 -117.2254 NONE SPECIFIED AGRICULTURAL - ROW CROPS, RESIDENTIAL AREA Under Investigation Under Investigation SOIL 404729 Project Code (Site Code) 60000502
Alias Type: Completed Info: Completed Area Name: Completed Sub Area Name: Completed Document Type: Completed Date: Comments:	Envirostor ID Number PROJECT WIDE Not reported Environmental Oversight Agreement 12/11/2006 Not reported
Completed Area Name: Completed Sub Area Name: Completed Document Type: Completed Date: Comments:	PROJECT WIDE Not reported Cost Recovery Closeout Memo 06/07/2007 Project Complete.

Map ID Direction		
Distance		
Elevation	Site	

F30

West

1/4-1/2

0.280 mi. 1477 ft.

Relative: Higher

Actual:

1572 ft.

Local Agency:

MAP FINDINGS

Database(s)

EDR ID Number EPA ID Number

S108407586

MORENO VALLEY REGIONAL LEARNING CENTER (Continued)

Completed Area Name: PROJECT WIDE Completed Sub Area Name: Not reported Preliminary Endangerment Assessment Workplan Completed Document Type: Completed Date: 03/08/2007 Comments: TM approved for implementation. Completed Area Name: PROJECT WIDE Completed Sub Area Name: Not reported Completed Document Type: Preliminary Endangerment Assessment Report Completed Date: 05/21/2007 Comments: DTSC issued a "No Further Action determination" based on the preliminary Environmental Assessment report. Future Area Name: Not reported Future Sub Area Name: Not reported Future Document Type: Not reported Not reported Future Due Date: Schedule Area Name: Not reported Schedule Sub Area Name: Not reported Schedule Document Type: Not reported Schedule Due Date: Not reported Schedule Revised Date: Not reported ARCO #5208 LUST S101589917 24994 ALESSANDRO BLVD CA FID UST N/A **MORENO VALLEY, CA 92588** CERS Site 1 of 2 in cluster F **RIVERSIDE CO. LUST:** Name: ARCO #5208 Address: 24994 ALESSANDRO BLVD MORENO VALLEY, CA City,State,Zip: Region: RIVERSIDE Facility ID: 200218405 Employee: Shurlow-LOP Site Closed: Yes Drinking Water Aquifer affected Case Type: Facility Status: closed/action completed An Aquifer used for Drinking Water supply has been contaminated. Casetype Decode: Fstatus Decode: Closed/Action completed LUST: Name: ARCO #5208 Address: 24994 ALESSANDRO BOULEVARD City,State,Zip: MORENO VALLEY, CA 92553 Lead Agency: RIVERSIDE COUNTY LOP LUST Cleanup Site Case Type: Geo Track: http://geotracker.waterboards.ca.gov/profile_report.asp?global_id=T0606562779 Global Id: T0606562779 Latitude: 33.917478798 Longitude: -117.226448349 Status: Completed - Case Closed 11/07/2008 Status Date: Case Worker: SCB **RB** Case Number: 083303946T

RIVERSIDE COUNTY LOP

Database(s)

EDR ID Number EPA ID Number

ARCO #5208 (Continued)

File Location: Local Agency 200218405 Local Case Number: Potential Media Affect: Aquifer used for drinking water supply Potential Contaminants of Concern: Gasoline Site History: Not reported LUST: Global Id: T0606562779 Contact Type: Regional Board Caseworker Contact Name: VALERIE JAHN-BULL Organization Name: SANTA ANA RWQCB (REGION 8) 3737 MAIN STREET, SUITE 500 Address: City: RIVERSIDE valerie.jahn-bull@waterboards.ca.gov Email: Phone Number: 9517824903 LUST: Global Id: T0606562779 Action Type: ENFORCEMENT Date: 11/06/2008 Other Report - #UST Sample Analytical Report Action: Global Id: T0606562779 Action Type: ENFORCEMENT Date: 10/07/2004 Action: File review Global Id: T0606562779 Action Type: RESPONSE Date: 01/15/2008 Monitoring Report - Quarterly Action: Global Id: T0606562779 Action Type: RESPONSE 04/15/2008 Date: Monitoring Report - Quarterly Action: Global Id: T0606562779 RESPONSE Action Type: Date: 07/15/2008 Action: Monitoring Report - Quarterly Global Id: T0606562779 Action Type: ENFORCEMENT Date: 09/18/2007 Action: File review Global Id: T0606562779 Action Type: ENFORCEMENT 02/19/2008 Date: Action: Technical Correspondence / Assistance / Other - #021908 Global Id: T0606562779 Action Type: Other Date: 03/18/2002 Action: Leak Discovery

Database(s)

EDR ID Number **EPA ID Number**

ARCO #5208 (Continued)

LUST:

Global Id: T0606562779 Action Type: Other 12/18/2001 Date: Action: Leak Stopped Global Id: T0606562779 Action Type: Other 03/18/2002 Date: Action: Leak Reported T0606562779 Global Id: RESPONSE Action Type: Date: 10/15/2007 Action: Monitoring Report - Quarterly Global Id: T0606562779 Action Type: ENFORCEMENT Date: 07/01/2008 Staff Letter - #070108 Action: Global Id: T0606562779 Action Type: REMEDIATION Date: 02/15/2005 Action: Pump & Treat (P&T) Groundwater Global Id: T0606562779 Action Type: REMEDIATION Date: 09/15/2003 Action: Soil Vapor Extraction (SVE) Global Id: T0606562779 Action Type: ENFORCEMENT Date: 08/15/2008 Action: File review Global Id: T0606562779 Action Type: ENFORCEMENT Date: 04/22/2008 Action: File review T0606562779 Global Id: Action Type: ENFORCEMENT Date: 11/07/2008 Closure/No Further Action Letter - #RCDEH closure letter Action: Global Id: T0606562779 Action Type: ENFORCEMENT Date: 02/19/2008 Action: Technical Correspondence / Assistance / Other - #022008 Global Id: T0606562779 Open - Case Begin Date Status: 12/18/2001 Status Date: Global Id: T0606562779 Status: **Open - Site Assessment**

Database(s) Ef

EDR ID Number EPA ID Number

ARCO #5208 (Continued	i)		S101589917
Status Date:		07/10/2002	
Global Id: Status: Status Date:		T0606562779 Open - Remediation 09/15/2003	
Global Id: Status: Status Date:		T0606562779 Open - Remediation 02/15/2005	
Global Id: Status: Status Date:		T0606562779 Completed - Case Closed 11/07/2008	
CA FID UST: Facility ID: Regulated By: Regulated ID: Cortese Code: SIC Code: Facility Phone: Mail To: Mailing Address: Mailing Address 2: Mailing Address 2: Mailing City,St,Zip: Contact: Contact Phone: DUNs Number: NPDES Number: EPA ID: Comments: Status:	Not reported	DEBAKER RD ALLEY 92588	
CERS: Name: Address: City,State,Zip: Site ID: CERS ID: CERS Description: Affiliation Type Desc Entity Name: Entity Name: Entity Title: Affiliation Address: Affiliation City: Affiliation State: Affiliation Country: Affiliation Zip: Affiliation Phone:	:	ARCO #5208 24994 ALESSANDRO BOULEVARD MORENO VALLEY, CA 92553 227654 T0606562779 Leaking Underground Storage Tank Cleanup Site Regional Board Caseworker VALERIE JAHN-BULL - SANTA ANA RWQCB (REGION 8) Not reported 3737 MAIN STREET, SUITE 500 RIVERSIDE CA Not reported Not reported Not reported 9517824903	

Database(s)

EDR ID Number EPA ID Number

F31 West 1/4-1/2 0.280 mi.	ARCO #5208 24994 ALESSANDRO BOULEVARD MORENO VALLEY, CA 92553	LUST S105799435 Cortese N/A
1477 ft.	Site 2 of 2 in cluster F	
Relative:	LUST REG 8:	
Higher	Name:	ARCO #5208
Actual:	Address:	24994 ALESSANDRO BOULEVARD
1572 ft.	City:	MORENO VALLEY
	Region:	8
	County:	Riverside
	Regional Board:	Santa Ana Region
	Facility Status:	Preliminary site assessment workplan submitted
	Case Number:	083303946T
	Local Case Num:	200218405
	Case Type: Substance:	Aquifer affected Gasoline
	Qty Leaked:	Not reported
	Abate Method:	Not reported
	Cross Street:	PERRIS BOULEVARD
	Enf Type:	Not reported
	Funding:	Not reported
	How Discovered:	OM
	How Stopped:	Close Tank
	Leak Cause:	UNK
	Leak Source:	UNK
	Global ID:	T0606562779
	How Stopped Date:	3/18/2002
	Enter Date:	Not reported
	Date Confirmation of Leak Began:	Not reported
	Date Preliminary Assessment Began: Discover Date:	Not reported 3/18/2002
	Enforcement Date:	Not reported
	Close Date:	Not reported
	Date Prelim Assessment Workplan Submitted:	7/10/2002
	Date Pollution Characterization Began:	Not reported
	Date Remediation Plan Submitted:	Not reported
	Date Remedial Action Underway:	Not reported
	Date Post Remedial Action Monitoring:	Not reported
	Enter Date:	Not reported
	GW Qualifies:	=
	Soil Qualifies:	=
	Operator:	Not reported
	Facility Contact:	Not reported
	Interim:	Not reported
	Oversite Program: Latitude:	LUST 0
	Longitude:	0
	MTBE Date:	9/11/2003
	Max MTBE GW:	830
	MTBE Concentration:	0
	Max MTBE Soil:	5.9
	MTBE Fuel:	1
	MTBE Tested:	MTBE Detected. Site tested for MTBE & MTBE detected
	MTBE Class:	*
	Staff:	VJJ
	Staff Initials:	SCB
	Lead Agency:	Local Agency

.

Database(s)

EDR ID Number EPA ID Number

S105799435

ARCO #5208 (Continued)

. .

.

Local Agency:	33000L
Hydr Basin #:	Not reported
Beneficial:	Not reported
Priority:	Not reported
Cleanup Fund Id:	Not reported
Work Suspended:	Not reported
Summary: Not reported	
CORTESE:	
Name:	ARCO #5208
Address:	24994 ALESSANDRO BOULEVARD
City,State,Zip:	MORENO VALLEY, CA 92553
Region:	CORTESE
Envirostor Id:	Not reported
Global ID:	T0606562779
Site/Facility Type:	LUST CLEANUP SITE
Cleanup Status:	COMPLETED - CASE CLOSED
Status Date:	Not reported
Site Code:	Not reported
Latitude:	Not reported
Longitude:	Not reported
Owner:	Not reported
Enf Type:	Not reported
Swat R:	Not reported
Flag:	active
Order No:	Not reported
Waste Discharge System No:	Not reported
Effective Date:	Not reported
Region 2:	Not reported
WID Id:	Not reported
Solid Waste Id No:	Not reported
Waste Management Uit Name:	Not reported
File Name:	Active Open

G32SUNNYMEAD DISTRICT MAINT.North25241 COTTONWOOD1/4-1/2MORENO, CA 92388

Local Case Number:

0.371 mi. 1961 ft. Site 1 of 2 in cluster G LUST: Relative: Higher SUNNYMEAD DISTRICT MAINT. YARD Name: Address: 25241 COTTONWOOD AVE Actual: City,State,Zip: MORENO VALLEY, CA 92388 1584 ft. Lead Agency: SANTA ANA RWQCB (REGION 8) Case Type: LUST Cleanup Site Geo Track: http://geotracker.waterboards.ca.gov/profile_report.asp?global_id=T0606500098 Global Id: T0606500098 Latitude: 33.9245703 Longitude: -117.2181226 Completed - Case Closed Status: Status Date: 11/14/1991 Not reported Case Worker: RB Case Number: 083300979T RIVERSIDE COUNTY LOP Local Agency: File Location: Not reported

Not reported

LUST S103646618 HIST CORTESE N/A CERS

Database(s)

EDR ID Number EPA ID Number

SUNNYMEAD DISTRICT MAINT. (Continued) Potential Media Affect: Soil Potential Contaminants of Concern: Diesel Site History: Not reported LUST: Global Id: T0606500098 Contact Type: Local Agency Caseworker Contact Name: Riverside County LOP Organization Name: **RIVERSIDE COUNTY LOP** Address: 3880 LEMON ST SUITE 200 City: RIVERSIDE Not reported Email: 9519558980 Phone Number: LUST: Global Id: T0606500098 Action Type: ENFORCEMENT Date: 11/14/1991 Action: Closure/No Further Action Letter Global Id: T0606500098 ENFORCEMENT Action Type: Date: 11/13/1991 Action: Other Report - #UST Sample Analytical Report Global Id: T0606500098 Action Type: Other Date: 06/09/1988 Action: Leak Discovery Global Id: T0606500098 Action Type: Other Date: 06/17/1988 Action: Leak Reported LUST: Global Id: T0606500098 Status: Open - Case Begin Date 06/09/1988 Status Date: Global Id: T0606500098 Status: **Open - Site Assessment** Status Date: 08/15/1988 T0606500098 Global Id: Completed - Case Closed Status: Status Date: 11/14/1991 HIST CORTESE:

S103646618

edr_fname: edr_fadd1: City,State,Zip: Region: Facility County Code: Reg By:

SUNNYMEAD DISTRICT MAINT. 25241 COTTONWOOD MORENO, CA 92388 CORTESE 33 LTNKA

Database(s)

EDR ID Number EPA ID Number

Reg Id: 083300979T CERS: Name: SUNNYMEAD DISTRICT MAINT. YARD Address: 25241 COTTONWOOD AVE MORENO VALLEY, CA 92388 City,State,Zip: Site ID: 254004 T0606500098 CERS ID: CERS Description: Leaking Underground Storage Tank Cleanup Site Affiliation: Affiliation Type Desc: Local Agency Caseworker Riverside County LOP - RIVERSIDE COUNTY LOP Entity Name: Entity Title: Not reported Affiliation Address: 3880 LEMON ST SUITE 200 Affiliation City: RIVERSIDE Affiliation State: CA Affiliation Country: Not reported Affiliation Zip: Not reported 9519558980 Affiliation Phone:

SUNNYMEAD DISTRICT MAINT. (Continued)

G33 SUNNYMEAD DISTRICT MAINT. YARD 25241 COTTONWOOD AVE North 1/4-1/2 **MORENO VALLEY, CA 92388** 0.371 mi. 1961 ft. Site 2 of 2 in cluster G Relative: LUST REG 8: Higher SUNNYMEAD DISTRICT MAINT. YARD Name: Address: 25241 COTTONWOOD AVE Actual: City: MORENO VALLEY 1584 ft. Region: 8 County: Riverside Regional Board: Santa Ana Region Facility Status: Case Closed Case Number: 083300979T Local Case Num: Not reported Soil only Case Type: Substance: Diesel Qty Leaked: Not reported Abate Method: Not reported Cross Street: PERRIS Enf Type: Not reported Funding: Not reported How Discovered: Tank Closure How Stopped: Not reported Leak Cause: Overfill Leak Source: UNK Global ID: T0606500098 How Stopped Date: Not reported 8/1/1988 Enter Date: Date Confirmation of Leak Began: Not reported Date Preliminary Assessment Began: Not reported Discover Date: 6/9/1988 Enforcement Date: Not reported 11/14/1991 Close Date: Date Prelim Assessment Workplan Submitted: Not reported

S103646618

LUST S104160749 Cortese N/A

8/15/1988

Database(s)

EDR ID Number EPA ID Number

SUNNYMEAD DISTRICT MAINT. YARD (Continued)

Date Pollution Characterization Began: Date Remediation Plan Submitted: Date Remedial Action Underway: Date Post Remedial Action Monitoring: Enter Date: GW Qualifies: Soil Qualifies: Operator: Facility Contact: Interim: Oversite Program: Latitude: Longitude: MTBE Date: Max MTBE GW: MTBE Concentration: Max MTBE Soil: MTBE Fuel: MTBE Tested: MTBE Class: Staff: Staff Initials: Lead Agency: Local Agency: Hydr Basin #: Beneficial: Priority: Cleanup Fund Id: Work Suspended: Summary: Not reported

CORTESE:

Name: Address: City,State,Zip: Region: Envirostor Id: Global ID: Site/Facility Type: Cleanup Status: Status Date: Site Code: Latitude: Longitude: Owner: Enf Type: Swat R: Flag: Order No: Waste Discharge System No: Effective Date: Region 2: WID Id: Solid Waste Id No: Waste Management Uit Name: File Name:

Not reported Not reported Not reported 8/1/1988 Not reported Not reported Not reported Not reported Not reported LUST 33.9244172 -117.2196525 Not reported Not reported 0 Not reported 0 Not Required to be Tested. PAH UNK Local Agency 33000L SAN JACINTO (8-5) Not reported Not reported Not reported Not reported

SUNNYMEAD DISTRICT MAINT. YARD 25241 COTTONWOOD AVE MORENO VALLEY, CA 92388 CORTESE Not reported T0606500098 LUST CLEANUP SITE COMPLETED - CASE CLOSED Not reported active Not reported Not reported Not reported Not reported Not reported Not reported Not reported

Active Open

Map ID		N	IAP FINDINGS]	
Direction Distance Elevation	Site			Database(s)	EDR ID Number EPA ID Number
34 East 1/4-1/2 0.384 mi.	PROPOSED ALESSANDRO ALESSANDRO BOULEVARD MORENO VALLEY, CA 9255	CHARA STREET	BLDG. EXPANSION	ENVIROSTOR SCH	S109149568 N/A
2025 ft.					
Relative:	ENVIROSTOR:				
Higher Actual:	Name: Address:		SANDRO ADMINISTRATION BLDO ULEVARD/CHARA STREET	5. EXPANSION - EAST	PROPERTY
1580 ft.	City,State,Zip: Facility ID: Status:	MORENO VALLEY 60000944 No Further Action	, CA 92553		
	Status Date:	11/06/2008			
	Site Code: Site Type:	404810 School Investigatior			
	Site Type Detailed:	School			
	Acres:	5.1			
	NPL: Regulatory Agencies:	NO SMBRP			
	Lead Agency:	SMBRP			
	Program Manager: Supervisor:	Not reported Shahir Haddad			
	Division Branch:		Schools & Brownfields Outreach		
	Assembly:	51 31			
	Senate: Special Program:	Not reported			
	Restricted Use:	NO			
	Site Mgmt Req: Funding:	NONE SPECIFIED School District			
	Latitude:	33.918			
	Longitude:	117.2131			
	APN: Past Use:	NONE SPECIFIED	ROW CROPS		
	Potential COC:	Chlordane DDD DD	E DDT Endrin Toxaphene		
	Confirmed COC: Potential Description:	30004-NO 30023-N SOIL	O 30006-NO 30007-NO 30008-NO	30010-NO	
	Alias Name:	Alternative Hig	h School		
	Alias Type:	Alternate Nam	e		
	Alias Name: Alias Type:	404810 Project Code (Site Code)		
	Alias Name:	60000944	Sile Code)		
	Alias Type:	Envirostor ID N	lumber		
	Completed Info:				
	Completed Area Name: Completed Sub Area Na	PROJECT WII e: Not reported	DE		
	Completed Document Ty	•	Oversight Agreement		
	Completed Date:	08/18/2008			
	Comments:	Signed agreen	nent sent (FedEx) to District.		
	Completed Area Name:	PROJECT WI	DE		
	Completed Sub Area Na Completed Document Ty	•	Closeout Memo		
	Completed Document Ty	11/13/2008	Closeout memo		
	Comments:	Not reported			
	Completed Area Name:	PROJECT WI)F		
	Completed Sub Area Na				
	Completed Document Ty Completed Date:	e: Preliminary En 09/10/2008	dangerment Assessment Report		

EDR ID Number Database(s) EPA ID Number

Comments:	DTSC approved the PEA with a Further Action determination
Completed Area Name:	PROJECT WIDE
Completed Sub Area Name:	Not reported
Completed Document Type:	Supplemental Site Investigation Report
Completed Date:	11/06/2008
Comments:	DTSC concurs with the SSI that No Further Action is required.
Future Area Name:	Not reported
Future Sub Area Name:	Not reported
Future Document Type:	Not reported
Future Due Date:	Not reported
Schedule Area Name:	Not reported
Schedule Sub Area Name:	Not reported
Schedule Document Type:	Not reported
Schedule Due Date:	Not reported
Schedule Revised Date:	Not reported
CH:	
Name:	PROPOSED ALESSANDRO ADMINISTRATION BLDG. EXPANSION - EAST PROP
Address:	ALESSANDRO BOULEVARD/CHARA STREET
City,State,Zip:	MORENO VALLEY, CA 92553
Facility ID:	60000944
Site Type:	School Investigation
Site Type Detail:	School
Site Mgmt. Req.:	NONE SPECIFIED
Acres:	5.1
National Priorities List:	NO
Cleanup Oversight Agencies:	SMBRP
Lead Agency:	SMBRP
Lead Agency Description:	DTSC - Site Cleanup Program
Project Manager:	Not reported
Supervisor:	Shahir Haddad
Division Branch:	Southern California Schools & Brownfields Outreach
Site Code:	404810
Assembly:	61
Senate:	31
Special Program Status:	Not reported
Status:	No Further Action
Status Date:	11/06/2008
Restricted Use:	NO
Funding:	School District
Latitude:	33.918
Longitude:	-117.2131
APN:	NONE SPECIFIED
Past Use:	AGRICULTURAL - ROW CROPS
	Chlordane, DDD, DDE, DDT, Endrin, Toxaphene
Potential COC:	
Confirmed COC:	30004-NO, 30023-NO, 30006-NO, 30007-NO, 30008-NO, 30010-NO
Potential Description:	SOIL
Alias Name:	Alternative High School
Alias Type:	Alternate Name
Alias Name:	404810
Alias Type:	Project Code (Site Code)
Alias Name:	60000944
Alias Type:	Envirostor ID Number

Mailing State:

Website:

Email:

Rural:

. Aluminium:

Mailing Zip Code:

Phone Number:

Operation Begin Date:

MAP FINDINGS

EDR ID Number EPA ID Number Database(s)

	PROPOSED ALESSANDRO ADM	INISTRATION BLDG. EXPANSION - EAST PR (Continued)		S109149568
	PROPOSED ALESSANDRO ADM Completed Info: Completed Area Name: Completed Sub Area Name: Completed Document Type: Completed Date: Completed Area Name: Completed Sub Area Name: Completed Date: Completed Area Name: Completed Sub Area Name: Completed Sub Area Name: Completed Sub Area Name: Completed Document Type:	INISTRATION BLDG. EXPANSION - EAST PR (Continued) PROJECT WIDE Not reported Environmental Oversight Agreement 08/18/2008 Signed agreement sent (FedEx) to District. PROJECT WIDE Not reported Cost Recovery Closeout Memo 11/13/2008 Not reported PROJECT WIDE Not reported PROJECT WIDE Not reported Preliminary Endangerment Assessment Report		S109149568
	Completed Date: Comments: Completed Area Name: Completed Sub Area Name: Completed Document Type: Completed Date: Comments: Future Area Name: Future Sub Area Name: Future Sub Area Name: Future Document Type: Future Due Date:	09/10/2008 DTSC approved the PEA with a Further Action determination PROJECT WIDE Not reported Supplemental Site Investigation Report 11/06/2008 DTSC concurs with the SSI that No Further Action is required. Not reported Not reported Not reported Not reported Not reported		
35 WSW 1/4-1/2	Schedule Area Name: Schedule Sub Area Name: Schedule Document Type: Schedule Due Date: Schedule Revised Date: ECOGEN RECYCLING CENTER # 24875 ALESSANDRO BLVD MORENO VALLEY, CA 92553	Not reported Not reported Not reported Not reported Not reported	SWRCY	S118822777 N/A
0.399 mi. 2105 ft. Relative: Higher Actual: 1572 ft.	SWRCY: Name: Address: City,State,Zip: Reg Id: Cert Id: Mailing Address: Mailing City: Mailing State:	ECOGEN RECYCLING CENTER #4 24875 ALESSANDRO BLVD MORENO VALLEY, CA 92553 247933 RC247933.001 PO Box 345 Moreno Valley CA		

Not reported

Not reported (951) 655-0348

08/18/2016

CA

Ν

Y

92556

Map ID		MAP FINDINGS	
Direction Distance Elevation	Site	Latabase(s)	EDR ID Number EPA ID Number
	ECOGEN RECYCLING CEN	ITER #4 (Continued)	S118822777
			0110022111
	Glass: Plastic:	Y Y	
	Bimetal:	Ý	
	Hours of Operation:	Mon - Sat 9:00 am - 4:30 pm, Closed 12:30-1:30; Sun 9:00 am - 1:0	00 pm,
	Orașe în stina ID	Closed 11:30-12:00	
	Organization ID: Organization Name:	148359 Ecogen Recycling Center	
	organization Name.		
36 WNW 1/4-1/2 0.455 mi. 2401 ft.	BAY AVENUE ELEMENTAR 24801 BAY AVENUE MORENO VALLEY, CA 925	SCH	S105628794 N/A
Relative:	ENVIROSTOR:		
Higher	Name:	BAY AVENUE ELEMENTARY SCHOOL	
Actual:	Address:	24801 BAY AVENUE	
1583 ft.	City,State,Zip:	MORENO VALLEY, CA 92553	
	Facility ID: Status:	33820010 No Further Action	
	Status Date:	08/19/2003	
	Site Code:	404308	
	Site Type:	School Investigation	
	Site Type Detailed:	School	
	Acres: NPL:	8 NO	
	Regulatory Agencies:	DTSC	
	Lead Agency:	DTSC	
	Program Manager:	Not reported	
	Supervisor: Division Branch:	Javier Hinojosa Southern California Schools & Brownfields Outreach	
	Assembly:	61	
	Senate:	31	
	Special Program:	Not reported	
	Restricted Use:		
	Site Mgmt Req: Funding:	NONE SPECIFIED School District	
	Latitude:	33.92047	
	Longitude:	-117.2295	
	APN:		
	Past Use: Potential COC:	* EDUCATIONAL SERVICES, AGRICULTURAL - ROW CROPS DDD DDE DDT	
	Confirmed COC:	30006-NO 30007-NO 30008-NO	
	Potential Description:	SOIL	
	Alias Name:	AKA: RAMONA ELEM SCHOOL	
	Alias Type:		
	Alias Name: Alias Type:	BAY AVENUE ELEMENTARY SCHOOL Alternate Name	
	Alias Name:	MORENO VALLEY UNIFIED SCHOOL DISTRICT	
	Alias Type:	Alternate Name	
	Alias Name:	MORENO VALLEY USD-BAY AVENUE ELEM SCHOOL	
	Alias Type:	Alternate Name	
	Alias Name: Alias Type:	404308 Project Code (Site Code)	
	Alias Name:	33820010	
	Alias Type:	Envirostor ID Number	
	Completed Info:		

Completed Info:

Database(s)

EDR ID Number EPA ID Number

BAY AVENUE ELEMENTAR (Continued)

AI	AVENUE ELEMENTAR (CO	itinued)
	Completed Area Name:	PROJECT WIDE
	Completed Sub Area Name:	Not reported
	Completed Document Type:	Environmental Oversight Agreement
	Completed Document Type.	01/31/2002
	•	
	Comments:	Not reported
	Completed Area Name:	PROJECT WIDE
	Completed Sub Area Name:	Not reported
	Completed Document Type:	Site Inspections/Visit (Non LUR)
	Completed Date:	03/14/2002
	Comments:	Not reported
	Completed Area Name:	PROJECT WIDE
	Completed Sub Area Name:	Not reported
	Completed Document Type:	Cost Recovery Closeout Memo
	Completed Document Type.	09/08/2003
	Comments:	Not reported
	Completed Area Name:	PROJECT WIDE
	Completed Sub Area Name:	Not reported
	Completed Document Type:	Preliminary Endangerment Assessment Report
	Completed Date:	08/19/2003
	Comments:	Not reported
	Completed Area Name:	PROJECT WIDE
	•	
	Completed Sub Area Name:	Not reported
	Completed Document Type:	Technical Report
	Completed Date:	05/10/2002
	Comments:	Not reported
	Completed Area Name:	PROJECT WIDE
	Completed Sub Area Name:	Not reported
	Completed Document Type:	* Workplan
	Completed Date:	12/24/2002
	Comments:	Not reported
	Future Area Name:	Not reported
	Future Sub Area Name:	Not reported
	Future Document Type:	Not reported
	Future Due Date:	Not reported
	Schedule Area Name:	Not reported
	Schedule Sub Area Name:	Not reported
	Schedule Document Type:	Not reported
	Schedule Due Date:	Not reported
	Schedule Revised Date:	Not reported
S	CH:	
	Name:	BAY AVENUE ELEMENTARY SCHOOL
	Address:	24801 BAY AVENUE
	City,State,Zip:	MORENO VALLEY, CA 92553
	Facility ID:	33820010
	Site Type:	School Investigation
	Site Type Detail:	School
		NONE SPECIFIED
	Site Mgmt. Req.: Acres:	8
		u

8

NO

Acres:

National Priorities List:

Database(s)

EDR ID Number EPA ID Number

BAY AVENUE ELEMENTAR (Continued)

SAY AVENUE ELEMENTAR (Co	ontinued)
Cleanup Oversight Agencies	s: DTSC
Lead Agency:	DTSC
Lead Agency Description:	* DTSC
Project Manager:	Not reported
Supervisor:	Javier Hinojosa
Division Branch:	Southern California Schools & Brownfields Outreach
Site Code:	404308
Assembly:	61
Senate:	31
Special Program Status:	Not reported
Status:	No Further Action
Status Date:	08/19/2003
Restricted Use:	NO
Funding:	School District
Latitude:	33.92047
Longitude:	-117.2295
APN:	NONE SPECIFIED
Past Use:	* EDUCATIONAL SERVICES, AGRICULTURAL - ROW CROPS
Potential COC:	DDD, DDE, DDT
	30006-NO, 30007-NO, 30008-NO
Confirmed COC:	
Potential Description: Alias Name:	SOIL AKA: RAMONA ELEM SCHOOL
Alias Type:	AKA. KAMONA ELEM SCHOOL Alternate Name
Alias Type. Alias Name:	BAY AVENUE ELEMENTARY SCHOOL
Alias Type:	Alternate Name
Alias Name:	MORENO VALLEY UNIFIED SCHOOL DISTRICT
Alias Type:	Alternate Name
Alias Name:	MORENO VALLEY USD-BAY AVENUE ELEM SCHOOL
Alias Type:	Alternate Name
Alias Name:	404308
Alias Type:	Project Code (Site Code)
Alias Name:	33820010
Alias Type:	Envirostor ID Number
Allas Type.	
Completed Info:	
Completed Area Name:	PROJECT WIDE
Completed Sub Area Name	Not reported
Completed Document Type:	Environmental Oversight Agreement
Completed Date:	01/31/2002
Comments:	Not reported
Completed Area Name:	PROJECT WIDE
Completed Sub Area Name	
Completed Document Type:	
Completed Date:	03/14/2002
Comments:	Not reported
Completed Area Name:	PROJECT WIDE
Completed Sub Area Name	
Completed Document Type:	
Completed Date:	09/08/2003
Comments:	Not reported
Completed Area Name:	PROJECT WIDE
Completed Sub Area Name	
Completed Document Type:	Preliminary Endangerment Assessment Report 08/19/2003
Completed Date:	
Comments:	Not reported

Status:

Status Date: Site Code:

Site Type Detailed:

Site Type:

BAY AVENUE ELEMENTAR (Continued)

Completed Area Name:

MAP FINDINGS

PROJECT WIDE

Database(s)

EDR ID Number EPA ID Number

	Completed Sub Area Name: Completed Document Type: Completed Date: Comments: Completed Area Name:	Technical Report 05/10/2002 Not reported PROJECT WIDE		
	Completed Sub Area Name: Completed Document Type: Completed Date:	* Workplan 12/24/2002		
	Comments:	Not reported		
	Future Area Name: Future Sub Area Name: Future Document Type: Future Due Date: Schedule Area Name: Schedule Sub Area Name: Schedule Document Type: Schedule Due Date:	Not reported Not reported Not reported Not reported Not reported Not reported Not reported Not reported		
	Schedule Revised Date:	Not reported		
	CERS: Name: Address: City,State,Zip: Site ID: CERS ID: CERS Description: Affiliation: Affiliation Type Desc: Entity Name: Entity Title: Affiliation Address: Affiliation Address: Affiliation City: Affiliation State: Affiliation Country: Affiliation Zip: Affiliation Phone:	BAY AVENUE ELEMENTAR 24801 BAY AVENUE MORENO VALLEY, CA 92553 334969 33820010 School Investigation Supervisor JAVIER HINOJOSA Not reported Not reported Not reported Not reported Not reported Not reported Not reported Not reported Not reported		
37 SSW 1/2-1 0.869 mi. 4587 ft.	CHAPARRAL ELEMENTARY SC 24850 DELPHINIUM AVENUE MORENO VALLEY, CA 92553	CHOOL	ENVIROSTOR SCH	S118756708 N/A
Relative:	ENVIROSTOR:			
Lower Actual:		HAPARRAL ELEMENTARY SCHOOL 1850 DELPHINIUM AVENUE		
1549 ft.	City,State,Zip: M Facility ID: 33	ORENO VALLEY, CA 92553 3010055		

No Action Required 03/28/2002

School Investigation

404309

School

Database(s)

EDR ID Number EPA ID Number

CHAPARRAL ELEMENTARY SCHOOL (Continued)

Acres: 9 NO NPL: SMBRP **Regulatory Agencies:** SMBRP Lead Agency: Program Manager: Not reported Supervisor: Mark Malinowski **Division Branch:** Southern California Schools & Brownfields Outreach Assembly: 61 Senate: 31 Special Program: Not reported Restricted Use: NO NONE SPECIFIED Site Mgmt Req: Funding: School District Latitude: 33.90708 Longitude: -117.23 APN: NONE SPECIFIED Past Use: AGRICULTURAL - ROW CROPS NONE SPECIFIED No Contaminants found Potential COC: Confirmed COC: NONE SPECIFIED Potential Description: NMA Alias Name: CHAPARRAL ELEMENTARY SCHOOL Alias Type: Alternate Name Alias Name: MORENO VALLEY UNIFIED SCHOOL DISTRICT Alias Type: Alternate Name MORENO VALLEY USD-CHAPARREL ELEM SCHOOL Alias Name: Alias Type: Alternate Name Alias Name: 404309 Alias Type: Project Code (Site Code) Alias Name: 33010055 **Envirostor ID Number** Alias Type: Completed Info: Completed Area Name: PROJECT WIDE Completed Sub Area Name: Not reported Completed Document Type: Site Inspections/Visit (Non LUR) Completed Date: 03/14/2002 Comments: Not reported Completed Area Name: PROJECT WIDE Completed Sub Area Name: Not reported Completed Document Type: Environmental Oversight Agreement Completed Date: 01/31/2002 Comments: Not reported Completed Area Name: PROJECT WIDE Completed Sub Area Name: Not reported Completed Document Type: Cost Recovery Closeout Memo Completed Date: 05/16/2002 Comments: Not reported Completed Area Name: PROJECT WIDE Completed Sub Area Name: Not reported Completed Document Type: Phase 1 Completed Date: 03/28/2002 Comments: Not reported Future Area Name: Not reported Future Sub Area Name: Not reported

Database(s)

EDR ID Number EPA ID Number

CHAPARRAL ELEMENTARY SCHOOL (Continued)

Future Document Type:	Not reported
Future Due Date:	Not reported
Schedule Area Name:	Not reported
Schedule Sub Area Name:	Not reported
Schedule Document Type:	Not reported
Schedule Due Date:	Not reported
Schedule Revised Date:	Not reported

SCH:

Name:	CHAPARRAL ELEMENTARY SCHOOL
Address:	24850 DELPHINIUM AVENUE
City,State,Zip:	MORENO VALLEY, CA 92553
Facility ID:	33010055
Site Type:	School Investigation
Site Type Detail:	School
Site Mgmt. Req.:	NONE SPECIFIED
Acres:	9
National Priorities List:	NO
Cleanup Oversight Agencies:	-
, , ,	SMBRP
Lead Agency:	
Lead Agency Description:	DTSC - Site Cleanup Program
Project Manager:	Not reported
Supervisor:	Mark Malinowski
Division Branch:	Southern California Schools & Brownfields Outreach
Site Code:	404309
Assembly:	61
Senate:	31
Special Program Status:	Not reported
Status:	No Action Required
Status Date:	03/28/2002
Restricted Use:	NO
Funding:	School District
Latitude:	33.90708
Longitude:	-117.23
APN:	NONE SPECIFIED
Past Use:	AGRICULTURAL - ROW CROPS
Potential COC:	NONE SPECIFIED, No Contaminants found
Confirmed COC:	NONE SPECIFIED
Potential Description:	NMA
Alias Name:	CHAPARRAL ELEMENTARY SCHOOL
Alias Type:	Alternate Name
Alias Name:	MORENO VALLEY UNIFIED SCHOOL DISTRICT
Alias Type:	Alternate Name
Alias Name:	MORENO VALLEY USD-CHAPARREL ELEM SCHOOL
Alias Type:	Alternate Name
Alias Name:	404309
Alias Type:	Project Code (Site Code)
Alias Name:	33010055
	Envirostor ID Number
Alias Type:	
Completed Info:	
Completed Area Name:	PROJECT WIDE
Completed Sub Area Name:	Not reported
Completed Document Type:	Site Inspections/Visit (Non LUR)
Completed Date:	03/14/2002
Comments:	Not reported
	· · · · · · · · · · · · · · · · · · ·

Database(s)

EDR ID Number EPA ID Number

CHAPARRAL ELEMENTARY SCHOOL (Continued)

Completed Area Name: Completed Sub Area Name: Completed Document Type: Completed Date: Comments:	PROJECT WIDE Not reported Environmental Oversight Agreement 01/31/2002 Not reported
Completed Area Name: Completed Sub Area Name: Completed Document Type: Completed Date: Comments:	PROJECT WIDE Not reported Cost Recovery Closeout Memo 05/16/2002 Not reported
Completed Area Name: Completed Sub Area Name: Completed Document Type: Completed Date: Comments:	PROJECT WIDE Not reported Phase 1 03/28/2002 Not reported
Future Area Name: Future Sub Area Name: Future Document Type: Future Due Date: Schedule Area Name: Schedule Sub Area Name: Schedule Document Type: Schedule Due Date: Schedule Revised Date:	Not reported Not reported Not reported Not reported Not reported Not reported Not reported Not reported Not reported

38PROPOSED ALTERNATIVE SCHOOL SITESWSEC CACTUS AVENUE AND INDIAN STREET1/2-1MORENO VALLEY, CA 92553

0.897 mi. 4738 ft.

Relative: ENVIROSTOR: Lower Name: PROPOSED ALTERNATIVE SCHOOL SITE Address: SEC CACTUS AVENUE AND INDIAN STREET Actual: MORENO VALLEY, CA 92553 City,State,Zip: 1553 ft. Facility ID: 60000563 Status: No Further Action Status Date: 12/04/2007 Site Code: 404735 School Investigation Site Type: Site Type Detailed: School Acres: 8.19 NPL: NO SMBRP **Regulatory Agencies:** SMBRP Lead Agency: Program Manager: Aslam Shareef Supervisor: Shahir Haddad Division Branch: Southern California Schools & Brownfields Outreach Assembly: 61 Senate: 31 Special Program: Not reported Restricted Use: NO NONE SPECIFIED Site Mgmt Req: School District Funding: 33.9094 Latitude:

S118756708

ENVIROSTOR S108407566 SCH N/A

EDR ID Number Database(s) EPA ID Number

PROPOSED ALTERNATIVE	сно	DOL SITE (Continued)	S108407566
Longitude:	-117	7.2342	
APN:	NON	NE SPECIFIED	
Past Use:		RICULTURAL - ROW CROPS, ENGINE TESTING/REPAIR, EQUIPMENT PAIR, MACHINE SHOP	/INSTRUMENT
Potential COC:		enic Benzene Chlordane DDD DDE DDT Lead TPH-diesel TPH-gas I-JET FUEL TPH-MOTOR OIL Cobalt Nickel Toluene Xylenes	
Confirmed COC:	305 300	50-NO 30024-NO 30025-NO 30154-NO 30407-NO 30001-NO 30003-NO 04-NO 30006-NO 30007-NO 30008-NO 30013-NO 3002501-NO 3002502	-NO
Detected December		93-NO	
Potential Description:	SOI	L, SV	
Alias Name:		404735	
Alias Type:		Project Code (Site Code)	
Alias Name:		60000563	
Alias Type:		Envirostor ID Number	
Completed Info:			
Completed Area Name:		PROJECT WIDE	
Completed Sub Area Na	ame:	Not reported	
Completed Document T	ype:	Cost Recovery Closeout Memo	
Completed Date:		12/04/2007	
Comments:		Project close out Cost Recovery Unit Memorandum .	
Completed Area Name:		PROJECT WIDE	
Completed Sub Area Na	ame:	Not reported	
Completed Document T	ype:	Environmental Oversight Agreement	
Completed Date:		03/15/2007	
Comments:		Signed Agreement sent (FedEx) to District.	
Completed Area Name:		PROJECT WIDE	
Completed Sub Area Na		Not reported	
Completed Document T	ype:	Preliminary Endangerment Assessment Workplan	
Completed Date:		06/21/2007	
Comments:		PEA Workplan approval sent to the district on June 21, 2007	
Completed Area Name:		PROJECT WIDE	
Completed Sub Area Na	ame:	Not reported	
Completed Document T	ype:	Phase 1	
Completed Date:		03/08/2007	
Comments:		Received Phase I report as background information for upcoming PEA.	
Completed Area Name:		PROJECT WIDE	
Completed Sub Area Na	ame:	Not reported	
Completed Document T	ype:	Preliminary Endangerment Assessment Report	
Completed Date:		12/04/2007	
Comments:		PEA approval sent to the RP	
Future Area Name:		Not reported	
Future Sub Area Name:		Not reported	
Future Document Type:		Not reported	
Future Due Date:		Not reported	
Schedule Area Name:		Not reported	
Schedule Sub Area Nar	ne:	Not reported	
Schedule Document Ty	pe:	Not reported	
Schedule Due Date:	-	Not reported	
Schedule Revised Date	:	Not reported	

EDR ID Number Database(s) EPA ID Number

PROPOSED ALTERNATIVE SCHOOL SITE (Continued)

NOI OSED ALIENNATIVE SCIN	
Name:	PROPOSED ALTERNATIVE SCHOOL SITE
Address:	SEC CACTUS AVENUE AND INDIAN STREET
City,State,Zip:	
	MORENO VALLEY, CA 92553
Facility ID:	60000563
Site Type:	School Investigation
Site Type Detail:	School
Site Mgmt. Req.:	NONE SPECIFIED
Acres:	8.19
National Priorities List:	NO
Cleanup Oversight Agencies:	SMBRP
Lead Agency:	SMBRP
Lead Agency Description:	DTSC - Site Cleanup Program
Project Manager:	Aslam Shareef
	Shahir Haddad
Supervisor:	
Division Branch:	Southern California Schools & Brownfields Outreach
Site Code:	404735
Assembly:	61
Senate:	31
Special Program Status:	Not reported
Status:	No Further Action
Status Date:	12/04/2007
Restricted Use:	NO
Funding:	School District
Latitude:	33.9094
	-117.2342
APN:	
Past Use:	AGRICULTURAL - ROW CROPS, ENGINE TESTING/REPAIR, EQUIPMENT/INSTRUMENT
	REPAIR, MACHINE SHOP
Potential COC:	Arsenic, Benzene, Chlordane, DDD, DDE, DDT, Lead, TPH-diesel,
	TPH-gas, TPH-JET FUEL, TPH-MOTOR OIL, Cobalt, Nickel, Toluene, Xylenes
	Not reported
Confirmed COC:	30550-NO, 30024-NO, 30025-NO, 30154-NO, 30407-NO, 30001-NO,
	30003-NO, 30004-NO, 30006-NO, 30007-NO, 30008-NO, 30013-NO,
	3002501-NO, 3002502-NO, 30593-NO
Potential Description:	SOIL, SV
Alias Name:	404735
Alias Type:	Project Code (Site Code)
Alias Name:	60000563
Alias Type:	Envirostor ID Number
Completed Info:	
Completed Area Name:	PROJECT WIDE
Completed Sub Area Name:	Not reported
Completed Document Type:	Cost Recovery Closeout Memo
1 71	12/04/2007
Completed Date:	
Comments:	Project close out Cost Recovery Unit Memorandum .
Completed Area Name:	PROJECT WIDE
Completed Sub Area Name:	Not reported
Completed Document Type:	Environmental Oversight Agreement
Completed Date:	03/15/2007
Comments:	Signed Agreement sent (FedEx) to District.
Completed Area Name:	PROJECT WIDE
Completed Sub Area Name:	Not reported
Completed Document Type:	Preliminary Endangerment Assessment Workplan
Completed Date:	06/21/2007
Comments:	PEA Workplan approval sent to the district on June 21, 2007
Sommonto.	- Extremplan approval contro the district on sund 21, 2007

39

SW 1/2-1 0.915 mi. 4829 ft. Relative: Lower Actual: 1549 ft. MAP FINDINGS

Database(s)

EDR ID Number EPA ID Number

PROPOSED ALTERNATIVE SCHOOL SITE (Continued) S10840/566				
Completed Area Nan	ne.	PROJECT WIDE		
Completed Sub Area		Not reported		
Completed Document Type:		•		
Completed Document	it type.	03/08/2007		
Comments:				
Completed Area Name: Completed Sub Area Name: Completed Document Type:		Received Phase I report as background information for up	Coming PEA.	
		PROJECT WIDE		
		Not reported		
		Preliminary Endangerment Assessment Report		
Completed Date:		12/04/2007		
Comments:		PEA approval sent to the RP		
Future Area Name:		Not reported		
Future Sub Area Nar	ne:	Not reported		
Future Document Ty	be:	Not reported		
Future Due Date:		Not reported		
Schedule Area Name	e:	Not reported		
Schedule Sub Area N	lame:	Not reported		
Schedule Document	Type:	Not reported		
Schedule Due Date:		Not reported		
Schedule Revised Da	ate:	Not reported		
BADGER SPRINGS MIDD		OOL EXPANSION	ENVIROSTOR	S105089230
24750 DELPHINIUM AVE			SCH	N/A
MORENO VALLEY, CA 9	2553		NPDES CERS	
ENVIROSTOR:				
Name:	BA	DGER SPRINGS MIDDLE SCHOOL EXPANSION		
Address:	247	750 DELPHINIUM AVENUE		
City,State,Zip:	MO	RENO VALLEY, CA 92553		
Facility ID:	600	000826		
Status:	No	Further Action		
Status Date:	06/	24/2008		
Site Code:	00/.			
		778		
	404			
Site Type:	404 Scł	nool Investigation		
Site Type: Site Type Detailed:	404 Sch Sch	nool Investigation nool		
Site Type:	404 Sch Sch 0.2	nool Investigation nool 1		
Site Type: Site Type Detailed: Acres: NPL:	404 Sch Sch 0.2 NO	nool Investigation nool 1		
Site Type: Site Type Detailed: Acres: NPL: Regulatory Agencies	404 Sch 0.2 NO : SM	nool Investigation nool 1 BRP		
Site Type: Site Type Detailed: Acres: NPL: Regulatory Agencies Lead Agency:	404 Sch 0.2 NO : SM SM	nool Investigation nool 1 BRP BRP		
Site Type: Site Type Detailed: Acres: NPL: Regulatory Agencies Lead Agency: Program Manager:	404 Sch 0.2 NO : SM SM Not	nool Investigation nool 1 BRP BRP reported		
Site Type: Site Type Detailed: Acres: NPL: Regulatory Agencies Lead Agency: Program Manager: Supervisor:	404 Sch Sch 0.2 NO SM SM Not Sha	nool Investigation nool 1 BRP BRP reported ahir Haddad		
Site Type: Site Type Detailed: Acres: NPL: Regulatory Agencies Lead Agency: Program Manager: Supervisor: Division Branch:	404 Sch Sch 0.2 NO SM SM Sha Sou	nool Investigation nool 1 BRP BRP reported		
Site Type: Site Type Detailed: Acres: NPL: Regulatory Agencies Lead Agency: Program Manager: Supervisor: Division Branch: Assembly:	404 Sch 0.2 NO SM SM SM SM Sha Sou 61	nool Investigation nool 1 BRP BRP reported ahir Haddad		
Site Type: Site Type Detailed: Acres: NPL: Regulatory Agencies Lead Agency: Program Manager: Supervisor: Division Branch: Assembly: Senate:	404 Sch O.2 NO SM SM SM SM Sha Sou 61 31	nool Investigation nool 1 BRP BRP reported ahir Haddad uthern California Schools & Brownfields Outreach		
Site Type: Site Type Detailed: Acres: NPL: Regulatory Agencies Lead Agency: Program Manager: Supervisor: Division Branch: Assembly:	404 Scr Scr 0.2 NO SM SM SM Sha Sou 61 31 Not	nool Investigation nool 1 BRP BRP a reported ahir Haddad uthern California Schools & Brownfields Outreach		
Site Type: Site Type Detailed: Acres: NPL: Regulatory Agencies Lead Agency: Program Manager: Supervisor: Division Branch: Assembly: Senate: Special Program: Restricted Use:	404 Scr Scr 0.2 NO SM SM Sou 61 31 Not NO	nool Investigation nool 1 BRP BRP reported ahir Haddad uthern California Schools & Brownfields Outreach		
Site Type: Site Type Detailed: Acres: NPL: Regulatory Agencies Lead Agency: Program Manager: Supervisor: Division Branch: Assembly: Senate: Special Program: Restricted Use: Site Mgmt Req:	404 Scr Scr NO SM SM SM Sou 61 31 Not NO NO	nool Investigation nool 1 BRP BRP reported ahir Haddad uthern California Schools & Brownfields Outreach reported NE SPECIFIED		
Site Type: Site Type Detailed: Acres: NPL: Regulatory Agencies Lead Agency: Program Manager: Supervisor: Division Branch: Assembly: Senate: Special Program: Restricted Use: Site Mgmt Req: Funding:	404 Scr Scr 0.2 NO SM SM Sou 61 31 Not NO NO Scr	nool Investigation nool 1 BRP BRP creported ahir Haddad uthern California Schools & Brownfields Outreach creported NE SPECIFIED nool District		
Site Type: Site Type Detailed: Acres: NPL: Regulatory Agencies Lead Agency: Program Manager: Supervisor: Division Branch: Assembly: Senate: Special Program: Restricted Use: Site Mgmt Req: Funding: Latitude:	404 Sct Sct NO SM SM SM SM SM SM SM SM SM SM SM SM SM	nool Investigation nool 1 BRP BRP reported ahir Haddad uthern California Schools & Brownfields Outreach reported NE SPECIFIED nool District 90760		
Site Type: Site Type Detailed: Acres: NPL: Regulatory Agencies Lead Agency: Program Manager: Supervisor: Division Branch: Assembly: Senate: Special Program: Restricted Use: Site Mgmt Req: Funding: Latitude: Longitude:	404 Sct Sct NO SM SM SM Sou 61 31 Not NO Sct 33. -11	nool Investigation nool 1 BRP BRP reported ahir Haddad uthern California Schools & Brownfields Outreach reported NE SPECIFIED nool District 90760 7.2324		
Site Type: Site Type Detailed: Acres: NPL: Regulatory Agencies Lead Agency: Program Manager: Supervisor: Division Branch: Assembly: Senate: Special Program: Restricted Use: Site Mgmt Req: Funding: Latitude: Longitude: APN:	404 Sct Sct NO SM SM SM SM SM SM SM SM SM SM SM SM SM	nool Investigation nool 1 BRP BRP c reported ahir Haddad uthern California Schools & Brownfields Outreach c reported NE SPECIFIED nool District 90760 7.2324 NE SPECIFIED		
Site Type: Site Type Detailed: Acres: NPL: Regulatory Agencies Lead Agency: Program Manager: Supervisor: Division Branch: Assembly: Senate: Special Program: Restricted Use: Site Mgmt Req: Funding: Latitude: Longitude: APN: Past Use:	404 Sct Sct 0.2 NO SM SM SM SM SM SM SM SM SM SM SM SM SM	nool Investigation nool 1 BRP BRP reported ahir Haddad uthern California Schools & Brownfields Outreach reported NE SPECIFIED nool District 90760 7.2324 NE SPECIFIED RICULTURAL - ROW CROPS, SCHOOL - ELEMENTARY	Chlordane DDD	
Site Type: Site Type Detailed: Acres: NPL: Regulatory Agencies Lead Agency: Program Manager: Supervisor: Division Branch: Assembly: Senate: Special Program: Restricted Use: Site Mgmt Req: Funding: Latitude: Longitude: APN:	404 Sct Sct 0.2 NO SM SM SM SM SM SM SM SM SM SM SM SM SM	nool Investigation nool 1 BRP BRP c reported ahir Haddad uthern California Schools & Brownfields Outreach c reported NE SPECIFIED nool District 90760 7.2324 NE SPECIFIED RICULTURAL - ROW CROPS, SCHOOL - ELEMENTARY enic Chlordane DDD DDE DDT Endrin Toxaphene Arsenic	Chlordane DDD	
Site Type: Site Type Detailed: Acres: NPL: Regulatory Agencies Lead Agency: Program Manager: Supervisor: Division Branch: Assembly: Senate: Special Program: Restricted Use: Site Mgmt Req: Funding: Latitude: Longitude: APN: Past Use:	404 Scr Scr NO SC SM SM SM SM SM SM SM SM SM SM SM SM SM	nool Investigation nool 1 BRP BRP reported ahir Haddad uthern California Schools & Brownfields Outreach reported NE SPECIFIED nool District 90760 7.2324 NE SPECIFIED RICULTURAL - ROW CROPS, SCHOOL - ELEMENTARY	Chlordane DDD	

Project Manager:

EDR ID Number Database(s) EPA ID Number

•	L, SOIL
Alias Name:	404778
Alias Type: Alias Name:	Project Code (Site Code) 60000826
Alias Type:	Envirostor ID Number
	Envirosion in Indilinder
Completed Info:	
Completed Area Name:	PROJECT WIDE
Completed Sub Area Name:	Not reported
Completed Document Type:	Environmental Oversight Agreement
Completed Date: Comments:	03/04/2008 Agreement signed by Branch Chief, Sharon Fair . Copy sent to Distr
Comments.	Not reported
Completed Area Name:	PROJECT WIDE
Completed Sub Area Name:	Not reported
Completed Document Type:	Cost Recovery Closeout Memo
Completed Date:	06/27/2008
Comments:	Not reported
Completed Area Name:	PROJECT WIDE
Completed Sub Area Name:	Not reported
Completed Document Type:	Preliminary Endangerment Assessment Workplan
Completed Date:	03/20/2008
Comments:	DTSC concurred with the proposed sampling approach.
Completed Area Name:	PROJECT WIDE
Completed Sub Area Name:	Not reported
Completed Document Type:	Preliminary Endangerment Assessment Report
Completed Date:	06/24/2008
Comments:	PEA Report approved with No Further Action determination.
Future Area Name:	Not reported
Future Sub Area Name:	Not reported
Future Document Type:	Not reported
Future Due Date:	Not reported
Schedule Area Name:	Not reported
Schedule Sub Area Name:	Not reported
Schedule Document Type:	Not reported
Schedule Due Date:	Not reported
Schedule Revised Date:	Not reported
SCH:	
Name:	BADGER SPRINGS MIDDLE SCHOOL EXPANSION
Address:	24750 DELPHINIUM AVENUE
City,State,Zip:	MORENO VALLEY, CA 92553
Facility ID:	60000826
Site Type:	School Investigation
Site Type Detail:	School
Site Mgmt. Req.:	NONE SPECIFIED
Acres:	0.21
National Priorities List:	NO
Cleanup Oversight Agencies:	SMBRP
Lead Agency:	SMBRP
Lead Agency Description:	DTSC - Site Cleanup Program
Project Manager	Not reported

Not reported

Database(s)

EDR ID Number EPA ID Number

Supervisor:	Shahir Haddad
Division Branch:	Southern California Schools & Brownfields Outreach
Site Code:	404778
Assembly:	61
Senate:	31
Special Program Status:	Not reported
Status:	No Further Action
Status Date:	06/24/2008
Restricted Use:	NO
Funding:	School District
Latitude:	33.90760
Longitude:	-117.2324
APN:	NONE SPECIFIED
Past Use:	AGRICULTURAL - ROW CROPS, SCHOOL - ELEMENTARY
Potential COC:	Arsenic, Chlordane, DDD, DDE, DDT, Endrin, Toxaphene, Arseni Chlordane, DDD, DDE, DDT, Toxaphene
NPDES:	
Name:	BADGER SPRINGS MIDDLE SCHOOL
Address:	24750 DELPHINIUM AVE
City,State,Zip:	MORENO VALLEY, CA 92553
Facility Status:	Not reported
NPDES Number:	Not reported
Region:	Not reported
Agency Number:	Not reported
Regulatory Measure ID: Place ID:	Not reported
Order Number:	Not reported
WDID:	Not reported 8 33W002351
Regulatory Measure Type:	Construction
Program Type:	Not reported
Adoption Date Of Regulatory	•
Effective Date Of Regulatory	
Termination Date Of Regulate	
Expiration Date Of Regulator	
Discharge Address:	Not reported
Discharge Name:	Not reported
Discharge City:	Not reported
Discharge State:	Not reported
Discharge Zip:	Not reported
Status:	Expired
Status Date:	09/15/2015
Operator Name:	Moreno Valley Unified School District
Operator Address:	25634 Alessandro Boulevard
Operator City:	Moreno Valley
Operator State:	California
Operator Zip:	92553
CERS:	
Name:	BADGER SPRINGS MIDDL
Address:	24750 DELPHINIUM AVENUE
City,State,Zip:	MORENO VALLEY, CA 92553
Site ID:	334878
CERS ID:	60000826
CERS Description:	School Investigation
Affiliation:	
Affiliation Type Desc:	

EDR ID Number Database(s) EPA ID Number

BADGER SPRINGS MIDDLE SCHOOL EXPANSION (Continued)

Entity Name:	SHAHIR HADDAD
Entity Title:	Not reported
Affiliation Address:	Not reported
Affiliation City:	Not reported
Affiliation State:	Not reported
Affiliation Country:	Not reported
Affiliation Zip:	Not reported
Affiliation Phone:	Not reported

Count: 3 records.

ORPHAN SUMMARY

City	EDR ID	Site Name	Site Address	Zip	Database(s)
MORENO VALLEY MORENO VALLEY MORENO VALLEY	S107539427 S107528461 S125431918	ALESSANDRO PROPERTIES	MORENO BEACH DR 13962 MORENO ROAD 14044 OLD 215 FRONTAGE ROAD AN	92553 92553	CDL CDL ENVIROSTOR, VCP

To maintain currency of the following federal and state databases, EDR contacts the appropriate governmental agency on a monthly or quarterly basis, as required.

Number of Days to Update: Provides confirmation that EDR is reporting records that have been updated within 90 days from the date the government agency made the information available to the public.

STANDARD ENVIRONMENTAL RECORDS

Federal NPL site list

NPL: National Priority List

National Priorities List (Superfund). The NPL is a subset of CERCLIS and identifies over 1,200 sites for priority cleanup under the Superfund Program. NPL sites may encompass relatively large areas. As such, EDR provides polygon coverage for over 1,000 NPL site boundaries produced by EPA's Environmental Photographic Interpretation Center (EPIC) and regional EPA offices.

Date of Government Version: 04/27/2021 Date Data Arrived at EDR: 05/03/2021 Date Made Active in Reports: 05/19/2021 Number of Days to Update: 16 Source: EPA Telephone: N/A Last EDR Contact: 06/29/2021 Next Scheduled EDR Contact: 10/11/2021 Data Release Frequency: Quarterly

NPL Site Boundaries

Sources:

EPA's Environmental Photographic Interpretation Center (EPIC) Telephone: 202-564-7333

EPA Region 1 Telephone 617-918-1143

EPA Region 3 Telephone 215-814-5418

EPA Region 4 Telephone 404-562-8033

EPA Region 5 Telephone 312-886-6686

EPA Region 10 Telephone 206-553-8665 EPA Region 6 Telephone: 214-655-6659

EPA Region 7 Telephone: 913-551-7247

EPA Region 8 Telephone: 303-312-6774

EPA Region 9 Telephone: 415-947-4246

Proposed NPL: Proposed National Priority List Sites

A site that has been proposed for listing on the National Priorities List through the issuance of a proposed rule in the Federal Register. EPA then accepts public comments on the site, responds to the comments, and places on the NPL those sites that continue to meet the requirements for listing.

Date of Government Version: 04/27/2021 Date Data Arrived at EDR: 05/03/2021 Date Made Active in Reports: 05/19/2021 Number of Days to Update: 16 Source: EPA Telephone: N/A Last EDR Contact: 06/29/2021 Next Scheduled EDR Contact: 10/11/2021 Data Release Frequency: Quarterly

NPL LIENS: Federal Superfund Liens

Federal Superfund Liens. Under the authority granted the USEPA by CERCLA of 1980, the USEPA has the authority to file liens against real property in order to recover remedial action expenditures or when the property owner received notification of potential liability. USEPA compiles a listing of filed notices of Superfund Liens.

Date of Government Version: 10/15/1991 Date Data Arrived at EDR: 02/02/1994 Date Made Active in Reports: 03/30/1994 Number of Days to Update: 56 Source: EPA Telephone: 202-564-4267 Last EDR Contact: 08/15/2011 Next Scheduled EDR Contact: 11/28/2011 Data Release Frequency: No Update Planned

Federal Delisted NPL site list

Delisted NPL: National Priority List Deletions

The National Oil and Hazardous Substances Pollution Contingency Plan (NCP) establishes the criteria that the EPA uses to delete sites from the NPL. In accordance with 40 CFR 300.425.(e), sites may be deleted from the NPL where no further response is appropriate.

Date of Government Version: 04/27/2021 Date Data Arrived at EDR: 05/03/2021 Date Made Active in Reports: 05/19/2021 Number of Days to Update: 16 Source: EPA Telephone: N/A Last EDR Contact: 06/29/2021 Next Scheduled EDR Contact: 10/11/2021 Data Release Frequency: Quarterly

Federal CERCLIS list

FEDERAL FACILITY: Federal Facility Site Information listing

A listing of National Priority List (NPL) and Base Realignment and Closure (BRAC) sites found in the Comprehensive Environmental Response, Compensation and Liability Information System (CERCLIS) Database where EPA Federal Facilities Restoration and Reuse Office is involved in cleanup activities.

Date of Government Version: 02/22/2021 Date Data Arrived at EDR: 03/30/2021 Date Made Active in Reports: 06/17/2021 Number of Days to Update: 79 Source: Environmental Protection Agency Telephone: 703-603-8704 Last EDR Contact: 06/23/2021 Next Scheduled EDR Contact: 10/11/2021 Data Release Frequency: Varies

SEMS: Superfund Enterprise Management System

SEMS (Superfund Enterprise Management System) tracks hazardous waste sites, potentially hazardous waste sites, and remedial activities performed in support of EPA's Superfund Program across the United States. The list was formerly know as CERCLIS, renamed to SEMS by the EPA in 2015. The list contains data on potentially hazardous waste sites that have been reported to the USEPA by states, municipalities, private companies and private persons, pursuant to Section 103 of the Comprehensive Environmental Response, Compensation, and Liability Act (CERCLA). This dataset also contains sites which are either proposed to or on the National Priorities List (NPL) and the sites which are in the screening and assessment phase for possible inclusion on the NPL.

Date of Government Version: 04/27/2021 Date Data Arrived at EDR: 05/03/2021 Date Made Active in Reports: 05/19/2021 Number of Days to Update: 16 Source: EPA Telephone: 800-424-9346 Last EDR Contact: 06/29/2021 Next Scheduled EDR Contact: 07/26/2021 Data Release Frequency: Quarterly

Federal CERCLIS NFRAP site list

SEMS-ARCHIVE: Superfund Enterprise Management System Archive

SEMS-ARCHIVE (Superfund Enterprise Management System Archive) tracks sites that have no further interest under the Federal Superfund Program based on available information. The list was formerly known as the CERCLIS-NFRAP, renamed to SEMS ARCHIVE by the EPA in 2015. EPA may perform a minimal level of assessment work at a site while it is archived if site conditions change and/or new information becomes available. Archived sites have been removed and archived from the inventory of SEMS sites. Archived status indicates that, to the best of EPA's knowledge, assessment at a site has been completed and that EPA has determined no further steps will be taken to list the site on the National Priorities List (NPL), unless information indicates this decision was not appropriate or other considerations require a recommendation for listing at a later time. The decision does not necessarily mean that there is no hazard associated with a given site; it only means that. based upon available information, the location is not judged to be potential NPL site.

Date of Government Version: 04/27/2021 Date Data Arrived at EDR: 05/03/2021 Date Made Active in Reports: 05/19/2021 Number of Days to Update: 16 Source: EPA Telephone: 800-424-9346 Last EDR Contact: 06/29/2021 Next Scheduled EDR Contact: 07/26/2021 Data Release Frequency: Quarterly

Federal RCRA CORRACTS facilities list

CORRACTS: Corrective Action Report

CORRACTS identifies hazardous waste handlers with RCRA corrective action activity.

Date of Government Version: 03/22/2021	Source: EPA
Date Data Arrived at EDR: 03/23/2021	Telephone: 800-424-9346
Date Made Active in Reports: 05/19/2021	Last EDR Contact: 06/21/2021
Number of Days to Update: 57	Next Scheduled EDR Contact: 10/04/2021
	Data Release Frequency: Quarterly

Federal RCRA non-CORRACTS TSD facilities list

RCRA-TSDF: RCRA - Treatment, Storage and Disposal

RCRAInfo is EPA's comprehensive information system, providing access to data supporting the Resource Conservation and Recovery Act (RCRA) of 1976 and the Hazardous and Solid Waste Amendments (HSWA) of 1984. The database includes selective information on sites which generate, transport, store, treat and/or dispose of hazardous waste as defined by the Resource Conservation and Recovery Act (RCRA). Transporters are individuals or entities that move hazardous waste from the generator offsite to a facility that can recycle, treat, store, or dispose of the waste. TSDFs treat, store, or dispose of the waste.

Date of Government Version: 03/22/2021 Date Data Arrived at EDR: 03/23/2021 Date Made Active in Reports: 05/19/2021 Number of Days to Update: 57 Source: Environmental Protection Agency Telephone: (415) 495-8895 Last EDR Contact: 06/21/2021 Next Scheduled EDR Contact: 10/04/2021 Data Release Frequency: Quarterly

Federal RCRA generators list

RCRA-LQG: RCRA - Large Quantity Generators

RCRAInfo is EPA's comprehensive information system, providing access to data supporting the Resource Conservation and Recovery Act (RCRA) of 1976 and the Hazardous and Solid Waste Amendments (HSWA) of 1984. The database includes selective information on sites which generate, transport, store, treat and/or dispose of hazardous waste as defined by the Resource Conservation and Recovery Act (RCRA). Large quantity generators (LQGs) generate over 1,000 kilograms (kg) of hazardous waste, or over 1 kg of acutely hazardous waste per month.

Date of Government Version: 03/22/2021 Date Data Arrived at EDR: 03/23/2021 Date Made Active in Reports: 05/19/2021 Number of Days to Update: 57 Source: Environmental Protection Agency Telephone: (415) 495-8895 Last EDR Contact: 06/21/2021 Next Scheduled EDR Contact: 10/04/2021 Data Release Frequency: Quarterly

RCRA-SQG: RCRA - Small Quantity Generators

RCRAInfo is EPA's comprehensive information system, providing access to data supporting the Resource Conservation and Recovery Act (RCRA) of 1976 and the Hazardous and Solid Waste Amendments (HSWA) of 1984. The database includes selective information on sites which generate, transport, store, treat and/or dispose of hazardous waste as defined by the Resource Conservation and Recovery Act (RCRA). Small quantity generators (SQGs) generate between 100 kg and 1,000 kg of hazardous waste per month.

Date of Government Version: 03/22/2021 Date Data Arrived at EDR: 03/23/2021 Date Made Active in Reports: 05/19/2021 Number of Days to Update: 57 Source: Environmental Protection Agency Telephone: (415) 495-8895 Last EDR Contact: 06/21/2021 Next Scheduled EDR Contact: 10/04/2021 Data Release Frequency: Quarterly

RCRA-VSQG: RCRA - Very Small Quantity Generators (Formerly Conditionally Exempt Small Quantity Generators) RCRAInfo is EPA's comprehensive information system, providing access to data supporting the Resource Conservation and Recovery Act (RCRA) of 1976 and the Hazardous and Solid Waste Amendments (HSWA) of 1984. The database includes selective information on sites which generate, transport, store, treat and/or dispose of hazardous waste as defined by the Resource Conservation and Recovery Act (RCRA). Very small quantity generators (VSQGs) generate less than 100 kg of hazardous waste, or less than 1 kg of acutely hazardous waste per month.

Date of Government Version: 03/22/2021 Date Data Arrived at EDR: 03/23/2021 Date Made Active in Reports: 05/19/2021 Number of Days to Update: 57 Source: Environmental Protection Agency Telephone: (415) 495-8895 Last EDR Contact: 06/21/2021 Next Scheduled EDR Contact: 10/04/2021 Data Release Frequency: Quarterly

Federal institutional controls / engineering controls registries

LUCIS: Land Use Control Information System

LUCIS contains records of land use control information pertaining to the former Navy Base Realignment and Closure properties.

Date of Government Version: 02/09/2021Source: Department of the NavyDate Data Arrived at EDR: 02/11/2021Telephone: 843-820-7326Date Made Active in Reports: 03/22/2021Last EDR Contact: 05/05/2021Number of Days to Update: 39Next Scheduled EDR Contact: 08/23/2021Data Release Frequency: Varies

US ENG CONTROLS: Engineering Controls Sites List

A listing of sites with engineering controls in place. Engineering controls include various forms of caps, building foundations, liners, and treatment methods to create pathway elimination for regulated substances to enter environmental media or effect human health.

Date of Government Version: 02/22/2021	Source: Environmental Protection Agency
Date Data Arrived at EDR: 02/23/2021	Telephone: 703-603-0695
Date Made Active in Reports: 05/19/2021	Last EDR Contact: 05/21/2021
Number of Days to Update: 85	Next Scheduled EDR Contact: 09/06/2021
	Data Release Frequency: Varies

US INST CONTROLS: Institutional Controls Sites List

A listing of sites with institutional controls in place. Institutional controls include administrative measures, such as groundwater use restrictions, construction restrictions, property use restrictions, and post remediation care requirements intended to prevent exposure to contaminants remaining on site. Deed restrictions are generally required as part of the institutional controls.

Date of Government Version: 02/22/2021 Date Data Arrived at EDR: 02/23/2021 Date Made Active in Reports: 05/19/2021 Number of Days to Update: 85 Source: Environmental Protection Agency Telephone: 703-603-0695 Last EDR Contact: 05/21/2021 Next Scheduled EDR Contact: 09/06/2021 Data Release Frequency: Varies

Federal ERNS list

ERNS: Emergency Response Notification System

Emergency Response Notification System. ERNS records and stores information on reported releases of oil and hazardous substances.

Date of Government Version: 03/22/2021 Date Data Arrived at EDR: 03/24/2021 Date Made Active in Reports: 06/17/2021 Number of Days to Update: 85 Source: National Response Center, United States Coast Guard Telephone: 202-267-2180 Last EDR Contact: 06/17/2021 Next Scheduled EDR Contact: 10/04/2021 Data Release Frequency: Quarterly

State- and tribal - equivalent NPL

RESPONSE: State Response Sites

Identifies confirmed release sites where DTSC is involved in remediation, either in a lead or oversight capacity. These confirmed release sites are generally high-priority and high potential risk.

Date of Government Version: 04/23/2021	Source: Department of Toxic Substances Control
Date Data Arrived at EDR: 04/23/2021	Telephone: 916-323-3400
Date Made Active in Reports: 07/12/2021	Last EDR Contact: 04/23/2021
Number of Days to Update: 80	Next Scheduled EDR Contact: 08/09/2021
	Data Release Frequency: Quarterly

State- and tribal - equivalent CERCLIS

ENVIROSTOR: EnviroStor Database

The Department of Toxic Substances Control's (DTSC's) Site Mitigation and Brownfields Reuse Program's (SMBRP's) EnviroStor database identifes sites that have known contamination or sites for which there may be reasons to investigate further. The database includes the following site types: Federal Superfund sites (National Priorities List (NPL)); State Response, including Military Facilities and State Superfund; Voluntary Cleanup; and School sites. EnviroStor provides similar information to the information that was available in CalSites, and provides additional site information, including, but not limited to, identification of formerly-contaminated properties that have been released for reuse, properties where environmental deed restrictions have been recorded to prevent inappropriate land uses, and risk characterization information that is used to assess potential impacts to public health and the environment at contaminated sites.

Date of Government Version: 04/23/2021 Date Data Arrived at EDR: 04/23/2021 Date Made Active in Reports: 07/12/2021 Number of Days to Update: 80 Source: Department of Toxic Substances Control Telephone: 916-323-3400 Last EDR Contact: 04/23/2021 Next Scheduled EDR Contact: 08/09/2021 Data Release Frequency: Quarterly

State and tribal landfill and/or solid waste disposal site lists

SWF/LF (SWIS): Solid Waste Information System

Active, Closed and Inactive Landfills. SWF/LF records typically contain an inventory of solid waste disposal facilities or landfills. These may be active or i nactive facilities or open dumps that failed to meet RCRA Section 4004 criteria for solid waste landfills or disposal sites.

Date of Government Version: 02/08/2021 Date Data Arrived at EDR: 02/09/2021 Date Made Active in Reports: 05/03/2021 Number of Days to Update: 83 Source: Department of Resources Recycling and Recovery Telephone: 916-341-6320 Last EDR Contact: 05/11/2021 Next Scheduled EDR Contact: 08/23/2021 Data Release Frequency: Quarterly

State and tribal leaking storage tank lists

LUST REG 9: Leaking Underground Storage Tank Orange, Riverside, San Diego counties. For n Control Board's LUST database.	Report nore current information, please refer to the State Water Resources
Date of Government Version: 03/01/2001 Date Data Arrived at EDR: 04/23/2001 Date Made Active in Reports: 05/21/2001 Number of Days to Update: 28	Source: California Regional Water Quality Control Board San Diego Region (9) Telephone: 858-637-5595 Last EDR Contact: 09/26/2011 Next Scheduled EDR Contact: 01/09/2012 Data Release Frequency: No Update Planned
LUST REG 8: Leaking Underground Storage Tank California Regional Water Quality Control Boa to the State Water Resources Control Board's	ard Santa Ana Region (8). For more current information, please refer
Date of Government Version: 02/14/2005 Date Data Arrived at EDR: 02/15/2005 Date Made Active in Reports: 03/28/2005 Number of Days to Update: 41	Source: California Regional Water Quality Control Board Santa Ana Region (8) Telephone: 909-782-4496 Last EDR Contact: 08/15/2011 Next Scheduled EDR Contact: 11/28/2011 Data Release Frequency: No Update Planned
LUST REG 7: Leaking Underground Storage Tank Leaking Underground Storage Tank locations	Case Listing . Imperial, Riverside, San Diego, Santa Barbara counties.
Date of Government Version: 02/26/2004 Date Data Arrived at EDR: 02/26/2004 Date Made Active in Reports: 03/24/2004 Number of Days to Update: 27	Source: California Regional Water Quality Control Board Colorado River Basin Region (7) Telephone: 760-776-8943 Last EDR Contact: 08/01/2011 Next Scheduled EDR Contact: 11/14/2011 Data Release Frequency: No Update Planned
Dorado, Fresno, Glenn, Kern, Kings, Lake, La	Database . Alameda, Alpine, Amador, Butte, Colusa, Contra Costa, Calveras, El assen, Madera, Mariposa, Merced, Modoc, Napa, Nevada, Placer, Plumas, tanislaus, Sutter, Tehama, Tulare, Tuolumne, Yolo, Yuba counties.
Date of Government Version: 07/01/2008 Date Data Arrived at EDR: 07/22/2008 Date Made Active in Reports: 07/31/2008 Number of Days to Update: 9	Source: California Regional Water Quality Control Board Central Valley Region (5) Telephone: 916-464-4834 Last EDR Contact: 07/01/2011 Next Scheduled EDR Contact: 10/17/2011 Data Release Frequency: No Update Planned
LUST REG 4: Underground Storage Tank Leak Lis Los Angeles, Ventura counties. For more curr Board's LUST database.	st ent information, please refer to the State Water Resources Control
Date of Government Version: 09/07/2004 Date Data Arrived at EDR: 09/07/2004 Date Made Active in Reports: 10/12/2004 Number of Days to Update: 35	Source: California Regional Water Quality Control Board Los Angeles Region (4) Telephone: 213-576-6710 Last EDR Contact: 09/06/2011 Next Scheduled EDR Contact: 12/19/2011 Data Release Frequency: No Update Planned
	EOTRACKER) Sites included in GeoTracker. GeoTracker is the Water Boards data management ntial to impact, water quality in California, with emphasis on groundwater.
Date of Government Version: 03/08/2021 Date Data Arrived at EDR: 03/09/2021 Date Made Active in Reports: 03/30/2021 Number of Days to Update: 21	Source: State Water Resources Control Board Telephone: see region list Last EDR Contact: 06/03/2021 Next Scheduled EDR Contact: 09/20/2021

Next Scheduled EDR Contact: 09/20/2021 Data Release Frequency: Quarterly

Number of Days to Update: 21

LUST REG 2: Fuel Leak List Leaking Underground Storage Tank locations. Alameda, Contra Costa, Marin, Napa, San Francisco, San Mateo, Santa Clara, Solano, Sonoma counties.		
Date of Government Version: 09/30/2004 Date Data Arrived at EDR: 10/20/2004 Date Made Active in Reports: 11/19/2004 Number of Days to Update: 30	Source: California Regional Water Quality Control Board San Francisco Bay Region (2) Telephone: 510-622-2433 Last EDR Contact: 09/19/2011 Next Scheduled EDR Contact: 01/02/2012 Data Release Frequency: No Update Planned	
LUST REG 1: Active Toxic Site Investigation Del Norte, Humboldt, Lake, Mendocino, Mod please refer to the State Water Resources C	oc, Siskiyou, Sonoma, Trinity counties. For more current information, ontrol Board's LUST database.	
Date of Government Version: 02/01/2001 Date Data Arrived at EDR: 02/28/2001 Date Made Active in Reports: 03/29/2001 Number of Days to Update: 29	Source: California Regional Water Quality Control Board North Coast (1) Telephone: 707-570-3769 Last EDR Contact: 08/01/2011 Next Scheduled EDR Contact: 11/14/2011 Data Release Frequency: No Update Planned	
LUST REG 6V: Leaking Underground Storage Tank Case Listing Leaking Underground Storage Tank locations. Inyo, Kern, Los Angeles, Mono, San Bernardino counties.		
Date of Government Version: 06/07/2005 Date Data Arrived at EDR: 06/07/2005 Date Made Active in Reports: 06/29/2005 Number of Days to Update: 22	Source: California Regional Water Quality Control Board Victorville Branch Office (6) Telephone: 760-241-7365 Last EDR Contact: 09/12/2011 Next Scheduled EDR Contact: 12/26/2011 Data Release Frequency: No Update Planned	
LUST REG 6L: Leaking Underground Storage Tar For more current information, please refer to	nk Case Listing the State Water Resources Control Board's LUST database.	
Date of Government Version: 09/09/2003 Date Data Arrived at EDR: 09/10/2003 Date Made Active in Reports: 10/07/2003 Number of Days to Update: 27	Source: California Regional Water Quality Control Board Lahontan Region (6) Telephone: 530-542-5572 Last EDR Contact: 09/12/2011 Next Scheduled EDR Contact: 12/26/2011 Data Release Frequency: No Update Planned	
LUST REG 3: Leaking Underground Storage Tanl Leaking Underground Storage Tank location:	k Database s. Monterey, San Benito, San Luis Obispo, Santa Barbara, Santa Cruz counties.	
Date of Government Version: 05/19/2003 Date Data Arrived at EDR: 05/19/2003 Date Made Active in Reports: 06/02/2003 Number of Days to Update: 14	Source: California Regional Water Quality Control Board Central Coast Region (3) Telephone: 805-542-4786 Last EDR Contact: 07/18/2011 Next Scheduled EDR Contact: 10/31/2011 Data Release Frequency: No Update Planned	
	INDIAN LUST R10: Leaking Underground Storage Tanks on Indian Land LUSTs on Indian land in Alaska, Idaho, Oregon and Washington.	
Date of Government Version: 11/12/2020 Date Data Arrived at EDR: 12/16/2020 Date Made Active in Reports: 03/12/2021 Number of Days to Update: 86	Source: EPA Region 10 Telephone: 206-553-2857 Last EDR Contact: 06/11/2021 Next Scheduled EDR Contact: 08/02/2021 Data Release Frequency: Varies	
INDIAN LUST R5: Leaking Underground Storage Leaking underground storage tanks located of	Tanks on Indian Land on Indian Land in Michigan, Minnesota and Wisconsin.	
Date of Government Version: 10/07/2020 Date Data Arrived at EDR: 12/16/2020 Date Made Active in Reports: 03/12/2021 Number of Days to Update: 86	Source: EPA, Region 5 Telephone: 312-886-7439 Last EDR Contact: 06/11/2021 Next Scheduled EDR Contact: 08/02/2021 Data Release Frequency: Varies	

INDIAN LUST R9: Leaking Underground Storage T LUSTs on Indian land in Arizona, California, N	
Date of Government Version: 10/01/2020 Date Data Arrived at EDR: 12/16/2020 Date Made Active in Reports: 03/12/2021 Number of Days to Update: 86	Source: Environmental Protection Agency Telephone: 415-972-3372 Last EDR Contact: 06/11/2021 Next Scheduled EDR Contact: 08/02/2021 Data Release Frequency: Varies
INDIAN LUST R8: Leaking Underground Storage Tanks on Indian Land LUSTs on Indian land in Colorado, Montana, North Dakota, South Dakota, Utah and Wyoming.	
Date of Government Version: 10/09/2020 Date Data Arrived at EDR: 12/16/2020 Date Made Active in Reports: 03/12/2021 Number of Days to Update: 86	Source: EPA Region 8 Telephone: 303-312-6271 Last EDR Contact: 06/11/2021 Next Scheduled EDR Contact: 08/02/2021 Data Release Frequency: Varies
INDIAN LUST R7: Leaking Underground Storage Tanks on Indian Land LUSTs on Indian land in Iowa, Kansas, and Nebraska	
Date of Government Version: 09/30/2020 Date Data Arrived at EDR: 12/22/2020 Date Made Active in Reports: 03/12/2021 Number of Days to Update: 80	Source: EPA Region 7 Telephone: 913-551-7003 Last EDR Contact: 06/11/2021 Next Scheduled EDR Contact: 08/02/2021 Data Release Frequency: Varies
INDIAN LUST R4: Leaking Underground Storage Tanks on Indian Land LUSTs on Indian land in Florida, Mississippi and North Carolina.	
Date of Government Version: 10/02/2020 Date Data Arrived at EDR: 12/18/2020 Date Made Active in Reports: 03/12/2021 Number of Days to Update: 84	Source: EPA Region 4 Telephone: 404-562-8677 Last EDR Contact: 06/17/2021 Next Scheduled EDR Contact: 08/02/2021 Data Release Frequency: Varies
INDIAN LUST R1: Leaking Underground Storage T A listing of leaking underground storage tank I	
Date of Government Version: 10/01/2020 Date Data Arrived at EDR: 12/16/2020 Date Made Active in Reports: 03/12/2021 Number of Days to Update: 86	Source: EPA Region 1 Telephone: 617-918-1313 Last EDR Contact: 06/11/2021 Next Scheduled EDR Contact: 08/02/2021 Data Release Frequency: Varies
INDIAN LUST R6: Leaking Underground Storage Tanks on Indian Land LUSTs on Indian land in New Mexico and Oklahoma.	
Date of Government Version: 04/08/2020 Date Data Arrived at EDR: 05/20/2020 Date Made Active in Reports: 08/12/2020 Number of Days to Update: 84	Source: EPA Region 6 Telephone: 214-665-6597 Last EDR Contact: 06/11/2021 Next Scheduled EDR Contact: 08/02/2021 Data Release Frequency: Varies
CPS-SLIC: Statewide SLIC Cases (GEOTRACKER) Cleanup Program Sites (CPS; also known as Site Cleanups [SC] and formerly known as Spills, Leaks, Investigations, and Cleanups [SLIC] sites) included in GeoTracker. GeoTracker is the Water Boards data management system for sites that impact, or have the potential to impact, water quality in California, with emphasis on groundwater.	
Date of Government Version: 03/08/2021 Date Data Arrived at EDR: 03/09/2021 Date Made Active in Reports: 03/30/2021 Number of Days to Update: 21	Source: State Water Resources Control Board Telephone: 866-480-1028 Last EDR Contact: 06/03/2021 Next Scheduled EDR Contact: 09/20/2021 Data Release Frequency: Varies

SLIC REG 1: Active Toxic Site Investigations The SLIC (Spills, Leaks, Investigations and Cleanup) program is designed to protect and restore water quality from spills, leaks, and similar discharges.	
Date of Government Version: 04/03/2003 Date Data Arrived at EDR: 04/07/2003 Date Made Active in Reports: 04/25/2003 Number of Days to Update: 18	Source: California Regional Water Quality Control Board, North Coast Region (1) Telephone: 707-576-2220 Last EDR Contact: 08/01/2011 Next Scheduled EDR Contact: 11/14/2011 Data Release Frequency: No Update Planned
SLIC REG 2: Spills, Leaks, Investigation & Cleanup Cost Recovery Listing The SLIC (Spills, Leaks, Investigations and Cleanup) program is designed to protect and restore water quality from spills, leaks, and similar discharges.	
Date of Government Version: 09/30/2004 Date Data Arrived at EDR: 10/20/2004 Date Made Active in Reports: 11/19/2004 Number of Days to Update: 30	Source: Regional Water Quality Control Board San Francisco Bay Region (2) Telephone: 510-286-0457 Last EDR Contact: 09/19/2011 Next Scheduled EDR Contact: 01/02/2012 Data Release Frequency: No Update Planned
SLIC REG 3: Spills, Leaks, Investigation & Cleanu The SLIC (Spills, Leaks, Investigations and C from spills, leaks, and similar discharges.	p Cost Recovery Listing leanup) program is designed to protect and restore water quality
Date of Government Version: 05/18/2006 Date Data Arrived at EDR: 05/18/2006 Date Made Active in Reports: 06/15/2006 Number of Days to Update: 28	Source: California Regional Water Quality Control Board Central Coast Region (3) Telephone: 805-549-3147 Last EDR Contact: 07/18/2011 Next Scheduled EDR Contact: 10/31/2011 Data Release Frequency: No Update Planned
SLIC REG 4: Spills, Leaks, Investigation & Cleanu The SLIC (Spills, Leaks, Investigations and C from spills, leaks, and similar discharges.	p Cost Recovery Listing leanup) program is designed to protect and restore water quality
Date of Government Version: 11/17/2004 Date Data Arrived at EDR: 11/18/2004 Date Made Active in Reports: 01/04/2005 Number of Days to Update: 47	Source: Region Water Quality Control Board Los Angeles Region (4) Telephone: 213-576-6600 Last EDR Contact: 07/01/2011 Next Scheduled EDR Contact: 10/17/2011 Data Release Frequency: No Update Planned
SLIC REG 5: Spills, Leaks, Investigation & Cleanu The SLIC (Spills, Leaks, Investigations and C from spills, leaks, and similar discharges.	p Cost Recovery Listing leanup) program is designed to protect and restore water quality
Date of Government Version: 04/01/2005 Date Data Arrived at EDR: 04/05/2005 Date Made Active in Reports: 04/21/2005 Number of Days to Update: 16	Source: Regional Water Quality Control Board Central Valley Region (5) Telephone: 916-464-3291 Last EDR Contact: 09/12/2011 Next Scheduled EDR Contact: 12/26/2011 Data Release Frequency: No Update Planned
SLIC REG 6V: Spills, Leaks, Investigation & Clean The SLIC (Spills, Leaks, Investigations and C from spills, leaks, and similar discharges.	up Cost Recovery Listing leanup) program is designed to protect and restore water quality
Date of Government Version: 05/24/2005 Date Data Arrived at EDR: 05/25/2005 Date Made Active in Reports: 06/16/2005 Number of Days to Update: 22	Source: Regional Water Quality Control Board, Victorville Branch Telephone: 619-241-6583 Last EDR Contact: 08/15/2011 Next Scheduled EDR Contact: 11/28/2011 Data Release Frequency: No Update Planned

3	SLIC REG 6L: SLIC Sites The SLIC (Spills, Leaks, Investigations and Cleanup) program is designed to protect and restore water quality from spills, leaks, and similar discharges.	
	Date of Government Version: 09/07/2004 Date Data Arrived at EDR: 09/07/2004 Date Made Active in Reports: 10/12/2004 Number of Days to Update: 35	Source: California Regional Water Quality Control Board, Lahontan Region Telephone: 530-542-5574 Last EDR Contact: 08/15/2011 Next Scheduled EDR Contact: 11/28/2011 Data Release Frequency: No Update Planned
SLIC REG 7: SLIC List The SLIC (Spills, Leaks, Investigations and Cleanup) program is designed to protect and restore water quality from spills, leaks, and similar discharges.		eanup) program is designed to protect and restore water quality
	Date of Government Version: 11/24/2004 Date Data Arrived at EDR: 11/29/2004 Date Made Active in Reports: 01/04/2005 Number of Days to Update: 36	Source: California Regional Quality Control Board, Colorado River Basin Region Telephone: 760-346-7491 Last EDR Contact: 08/01/2011 Next Scheduled EDR Contact: 11/14/2011 Data Release Frequency: No Update Planned
SLIC REG 8: Spills, Leaks, Investigation & Cleanup Cost Recovery Listing The SLIC (Spills, Leaks, Investigations and Cleanup) program is designed to protect and restore water quality from spills, leaks, and similar discharges.		
	Date of Government Version: 04/03/2008 Date Data Arrived at EDR: 04/03/2008 Date Made Active in Reports: 04/14/2008 Number of Days to Update: 11	Source: California Region Water Quality Control Board Santa Ana Region (8) Telephone: 951-782-3298 Last EDR Contact: 09/12/2011 Next Scheduled EDR Contact: 12/26/2011 Data Release Frequency: No Update Planned
:	SLIC REG 9: Spills, Leaks, Investigation & Cleanup Cost Recovery Listing The SLIC (Spills, Leaks, Investigations and Cleanup) program is designed to protect and restore water quality from spills, leaks, and similar discharges.	
	Date of Government Version: 09/10/2007 Date Data Arrived at EDR: 09/11/2007 Date Made Active in Reports: 09/28/2007 Number of Days to Update: 17	Source: California Regional Water Quality Control Board San Diego Region (9) Telephone: 858-467-2980 Last EDR Contact: 08/08/2011 Next Scheduled EDR Contact: 11/21/2011 Data Release Frequency: No Update Planned
ł	State and tribal registered storage tank lists	
	EEMA LIST: Underground Storage Tank Listing	

FEMA UST: Underground Storage Tank Listing A listing of all FEMA owned underground storage tanks.

Date of Government Version: 01/29/2021	Source: FEMA
Date Data Arrived at EDR: 02/17/2021	Telephone: 202-646-5797
Date Made Active in Reports: 03/22/2021	Last EDR Contact: 06/29/2021
Number of Days to Update: 33	Next Scheduled EDR Contact: 10/18/2021
	Data Release Frequency: Varies

UST CLOSURE: Proposed Closure of Underground Storage Tank (UST) Cases

UST cases that are being considered for closure by either the State Water Resources Control Board or the Executive Director have been posted for a 60-day public comment period. UST Case Closures being proposed for consideration by the State Water Resources Control Board. These are primarily UST cases that meet closure criteria under the decisional framework in State Water Board Resolution No. 92-49 and other Board orders. UST Case Closures proposed for consideration by the Executive Director pursuant to State Water Board Resolution No. 2012-0061. These are cases that meet the criteria of the Low-Threat UST Case Closure Policy. UST Case Closure Review Denials and Approved Orders.

Date of Government Version: 03/05/2021
Date Data Arrived at EDR: 03/09/2021
Date Made Active in Reports: 04/01/2021
Number of Days to Update: 23

Source: State Water Resources Control Board Telephone: 916-327-7844 Last EDR Contact: 06/04/2021 Next Scheduled EDR Contact: 09/20/2021 Data Release Frequency: Varies

MILITARY UST SITES: Military UST Sites (GEOTRACKER) Military ust sites

Date of Government Version: 03/08/2021	Source: State Water Resources Control Board
Date Data Arrived at EDR: 03/09/2021	Telephone: 866-480-1028
Date Made Active in Reports: 03/30/2021	Last EDR Contact: 06/03/2021
Number of Days to Update: 21	Next Scheduled EDR Contact: 09/20/2021
	Data Release Frequency: Varies

UST: Active UST Facilities

Active UST facilities gathered from the local regulatory agencies

Date of Government Version: 03/08/2021	Source: SWRCB
Date Data Arrived at EDR: 03/09/2021	Telephone: 916-341-5851
Date Made Active in Reports: 03/31/2021	Last EDR Contact: 06/03/2021
Number of Days to Update: 22	Next Scheduled EDR Contact: 09/20/2021
	Data Release Frequency: Semi-Annually

AST: Aboveground Petroleum Storage Tank Facilities

A listing of aboveground storage tank petroleum storage tank locations.

Date of Government Version: 07/06/2016 Date Data Arrived at EDR: 07/12/2016 Date Made Active in Reports: 09/19/2016 Number of Days to Update: 69 Source: California Environmental Protection Agency Telephone: 916-327-5092 Last EDR Contact: 06/08/2021 Next Scheduled EDR Contact: 09/27/2021 Data Release Frequency: Varies

INDIAN UST R6: Underground Storage Tanks on Indian Land

The Indian Underground Storage Tank (UST) database provides information about underground storage tanks on Indian land in EPA Region 6 (Louisiana, Arkansas, Oklahoma, New Mexico, Texas and 65 Tribes).

Date of Government Version: 04/08/2020 Date Data Arrived at EDR: 05/20/2020 Date Made Active in Reports: 08/12/2020 Number of Days to Update: 84 Source: EPA Region 6 Telephone: 214-665-7591 Last EDR Contact: 06/11/2021 Next Scheduled EDR Contact: 08/02/2021 Data Release Frequency: Varies

INDIAN UST R5: Underground Storage Tanks on Indian Land

The Indian Underground Storage Tank (UST) database provides information about underground storage tanks on Indian land in EPA Region 5 (Michigan, Minnesota and Wisconsin and Tribal Nations).

Date of Government Version: 10/07/2020 Date Data Arrived at EDR: 12/16/2020 Date Made Active in Reports: 03/12/2021 Number of Days to Update: 86 Source: EPA Region 5 Telephone: 312-886-6136 Last EDR Contact: 06/11/2021 Next Scheduled EDR Contact: 08/02/2021 Data Release Frequency: Varies

INDIAN UST R8: Underground Storage Tanks on Indian Land

The Indian Underground Storage Tank (UST) database provides information about underground storage tanks on Indian land in EPA Region 8 (Colorado, Montana, North Dakota, South Dakota, Utah, Wyoming and 27 Tribal Nations).

Date of Government Version: 10/09/2020	Source: EPA Region 8
Date Data Arrived at EDR: 12/16/2020	Telephone: 303-312-6137
Date Made Active in Reports: 03/12/2021	Last EDR Contact: 06/11/2021
Number of Days to Update: 86	Next Scheduled EDR Contact: 08/02/2021
	Data Release Frequency: Varies

INDIAN UST R4: Underground Storage Tanks on Indian Land

The Indian Underground Storage Tank (UST) database provides information about underground storage tanks on Indian land in EPA Region 4 (Alabama, Florida, Georgia, Kentucky, Mississippi, North Carolina, South Carolina, Tennessee and Tribal Nations)

Date of Government Version: 10/02/2020	Source: EPA Region 4
Date Data Arrived at EDR: 12/18/2020	Telephone: 404-562-9424
Date Made Active in Reports: 03/12/2021	Last EDR Contact: 06/17/2021
Number of Days to Update: 84	Next Scheduled EDR Contact: 08/02/2021
	Data Release Frequency: Varies

INDIAN UST R10: Underground Storage Tanks on Indian Land

The Indian Underground Storage Tank (UST) database provides information about underground storage tanks on Indian land in EPA Region 10 (Alaska, Idaho, Oregon, Washington, and Tribal Nations).

Date of Government Version: 11/12/2020	Source: EPA Region 10
Date Data Arrived at EDR: 12/16/2020	Telephone: 206-553-2857
Date Made Active in Reports: 03/12/2021	Last EDR Contact: 06/11/2021
Number of Days to Update: 86	Next Scheduled EDR Contact: 08/02/2021
	Data Release Frequency: Varies

INDIAN UST R1: Underground Storage Tanks on Indian Land

The Indian Underground Storage Tank (UST) database provides information about underground storage tanks on Indian land in EPA Region 1 (Connecticut, Maine, Massachusetts, New Hampshire, Rhode Island, Vermont and ten Tribal Nations).

Date of Government Version: 10/01/2020 Date Data Arrived at EDR: 12/16/2020 Date Made Active in Reports: 03/12/2021 Number of Days to Update: 86 Source: EPA, Region 1 Telephone: 617-918-1313 Last EDR Contact: 06/11/2021 Next Scheduled EDR Contact: 08/02/2021 Data Release Frequency: Varies

INDIAN UST R7: Underground Storage Tanks on Indian Land

The Indian Underground Storage Tank (UST) database provides information about underground storage tanks on Indian land in EPA Region 7 (Iowa, Kansas, Missouri, Nebraska, and 9 Tribal Nations).

Date of Government Version: 09/30/2020	Source: EPA Region 7
Date Data Arrived at EDR: 12/22/2020	Telephone: 913-551-7003
Date Made Active in Reports: 03/12/2021	Last EDR Contact: 06/11/2021
Number of Days to Update: 80	Next Scheduled EDR Contact: 08/02/2021
	Data Release Frequency: Varies

INDIAN UST R9: Underground Storage Tanks on Indian Land

The Indian Underground Storage Tank (UST) database provides information about underground storage tanks on Indian land in EPA Region 9 (Arizona, California, Hawaii, Nevada, the Pacific Islands, and Tribal Nations).

Date of Government Version: 10/01/2020	Source:
Date Data Arrived at EDR: 12/16/2020	Telephor
Date Made Active in Reports: 03/12/2021	Last EDF
Number of Days to Update: 86	Next Sch

Source: EPA Region 9 Telephone: 415-972-3368 Last EDR Contact: 06/11/2021 Next Scheduled EDR Contact: 08/02/2021 Data Release Frequency: Varies

State and tribal voluntary cleanup sites

INDIAN VCP R1: Voluntary Cleanup Priority Listing

A listing of voluntary cleanup priority sites located on Indian Land located in Region 1.

Date of Government Version: 07/27/2015	Source: EPA, Region 1
Date Data Arrived at EDR: 09/29/2015	Telephone: 617-918-1102
Date Made Active in Reports: 02/18/2016	Last EDR Contact: 06/15/2021
Number of Days to Update: 142	Next Scheduled EDR Contact: 10/04/2021
	Data Release Frequency: No Update Planned

VCP: Voluntary Cleanup Program Properties

Contains low threat level properties with either confirmed or unconfirmed releases and the project proponents have request that DTSC oversee investigation and/or cleanup activities and have agreed to provide coverage for DTSC's costs.

Date of Government Version: 04/23/2021	Source: Department of Toxic Substances Control
Date Data Arrived at EDR: 04/23/2021	Telephone: 916-323-3400
Date Made Active in Reports: 07/12/2021	Last EDR Contact: 04/23/2021
Number of Days to Update: 80	Next Scheduled EDR Contact: 08/09/2021
	Data Release Frequency: Quarterly

INDIAN VCP R7: Voluntary Cleanup Priority Lisitng

A listing of voluntary cleanup priority sites located on Indian Land located in Region 7.

Date of Government Version: 03/20/2008	Source: EPA, Region 7
Date Data Arrived at EDR: 04/22/2008	Telephone: 913-551-7365
Date Made Active in Reports: 05/19/2008	Last EDR Contact: 07/08/2021
Number of Days to Update: 27	Next Scheduled EDR Contact: 07/20/2009
	Data Release Frequency: No Update Planned

State and tribal Brownfields sites

BROWNFIELDS: Considered Brownfieds Sites Listing

A listing of sites the SWRCB considers to be Brownfields since these are sites have come to them through the MOA Process.

Date of Government Version: 03/22/2021 Date Data Arrived at EDR: 03/23/2021 Date Made Active in Reports: 06/10/2021 Number of Days to Update: 79 Source: State Water Resources Control Board Telephone: 916-323-7905 Last EDR Contact: 06/17/2021 Next Scheduled EDR Contact: 10/04/2021 Data Release Frequency: Quarterly

ADDITIONAL ENVIRONMENTAL RECORDS

Local Brownfield lists

US BROWNFIELDS: A Listing of Brownfields Sites

Brownfields are real property, the expansion, redevelopment, or reuse of which may be complicated by the presence or potential presence of a hazardous substance, pollutant, or contaminant. Cleaning up and reinvesting in these properties takes development pressures off of undeveloped, open land, and both improves and protects the environment. Assessment, Cleanup and Redevelopment Exchange System (ACRES) stores information reported by EPA Brownfields grant recipients on brownfields properties assessed or cleaned up with grant funding as well as information on Targeted Brownfields Assessments performed by EPA Regions. A listing of ACRES Brownfield sites is obtained from Cleanups in My Community. Cleanups in My Community provides information on Brownfields properties for which information is reported back to EPA, as well as areas served by Brownfields grant programs.

Date of Government Version: 03/15/2021 Date Data Arrived at EDR: 03/16/2021 Date Made Active in Reports: 06/10/2021 Number of Days to Update: 86 Source: Environmental Protection Agency Telephone: 202-566-2777 Last EDR Contact: 06/10/2021 Next Scheduled EDR Contact: 09/27/2021 Data Release Frequency: Semi-Annually

Local Lists of Landfill / Solid Waste Disposal Sites

WMUDS/SWAT: Waste Management Unit Database

Waste Management Unit Database System. WMUDS is used by the State Water Resources Control Board staff and the Regional Water Quality Control Boards for program tracking and inventory of waste management units. WMUDS is composed of the following databases: Facility Information, Scheduled Inspections Information, Waste Management Unit Information, SWAT Program Information, SWAT Report Summary Information, SWAT Report Summary Data, Chapter 15 (formerly Subchapter 15) Information, Chapter 15 Monitoring Parameters, TPCA Program Information, RCRA Program Information, Closure Information, and Interested Parties Information.

Date of Government Version: 04/01/2000 Date Data Arrived at EDR: 04/10/2000 Date Made Active in Reports: 05/10/2000 Number of Days to Update: 30	Source: State Water Resources Control Board Telephone: 916-227-4448 Last EDR Contact: 04/21/2021 Next Scheduled EDR Contact: 08/09/2021 Data Release Frequency: No Update Planned	
SWRCY: Recycler Database A listing of recycling facilities in California.		
Date of Government Version: 03/09/2021 Date Data Arrived at EDR: 03/09/2021 Date Made Active in Reports: 03/31/2021 Number of Days to Update: 22	Source: Department of Conservation Telephone: 916-323-3836 Last EDR Contact: 06/04/2021 Next Scheduled EDR Contact: 09/20/2021 Data Release Frequency: Quarterly	
HAULERS: Registered Waste Tire Haulers Listing A listing of registered waste tire haulers.		
Date of Government Version: 11/23/2020 Date Data Arrived at EDR: 11/23/2020 Date Made Active in Reports: 02/08/2021 Number of Days to Update: 77	Source: Integrated Waste Management Board Telephone: 916-341-6422 Last EDR Contact: 06/15/2021 Next Scheduled EDR Contact: 08/23/2021 Data Release Frequency: Varies	
INDIAN ODI: Report on the Status of Open Dumps Location of open dumps on Indian land.	on Indian Lands	
Date of Government Version: 12/31/1998 Date Data Arrived at EDR: 12/03/2007 Date Made Active in Reports: 01/24/2008 Number of Days to Update: 52	Source: Environmental Protection Agency Telephone: 703-308-8245 Last EDR Contact: 04/22/2021 Next Scheduled EDR Contact: 08/09/2021 Data Release Frequency: No Update Planned	
DEBRIS REGION 9: Torres Martinez Reservation I A listing of illegal dump sites location on the T County and northern Imperial County, Californ	orres Martinez Indian Reservation located in eastern Riverside	
Date of Government Version: 01/12/2009 Date Data Arrived at EDR: 05/07/2009 Date Made Active in Reports: 09/21/2009 Number of Days to Update: 137	Source: EPA, Region 9 Telephone: 415-947-4219 Last EDR Contact: 04/14/2021 Next Scheduled EDR Contact: 08/02/2021 Data Release Frequency: No Update Planned	
ODI: Open Dump Inventory An open dump is defined as a disposal facility that does not comply with one or more of the Part 257 or Part 258 Subtitle D Criteria.		
Date of Government Version: 06/30/1985 Date Data Arrived at EDR: 08/09/2004 Date Made Active in Reports: 09/17/2004 Number of Days to Update: 39	Source: Environmental Protection Agency Telephone: 800-424-9346 Last EDR Contact: 06/09/2004 Next Scheduled EDR Contact: N/A Data Release Frequency: No Update Planned	
IHS OPEN DUMPS: Open Dumps on Indian Land A listing of all open dumps located on Indian Land in the United States.		
Date of Government Version: 04/01/2014 Date Data Arrived at EDR: 08/06/2014 Date Made Active in Reports: 01/29/2015 Number of Days to Update: 176	Source: Department of Health & Human Serivces, Indian Health Service Telephone: 301-443-1452 Last EDR Contact: 04/29/2021 Next Scheduled EDR Contact: 08/09/2021 Data Release Frequency: Varies	

Local Lists of Hazardous waste / Contaminated Sites

US HIST CDL: National Clandestine Laboratory Register

A listing of clandestine drug lab locations that have been removed from the DEAs National Clandestine Laboratory Register.

Date of Government Version: 12/07/2020	Source: Drug Enforcement Administration
Date Data Arrived at EDR: 12/09/2020	Telephone: 202-307-1000
Date Made Active in Reports: 03/02/2021	Last EDR Contact: 05/22/2021
Number of Days to Update: 83	Next Scheduled EDR Contact: 09/06/2021
	Data Release Frequency: No Update Planned

HIST CAL-SITES: Calsites Database

The Calsites database contains potential or confirmed hazardous substance release properties. In 1996, California EPA reevaluated and significantly reduced the number of sites in the Calsites database. No longer updated by the state agency. It has been replaced by ENVIROSTOR.

Date of Government Version: 08/08/2005 Date Data Arrived at EDR: 08/03/2006 Date Made Active in Reports: 08/24/2006 Number of Days to Update: 21 Source: Department of Toxic Substance Control Telephone: 916-323-3400 Last EDR Contact: 02/23/2009 Next Scheduled EDR Contact: 05/25/2009 Data Release Frequency: No Update Planned

SCH: School Property Evaluation Program

This category contains proposed and existing school sites that are being evaluated by DTSC for possible hazardous materials contamination. In some cases, these properties may be listed in the CalSites category depending on the level of threat to public health and safety or the environment they pose.

Date of Government Version: 04/23/2021 Date Data Arrived at EDR: 04/23/2021 Date Made Active in Reports: 07/12/2021 Number of Days to Update: 80 Source: Department of Toxic Substances Control Telephone: 916-323-3400 Last EDR Contact: 04/23/2021 Next Scheduled EDR Contact: 08/09/2021 Data Release Frequency: Quarterly

CDL: Clandestine Drug Labs

A listing of drug lab locations. Listing of a location in this database does not indicate that any illegal drug lab materials were or were not present there, and does not constitute a determination that the location either requires or does not require additional cleanup work.

Date of Government Version: 12/31/2019 Date Data Arrived at EDR: 01/20/2021 Date Made Active in Reports: 04/08/2021 Number of Days to Update: 78 Source: Department of Toxic Substances Control Telephone: 916-255-6504 Last EDR Contact: 06/29/2021 Next Scheduled EDR Contact: 10/18/2021 Data Release Frequency: Varies

TOXIC PITS: Toxic Pits Cleanup Act Sites

Toxic PITS Cleanup Act Sites. TOXIC PITS identifies sites suspected of containing hazardous substances where cleanup has not yet been completed.

Date of Government Version: 07/01/1995 Date Data Arrived at EDR: 08/30/1995 Date Made Active in Reports: 09/26/1995 Number of Days to Update: 27 Source: State Water Resources Control Board Telephone: 916-227-4364 Last EDR Contact: 01/26/2009 Next Scheduled EDR Contact: 04/27/2009 Data Release Frequency: No Update Planned

CERS HAZ WASTE: CERS HAZ WASTE

List of sites in the California Environmental Protection Agency (CalEPA) Regulated Site Portal which fall under the Hazardous Chemical Management, Hazardous Waste Onsite Treatment, Household Hazardous Waste Collection, Hazardous Waste Generator, and RCRA LQ HW Generator programs.

Date of Government Version: 04/19/2021 Date Data Arrived at EDR: 04/20/2021 Date Made Active in Reports: 07/07/2021 Number of Days to Update: 78 Source: CalEPA Telephone: 916-323-2514 Last EDR Contact: 04/20/2021 Next Scheduled EDR Contact: 08/02/2021 Data Release Frequency: Quarterly

US CDL: Clandestine Drug Labs

A listing of clandestine drug lab locations. The U.S. Department of Justice ("the Department") provides this web site as a public service. It contains addresses of some locations where law enforcement agencies reported they found chemicals or other items that indicated the presence of either clandestine drug laboratories or dumpsites. In most cases, the source of the entries is not the Department, and the Department has not verified the entry and does not guarantee its accuracy. Members of the public must verify the accuracy of all entries by, for example, contacting local law enforcement and local health departments.

Date of Government Version: 12/07/2020	Source: Drug Enforcement Administration
Date Data Arrived at EDR: 12/09/2020	Telephone: 202-307-1000
Date Made Active in Reports: 03/02/2021	Last EDR Contact: 05/18/2021
Number of Days to Update: 83	Next Scheduled EDR Contact: 09/06/2021
	Data Release Frequency: Quarterly

PFAS: PFAS Contamination Site Location Listing

A listing of PFAS contaminated sites included in the GeoTracker database.

Date of Government Version: 02/24/2021	Source: State Water Resources Control Board
Date Data Arrived at EDR: 02/24/2021	Telephone: 866-480-1028
Date Made Active in Reports: 05/14/2021	Last EDR Contact: 06/04/2021
Number of Days to Update: 79	Next Scheduled EDR Contact: 09/20/2021
	Data Release Frequency: Varies

Local Lists of Registered Storage Tanks

SWEEPS UST: SWEEPS UST Listing

Statewide Environmental Evaluation and Planning System. This underground storage tank listing was updated and maintained by a company contacted by the SWRCB in the early 1990's. The listing is no longer updated or maintained. The local agency is the contact for more information on a site on the SWEEPS list.

Date of Government Version: 06/01/1994	Source: State Water Resources Control Board
Date Data Arrived at EDR: 07/07/2005	Telephone: N/A
Date Made Active in Reports: 08/11/2005	Last EDR Contact: 06/03/2005
Number of Days to Update: 35	Next Scheduled EDR Contact: N/A
	Data Release Frequency: No Update Planned

HIST UST: Hazardous Substance Storage Container Database

The Hazardous Substance Storage Container Database is a historical listing of UST sites. Refer to local/county source for current data.

Date of Government Version: 10/15/1990 Date Data Arrived at EDR: 01/25/1991 Date Made Active in Reports: 02/12/1991 Number of Days to Update: 18 Source: State Water Resources Control Board Telephone: 916-341-5851 Last EDR Contact: 07/26/2001 Next Scheduled EDR Contact: N/A Data Release Frequency: No Update Planned

SAN FRANCISCO AST: Aboveground Storage Tank Site Listing Aboveground storage tank sites

Date of Government Version: 02/11/2021Source: San Francisco County Department of Public HealthDate Data Arrived at EDR: 02/11/2021Telephone: 415-252-3896Date Made Active in Reports: 05/05/2021Last EDR Contact: 04/27/2021Number of Days to Update: 83Next Scheduled EDR Contact: 08/16/2021Data Release Frequency: Varies

CERS TANKS: California Environmental Reporting System (CERS) Tanks List of sites in the California Environmental Protection Agency (CalEPA) Regulated Site Portal which fall under the Aboveground Petroleum Storage and Underground Storage Tank regulatory programs.

Date of Government Version: 04/19/2021 Date Data Arrived at EDR: 04/20/2021 Date Made Active in Reports: 07/07/2021 Number of Days to Update: 78 Source: California Environmental Protection Agency Telephone: 916-323-2514 Last EDR Contact: 04/20/2021 Next Scheduled EDR Contact: 08/02/2021 Data Release Frequency: Quarterly

CA FID UST: Facility Inventory Database

The Facility Inventory Database (FID) contains a historical listing of active and inactive underground storage tank locations from the State Water Resource Control Board. Refer to local/county source for current data.

Date of Government Version: 10/31/1994Source: California Environmental Protection AgencyDate Data Arrived at EDR: 09/05/1995Telephone: 916-341-5851Date Made Active in Reports: 09/29/1995Last EDR Contact: 12/28/1998Number of Days to Update: 24Next Scheduled EDR Contact: N/AData Release Frequency: No Update Planned

Local Land Records

LIENS: Environmental Liens Listing

A listing of property locations with environmental liens for California where DTSC is a lien holder.

Date of Government Version: 03/01/2021	Source: Department of Toxic Substances Control
Date Data Arrived at EDR: 03/03/2021	Telephone: 916-323-3400
Date Made Active in Reports: 05/20/2021	Last EDR Contact: 05/25/2021
Number of Days to Update: 78	Next Scheduled EDR Contact: 09/13/2021
	Data Release Frequency: Varies

LIENS 2: CERCLA Lien Information

A Federal CERCLA ('Superfund') lien can exist by operation of law at any site or property at which EPA has spent Superfund monies. These monies are spent to investigate and address releases and threatened releases of contamination. CERCLIS provides information as to the identity of these sites and properties.

Date of Government Version: 04/27/2021 Date Data Arrived at EDR: 05/03/2021 Date Made Active in Reports: 05/19/2021 Number of Days to Update: 16 Source: Environmental Protection Agency Telephone: 202-564-6023 Last EDR Contact: 06/29/2021 Next Scheduled EDR Contact: 10/11/2021 Data Release Frequency: Semi-Annually

DEED: Deed Restriction Listing

Site Mitigation and Brownfields Reuse Program Facility Sites with Deed Restrictions & Hazardous Waste Management Program Facility Sites with Deed / Land Use Restriction. The DTSC Site Mitigation and Brownfields Reuse Program (SMBRP) list includes sites cleaned up under the program's oversight and generally does not include current or former hazardous waste facilities that required a hazardous waste facility permit. The list represents deed restrictions that are active. Some sites have multiple deed restrictions. The DTSC Hazardous Waste Management Program (HWMP) has developed a list of current or former hazardous waste facilities that have a recorded land use restriction at the local county recorder's office. The land use restrictions on this list were required by the DTSC HWMP as a result of the presence of hazardous substances that remain on site after the facility (or part of the facility) has been closed or cleaned up. The types of land use restriction include deed notice, deed restriction, or a land use restriction that binds current and future owners.

Date of Government Version: 03/02/2021 Date Data Arrived at EDR: 03/03/2021 Date Made Active in Reports: 05/19/2021 Number of Days to Update: 77 Source: DTSC and SWRCB Telephone: 916-323-3400 Last EDR Contact: 05/28/2021 Next Scheduled EDR Contact: 09/13/2021 Data Release Frequency: Semi-Annually

Records of Emergency Release Reports

HMIRS: Hazardous Materials Information Reportin Hazardous Materials Incident Report System	ng System . HMIRS contains hazardous material spill incidents reported to DOT.
Date of Government Version: 03/22/2021 Date Data Arrived at EDR: 03/24/2021 Date Made Active in Reports: 06/17/2021 Number of Days to Update: 85	Source: U.S. Department of Transportation Telephone: 202-366-4555 Last EDR Contact: 06/17/2021 Next Scheduled EDR Contact: 10/04/2021 Data Release Frequency: Quarterly
CHMIRS: California Hazardous Material Incident F California Hazardous Material Incident Repor incidents (accidental releases or spills).	Report System rting System. CHMIRS contains information on reported hazardous material
Date of Government Version: 04/04/2021 Date Data Arrived at EDR: 04/20/2021 Date Made Active in Reports: 07/07/2021 Number of Days to Update: 78	Source: Office of Emergency Services Telephone: 916-845-8400 Last EDR Contact: 04/20/2021 Next Scheduled EDR Contact: 08/02/2021 Data Release Frequency: Semi-Annually
) oTracker. GeoTracker is the Water Boards data management system impact, water quality in California, with emphasis on groundwater.
Date of Government Version: 03/08/2021 Date Data Arrived at EDR: 03/09/2021 Date Made Active in Reports: 03/31/2021 Number of Days to Update: 22	Source: State Water Qualilty Control Board Telephone: 866-480-1028 Last EDR Contact: 06/03/2021 Next Scheduled EDR Contact: 09/20/2021 Data Release Frequency: Quarterly
known as DoD non UST]) included in GeoTra	ER) s; Military Privatized sites; and Military Cleanup sites [formerly acker. GeoTracker is the Water Boards data management system for sites vater quality in California, with emphasis on groundwater.
Date of Government Version: 03/08/2021 Date Data Arrived at EDR: 03/09/2021 Date Made Active in Reports: 03/31/2021 Number of Days to Update: 22	Source: State Water Resources Control Board Telephone: 866-480-1028 Last EDR Contact: 06/03/2021 Next Scheduled EDR Contact: 09/20/2021 Data Release Frequency: Quarterly
	ords available exclusively from FirstSearch databases. Typically, ous substance spills recorded after 1990. Duplicate records that are e records are not included in Spills 90.
Date of Government Version: 06/06/2012 Date Data Arrived at EDR: 01/03/2013 Date Made Active in Reports: 02/22/2013	Source: FirstSearch Telephone: N/A Last EDR Contact: 01/03/2013

Other Ascertainable Records

Number of Days to Update: 50

RCRA NonGen / NLR: RCRA - Non Generators / No Longer Regulated

RCRAInfo is EPA's comprehensive information system, providing access to data supporting the Resource Conservation and Recovery Act (RCRA) of 1976 and the Hazardous and Solid Waste Amendments (HSWA) of 1984. The database includes selective information on sites which generate, transport, store, treat and/or dispose of hazardous waste as defined by the Resource Conservation and Recovery Act (RCRA). Non-Generators do not presently generate hazardous waste.

Next Scheduled EDR Contact: N/A

Data Release Frequency: No Update Planned

Date of Government Version: 03/22/2021 Date Data Arrived at EDR: 03/23/2021 Date Made Active in Reports: 05/19/2021 Number of Days to Update: 57 Source: Environmental Protection Agency Telephone: (415) 495-8895 Last EDR Contact: 06/21/2021 Next Scheduled EDR Contact: 10/04/2021 Data Release Frequency: Quarterly

FUDS: Formerly Used Defense Sites

The listing includes locations of Formerly Used Defense Sites properties where the US Army Corps of Engineers is actively working or will take necessary cleanup actions.

Date of Government Version: 02/11/2021
Date Data Arrived at EDR: 02/17/2021
Date Made Active in Reports: 04/05/2021
Number of Days to Update: 47

Source: U.S. Army Corps of Engineers Telephone: 202-528-4285 Last EDR Contact: 05/18/2021 Next Scheduled EDR Contact: 08/30/2021 Data Release Frequency: Varies

DOD: Department of Defense Sites

This data set consists of federally owned or administered lands, administered by the Department of Defense, that have any area equal to or greater than 640 acres of the United States, Puerto Rico, and the U.S. Virgin Islands.

Date of Government Version: 12/31/2005 Date Data Arrived at EDR: 11/10/2006 Date Made Active in Reports: 01/11/2007 Number of Days to Update: 62 Source: USGS Telephone: 888-275-8747 Last EDR Contact: 04/16/2021 Next Scheduled EDR Contact: 07/26/2021 Data Release Frequency: Varies

FEDLAND: Federal and Indian Lands

Federally and Indian administrated lands of the United States. Lands included are administrated by: Army Corps of Engineers, Bureau of Reclamation, National Wild and Scenic River, National Wildlife Refuge, Public Domain Land, Wilderness, Wilderness Study Area, Wildlife Management Area, Bureau of Indian Affairs, Bureau of Land Management, Department of Justice, Forest Service, Fish and Wildlife Service, National Park Service.

Date of Government Version: 04/02/2018 Date Data Arrived at EDR: 04/11/2018 Date Made Active in Reports: 11/06/2019 Number of Days to Update: 574

Source: U.S. Geological Survey Telephone: 888-275-8747 Last EDR Contact: 07/09/2021 Next Scheduled EDR Contact: 10/18/2021 Data Release Frequency: N/A

SCRD DRYCLEANERS: State Coalition for Remediation of Drycleaners Listing

The State Coalition for Remediation of Drycleaners was established in 1998, with support from the U.S. EPA Office of Superfund Remediation and Technology Innovation. It is comprised of representatives of states with established drycleaner remediation programs. Currently the member states are Alabama, Connecticut, Florida, Illinois, Kansas, Minnesota, Missouri, North Carolina, Oregon, South Carolina, Tennessee, Texas, and Wisconsin.

Date of Government Version: 01/01/2017 Date Data Arrived at EDR: 02/03/2017 Date Made Active in Reports: 04/07/2017 Number of Days to Update: 63 Source: Environmental Protection Agency Telephone: 615-532-8599 Last EDR Contact: 05/18/2021 Next Scheduled EDR Contact: 08/23/2021 Data Release Frequency: Varies

US FIN ASSUR: Financial Assurance Information

All owners and operators of facilities that treat, store, or dispose of hazardous waste are required to provide proof that they will have sufficient funds to pay for the clean up, closure, and post-closure care of their facilities.

Date of Government Version: 03/22/2021 Date Data Arrived at EDR: 03/23/2021 Date Made Active in Reports: 06/17/2021 Number of Days to Update: 86 Source: Environmental Protection Agency Telephone: 202-566-1917 Last EDR Contact: 06/21/2021 Next Scheduled EDR Contact: 10/04/2021 Data Release Frequency: Quarterly

EPA WATCH LIST: EPA WATCH LIST

EPA maintains a "Watch List" to facilitate dialogue between EPA, state and local environmental agencies on enforcement matters relating to facilities with alleged violations identified as either significant or high priority. Being on the Watch List does not mean that the facility has actually violated the law only that an investigation by EPA or a state or local environmental agency has led those organizations to allege that an unproven violation has in fact occurred. Being on the Watch List does not represent a higher level of concern regarding the alleged violations that were detected, but instead indicates cases requiring additional dialogue between EPA, state and local agencies - primarily because of the length of time the alleged violation has gone unaddressed or unresolved.

Date of Government Version: 08/30/2013	Source: Environmental Protection Agency
Date Data Arrived at EDR: 03/21/2014	Telephone: 617-520-3000
Date Made Active in Reports: 06/17/2014	Last EDR Contact: 04/30/2021
Number of Days to Update: 88	Next Scheduled EDR Contact: 08/16/2021
	Data Release Frequency: No Update Planned

2020 COR ACTION: 2020 Corrective Action Program List

The EPA has set ambitious goals for the RCRA Corrective Action program by creating the 2020 Corrective Action Universe. This RCRA cleanup baseline includes facilities expected to need corrective action. The 2020 universe contains a wide variety of sites. Some properties are heavily contaminated while others were contaminated but have since been cleaned up. Still others have not been fully investigated yet, and may require little or no remediation. Inclusion in the 2020 Universe does not necessarily imply failure on the part of a facility to meet its RCRA obligations.

Date of Government Version: 09/30/2017 Date Data Arrived at EDR: 05/08/2018 Date Made Active in Reports: 07/20/2018 Number of Days to Update: 73 Source: Environmental Protection Agency Telephone: 703-308-4044 Last EDR Contact: 05/07/2021 Next Scheduled EDR Contact: 08/16/2021 Data Release Frequency: Varies

TSCA: Toxic Substances Control Act

Toxic Substances Control Act. TSCA identifies manufacturers and importers of chemical substances included on the TSCA Chemical Substance Inventory list. It includes data on the production volume of these substances by plant site.

Date of Government Version: 12/31/2016 Date Data Arrived at EDR: 06/17/2020 Date Made Active in Reports: 09/10/2020 Number of Days to Update: 85 Source: EPA Telephone: 202-260-5521 Last EDR Contact: 06/17/2021 Next Scheduled EDR Contact: 09/27/2021 Data Release Frequency: Every 4 Years

TRIS: Toxic Chemical Release Inventory System

Toxic Release Inventory System. TRIS identifies facilities which release toxic chemicals to the air, water and land in reportable quantities under SARA Title III Section 313.

Date of Government Version: 12/31/2018	Source: EPA
Date Data Arrived at EDR: 08/14/2020	Telephone: 202-566-0250
Date Made Active in Reports: 11/04/2020	Last EDR Contact: 05/17/2021
Number of Days to Update: 82	Next Scheduled EDR Contact: 08/30/2021
	Data Release Frequency: Annually

SSTS: Section 7 Tracking Systems

Section 7 of the Federal Insecticide, Fungicide and Rodenticide Act, as amended (92 Stat. 829) requires all registered pesticide-producing establishments to submit a report to the Environmental Protection Agency by March 1st each year. Each establishment must report the types and amounts of pesticides, active ingredients and devices being produced, and those having been produced and sold or distributed in the past year.

Date of Government Version: 01/20/2021	Source: EPA
Date Data Arrived at EDR: 01/21/2021	Telephone: 202-564-4203
Date Made Active in Reports: 03/22/2021	Last EDR Contact: 04/20/2021
Number of Days to Update: 60	Next Scheduled EDR Contact: 08/02/2021
	Data Release Frequency: Annually

ROD: Records Of Decision

Record of Decision. ROD documents mandate a permanent remedy at an NPL (Superfund) site containing technical and health information to aid in the cleanup.

Date of Government Version: 04/27/2021	
Date Data Arrived at EDR: 05/03/2021	
Date Made Active in Reports: 05/19/2021	
Number of Days to Update: 16	

Source: EPA Telephone: 703-416-0223 Last EDR Contact: 06/29/2021 Next Scheduled EDR Contact: 09/13/2021 Data Release Frequency: Annually

RMP: Risk Management Plans

When Congress passed the Clean Air Act Amendments of 1990, it required EPA to publish regulations and guidance for chemical accident prevention at facilities using extremely hazardous substances. The Risk Management Program Rule (RMP Rule) was written to implement Section 112(r) of these amendments. The rule, which built upon existing industry codes and standards, requires companies of all sizes that use certain flammable and toxic substances to develop a Risk Management Program, which includes a(n): Hazard assessment that details the potential effects of an accidental release, an accident history of the last five years, and an evaluation of worst-case and alternative accidental releases; Prevention program that includes safety precautions and maintenance, monitoring, and employee training measures; and Emergency response program that spells out emergency health care, employee training measures and procedures for informing the public and response agencies (e.g the fire department) should an accident occur.

Date of Government Version: 01/22/2021 Date Data Arrived at EDR: 02/18/2021 Date Made Active in Reports: 05/11/2021 Number of Days to Update: 82

Source: Environmental Protection Agency Telephone: 202-564-8600 Last EDR Contact: 04/19/2021 Next Scheduled EDR Contact: 08/02/2021 Data Release Frequency: Varies

RAATS: RCRA Administrative Action Tracking System

RCRA Administration Action Tracking System. RAATS contains records based on enforcement actions issued under RCRA pertaining to major violators and includes administrative and civil actions brought by the EPA. For administration actions after September 30, 1995, data entry in the RAATS database was discontinued. EPA will retain a copy of the database for historical records. It was necessary to terminate RAATS because a decrease in agency resources made it impossible to continue to update the information contained in the database.

Date of Government Version: 04/17/1995 Date Data Arrived at EDR: 07/03/1995 Date Made Active in Reports: 08/07/1995 Number of Days to Update: 35

Source: EPA Telephone: 202-564-4104 Last EDR Contact: 06/02/2008 Next Scheduled EDR Contact: 09/01/2008 Data Release Frequency: No Update Planned

PRP: Potentially Responsible Parties

A listing of verified Potentially Responsible Parties

Date of Government Version: 12/30/2020	Source: EPA
Date Data Arrived at EDR: 01/14/2021	Telephone: 202-564-6023
Date Made Active in Reports: 03/05/2021	Last EDR Contact: 06/29/2021
Number of Days to Update: 50	Next Scheduled EDR Contact: 08/16/2021
	Data Release Frequency: Quarterly

PADS: PCB Activity Database System

PCB Activity Database. PADS Identifies generators, transporters, commercial storers and/or brokers and disposers of PCB's who are required to notify the EPA of such activities.

Date of Government Version: 11/19/2020	Source: EPA
Date Data Arrived at EDR: 01/08/2021	Telephone: 202-566-0500
Date Made Active in Reports: 03/22/2021	Last EDR Contact: 07/09/2021
Number of Days to Update: 73	Next Scheduled EDR Contact: 10/18/2021
Number of Days to Opdate. 75	Data Release Frequency: Annually

ICIS: Integrated Compliance Information System

The Integrated Compliance Information System (ICIS) supports the information needs of the national enforcement and compliance program as well as the unique needs of the National Pollutant Discharge Elimination System (NPDES) program.

Date of Government Version: 11/18/2016	Source: Environmental Protection Agency
Date Data Arrived at EDR: 11/23/2016	Telephone: 202-564-2501
Date Made Active in Reports: 02/10/2017	Last EDR Contact: 06/29/2021
Number of Days to Update: 79	Next Scheduled EDR Contact: 10/18/2021
	Data Release Frequency: No Update Planned

FTTS: FIFRA/ TSCA Tracking System - FIFRA (Federal Insecticide, Fungicide, & Rodenticide Act)/TSCA (Toxic Substances Control Act) FTTS tracks administrative cases and pesticide enforcement actions and compliance activities related to FIFRA, TSCA and EPCRA (Emergency Planning and Community Right-to-Know Act). To maintain currency, EDR contacts the Agency on a quarterly basis.

Date of Government Version: 04/09/2009	Source: EPA/Office of Prevention, Pesticides and Toxic Substances
Date Data Arrived at EDR: 04/16/2009	Telephone: 202-566-1667
Date Made Active in Reports: 05/11/2009	Last EDR Contact: 08/18/2017
Number of Days to Update: 25	Next Scheduled EDR Contact: 12/04/2017
	Data Release Frequency: No Update Planned

FTTS INSP: FIFRA/ TSCA Tracking System - FIFRA (Federal Insecticide, Fungicide, & Rodenticide Act)/TSCA (Toxic Substances Control Act) A listing of FIFRA/TSCA Tracking System (FTTS) inspections and enforcements.

Date of Government Version: 04/09/2009	Source: EPA
Date Data Arrived at EDR: 04/16/2009	Telephone: 202-566-1667
Date Made Active in Reports: 05/11/2009	Last EDR Contact: 08/18/2017
Number of Days to Update: 25	Next Scheduled EDR Contact: 12/04/2017
	Data Release Frequency: No Update Planned

MLTS: Material Licensing Tracking System

MLTS is maintained by the Nuclear Regulatory Commission and contains a list of approximately 8,100 sites which possess or use radioactive materials and which are subject to NRC licensing requirements. To maintain currency, EDR contacts the Agency on a quarterly basis.

Date of Government Version: 03/08/2021 Date Data Arrived at EDR: 03/11/2021 Date Made Active in Reports: 05/11/2021 Number of Days to Update: 61 Source: Nuclear Regulatory Commission Telephone: 301-415-7169 Last EDR Contact: 04/16/2021 Next Scheduled EDR Contact: 08/02/2021 Data Release Frequency: Quarterly

COAL ASH DOE: Steam-Electric Plant Operation Data

A listing of power plants that store ash in surface ponds.

Source: Department of Energy
Telephone: 202-586-8719
Last EDR Contact: 05/27/2021
Next Scheduled EDR Contact: 09/13/2021
Data Release Frequency: Varies

COAL ASH EPA: Coal Combustion Residues Surface Impoundments List A listing of coal combustion residues surface impoundments with high hazard potential ratings.

Date of Government Version: 01/12/2017 Date Data Arrived at EDR: 03/05/2019	Source: Environmental Protection Agency Telephone: N/A
Date Made Active in Reports: 11/11/2019	Last EDR Contact: 05/27/2021
Number of Days to Update: 251	Next Scheduled EDR Contact: 09/13/2021
	Data Release Frequency: Varies

PCB TRANSFORMER: PCB Transformer Registration Database
The database of PCB transformer registrations that includes all PCB registration submittals.

Date of Government Version: 09/13/2019 Date Data Arrived at EDR: 11/06/2019 Date Made Active in Reports: 02/10/2020 Number of Days to Update: 96

Source: Environmental Protection Agency Telephone: 202-566-0517 Last EDR Contact: 05/07/2021 Next Scheduled EDR Contact: 08/16/2021 Data Release Frequency: Varies

RADINFO: Radiation Information Database

The Radiation Information Database (RADINFO) contains information about facilities that are regulated by U.S. Environmental Protection Agency (EPA) regulations for radiation and radioactivity.

Date of Government Version: 07/01/2019	Source: Environmental Protection Agency
Date Data Arrived at EDR: 07/01/2019	Telephone: 202-343-9775
Date Made Active in Reports: 09/23/2019	Last EDR Contact: 06/22/2021
Number of Days to Update: 84	Next Scheduled EDR Contact: 10/11/2021
	Data Release Frequency: No Update Planned

HIST FTTS: FIFRA/TSCA Tracking System Administrative Case Listing

A complete administrative case listing from the FIFRA/TSCA Tracking System (FTTS) for all ten EPA regions. The information was obtained from the National Compliance Database (NCDB). NCDB supports the implementation of FIFRA (Federal Insecticide, Fungicide, and Rodenticide Act) and TSCA (Toxic Substances Control Act). Some EPA regions are now closing out records. Because of that, and the fact that some EPA regions are not providing EPA Headquarters with updated records, it was decided to create a HIST FTTS database. It included records that may not be included in the newer FTTS database updates. This database is no longer updated.

Date of Government Version: 10/19/2006 Date Data Arrived at EDR: 03/01/2007 Date Made Active in Reports: 04/10/2007 Number of Days to Update: 40

Source: Environmental Protection Agency Telephone: 202-564-2501 Last EDR Contact: 12/17/2007 Next Scheduled EDR Contact: 03/17/2008 Data Release Frequency: No Update Planned

HIST FTTS INSP: FIFRA/TSCA Tracking System Inspection & Enforcement Case Listing

A complete inspection and enforcement case listing from the FIFRA/TSCA Tracking System (FTTS) for all ten EPA regions. The information was obtained from the National Compliance Database (NCDB). NCDB supports the implementation of FIFRA (Federal Insecticide, Fungicide, and Rodenticide Act) and TSCA (Toxic Substances Control Act). Some EPA regions are now closing out records. Because of that, and the fact that some EPA regions are not providing EPA Headquarters with updated records, it was decided to create a HIST FTTS database. It included records that may not be included in the newer FTTS database updates. This database is no longer updated.

Date of Government Version: 10/19/2006 Source: Environmental Protection Agency Date Data Arrived at EDR: 03/01/2007 Telephone: 202-564-2501 Date Made Active in Reports: 04/10/2007 Last EDR Contact: 12/17/2008 Number of Days to Update: 40 Next Scheduled EDR Contact: 03/17/2008 Data Release Frequency: No Update Planned

DOT OPS: Incident and Accident Data

Department of Transporation, Office of Pipeline Safety Incident and Accident data.

Date of Government Version: 01/02/2020 Date Data Arrived at EDR: 01/28/2020 Date Made Active in Reports: 04/17/2020 Number of Days to Update: 80

Source: Department of Transporation, Office of Pipeline Safety Telephone: 202-366-4595 Last EDR Contact: 04/27/2021 Next Scheduled EDR Contact: 08/09/2021 Data Release Frequency: Quarterly

CONSENT: Superfund (CERCLA) Consent Decrees

Major legal settlements that establish responsibility and standards for cleanup at NPL (Superfund) sites. Released periodically by United States District Courts after settlement by parties to litigation matters.

Date of Government Version: 12/31/2020 Date Data Arrived at EDR: 01/13/2021 Date Made Active in Reports: 03/22/2021 Number of Days to Update: 68 Source: Department of Justice, Consent Decree Library Telephone: Varies Last EDR Contact: 07/02/2021 Next Scheduled EDR Contact: 10/18/2021 Data Release Frequency: Varies

BRS: Biennial Reporting System

The Biennial Reporting System is a national system administered by the EPA that collects data on the generation and management of hazardous waste. BRS captures detailed data from two groups: Large Quantity Generators (LQG) and Treatment, Storage, and Disposal Facilities.

Date of Government Version: 12/31/2017 Date Data Arrived at EDR: 06/22/2020 Date Made Active in Reports: 11/20/2020 Number of Days to Update: 151 Source: EPA/NTIS Telephone: 800-424-9346 Last EDR Contact: 06/21/2021 Next Scheduled EDR Contact: 10/04/2021 Data Release Frequency: Biennially

INDIAN RESERV: Indian Reservations

This map layer portrays Indian administered lands of the United States that have any area equal to or greater than 640 acres.

Date of Government Version: 12/31/2014
Date Data Arrived at EDR: 07/14/2015
Date Made Active in Reports: 01/10/2017
Number of Days to Update: 546

Source: USGS Telephone: 202-208-3710 Last EDR Contact: 07/02/2021 Next Scheduled EDR Contact: 10/18/2021 Data Release Frequency: Varies

FUSRAP: Formerly Utilized Sites Remedial Action Program

DOE established the Formerly Utilized Sites Remedial Action Program (FUSRAP) in 1974 to remediate sites where radioactive contamination remained from Manhattan Project and early U.S. Atomic Energy Commission (AEC) operations.

Date of Government Version: 08/08/2017 Date Data Arrived at EDR: 09/11/2018 Date Made Active in Reports: 09/14/2018 Number of Days to Update: 3 Source: Department of Energy Telephone: 202-586-3559 Last EDR Contact: 04/28/2021 Next Scheduled EDR Contact: 08/16/2021 Data Release Frequency: Varies

UMTRA: Uranium Mill Tailings Sites

Uranium ore was mined by private companies for federal government use in national defense programs. When the mills shut down, large piles of the sand-like material (mill tailings) remain after uranium has been extracted from the ore. Levels of human exposure to radioactive materials from the piles are low; however, in some cases tailings were used as construction materials before the potential health hazards of the tailings were recognized.

Date of Government Version: 08/30/2019	Source: Department of Energy
Date Data Arrived at EDR: 11/15/2019	Telephone: 505-845-0011
Date Made Active in Reports: 01/28/2020	Last EDR Contact: 05/21/2021
Number of Days to Update: 74	Next Scheduled EDR Contact: 08/30/2021
	Data Release Frequency: Varies

LEAD SMELTER 1: Lead Smelter Sites

A listing of former lead smelter site locations.

Date of Government Version: 04/27/2021	So
Date Data Arrived at EDR: 05/03/2021	Te
Date Made Active in Reports: 05/19/2021	La
Number of Days to Update: 16	Ne

Source: Environmental Protection Agency Telephone: 703-603-8787 Last EDR Contact: 06/29/2021 Next Scheduled EDR Contact: 10/11/2021 Data Release Frequency: Varies

LEAD SMELTER 2: Lead Smelter Sites

A list of several hundred sites in the U.S. where secondary lead smelting was done from 1931and 1964. These sites may pose a threat to public health through ingestion or inhalation of contaminated soil or dust

Date of Government Version: 04/05/2001 Date Data Arrived at EDR: 10/27/2010 Date Made Active in Reports: 12/02/2010 Number of Days to Update: 36 Source: American Journal of Public Health Telephone: 703-305-6451 Last EDR Contact: 12/02/2009 Next Scheduled EDR Contact: N/A Data Release Frequency: No Update Planned

US AIRS (AFS): Aerometric Information Retrieval System Facility Subsystem (AFS)

The database is a sub-system of Aerometric Information Retrieval System (AIRS). AFS contains compliance data on air pollution point sources regulated by the U.S. EPA and/or state and local air regulatory agencies. This information comes from source reports by various stationary sources of air pollution, such as electric power plants, steel mills, factories, and universities, and provides information about the air pollutants they produce. Action, air program, air program pollutant, and general level plant data. It is used to track emissions and compliance data from industrial plants.

Date of Government Version: 10/12/2016 Date Data Arrived at EDR: 10/26/2016 Date Made Active in Reports: 02/03/2017 Number of Days to Update: 100	Source: EPA Telephone: 202-564-2496 Last EDR Contact: 09/26/2017 Next Scheduled EDR Contact: 01/08/2018 Data Release Frequency: No Update Planned
US AIRS MINOR: Air Facility System Data A listing of minor source facilities.	
Date of Government Version: 10/12/2016 Date Data Arrived at EDR: 10/26/2016 Date Made Active in Reports: 02/03/2017 Number of Days to Update: 100	Source: EPA Telephone: 202-564-2496 Last EDR Contact: 09/26/2017 Next Scheduled EDR Contact: 01/08/2018 Data Release Frequency: No Update Planned
US MINES: Mines Master Index File Contains all mine identification numbers issu violation information.	ed for mines active or opened since 1971. The data also includes
Date of Government Version: 02/01/2021 Date Data Arrived at EDR: 02/24/2021 Date Made Active in Reports: 05/19/2021 Number of Days to Update: 84	Source: Department of Labor, Mine Safety and Health Administration Telephone: 303-231-5959 Last EDR Contact: 05/25/2021 Next Scheduled EDR Contact: 09/06/2021 Data Release Frequency: Semi-Annually

MINES VIOLATIONS: MSHA Violation Assessment Data

Mines violation and assessment information. Department of Labor, Mine Safety & Health Administration.

Date of Government Version: 05/27/2021	Source: DOL, Mine Safety & Health Admi
Date Data Arrived at EDR: 05/27/2021	Telephone: 202-693-9424
Date Made Active in Reports: 06/10/2021	Last EDR Contact: 07/01/2021
Number of Days to Update: 14	Next Scheduled EDR Contact: 09/13/2021 Data Release Frequency: Quarterly

US MINES 2: Ferrous and Nonferrous Metal Mines Database Listing

This map layer includes ferrous (ferrous metal mines are facilities that extract ferrous metals, such as iron ore or molybdenum) and nonferrous (Nonferrous metal mines are facilities that extract nonferrous metals, such as gold, silver, copper, zinc, and lead) metal mines in the United States.

Number of Days to Update: 78 Next Scheduled EDR Contact: 09/06/202	Date of Government Version: 05/06/2020 Date Data Arrived at EDR: 05/27/2020	Source: USGS Telephone: 703-648-7709	
	Date Made Active in Reports: 08/13/2020 Number of Days to Update: 78	Last EDR Contact: 05/27/2021 Next Scheduled EDR Contact: 09/06/2021 Data Release Frequency: Varies	

US MINES 3: Active Mines & Mineral Plants Database Listing

Active Mines and Mineral Processing Plant operations for commodities monitored by the Minerals Information Team of the USGS.

Date of Government Version: 04/14/2011 Date Data Arrived at EDR: 06/08/2011 Date Made Active in Reports: 09/13/2011 Number of Days to Update: 97 Source: USGS Telephone: 703-648-7709 Last EDR Contact: 05/27/2021 Next Scheduled EDR Contact: 09/06/2021 Data Release Frequency: Varies

ABANDONED MINES: Abandoned Mines

An inventory of land and water impacted by past mining (primarily coal mining) is maintained by OSMRE to provide information needed to implement the Surface Mining Control and Reclamation Act of 1977 (SMCRA). The inventory contains information on the location, type, and extent of AML impacts, as well as, information on the cost associated with the reclamation of those problems. The inventory is based upon field surveys by State, Tribal, and OSMRE program officials. It is dynamic to the extent that it is modified as new problems are identified and existing problems are reclaimed.

Date of Government Version: 03/23/2021 Date Data Arrived at EDR: 03/25/2021 Date Made Active in Reports: 06/17/2021 Number of Days to Update: 84 Source: Department of Interior Telephone: 202-208-2609 Last EDR Contact: 06/14/2021 Next Scheduled EDR Contact: 09/20/2021 Data Release Frequency: Quarterly

FINDS: Facility Index System/Facility Registry System

Facility Index System. FINDS contains both facility information and 'pointers' to other sources that contain more detail. EDR includes the following FINDS databases in this report: PCS (Permit Compliance System), AIRS (Aerometric Information Retrieval System), DOCKET (Enforcement Docket used to manage and track information on civil judicial enforcement cases for all environmental statutes), FURS (Federal Underground Injection Control), C-DOCKET (Criminal Docket System used to track criminal enforcement actions for all environmental statutes), FFIS (Federal Facilities Information System), STATE (State Environmental Laws and Statutes), and PADS (PCB Activity Data System).

Date of Government Version: 02/03/2021 Date Data Arrived at EDR: 03/03/2021 Date Made Active in Reports: 04/05/2021 Number of Days to Update: 33 Source: EPA Telephone: (415) 947-8000 Last EDR Contact: 05/18/2021 Next Scheduled EDR Contact: 09/13/2021 Data Release Frequency: Quarterly

ECHO: Enforcement & Compliance History Information

ECHO provides integrated compliance and enforcement information for about 800,000 regulated facilities nationwide.

Date of Government Version: 04/04/2021	Source: Environmental Protection Agency
Date Data Arrived at EDR: 04/06/2021	Telephone: 202-564-2280
Date Made Active in Reports: 06/25/2021	Last EDR Contact: 07/01/2021
Number of Days to Update: 80	Next Scheduled EDR Contact: 10/18/2021
	Data Release Frequency: Quarterly

UXO: Unexploded Ordnance Sites

A listing of unexploded ordnance site locations

Date of Government Version: 12/31/2018 Date Data Arrived at EDR: 07/02/2020 Date Made Active in Reports: 09/17/2020 Number of Days to Update: 77 Source: Department of Defense Telephone: 703-704-1564 Last EDR Contact: 07/07/2021 Next Scheduled EDR Contact: 10/25/2021 Data Release Frequency: Varies

DOCKET HWC: Hazardous Waste Compliance Docket Listing

A complete list of the Federal Agency Hazardous Waste Compliance Docket Facilities.

Date of Government Version: 11/03/2020 Date Data Arrived at EDR: 11/17/2020 Date Made Active in Reports: 02/09/2021 Number of Days to Update: 84	Source: Environmental Protection Agency Telephone: 202-564-0527 Last EDR Contact: 05/21/2021 Next Scheduled EDR Contact: 09/06/2021 Data Release Frequency: Varies
FUELS PROGRAM: EPA Fuels Program Register This listing includes facilities that are register Programs. All companies now are required to	ed under the Part 80 (Code of Federal Regulations) EPA Fuels
Date of Government Version: 02/17/2021 Date Data Arrived at EDR: 02/17/2021 Date Made Active in Reports: 03/22/2021 Number of Days to Update: 33	Source: EPA Telephone: 800-385-6164 Last EDR Contact: 05/14/2021 Next Scheduled EDR Contact: 08/30/2021 Data Release Frequency: Quarterly
CA BOND EXP. PLAN: Bond Expenditure Plan Department of Health Services developed a s Hazardous Substance Cleanup Bond Act fund	ite-specific expenditure plan as the basis for an appropriation of ds. It is not updated.
Date of Government Version: 01/01/1989 Date Data Arrived at EDR: 07/27/1994 Date Made Active in Reports: 08/02/1994 Number of Days to Update: 6	Source: Department of Health Services Telephone: 916-255-2118 Last EDR Contact: 05/31/1994 Next Scheduled EDR Contact: N/A Data Release Frequency: No Update Planned
CORTESE: "Cortese" Hazardous Waste & Substa The sites for the list are designated by the Sta Board (SWF/LS), and the Department of Toxi	ate Water Resource Control Board (LUST), the Integrated Waste
Date of Government Version: 03/22/2021 Date Data Arrived at EDR: 03/23/2021 Date Made Active in Reports: 06/10/2021 Number of Days to Update: 79	Source: CAL EPA/Office of Emergency Information Telephone: 916-323-3400 Last EDR Contact: 06/17/2021 Next Scheduled EDR Contact: 10/04/2021 Data Release Frequency: Quarterly
CUPA LIVERMORE-PLEASANTON: CUPA Facilit list of facilities associated with the various CL	
Date of Government Version: 05/01/2019 Date Data Arrived at EDR: 05/14/2019 Date Made Active in Reports: 07/17/2019 Number of Days to Update: 64	Source: Livermore-Pleasanton Fire Department Telephone: 925-454-2361 Last EDR Contact: 05/14/2021 Next Scheduled EDR Contact: 08/23/2021 Data Release Frequency: Varies
power laundries, family and commercial; garn	EPA ID numbers. These are facilities with certain SIC codes: nent pressing and cleaner's agents; linen supply; coin-operated laundries ; carpet and upholster cleaning; industrial launderers; laundry and
Date of Government Version: 03/01/2021 Date Data Arrived at EDR: 03/04/2021 Date Made Active in Reports: 05/20/2021 Number of Days to Update: 77	Source: Department of Toxic Substance Control Telephone: 916-327-4498 Last EDR Contact: 05/25/2021 Next Scheduled EDR Contact: 09/13/2021 Data Release Frequency: Annually

DRYCLEAN AVAQMD: Antelope Valley Air Quality Management District Drycleaner Listing A listing of dry cleaners in the Antelope Valley Air Quality Management District.

	Date of Government Version: 02/26/2021 Date Data Arrived at EDR: 03/02/2021 Date Made Active in Reports: 05/19/2021 Number of Days to Update: 78	Source: Antelope Valley Air Quality Management District Telephone: 661-723-8070 Last EDR Contact: 05/25/2021 Next Scheduled EDR Contact: 09/13/2021 Data Release Frequency: Varies
DRYCLEAN SOUTH COAST: South Coast Air Quality Management District Drycleaner Listing A listing of dry cleaners in the South Coast Air Quality Management District		
	Date of Government Version: 02/23/2021 Date Data Arrived at EDR: 02/25/2021 Date Made Active in Reports: 05/19/2021 Number of Days to Update: 83	Source: South Coast Air Quality Management District Telephone: 909-396-3211 Last EDR Contact: 05/18/2021 Next Scheduled EDR Contact: 09/06/2021 Data Release Frequency: Varies
EMI	Emissions Inventory Data Toxics and criteria pollutant emissions data col	lected by the ARB and local air pollution agencies.
	Date of Government Version: 12/31/2018 Date Data Arrived at EDR: 06/16/2020 Date Made Active in Reports: 08/28/2020 Number of Days to Update: 73	Source: California Air Resources Board Telephone: 916-322-2990 Last EDR Contact: 06/10/2021 Next Scheduled EDR Contact: 09/27/2021 Data Release Frequency: Varies
ENF	ENF: Enforcement Action Listing A listing of Water Board Enforcement Actions. Formal is everything except Oral/Verbal Communication, Notice or Violation, Expedited Payment Letter, and Staff Enforcement Letter.	
	Date of Government Version: 04/16/2021 Date Data Arrived at EDR: 04/20/2021 Date Made Active in Reports: 07/07/2021 Number of Days to Update: 78	Source: State Water Resoruces Control Board Telephone: 916-445-9379 Last EDR Contact: 04/20/2021 Next Scheduled EDR Contact: 08/02/2021 Data Release Frequency: Varies
Financial Assurance 1: Financial Assurance Information Listing Financial Assurance information		
	Date of Government Version: 04/14/2021 Date Data Arrived at EDR: 04/15/2021 Date Made Active in Reports: 07/06/2021 Number of Days to Update: 82	Source: Department of Toxic Substances Control Telephone: 916-255-3628 Last EDR Contact: 04/14/2021 Next Scheduled EDR Contact: 08/02/2021 Data Release Frequency: Varies
Financial Assurance 2: Financial Assurance Information Listing A listing of financial assurance information for solid waste facilities. Financial assurance is intended to ensure that resources are available to pay for the cost of closure, post-closure care, and corrective measures if the owner or operator of a regulated facility is unable or unwilling to pay.		
	Date of Government Version: 02/08/2021 Date Data Arrived at EDR: 02/12/2021 Date Made Active in Reports: 05/05/2021 Number of Days to Update: 82	Source: California Integrated Waste Management Board Telephone: 916-341-6066 Last EDR Contact: 05/05/2021 Next Scheduled EDR Contact: 08/23/2021 Data Release Frequency: Varies
HAZ	NET: Facility and Manifest Data Facility and Manifest Data. The data is extracted	d from the copies of hazardous waste manifests received each yea

Facility and Manifest Data. The data is extracted from the copies of hazardous waste manifests received each year by the DTSC. The annual volume of manifests is typically 700,000 - 1,000,000 annually, representing approximately 350,000 - 500,000 shipments. Data are from the manifests submitted without correction, and therefore many contain some invalid values for data elements such as generator ID, TSD ID, waste category, and disposal method. This database begins with calendar year 1993.

Date of Government Version: 12/31/2019 Date Data Arrived at EDR: 04/15/2020 Date Made Active in Reports: 07/02/2020 Number of Days to Update: 78 Source: California Environmental Protection Agency Telephone: 916-255-1136 Last EDR Contact: 07/09/2021 Next Scheduled EDR Contact: 10/18/2021 Data Release Frequency: Annually

ICE: ICE

Contains data pertaining to the Permitted Facilities with Inspections / Enforcements sites tracked in Envirostor.

Date of Government Version: 02/16/2021	Source: Department of Toxic Subsances Control
Date Data Arrived at EDR: 02/17/2021	Telephone: 877-786-9427
Date Made Active in Reports: 05/07/2021	Last EDR Contact: 05/14/2021
Number of Days to Update: 79	Next Scheduled EDR Contact: 08/30/2021
	Data Release Frequency: Quarterly

HIST CORTESE: Hazardous Waste & Substance Site List

The sites for the list are designated by the State Water Resource Control Board [LUST], the Integrated Waste Board [SWF/LS], and the Department of Toxic Substances Control [CALSITES]. This listing is no longer updated by the state agency.

Date of Government Version: 04/01/2001 Date Data Arrived at EDR: 01/22/2009 Date Made Active in Reports: 04/08/2009 Number of Days to Update: 76 Source: Department of Toxic Substances Control Telephone: 916-323-3400 Last EDR Contact: 01/22/2009 Next Scheduled EDR Contact: N/A Data Release Frequency: No Update Planned

HWP: EnviroStor Permitted Facilities Listing

Detailed information on permitted hazardous waste facilities and corrective action ("cleanups") tracked in EnviroStor.

Date of Government Version: 02/16/2021	Source: Department of Toxic Substances Control
Date Data Arrived at EDR: 02/17/2021	Telephone: 916-323-3400
Date Made Active in Reports: 05/10/2021	Last EDR Contact: 05/14/2021
Number of Days to Update: 82	Next Scheduled EDR Contact: 08/30/2021
	Data Release Frequency: Quarterly

HWT: Registered Hazardous Waste Transporter Database

A listing of hazardous waste transporters. In California, unless specifically exempted, it is unlawful for any person to transport hazardous wastes unless the person holds a valid registration issued by DTSC. A hazardous waste transporter registration is valid for one year and is assigned a unique registration number.

Date of Government Version: 04/05/2021	Source: Department of Toxic Substances Control
Date Data Arrived at EDR: 04/06/2021	Telephone: 916-440-7145
Date Made Active in Reports: 06/23/2021	Last EDR Contact: 07/01/2021
Number of Days to Update: 78	Next Scheduled EDR Contact: 10/18/2021
	Data Release Frequency: Quarterly

MINES: Mines Site Location Listing

A listing of mine site locations from the Office of Mine Reclamation.

Date of Government Version: 03/08/2021	Source: Department of Conservation
Date Data Arrived at EDR: 03/09/2021	Telephone: 916-322-1080
Date Made Active in Reports: 03/30/2021	Last EDR Contact: 06/03/2021
Number of Days to Update: 21	Next Scheduled EDR Contact: 09/20/2021
	Data Release Frequency: Quarterly

MWMP: Medical Waste Management Program Listing

The Medical Waste Management Program (MWMP) ensures the proper handling and disposal of medical waste by permitting and inspecting medical waste Offsite Treatment Facilities (PDF) and Transfer Stations (PDF) throughout the state. MWMP also oversees all Medical Waste Transporters.

Date of Government Version: 01/29/2021 Date Data Arrived at EDR: 03/03/2021 Date Made Active in Reports: 05/20/2021 Number of Days to Update: 78	Source: Department of Public Health Telephone: 916-558-1784 Last EDR Contact: 05/28/2021 Next Scheduled EDR Contact: 09/13/2021 Data Release Frequency: Varies	
NPDES: NPDES Permits Listing A listing of NPDES permits, including stormwater.		
Date of Government Version: 02/08/2021 Date Data Arrived at EDR: 02/09/2021 Date Made Active in Reports: 05/04/2021 Number of Days to Update: 84	Source: State Water Resources Control Board Telephone: 916-445-9379 Last EDR Contact: 05/11/2021 Next Scheduled EDR Contact: 08/23/2021 Data Release Frequency: Quarterly	
PEST LIC: Pesticide Regulation Licenses Listing A listing of licenses and certificates issued by the Department of Pesticide Regulation. The DPR issues licenses and/or certificates to: Persons and businesses that apply or sell pesticides; Pest control dealers and brokers; Persons who advise on agricultural pesticide applications.		
Date of Government Version: 03/02/2021 Date Data Arrived at EDR: 03/03/2021 Date Made Active in Reports: 05/20/2021 Number of Days to Update: 78	Source: Department of Pesticide Regulation Telephone: 916-445-4038 Last EDR Contact: 05/28/2021 Next Scheduled EDR Contact: 09/13/2021 Data Release Frequency: Quarterly	
PROC: Certified Processors Database A listing of certified processors.		
Date of Government Version: 03/09/2021 Date Data Arrived at EDR: 03/09/2021 Date Made Active in Reports: 03/31/2021 Number of Days to Update: 22	Source: Department of Conservation Telephone: 916-323-3836 Last EDR Contact: 06/04/2021 Next Scheduled EDR Contact: 09/20/2021 Data Release Frequency: Quarterly	
NOTIFY 65: Proposition 65 Records Listings of all Proposition 65 incidents reported to counties by the State Water Resources Control Board and the Regional Water Quality Control Board. This database is no longer updated by the reporting agency.		
Date of Government Version: 03/12/2021 Date Data Arrived at EDR: 03/16/2021 Date Made Active in Reports: 06/01/2021 Number of Days to Update: 77	Source: State Water Resources Control Board Telephone: 916-445-3846 Last EDR Contact: 06/08/2021 Next Scheduled EDR Contact: 09/27/2021 Data Release Frequency: No Update Planned	
UIC: UIC Listing A listing of wells identified as underground injection wells, in the California Oil and Gas Wells database.		
Date of Government Version: 03/08/2021 Date Data Arrived at EDR: 03/09/2021 Date Made Active in Reports: 03/31/2021 Number of Days to Update: 22	Source: Deaprtment of Conservation Telephone: 916-445-2408 Last EDR Contact: 06/03/2021 Next Scheduled EDR Contact: 09/20/2021 Data Release Frequency: Varies	
UIC GEO: Underground Injection Control Sites (GEOTRACKER) Underground control injection sites		
Date of Government Version: 03/08/2021 Date Data Arrived at EDR: 03/09/2021 Date Made Active in Reports: 03/30/2021 Number of Days to Lindate: 21	Source: State Water Resource Control Board Telephone: 866-480-1028 Last EDR Contact: 06/03/2021 Next Scheduled EDR Contact: 09/20/2021	

Next Scheduled EDR Contact: 09/20/2021 Data Release Frequency: Varies

Number of Days to Update: 21

WASTEWATER PITS: Oil Wastewater Pits Listing

Water officials discovered that oil producers have been dumping chemical-laden wastewater into hundreds of unlined pits that are operating without proper permits. Inspections completed by the Central Valley Regional Water Quality Control Board revealed the existence of previously unidentified waste sites. The water boards review found that more than one-third of the region's active disposal pits are operating without permission.

	Date of Government Version: 11/19/2019 Date Data Arrived at EDR: 01/07/2020 Date Made Active in Reports: 03/09/2020 Number of Days to Update: 62	Source: RWQCB, Central Valley Region Telephone: 559-445-5577 Last EDR Contact: 07/01/2021 Next Scheduled EDR Contact: 10/18/2021 Data Release Frequency: Varies
WDS: Waste Discharge System Sites which have been issued waste discharge requirements.		
	Date of Government Version: 06/19/2007 Date Data Arrived at EDR: 06/20/2007 Date Made Active in Reports: 06/29/2007 Number of Days to Update: 9	Source: State Water Resources Control Board Telephone: 916-341-5227 Last EDR Contact: 05/14/2021 Next Scheduled EDR Contact: 08/30/2021 Data Release Frequency: No Update Planned
	Well Investigation Program Case List Well Investigation Program case in the San Ga	briel and San Fernando Valley area.
	Date of Government Version: 07/03/2009 Date Data Arrived at EDR: 07/21/2009 Date Made Active in Reports: 08/03/2009 Number of Days to Update: 13	Source: Los Angeles Water Quality Control Board Telephone: 213-576-6726 Last EDR Contact: 06/15/2021 Next Scheduled EDR Contact: 10/04/2021 Data Release Frequency: No Update Planned
MILITARY PRIV SITES: Military Privatized Sites (GEOTRACKER) Military privatized sites		
	Date of Government Version: 03/08/2021 Date Data Arrived at EDR: 03/09/2021 Date Made Active in Reports: 03/30/2021 Number of Days to Update: 21	Source: State Water Resources Control Board Telephone: 866-480-1028 Last EDR Contact: 06/03/2021 Next Scheduled EDR Contact: 09/20/2021 Data Release Frequency: Varies
	IECT: Project Sites (GEOTRACKER) Projects sites	
	Date of Government Version: 03/08/2021 Date Data Arrived at EDR: 03/09/2021 Date Made Active in Reports: 03/30/2021 Number of Days to Update: 21	Source: State Water Resources Control Board Telephone: 866-480-1028 Last EDR Contact: 06/03/2021 Next Scheduled EDR Contact: 09/20/2021 Data Release Frequency: Varies
	WDR: Waste Discharge Requirements Listing In general, the Waste Discharge Requirements (WDRs) Program (sometimes also referred to as the "Non Chapter 15 (Non 15) Program") regulates point discharges that are exempt pursuant to Subsection 20090 of Title 27 and not subject to the Federal Water Pollution Control Act. Exemptions from Title 27 may be granted for nine categories of discharges (e.g., sewage, wastewater, etc.) that meet, and continue to meet, the preconditions listed for each specific exemption. The scope of the WDRs Program also includes the discharge of wastes classified as iner- pursuant to section 20230 of Title 27.	
	Date of Government Version: 03/09/2021	Source: State Water Resources Control Board

Date of Government Version: 03/09/2021 Date Data Arrived at EDR: 03/09/2021 Date Made Active in Reports: 03/31/2021 Number of Days to Update: 22 Source: State Water Resources Control Board Telephone: 916-341-5810 Last EDR Contact: 06/07/2021 Next Scheduled EDR Contact: 09/20/2021 Data Release Frequency: Quarterly

CIWQS: California Integrated Water Quality System

The California Integrated Water Quality System (CIWQS) is a computer system used by the State and Regional Water Quality Control Boards to track information about places of environmental interest, manage permits and other orders, track inspections, and manage violations and enforcement activities.

Date of Government Version: 11/30/2020	Source: State Water Resources Control Board
Date Data Arrived at EDR: 12/01/2020	Telephone: 866-794-4977
Date Made Active in Reports: 02/12/2021	Last EDR Contact: 05/19/2021
Number of Days to Update: 73	Next Scheduled EDR Contact: 09/13/2021
	Data Release Frequency: Varies

CERS: CalEPA Regulated Site Portal Data

The CalEPA Regulated Site Portal database combines data about environmentally regulated sites and facilities in California into a single database. It combines data from a variety of state and federal databases, and provides an overview of regulated activities across the spectrum of environmental programs for any given location in California. These activities include hazardous materials and waste, state and federal cleanups, impacted ground and surface waters, and toxic materials

Date of Government Version: 04/19/2021	Source: California Environmental Protection Agency
Date Data Arrived at EDR: 04/20/2021	Telephone: 916-323-2514
Date Made Active in Reports: 07/07/2021	Last EDR Contact: 04/20/2021
Number of Days to Update: 78	Next Scheduled EDR Contact: 08/02/2021
	Data Release Frequency: Varies

NON-CASE INFO: Non-Case Information Sites (GEOTRACKER) Non-Case Information sites

Date of Government Version: 03/08/2021 Date Data Arrived at EDR: 03/09/2021 Date Made Active in Reports: 03/30/2021 Number of Days to Update: 21

Source: State Water Resources Control Board Telephone: 866-480-1028 Last EDR Contact: 06/03/2021 Next Scheduled EDR Contact: 09/20/2021 Data Release Frequency: Varies

OTHER OIL GAS: Other Oil & Gas Projects Sites (GEOTRACKER)

Other Oil & Gas Projects sites

Date of Government Version: 03/08/2021 Date Data Arrived at EDR: 03/09/2021 Date Made Active in Reports: 03/30/2021 Number of Days to Update: 21

Source: State Water Resources Control Board Telephone: 866-480-1028 Last EDR Contact: 06/03/2021 Next Scheduled EDR Contact: 09/20/2021 Data Release Frequency: Varies

PROD WATER PONDS: Produced Water Ponds Sites (GEOTRACKER) Produced water ponds sites

Date of Government Version: 03/08/2021 Date Data Arrived at EDR: 03/09/2021 Date Made Active in Reports: 03/30/2021 Number of Days to Update: 21

Source: State Water Resources Control Board Telephone: 866-480-1028 Last EDR Contact: 06/03/2021 Next Scheduled EDR Contact: 09/20/2021 Data Release Frequency: Varies

SAMPLING POINT: Sampling Point ? Public Sites (GEOTRACKER) Sampling point - public sites

Date of Government Version: 03/08/2021 Date Data Arrived at EDR: 03/09/2021 Date Made Active in Reports: 03/30/2021 Number of Days to Update: 21

Source: State Water Resources Control Board Telephone: 866-480-1028 Last EDR Contact: 06/03/2021 Next Scheduled EDR Contact: 09/20/2021 Data Release Frequency: Varies

VELL STIM PROJ: Well Stimulation Project (GEOTRACKER) Includes areas of groundwater monitoring plans, a depiction of the monitoring network, and the facilities, boundaries, and subsurface characteristics of the oilfield and the features (oil and gas wells, produced water ponds, UIC wells, water supply wells, etc?) being monitored	
Date of Government Version: 03/08/2021 Date Data Arrived at EDR: 03/09/2021 Date Made Active in Reports: 03/30/2021 Number of Days to Update: 21	Source: State Water Resources Control Board Telephone: 866-480-1028 Last EDR Contact: 06/03/2021 Next Scheduled EDR Contact: 09/20/2021 Data Release Frequency: Varies
	tion system that contains data on National Pollutant Discharge Elimination S tracks the permit, compliance, and enforcement status of NPDES
Date of Government Version: 07/14/2011 Date Data Arrived at EDR: 08/05/2011 Date Made Active in Reports: 09/29/2011 Number of Days to Update: 55	Source: EPA, Office of Water Telephone: 202-564-2496 Last EDR Contact: 06/30/2021 Next Scheduled EDR Contact: 10/18/2021 Data Release Frequency: No Update Planned
PCS ENF: Enforcement data No description is available for this data	
Date of Government Version: 12/31/2014 Date Data Arrived at EDR: 02/05/2015 Date Made Active in Reports: 03/06/2015 Number of Days to Update: 29	Source: EPA Telephone: 202-564-2497 Last EDR Contact: 06/30/2021 Next Scheduled EDR Contact: 10/18/2021 Data Release Frequency: No Update Planned
MINES MRDS: Mineral Resources Data System Mineral Resources Data System	
Date of Government Version: 04/06/2018 Date Data Arrived at EDR: 10/21/2019 Date Made Active in Reports: 10/24/2019 Number of Days to Update: 3	Source: USGS Telephone: 703-648-6533 Last EDR Contact: 05/27/2021 Next Scheduled EDR Contact: 09/06/2021 Data Release Frequency: Varies
	ing System that stores ID number information since the early 1980s and s both manifest copies from the generator and destination facility.
Date of Government Version: 04/08/2021	Source: Department of Toxic Substances Control

Date of Government Version: 04/08/2021 Date Data Arrived at EDR: 04/09/2021 Date Made Active in Reports: 04/20/2021 Number of Days to Update: 11 Source: Department of Toxic Substances Control Telephone: 916-324-2444 Last EDR Contact: 06/29/2021 Next Scheduled EDR Contact: 10/18/2021 Data Release Frequency: Varies

PCS INACTIVE: Listing of Inactive PCS Permits

An inactive permit is a facility that has shut down or is no longer discharging.

Date of Government Version: 11/05/2014	Source: EPA
Date Data Arrived at EDR: 01/06/2015	Telephone: 202-564-2496
Date Made Active in Reports: 05/06/2015	Last EDR Contact: 06/30/2021
Number of Days to Update: 120	Next Scheduled EDR Contact: 10/18/2021
	Data Release Frequency: No Update Planned

EDR HIGH RISK HISTORICAL RECORDS

EDR Exclusive Records

EDR MGP: EDR Proprietary Manufactured Gas Plants

The EDR Proprietary Manufactured Gas Plant Database includes records of coal gas plants (manufactured gas plants) compiled by EDR's researchers. Manufactured gas sites were used in the United States from the 1800's to 1950's to produce a gas that could be distributed and used as fuel. These plants used whale oil, rosin, coal, or a mixture of coal, oil, and water that also produced a significant amount of waste. Many of the byproducts of the gas production, such as coal tar (oily waste containing volatile and non-volatile chemicals), sludges, oils and other compounds are potentially hazardous to human health and the environment. The byproduct from this process was frequently disposed of directly at the plant site and can remain or spread slowly, serving as a continuous source of soil and groundwater contamination.

Date of Government Version: N/A Date Data Arrived at EDR: N/A Date Made Active in Reports: N/A Number of Days to Update: N/A Source: EDR, Inc. Telephone: N/A Last EDR Contact: N/A Next Scheduled EDR Contact: N/A Data Release Frequency: No Update Planned

EDR Hist Auto: EDR Exclusive Historical Auto Stations

EDR has searched selected national collections of business directories and has collected listings of potential gas station/filling station/service station sites that were available to EDR researchers. EDR's review was limited to those categories of sources that might, in EDR's opinion, include gas station/filling station/service station establishments. The categories reviewed included, but were not limited to gas, gas station, gasoline station, filling station, auto, automobile repair, auto service station, service station, etc. This database falls within a category of information EDR classifies as "High Risk Historical Records", or HRHR. EDR's HRHR effort presents unique and sometimes proprietary data about past sites and operations that typically create environmental concerns, but may not show up in current government records searches.

Date of Government Version: N/A Date Data Arrived at EDR: N/A Date Made Active in Reports: N/A Number of Days to Update: N/A Source: EDR, Inc. Telephone: N/A Last EDR Contact: N/A Next Scheduled EDR Contact: N/A Data Release Frequency: Varies

EDR Hist Cleaner: EDR Exclusive Historical Cleaners

EDR has searched selected national collections of business directories and has collected listings of potential dry cleaner sites that were available to EDR researchers. EDR's review was limited to those categories of sources that might, in EDR's opinion, include dry cleaning establishments. The categories reviewed included, but were not limited to dry cleaners, cleaners, laundry, laundromat, cleaning/laundry, wash & dry etc. This database falls within a category of information EDR classifies as "High Risk Historical Records", or HRHR. EDR's HRHR effort presents unique and sometimes proprietary data about past sites and operations that typically create environmental concerns, but may not show up in current government records searches.

Date of Government Version: N/A Date Data Arrived at EDR: N/A Date Made Active in Reports: N/A Number of Days to Update: N/A Source: EDR, Inc. Telephone: N/A Last EDR Contact: N/A Next Scheduled EDR Contact: N/A Data Release Frequency: Varies

EDR RECOVERED GOVERNMENT ARCHIVES

Exclusive Recovered Govt. Archives

RGA LF: Recovered Government Archive Solid Waste Facilities List

The EDR Recovered Government Archive Landfill database provides a list of landfills derived from historical databases and includes many records that no longer appear in current government lists. Compiled from Records formerly available from the Department of Resources Recycling and Recovery in California.

Date of Government Version: N/A Date Data Arrived at EDR: 07/01/2013 Date Made Active in Reports: 01/13/2014 Number of Days to Update: 196 Source: Department of Resources Recycling and Recovery Telephone: N/A Last EDR Contact: 06/01/2012 Next Scheduled EDR Contact: N/A Data Release Frequency: Varies

RGA LUST: Recovered Government Archive Leaking Underground Storage Tank

The EDR Recovered Government Archive Leaking Underground Storage Tank database provides a list of LUST incidents derived from historical databases and includes many records that no longer appear in current government lists. Compiled from Records formerly available from the State Water Resources Control Board in California.

Date of Government Version: N/A Date Data Arrived at EDR: 07/01/2013 Date Made Active in Reports: 12/30/2013 Number of Days to Update: 182 Source: State Water Resources Control Board Telephone: N/A Last EDR Contact: 06/01/2012 Next Scheduled EDR Contact: N/A Data Release Frequency: Varies

COUNTY RECORDS

ALAMEDA COUNTY:

CS ALAMEDA: Contaminated Sites

A listing of contaminated sites overseen by the Toxic Release Program (oil and groundwater contamination from chemical releases and spills) and the Leaking Underground Storage Tank Program (soil and ground water contamination from leaking petroleum USTs).

Date of Government Version: 01/09/2019 Date Data Arrived at EDR: 01/11/2019 Date Made Active in Reports: 03/05/2019 Number of Days to Update: 53 Source: Alameda County Environmental Health Services Telephone: 510-567-6700 Last EDR Contact: 06/29/2021 Next Scheduled EDR Contact: 10/18/2021 Data Release Frequency: Semi-Annually

UST ALAMEDA: Underground Tanks

Underground storage tank sites located in Alameda county.

Date of Government Version: 03/17/2021	Source: Alameda County Environmental Health Services
Date Data Arrived at EDR: 03/18/2021	Telephone: 510-567-6700
Date Made Active in Reports: 03/25/2021	Last EDR Contact: 06/29/2021
Number of Days to Update: 7	Next Scheduled EDR Contact: 10/18/2021
	Data Release Frequency: Semi-Annually

AMADOR COUNTY:

CUPA AMADOR: CUPA Facility List Cupa Facility List

> Date of Government Version: 02/02/2021 Date Data Arrived at EDR: 02/04/2021 Date Made Active in Reports: 04/23/2021 Number of Days to Update: 78

Source: Amador County Environmental Health Telephone: 209-223-6439 Last EDR Contact: 05/25/2021 Next Scheduled EDR Contact: 08/16/2021 Data Release Frequency: Varies

BUTTE COUNTY:

CUPA BUTTE: CUPA Facility Listing Cupa facility list.

Date of Government Version: 04/21/2017 Date Data Arrived at EDR: 04/25/2017 Date Made Active in Reports: 08/09/2017 Number of Days to Update: 106 Source: Public Health Department Telephone: 530-538-7149 Last EDR Contact: 06/29/2021 Next Scheduled EDR Contact: 10/18/2021 Data Release Frequency: No Update Planned

CALVERAS COUNTY:

CUPA CALVERAS: CUPA Facility Listing Cupa Facility Listing

> Date of Government Version: 06/15/2021 Date Data Arrived at EDR: 06/16/2021 Date Made Active in Reports: 07/02/2021 Number of Days to Update: 16

Source: Calveras County Environmental Health Telephone: 209-754-6399 Last EDR Contact: 06/15/2021 Next Scheduled EDR Contact: 10/04/2021 Data Release Frequency: Quarterly

COLUSA COUNTY:

CUPA COLUSA: CUPA Facility List Cupa facility list.

> Date of Government Version: 04/06/2020 Date Data Arrived at EDR: 04/23/2020 Date Made Active in Reports: 07/10/2020 Number of Days to Update: 78

Source: Health & Human Services Telephone: 530-458-0396 Last EDR Contact: 04/27/2021 Next Scheduled EDR Contact: 08/16/2021 Data Release Frequency: Semi-Annually

CONTRA COSTA COUNTY:

SL CONTRA COSTA: Site List

List includes sites from the underground tank, hazardous waste generator and business plan/2185 programs.

Date of Government Version: 04/21/2021 Date Data Arrived at EDR: 04/22/2021 Date Made Active in Reports: 07/12/2021 Number of Days to Update: 81 Source: Contra Costa Health Services Department Telephone: 925-646-2286 Last EDR Contact: 04/20/2021 Next Scheduled EDR Contact: 08/09/2021 Data Release Frequency: Semi-Annually

DEL NORTE COUNTY:

CUPA DEL NORTE: CUPA Facility List Cupa Facility list

Date of Government Version: 12/17/2020 Date Data Arrived at EDR: 01/28/2021 Date Made Active in Reports: 04/16/2021 Number of Days to Update: 78 Source: Del Norte County Environmental Health Division Telephone: 707-465-0426 Last EDR Contact: 04/21/2021 Next Scheduled EDR Contact: 08/09/2021 Data Release Frequency: Varies

EL DORADO COUNTY:

CUPA EL DORADO: CUPA Facility List CUPA facility list.

Date of Government Version: 02/09/2021 Date Data Arrived at EDR: 02/11/2021 Date Made Active in Reports: 05/05/2021 Number of Days to Update: 83 Source: El Dorado County Environmental Management Department Telephone: 530-621-6623 Last EDR Contact: 05/05/2021 Next Scheduled EDR Contact: 08/09/2021 Data Release Frequency: Varies

FRESNO COUNTY:

CUPA FRESNO: CUPA Resources List

Certified Unified Program Agency. CUPA's are responsible for implementing a unified hazardous materials and hazardous waste management regulatory program. The agency provides oversight of businesses that deal with hazardous materials, operate underground storage tanks or aboveground storage tanks.

Date of Government Version: 01/14/2021 Date Data Arrived at EDR: 01/15/2021 Date Made Active in Reports: 04/05/2021 Number of Days to Update: 80 Source: Dept. of Community Health Telephone: 559-445-3271 Last EDR Contact: 06/23/2021 Next Scheduled EDR Contact: 10/11/2021 Data Release Frequency: Semi-Annually

GLENN COUNTY:

CUPA GLENN: CUPA Facility List Cupa facility list

> Date of Government Version: 01/22/2018 Date Data Arrived at EDR: 01/24/2018 Date Made Active in Reports: 03/14/2018 Number of Days to Update: 49

Source: Glenn County Air Pollution Control District Telephone: 830-934-6500 Last EDR Contact: 04/14/2021 Next Scheduled EDR Contact: 08/02/2021 Data Release Frequency: No Update Planned

HUMBOLDT COUNTY:

CUPA HUMBOLDT: CUPA Facility List CUPA facility list.

> Date of Government Version: 05/17/2021 Date Data Arrived at EDR: 05/18/2021 Date Made Active in Reports: 05/20/2021 Number of Days to Update: 2

Source: Humboldt County Environmental Health Telephone: N/A Last EDR Contact: 05/10/2021 Next Scheduled EDR Contact: 08/30/2021 Data Release Frequency: Semi-Annually

IMPERIAL COUNTY:

CUPA IMPERIAL: CUPA Facility List Cupa facility list.

> Date of Government Version: 04/14/2021 Date Data Arrived at EDR: 04/15/2021 Date Made Active in Reports: 07/06/2021 Number of Days to Update: 82

Source: San Diego Border Field Office Telephone: 760-339-2777 Last EDR Contact: 04/14/2021 Next Scheduled EDR Contact: 08/02/2021 Data Release Frequency: Varies

INYO COUNTY:

CUP	A INYO: CUPA Facility List Cupa facility list.	
	Date of Government Version: 04/02/2018 Date Data Arrived at EDR: 04/03/2018 Date Made Active in Reports: 06/14/2018 Number of Days to Update: 72	Source: Inyo County Environmental Health Services Telephone: 760-878-0238 Last EDR Contact: 05/11/2021 Next Scheduled EDR Contact: 08/30/2021 Data Release Frequency: Varies
KER	N COUNTY:	
CUP	A KERN: CUPA Facility List A listing of sites included in the Kern County H	azardous Material Business Plan.
	Date of Government Version: 10/29/2020 Date Data Arrived at EDR: 10/30/2020 Date Made Active in Reports: 01/15/2021 Number of Days to Update: 77	Source: Kern County Public Health Telephone: 661-321-3000 Last EDR Contact: 04/27/2021 Next Scheduled EDR Contact: 08/16/2021 Data Release Frequency: Varies
UST KERN: Underground Storage Tank Sites & Tank Listing Kern County Sites and Tanks Listing.		nk Listing
	Date of Government Version: 01/19/2021 Date Data Arrived at EDR: 01/21/2021 Date Made Active in Reports: 01/28/2021 Number of Days to Update: 7	Source: Kern County Environment Health Services Department Telephone: 661-862-8700 Last EDR Contact: 05/25/2021 Next Scheduled EDR Contact: 08/16/2021 Data Release Frequency: Quarterly
KING	GS COUNTY:	
CUP	for Environmental Protection established the u	ed Unified Program Agency database. California's Secretary nified hazardous materials and hazardous waste regulatory program ealth and Safety Code. The Unified Program consolidates the administration, s.
	Date of Government Version: 12/03/2020 Date Data Arrived at EDR: 01/26/2021 Date Made Active in Reports: 04/14/2021 Number of Days to Update: 78	Source: Kings County Department of Public Health Telephone: 559-584-1411 Last EDR Contact: 05/25/2021 Next Scheduled EDR Contact: 08/30/2021 Data Release Frequency: Varies
LAK	E COUNTY:	
CUP	A LAKE: CUPA Facility List Cupa facility list	
	Date of Government Version: 02/10/2021 Date Data Arrived at EDR: 02/12/2021 Date Made Active in Reports: 03/11/2021	Source: Lake County Environmental Health Telephone: 707-263-1164 Last EDR Contact: 07/06/2021

Next Scheduled EDR Contact: 10/25/2021 Data Release Frequency: Varies

LASSEN COUNTY:

Number of Days to Update: 27

(CUPA LASSEN: CUPA Facility List Cupa facility list		
	Date of Government Version: 07/31/2020 Date Data Arrived at EDR: 08/21/2020 Date Made Active in Reports: 11/09/2020 Number of Days to Update: 80	Source: Lassen County Environmental Health Telephone: 530-251-8528 Last EDR Contact: 06/04/2021 Next Scheduled EDR Contact: 08/02/2021 Data Release Frequency: Varies	
L	OS ANGELES COUNTY:		
ļ	AOCONCERN: Key Areas of Concerns in Los Angeles County San Gabriel Valley areas where VOC contamination is at or above the MCL as designated by region 9 EPA office. Date of Government Version: 3/30/2009 Exide Site area is a cleanup plan of lead-impacted soil surrounding the former Exide Facility as designated by the DTSC. Date of Government Version: 7/17/2017		
	Date of Government Version: 03/30/2009 Date Data Arrived at EDR: 03/31/2009 Date Made Active in Reports: 10/23/2009 Number of Days to Update: 206	Source: N/A Telephone: N/A Last EDR Contact: 06/08/2021 Next Scheduled EDR Contact: 09/27/2021 Data Release Frequency: No Update Planned	
ł	HMS LOS ANGELES: HMS: Street Number List Industrial Waste and Underground Storage Ta	ank Sites.	
	Date of Government Version: 04/08/2021 Date Data Arrived at EDR: 04/13/2021 Date Made Active in Reports: 06/28/2021 Number of Days to Update: 76	Source: Department of Public Works Telephone: 626-458-3517 Last EDR Contact: 06/29/2021 Next Scheduled EDR Contact: 10/18/2021 Data Release Frequency: Semi-Annually	
L	F LOS ANGELES: List of Solid Waste Facilities Solid Waste Facilities in Los Angeles County.		
	Date of Government Version: 04/12/2021 Date Data Arrived at EDR: 04/13/2021 Date Made Active in Reports: 06/28/2021 Number of Days to Update: 76	Source: La County Department of Public Works Telephone: 818-458-5185 Last EDR Contact: 07/09/2021 Next Scheduled EDR Contact: 10/25/2021 Data Release Frequency: Varies	
L	F LOS ANGELES CITY: City of Los Angeles Lanc Landfills owned and maintained by the City of		
	Date of Government Version: 01/01/2021 Date Data Arrived at EDR: 02/18/2021 Date Made Active in Reports: 05/10/2021 Number of Days to Update: 81	Source: Engineering & Construction Division Telephone: 213-473-7869 Last EDR Contact: 07/06/2021 Next Scheduled EDR Contact: 10/25/2021 Data Release Frequency: Varies	
L	OS ANGELES AST: Active & Inactive AST Invent A listing of active & inactive above ground pet Angeles.	ory roleum storage tank site locations, located in the City of Los	
	Date of Government Version: 06/01/2019 Date Data Arrived at EDR: 06/25/2019 Date Made Active in Reports: 08/22/2019 Number of Days to Undate: 58	Source: Los Angeles Fire Department Telephone: 213-978-3800 Last EDR Contact: 06/17/2021 Next Scheduled EDR Contact: 10/04/2021	

Next Scheduled EDR Contact: 10/04/2021

Data Release Frequency: Varies

Number of Days to Update: 58

LOS ANGELES CO LF METHANE: Methane Producing Landfills This data was created on April 30, 2012 to represent known disposal sites in Los Angeles County that may produce and emanate methane gas. The shapefile contains disposal sites within Los Angeles County that once accepted degradable refuse material. Information used to create this data was extracted from a landfill survey performed by County Engineers (Major Waste System Map, 1973) as well as historical records from CalRecycle, Regional Water Quality Control Board, and Los Angeles County Department of Public Health Date of Government Version: 02/04/2021 Date Data Arrived at EDR: 04/16/2021 Date Made Active in Reports: 04/21/2021 Number of Days to Update: 5 Date Release Frequency: No Update Planned

LOS ANGELES HM: Active & Inactive Hazardous Materials Inventory A listing of active & inactive hazardous materials facility locations, located in the City of Los Angeles.

Date of Government Version: 04/19/2021 Date Data Arrived at EDR: 06/17/2021 Date Made Active in Reports: 06/28/2021 Number of Days to Update: 11 Source: Los Angeles Fire Department Telephone: 213-978-3800 Last EDR Contact: 06/17/2021 Next Scheduled EDR Contact: 10/04/2021 Data Release Frequency: Varies

LOS ANGELES UST: Active & Inactive UST Inventory

A listing of active & inactive underground storage tank site locations and underground storage tank historical sites, located in the City of Los Angeles.

Date of Government Version: 06/01/2019 Date Data Arrived at EDR: 06/25/2019 Date Made Active in Reports: 08/22/2019 Number of Days to Update: 58 Source: Los Angeles Fire Department Telephone: 213-978-3800 Last EDR Contact: 06/17/2021 Next Scheduled EDR Contact: 10/04/2021 Data Release Frequency: Varies

SITE MIT LOS ANGELES: Site Mitigation List Industrial sites that have had some sort of spill or complaint.

Date of Government Version: 03/02/2021Source: CoDate Data Arrived at EDR: 04/16/2021Telephone:Date Made Active in Reports: 07/06/2021Last EDR CNumber of Days to Update: 81Next Scheck

Source: Community Health Services Telephone: 323-890-7806 Last EDR Contact: 07/09/2021 Next Scheduled EDR Contact: 10/25/2021 Data Release Frequency: Annually

UST EL SEGUNDO: City of El Segundo Underground Storage Tank Underground storage tank sites located in El Segundo city.

Date of Government Version: 01/21/2017 Date Data Arrived at EDR: 04/19/2017 Date Made Active in Reports: 05/10/2017 Number of Days to Update: 21 Source: City of El Segundo Fire Department Telephone: 310-524-2236 Last EDR Contact: 07/06/2021 Next Scheduled EDR Contact: 10/25/2021 Data Release Frequency: No Update Planned

UST LONG BEACH: City of Long Beach Underground Storage Tank Underground storage tank sites located in the city of Long Beach.

Date of Government Version: 04/22/2019Source: City of Long Beach Fire DepartmentDate Data Arrived at EDR: 04/23/2019Telephone: 562-570-2563Date Made Active in Reports: 06/27/2019Last EDR Contact: 04/14/2021Number of Days to Update: 65Next Scheduled EDR Contact: 08/02/2021Data Release Frequency: Varies

UST TORRANCE: City of Torrance Underground Storage Tank Underground storage tank sites located in the city of Torrance.

Date of Government Version: 09/11/2020 Date Data Arrived at EDR: 10/07/2020 Date Made Active in Reports: 12/23/2020 Number of Days to Update: 77 Source: City of Torrance Fire Department Telephone: 310-618-2973 Last EDR Contact: 04/23/2021 Next Scheduled EDR Contact: 08/02/2021 Data Release Frequency: Semi-Annually

MADERA COUNTY:

CUPA MADERA: CUPA Facility List

A listing of sites included in the county's Certified Unified Program Agency database. California's Secretary for Environmental Protection established the unified hazardous materials and hazardous waste regulatory program as required by chapter 6.11 of the California Health and Safety Code. The Unified Program consolidates the administration, permits, inspections, and enforcement activities.

Date of Government Version: 08/10/2020 Date Data Arrived at EDR: 08/12/2020 Date Made Active in Reports: 10/23/2020 Number of Days to Update: 72 Source: Madera County Environmental Health Telephone: 559-675-7823 Last EDR Contact: 05/12/2021 Next Scheduled EDR Contact: 08/30/2021 Data Release Frequency: Varies

MARIN COUNTY:

UST MARIN: Underground Storage Tank Sites Currently permitted USTs in Marin County.

> Date of Government Version: 09/26/2018 Date Data Arrived at EDR: 10/04/2018 Date Made Active in Reports: 11/02/2018 Number of Days to Update: 29

Source: Public Works Department Waste Management Telephone: 415-473-6647 Last EDR Contact: 06/22/2021 Next Scheduled EDR Contact: 10/11/2021 Data Release Frequency: No Update Planned

MENDOCINO COUNTY:

UST MENDOCINO: Mendocino County UST Database A listing of underground storage tank locations in Mendocino County.

Date of Government Version: 03/24/2021 Date Data Arrived at EDR: 04/07/2021 Date Made Active in Reports: 06/24/2021 Number of Days to Update: 78 Source: Department of Public Health Telephone: 707-463-4466 Last EDR Contact: 05/18/2021 Next Scheduled EDR Contact: 09/06/2021 Data Release Frequency: Annually

MERCED COUNTY:

CUPA MERCED: CUPA Facility List CUPA facility list.

Date of Government Version: 02/04/2021 Date Data Arrived at EDR: 02/09/2021 Date Made Active in Reports: 02/18/2021 Number of Days to Update: 9 Source: Merced County Environmental Health Telephone: 209-381-1094 Last EDR Contact: 05/12/2021 Next Scheduled EDR Contact: 08/30/2021 Data Release Frequency: Varies

MONO COUNTY:

CUPA MONO: CUPA Facility List CUPA Facility List

Date of Government Version: 02/22/2021 Date Data Arrived at EDR: 03/02/2021 Date Made Active in Reports: 05/19/2021 Number of Days to Update: 78 Source: Mono County Health Department Telephone: 760-932-5580 Last EDR Contact: 06/02/2021 Next Scheduled EDR Contact: 09/06/3021 Data Release Frequency: Varies

MONTEREY COUNTY:

CUPA MONTEREY: CUPA Facility Listing

CUPA Program listing from the Environmental Health Division.

Date of Government Version: 06/23/2021 Date Data Arrived at EDR: 06/23/2021 Date Made Active in Reports: 06/24/2021 Number of Days to Update: 1 Source: Monterey County Health Department Telephone: 831-796-1297 Last EDR Contact: 06/22/2021 Next Scheduled EDR Contact: 10/11/2021 Data Release Frequency: Varies

NAPA COUNTY:

LUST NAPA: Sites With Reported Contamination

A listing of leaking underground storage tank sites located in Napa county.

Date of Government Version: 01/09/2017 Date Data Arrived at EDR: 01/11/2017 Date Made Active in Reports: 03/02/2017 Number of Days to Update: 50 Source: Napa County Department of Environmental Management Telephone: 707-253-4269 Last EDR Contact: 05/18/2021 Next Scheduled EDR Contact: 09/06/2021 Data Release Frequency: No Update Planned

UST NAPA: Closed and Operating Underground Storage Tank Sites Underground storage tank sites located in Napa county.

Date of Government Version: 09/05/2019	Source: Napa County Department of Environmental Management
Date Data Arrived at EDR: 09/09/2019	Telephone: 707-253-4269
Date Made Active in Reports: 10/31/2019	Last EDR Contact: 05/18/2021
Number of Days to Update: 52	Next Scheduled EDR Contact: 09/06/2021
	Data Release Frequency: No Update Planned

NEVADA COUNTY:

CUPA NEVADA: CUPA Facility List CUPA facility list.

Date of Government Version: 02/03/2021 Date Data Arrived at EDR: 02/04/2021 Date Made Active in Reports: 04/23/2021 Number of Days to Update: 78 Source: Community Development Agency Telephone: 530-265-1467 Last EDR Contact: 04/21/2021 Next Scheduled EDR Contact: 08/09/2021 Data Release Frequency: Varies

ORANGE COUNTY:

IND_SITE ORANGE: List of Industrial Site Cleanups Petroleum and non-petroleum spills.

Date of Government Version: 02/01/2021 Date Data Arrived at EDR: 02/04/2021 Date Made Active in Reports: 04/23/2021 Number of Days to Update: 78 Source: Health Care Agency Telephone: 714-834-3446 Last EDR Contact: 04/29/2021 Next Scheduled EDR Contact: 08/16/2021 Data Release Frequency: Annually

LUST ORANGE: List of Underground Storage Tank Cleanups Orange County Underground Storage Tank Cleanups (LUST).

Date of Government Version: 03/01/2021	Source: Health Care Agency	
Date Data Arrived at EDR: 05/03/2021	Telephone: 714-834-3446	
Date Made Active in Reports: 05/12/2021	Last EDR Contact: 04/29/2021	
Number of Days to Update: 9	Next Scheduled EDR Contact: 08/16/2021	
	Data Release Frequency: Quarterly	
TODANICE, List of Lindenman and Changes Texts Facilities		

UST ORANGE: List of Underground Storage Tank Facilities Orange County Underground Storage Tank Facilities (UST).

Date of Government Version: 02/01/2021 Date Data Arrived at EDR: 02/02/2021 Date Made Active in Reports: 04/20/2021 Number of Days to Update: 77 Source: Health Care Agency Telephone: 714-834-3446 Last EDR Contact: 04/30/2021 Next Scheduled EDR Contact: 08/16/2021 Data Release Frequency: Quarterly

PLACER COUNTY:

MS PLACER: Master List of Facilities

List includes aboveground tanks, underground tanks and cleanup sites.

Date of Government Version: 05/25/2021 Date Data Arrived at EDR: 05/26/2021 Date Made Active in Reports: 06/01/2021 Number of Days to Update: 6 Source: Placer County Health and Human Services Telephone: 530-745-2363 Last EDR Contact: 05/25/2021 Next Scheduled EDR Contact: 09/13/2021 Data Release Frequency: Semi-Annually

PLUMAS COUNTY:

CUPA PLUMAS: CUPA Facility List Plumas County CUPA Program facilities.

> Date of Government Version: 03/31/2019 Date Data Arrived at EDR: 04/23/2019 Date Made Active in Reports: 06/26/2019 Number of Days to Update: 64

Source: Plumas County Environmental Health Telephone: 530-283-6355 Last EDR Contact: 04/14/2021 Next Scheduled EDR Contact: 08/02/2021 Data Release Frequency: Varies

RIVERSIDE COUNTY:

LUST RIVERSIDE: Listing of Underground Tank Cleanup Sites Riverside County Underground Storage Tank Cleanup Sites (LUST).

Date of Government Version: 01/13/2021 Date Data Arrived at EDR: 01/14/2021 Date Made Active in Reports: 03/10/2021 Number of Days to Update: 55 Source: Department of Environmental Health Telephone: 951-358-5055 Last EDR Contact: 06/08/2021 Next Scheduled EDR Contact: 09/27/2021 Data Release Frequency: Quarterly

UST RIVERSIDE: Underground Storage Tank Tank List Underground storage tank sites located in Riverside county.

Date of Government Version: 01/13/2021	Source: Department of Environmental Health
Date Data Arrived at EDR: 01/14/2021	Telephone: 951-358-5055
Date Made Active in Reports: 03/10/2021	Last EDR Contact: 06/07/2021
Number of Days to Update: 55	Next Scheduled EDR Contact: 09/27/2021
	Data Release Frequency: Quarterly

SACRAMENTO COUNTY:

CS SACRAMENTO: Toxic Site Clean-Up List

List of sites where unauthorized releases of potentially hazardous materials have occurred.

Date of Government Version: 03/30/2021 Date Data Arrived at EDR: 04/01/2021 Date Made Active in Reports: 06/23/2021 Number of Days to Update: 83 Source: Sacramento County Environmental Management Telephone: 916-875-8406 Last EDR Contact: 07/01/2021 Next Scheduled EDR Contact: 10/11/2021 Data Release Frequency: Quarterly

ML SACRAMENTO: Master Hazardous Materials Facility List

Any business that has hazardous materials on site - hazardous material storage sites, underground storage tanks, waste generators.

Date of Government Version: 03/30/2021		
Date Data Arrived at EDR: 04/01/2021		
Date Made Active in Reports: 06/25/2021		
Number of Days to Update: 85		

Source: Sacramento County Environmental Management Telephone: 916-875-8406 Last EDR Contact: 06/23/2021 Next Scheduled EDR Contact: 10/11/2021 Data Release Frequency: Quarterly

SAN BENITO COUNTY:

```
CUPA SAN BENITO: CUPA Facility List
Cupa facility list
```

Date of Government Version: 04/28/2021 Date Data Arrived at EDR: 04/29/2021 Date Made Active in Reports: 05/03/2021 Number of Days to Update: 4 Source: San Benito County Environmental Health Telephone: N/A Last EDR Contact: 04/27/2021 Next Scheduled EDR Contact: 08/16/2021 Data Release Frequency: Varies

SAN BERNARDINO COUNTY:

PERMITS SAN BERNARDINO: Hazardous Material Permits

This listing includes underground storage tanks, medical waste handlers/generators, hazardous materials handlers, hazardous waste generators, and waste oil generators/handlers.

Date of Government Version: 05/19/2021	Source: San Bernardino County Fire Department Hazardous Materials Division
Date Data Arrived at EDR: 05/19/2021	Telephone: 909-387-3041
Date Made Active in Reports: 06/07/2021	Last EDR Contact: 05/03/2021
Number of Days to Update: 19	Next Scheduled EDR Contact: 08/16/2021
	Data Release Frequency: Quarterly

SAN DIEGO COUNTY:

HMMD SAN DIEGO: Hazardous Materials Management Division Database

The database includes: HE58 - This report contains the business name, site address, business phone number, establishment 'H' permit number, type of permit, and the business status. HE17 - In addition to providing the same information provided in the HE58 listing, HE17 provides inspection dates, violations received by the establishment, hazardous waste generated, the guantity, method of storage, treatment/disposal of waste and the hauler, and information on underground storage tanks. Unauthorized Release List - Includes a summary of environmental contamination cases in San Diego County (underground tank cases, non-tank cases, groundwater contamination, and soil contamination are included.)

Date of Government Version: 03/02/2021 Date Data Arrived at EDR: 03/03/2021 Date Made Active in Reports: 05/21/2021 Number of Days to Update: 79	Source: Hazardous Materials Management Division Telephone: 619-338-2268 Last EDR Contact: 05/28/2021 Next Scheduled EDR Contact: 09/13/2021 Data Release Frequency: Quarterly
LF SAN DIEGO: Solid Waste Facilities San Diego County Solid Waste Facilities.	
Date of Government Version: 10/01/2020 Date Data Arrived at EDR: 11/23/2020 Date Made Active in Reports: 02/08/2021 Number of Days to Update: 77	Source: Department of Health Services Telephone: 619-338-2209 Last EDR Contact: 05/21/2021 Next Scheduled EDR Contact: 08/02/2021

SAN DIEGO CO LOP: Local Oversight Program Listing

A listing of all LOP release sites that are or were under the County of San Diego's jurisdiction. Included are closed or transferred cases, open cases, and cases that did not have a case type indicated. The cases without a case type are mostly complaints; however, some of them could be LOP cases.

Date of Government Version: 07/14/2020 Date Data Arrived at EDR: 07/16/2020 Date Made Active in Reports: 09/29/2020 Number of Days to Update: 75

Source: Department of Environmental Health Telephone: 858-505-6874 Last EDR Contact: 04/14/2021 Next Scheduled EDR Contact: 08/02/2021 Data Release Frequency: Varies

Data Release Frequency: Varies

SAN DIEGO CO SAM: Environmental Case Listing

The listing contains all underground tank release cases and projects pertaining to properties contaminated with hazardous substances that are actively under review by the Site Assessment and Mitigation Program.

Date of Government Version: 03/23/2010 Date Data Arrived at EDR: 06/15/2010 Date Made Active in Reports: 07/09/2010 Number of Days to Update: 24

Source: San Diego County Department of Environmental Health Telephone: 619-338-2371 Last EDR Contact: 05/25/2021 Next Scheduled EDR Contact: 09/13/2021 Data Release Frequency: No Update Planned

SAN FRANCISCO COUNTY:

CUPA SAN FRANCISCO CO: CUPA Facility Listing Cupa facilities

> Date of Government Version: 02/11/2021 Date Data Arrived at EDR: 02/11/2021 Date Made Active in Reports: 05/05/2021 Number of Days to Update: 83

Source: San Francisco County Department of Environmental Health Telephone: 415-252-3896 Last EDR Contact: 04/27/2021 Next Scheduled EDR Contact: 08/16/2021 Data Release Frequency: Varies

LUST SAN FRANCISCO: Local Oversite Facilities

A listing of leaking underground storage tank sites located in San Francisco county.

Date of Government Version: 09/19/2008 Date Data Arrived at EDR: 09/19/2008 Date Made Active in Reports: 09/29/2008 Number of Days to Update: 10 Source: Department Of Public Health San Francisco County Telephone: 415-252-3920 Last EDR Contact: 04/27/2021 Next Scheduled EDR Contact: 08/16/2021 Data Release Frequency: No Update Planned

UST SAN FRANCISCO: Underground Storage Tank Information Underground storage tank sites located in San Francisco county.

Date of Government Version: 02/11/2021	Source: Department of Public Health
Date Data Arrived at EDR: 02/11/2021	Telephone: 415-252-3920
Date Made Active in Reports: 05/05/2021	Last EDR Contact: 04/27/2021
Number of Days to Update: 83	Next Scheduled EDR Contact: 08/16/2021
	Data Release Frequency: Quarterly

SAN JOAQUIN COUNTY:

UST SAN JOAQUIN: San Joaquin Co. UST A listing of underground storage tank locations in San Joaquin county.

Date of Government Version: 06/22/2018 Date Data Arrived at EDR: 06/26/2018	Source: Environmental Health Department Telephone: N/A
Date Made Active in Reports: 07/11/2018	Last EDR Contact: 06/08/2021
Number of Days to Update: 15	Next Scheduled EDR Contact: 09/27/2021
	Data Release Frequency: No Update Planned

SAN LUIS OBISPO COUNTY:

CUPA SAN LUIS OBISPO: CUPA Facility List Cupa Facility List.

> Date of Government Version: 05/07/2021 Date Data Arrived at EDR: 05/11/2021 Date Made Active in Reports: 05/14/2021 Number of Days to Update: 3

Source: San Luis Obispo County Public Health Department Telephone: 805-781-5596 Last EDR Contact: 05/06/2021 Next Scheduled EDR Contact: 08/30/2021 Data Release Frequency: Varies

SAN MATEO COUNTY:

BI SAN MATEO: Business Inventory

List includes Hazardous Materials Business Plan, hazardous waste generators, and underground storage tanks.

Date of Government Version: 02/20/2020	Source: San Mateo County Environmental Health Services Division
Date Data Arrived at EDR: 02/20/2020	Telephone: 650-363-1921
Date Made Active in Reports: 04/24/2020	Last EDR Contact: 06/10/2021
Number of Days to Update: 64	Next Scheduled EDR Contact: 09/20/2021
	Data Release Frequency: Annually
	,

LUST SAN MATEO: Fuel Leak List

A listing of leaking underground storage tank sites located in San Mateo county.

Date of Government Version: 03/29/2019	Source: San Mateo County Environmental Health Services Division
Date Data Arrived at EDR: 03/29/2019	Telephone: 650-363-1921
Date Made Active in Reports: 05/29/2019	Last EDR Contact: 06/02/2021
Number of Days to Update: 61	Next Scheduled EDR Contact: 09/20/2021
	Data Release Frequency: No Update Planned

SANTA BARBARA COUNTY:

CUPA SANTA BARBARA: CUPA Facility Listing

	CUPA Program Listing from the Environmental Health Services division.		
	Date of Government Version: 09/08/2011 Date Data Arrived at EDR: 09/09/2011 Date Made Active in Reports: 10/07/2011 Number of Days to Update: 28	Source: Santa Barbara County Public Health Department Telephone: 805-686-8167 Last EDR Contact: 05/12/2021 Next Scheduled EDR Contact: 08/30/2021 Data Release Frequency: No Update Planned	
SAN	TA CLARA COUNTY:		
CUP	A SANTA CLARA: Cupa Facility List Cupa facility list		
	Date of Government Version: 02/24/2021 Date Data Arrived at EDR: 02/26/2021 Date Made Active in Reports: 05/19/2021 Number of Days to Update: 82	Source: Department of Environmental Health Telephone: 408-918-1973 Last EDR Contact: 05/12/2021 Next Scheduled EDR Contact: 08/30/2021 Data Release Frequency: Varies	
HIST	T LUST SANTA CLARA: HIST LUST - Fuel Leak Site Activity Report A listing of open and closed leaking underground storage tanks. This listing is no longer updated by the county Leaking underground storage tanks are now handled by the Department of Environmental Health.		
	Date of Government Version: 03/29/2005 Date Data Arrived at EDR: 03/30/2005 Date Made Active in Reports: 04/21/2005 Number of Days to Update: 22	Source: Santa Clara Valley Water District Telephone: 408-265-2600 Last EDR Contact: 03/23/2009 Next Scheduled EDR Contact: 06/22/2009 Data Release Frequency: No Update Planned	
LUS	SANTA CLARA: LOP Listing listing of leaking underground storage tanks located in Santa Clara county.		
	Date of Government Version: 03/03/2014 Date Data Arrived at EDR: 03/05/2014 Date Made Active in Reports: 03/18/2014 Number of Days to Update: 13	Source: Department of Environmental Health Telephone: 408-918-3417 Last EDR Contact: 05/18/2021 Next Scheduled EDR Contact: 09/06/2021 Data Release Frequency: No Update Planned	
SAN	SAN JOSE HAZMAT: Hazardous Material Facilities Hazardous material facilities, including underground storage tank sites.		

Date of Government Version: 11/03/2020 Date Data Arrived at EDR: 11/05/2020 Date Made Active in Reports: 01/26/2021 Number of Days to Update: 82 Source: City of San Jose Fire Department Telephone: 408-535-7694 Last EDR Contact: 05/21/2021 Next Scheduled EDR Contact: 08/16/2021 Data Release Frequency: Annually

SANTA CRUZ COUNTY:

CUPA SANTA CRUZ: CUPA Facility List CUPA facility listing.

Date of Government Version: 01/21/2017 Date Data Arrived at EDR: 02/22/2017 Date Made Active in Reports: 05/23/2017 Number of Days to Update: 90 Source: Santa Cruz County Environmental Health Telephone: 831-464-2761 Last EDR Contact: 05/12/2021 Next Scheduled EDR Contact: 08/30/2021 Data Release Frequency: Varies

SHASTA COUNTY:

CUPA SHASTA: CUPA Facility List Cupa Facility List.	
Date of Government Version: 06/15/2017 Date Data Arrived at EDR: 06/19/2017 Date Made Active in Reports: 08/09/2017 Number of Days to Update: 51	Source: Shasta County Department of Resource Management Telephone: 530-225-5789 Last EDR Contact: 05/12/2021 Next Scheduled EDR Contact: 08/30/2021 Data Release Frequency: Varies
SOLANO COUNTY:	
LUST SOLANO: Leaking Underground Storage Ta A listing of leaking underground storage tank	
Date of Government Version: 06/04/2019 Date Data Arrived at EDR: 06/06/2019 Date Made Active in Reports: 08/13/2019 Number of Days to Update: 68	Source: Solano County Department of Environmental Management Telephone: 707-784-6770 Last EDR Contact: 05/25/2021 Next Scheduled EDR Contact: 09/13/2021 Data Release Frequency: No Update Planned
UST SOLANO: Underground Storage Tanks Underground storage tank sites located in Sc	plano county.
Date of Government Version: 03/23/2021 Date Data Arrived at EDR: 03/25/2021 Date Made Active in Reports: 06/10/2021 Number of Days to Update: 77	Source: Solano County Department of Environmental Management Telephone: 707-784-6770 Last EDR Contact: 06/22/2021 Next Scheduled EDR Contact: 09/12/2021 Data Release Frequency: Quarterly
SONOMA COUNTY:	
CUPA SONOMA: Cupa Facility List Cupa Facility list	
Date of Government Version: 12/15/2020 Date Data Arrived at EDR: 12/16/2020 Date Made Active in Reports: 12/23/2020 Number of Days to Update: 7	Source: County of Sonoma Fire & Emergency Services Department Telephone: 707-565-1174 Last EDR Contact: 06/28/2021 Next Scheduled EDR Contact: 10/04/2021 Data Release Frequency: Varies
LUST SONOMA: Leaking Underground Storage T A listing of leaking underground storage tank	
Date of Government Version: 04/01/2021 Date Data Arrived at EDR: 04/01/2021 Date Made Active in Reports: 06/23/2021 Number of Days to Update: 83	Source: Department of Health Services Telephone: 707-565-6565 Last EDR Contact: 06/15/2021 Next Scheduled EDR Contact: 10/04/2021 Data Release Frequency: Quarterly
STANISLAUS COUNTY:	
CUPA STANISLAUS: CUPA Facility List Cupa facility list	
Date of Government Version: 02/09/2021 Date Data Arrived at EDR: 02/11/2021 Date Made Active in Reports: 05/05/2021 Number of Days to Update: 83	Source: Stanislaus County Department of Ennvironmental Protection Telephone: 209-525-6751 Last EDR Contact: 07/06/2021 Next Scheduled EDR Contact: 10/25/2021 Data Release Frequency: Varies

SUTTER COUNTY:

UST SUTTER: Underground Storage Tanks Underground storage tank sites located in Sutter county.

Date of Government Version: 03/01/2021 Date Data Arrived at EDR: 03/02/2021 Date Made Active in Reports: 05/19/2021

Source: Sutter County Environmental Health Services Telephone: 530-822-7500 Last EDR Contact: 05/25/2021 Next Scheduled EDR Contact: 09/13/2021 Data Release Frequency: Semi-Annually

TEHAMA COUNTY:

CUPA TEHAMA: CUPA Facility List Cupa facilities

Number of Days to Update: 78

Date of Government Version: 01/13/2021 Date Data Arrived at EDR: 01/14/2021 Date Made Active in Reports: 04/06/2021 Number of Days to Update: 82

Source: Tehama County Department of Environmental Health Telephone: 530-527-8020 Last EDR Contact: 04/27/2021 Next Scheduled EDR Contact: 08/16/2021 Data Release Frequency: Varies

Source: Department of Toxic Substances Control

Next Scheduled EDR Contact: 08/02/2021

Telephone: 760-352-0381

Last EDR Contact: 04/14/2021

Data Release Frequency: Varies

TRINITY COUNTY:

CUPA TRINITY: CUPA Facility List Cupa facility list

> Date of Government Version: 04/14/2021 Date Data Arrived at EDR: 04/15/2021 Date Made Active in Reports: 07/06/2021 Number of Days to Update: 82

TULARE COUNTY:

CUPA TULARE: CUPA Facility List Cupa program facilities

> Date of Government Version: 02/02/2021 Date Data Arrived at EDR: 02/04/2021 Date Made Active in Reports: 04/23/2021 Number of Days to Update: 78

Source: Tulare County Environmental Health Services Division Telephone: 559-624-7400 Last EDR Contact: 04/27/2021 Next Scheduled EDR Contact: 08/16/2021 Data Release Frequency: Varies

TUOLUMNE COUNTY:

CUPA TUOLUMNE: CUPA Facility List Cupa facility list

> Date of Government Version: 04/23/2018 Date Data Arrived at EDR: 04/25/2018 Date Made Active in Reports: 06/25/2018 Number of Days to Update: 61

Source: Divison of Environmental Health Telephone: 209-533-5633 Last EDR Contact: 04/14/2021 Next Scheduled EDR Contact: 08/02/2021 Data Release Frequency: Varies

VENTURA COUNTY:

BWT VENTURA: Business Plan, Hazardous Waste The BWT list indicates by site address whethe Producer (W), and/or Underground Tank (T) ir	er the Environmental Health Division has Business Plan (B), Waste
Date of Government Version: 03/29/2021 Date Data Arrived at EDR: 04/22/2021 Date Made Active in Reports: 07/12/2021 Number of Days to Update: 81	Source: Ventura County Environmental Health Division Telephone: 805-654-2813 Last EDR Contact: 04/19/2021 Next Scheduled EDR Contact: 08/02/2021 Data Release Frequency: Quarterly
LF VENTURA: Inventory of Illegal Abandoned and Ventura County Inventory of Closed, Illegal At	
Date of Government Version: 12/01/2011 Date Data Arrived at EDR: 12/01/2011 Date Made Active in Reports: 01/19/2012 Number of Days to Update: 49	Source: Environmental Health Division Telephone: 805-654-2813 Last EDR Contact: 06/22/2021 Next Scheduled EDR Contact: 10/11/2021 Data Release Frequency: No Update Planned
LUST VENTURA: Listing of Underground Tank Cle Ventura County Underground Storage Tank C	•
Date of Government Version: 05/29/2008 Date Data Arrived at EDR: 06/24/2008 Date Made Active in Reports: 07/31/2008 Number of Days to Update: 37	Source: Environmental Health Division Telephone: 805-654-2813 Last EDR Contact: 05/05/2021 Next Scheduled EDR Contact: 08/23/2021 Data Release Frequency: No Update Planned
	vironment from potential exposure to disease causing agents, the Program regulates the generation, handling, storage, treatment and
Date of Government Version: 03/29/2021 Date Data Arrived at EDR: 04/21/2021 Date Made Active in Reports: 04/23/2021 Number of Days to Update: 2	Source: Ventura County Resource Management Agency Telephone: 805-654-2813 Last EDR Contact: 04/19/2021 Next Scheduled EDR Contact: 08/02/2021 Data Release Frequency: Quarterly
UST VENTURA: Underground Tank Closed Sites L Ventura County Operating Underground Stora	.ist Ige Tank Sites (UST)/Underground Tank Closed Sites List.
Date of Government Version: 03/01/2021 Date Data Arrived at EDR: 03/09/2021 Date Made Active in Reports: 03/31/2021 Number of Days to Update: 22	Source: Environmental Health Division Telephone: 805-654-2813 Last EDR Contact: 06/04/2021 Next Scheduled EDR Contact: 09/20/2021 Data Release Frequency: Quarterly
YOLO COUNTY:	
UST YOLO: Underground Storage Tank Comprehe Underground storage tank sites located in Yol	• •
Date of Government Version: 03/26/2021 Date Data Arrived at EDR: 04/01/2021 Date Made Active in Reports: 06/23/2021 Number of Days to Update: 83	Source: Yolo County Department of Health Telephone: 530-666-8646 Last EDR Contact: 06/22/2021 Next Scheduled EDR Contact: 10/11/2021 Data Release Frequency: Annually

YUBA COUNTY:

CUPA YUBA: CUPA Facility List CUPA facility listing for Yuba County.

> Date of Government Version: 04/21/2021 Date Data Arrived at EDR: 04/22/2021 Date Made Active in Reports: 05/12/2021 Number of Days to Update: 20

Source: Yuba County Environmental Health Department Telephone: 530-749-7523 Last EDR Contact: 04/24/2021 Next Scheduled EDR Contact: 08/09/2021 Data Release Frequency: Varies

OTHER DATABASE(S)

Depending on the geographic area covered by this report, the data provided in these specialty databases may or may not be complete. For example, the existence of wetlands information data in a specific report does not mean that all wetlands in the area covered by the report are included. Moreover, the absence of any reported wetlands information does not necessarily mean that wetlands do not exist in the area covered by the report.

CT MANIFEST: Hazardous Waste Manifest Data

Facility and manifest data. Manifest is a document that lists and tracks hazardous waste from the generator through transporters to a tsd facility.

Date of Government Version: 10/05/2020 Date Data Arrived at EDR: 02/17/2021 Date Made Active in Reports: 05/10/2021 Number of Days to Update: 82	Source: Department of Energy & Environmental Protection Telephone: 860-424-3375 Last EDR Contact: 05/11/2021 Next Scheduled EDR Contact: 08/23/2021 Data Release Frequency: No Update Planned
NJ MANIFEST: Manifest Information Hazardous waste manifest information.	
Date of Government Version: 12/31/2018 Date Data Arrived at EDR: 04/10/2019 Date Made Active in Reports: 05/16/2019 Number of Days to Update: 36	Source: Department of Environmental Protection Telephone: N/A Last EDR Contact: 07/09/2021 Next Scheduled EDR Contact: 10/18/2021 Data Release Frequency: Annually
NY MANIFEST: Facility and Manifest Data Manifest is a document that lists and tracks ha facility.	zardous waste from the generator through transporters to a TSD
Date of Government Version: 01/01/2019 Date Data Arrived at EDR: 04/29/2020 Date Made Active in Reports: 07/10/2020 Number of Days to Update: 72	Source: Department of Environmental Conservation Telephone: 518-402-8651 Last EDR Contact: 04/30/2021 Next Scheduled EDR Contact: 08/09/2021 Data Release Frequency: Quarterly
PA MANIFEST: Manifest Information Hazardous waste manifest information.	
Date of Government Version: 06/30/2018 Date Data Arrived at EDR: 07/19/2019 Date Made Active in Reports: 09/10/2019 Number of Days to Update: 53	Source: Department of Environmental Protection Telephone: 717-783-8990 Last EDR Contact: 07/07/2021 Next Scheduled EDR Contact: 10/25/2021 Data Release Frequency: Annually
RI MANIFEST: Manifest information Hazardous waste manifest information	
Date of Government Version: 12/31/2019 Date Data Arrived at EDR: 02/11/2021 Date Made Active in Reports: 02/24/2021 Number of Days to Update: 13	Source: Department of Environmental Management Telephone: 401-222-2797 Last EDR Contact: 05/13/2021 Next Scheduled EDR Contact: 08/30/2021 Data Release Frequency: Annually

WI MANIFEST: Manifest Information Hazardous waste manifest information.

Date of Government Version: 05/31/2018 Date Data Arrived at EDR: 06/19/2019 Date Made Active in Reports: 09/03/2019 Number of Days to Update: 76 Source: Department of Natural Resources Telephone: N/A Last EDR Contact: 06/03/2021 Next Scheduled EDR Contact: 09/20/2021 Data Release Frequency: Annually

Oil/Gas Pipelines

Source: Endeavor Business Media

Petroleum Bundle (Crude Oil, Refined Products, Petrochemicals, Gas Liquids (LPG/NGL), and Specialty Gases (Miscellaneous)) N = Natural Gas Bundle (Natural Gas, Gas Liquids (LPG/NGL), and Specialty Gases (Miscellaneous)). This map includes information copyrighted by Endeavor Business Media. This information is provided on a best effort basis and Endeavor Business Media does not guarantee its accuracy nor warrant its fitness for any particular purpose. Such information has been reprinted with the permission of Endeavor Business Media.

Electric Power Transmission Line Data

Source: Endeavor Business Media

This map includes information copyrighted by Endeavor Business Media. This information is provided on a best effort basis and Endeavor Business Media does not guarantee its accuracy nor warrant its fitness for any particular purpose. Such information has been reprinted with the permission of Endeavor Business Media.

Sensitive Receptors: There are individuals deemed sensitive receptors due to their fragile immune systems and special sensitivity to environmental discharges. These sensitive receptors typically include the elderly, the sick, and children. While the location of all sensitive receptors cannot be determined, EDR indicates those buildings and facilities - schools, daycares, hospitals, medical centers, and nursing homes - where individuals who are sensitive receptors are likely to be located.

AHA Hospitals:

Source: American Hospital Association, Inc.

Telephone: 312-280-5991

The database includes a listing of hospitals based on the American Hospital Association's annual survey of hospitals.

Medical Centers: Provider of Services Listing

Source: Centers for Medicare & Medicaid Services

Telephone: 410-786-3000

A listing of hospitals with Medicare provider number, produced by Centers of Medicare & Medicaid Services,

a federal agency within the U.S. Department of Health and Human Services.

Nursing Homes

Source: National Institutes of Health

Telephone: 301-594-6248

Information on Medicare and Medicaid certified nursing homes in the United States.

Public Schools

Source: National Center for Education Statistics

Telephone: 202-502-7300

The National Center for Education Statistics' primary database on elementary

and secondary public education in the United States. It is a comprehensive, annual, national statistical

database of all public elementary and secondary schools and school districts, which contains data that are comparable across all states.

Private Schools

Source: National Center for Education Statistics

Telephone: 202-502-7300

The National Center for Education Statistics' primary database on private school locations in the United States.

Daycare Centers: Licensed Facilities

Source: Department of Social Services

Telephone: 916-657-4041

Flood Zone Data: This data was obtained from the Federal Emergency Management Agency (FEMA). It depicts 100-year and 500-year flood zones as defined by FEMA. It includes the National Flood Hazard Layer (NFHL) which incorporates Flood Insurance Rate Map (FIRM) data and Q3 data from FEMA in areas not covered by NFHL.

Source: FEMA

Telephone: 877-336-2627

Date of Government Version: 2003, 2015

NWI: National Wetlands Inventory. This data, available in select counties across the country, was obtained by EDR in 2002, 2005 and 2010 from the U.S. Fish and Wildlife Service.

State Wetlands Data: Wetland Inventory Source: Department of Fish and Wildlife Telephone: 916-445-0411

Current USGS 7.5 Minute Topographic Map Source: U.S. Geological Survey

STREET AND ADDRESS INFORMATION

© 2015 TomTom North America, Inc. All rights reserved. This material is proprietary and the subject of copyright protection and other intellectual property rights owned by or licensed to Tele Atlas North America, Inc. The use of this material is subject to the terms of a license agreement. You will be held liable for any unauthorized copying or disclosure of this material.

GEOCHECK ®- PHYSICAL SETTING SOURCE ADDENDUM

TARGET PROPERTY ADDRESS

P1E-21-07-12 13989 MORENO ROSE PL MORENO VALLEY, CA 92553

TARGET PROPERTY COORDINATES

Latitude (North):	33.918327 - 33° 55' 5.98"
Longitude (West):	117.220885 - 117° 13' 15.19"
Universal Tranverse Mercator:	Zone 11
UTM X (Meters):	479581.8
UTM Y (Meters):	3752928.0
Elevation:	1567 ft. above sea level

USGS TOPOGRAPHIC MAP

Target Property Map:	5641326 SUNNYMEAD, CA
Version Date:	2012

EDR's GeoCheck Physical Setting Source Addendum is provided to assist the environmental professional in forming an opinion about the impact of potential contaminant migration.

Assessment of the impact of contaminant migration generally has two principle investigative components:

- 1. Groundwater flow direction, and
- 2. Groundwater flow velocity.

Groundwater flow direction may be impacted by surface topography, hydrology, hydrogeology, characteristics of the soil, and nearby wells. Groundwater flow velocity is generally impacted by the nature of the geologic strata.

GROUNDWATER FLOW DIRECTION INFORMATION

Groundwater flow direction for a particular site is best determined by a qualified environmental professional using site-specific well data. If such data is not reasonably ascertainable, it may be necessary to rely on other sources of information, such as surface topographic information, hydrologic information, hydrogeologic data collected on nearby properties, and regional groundwater flow information (from deep aquifers).

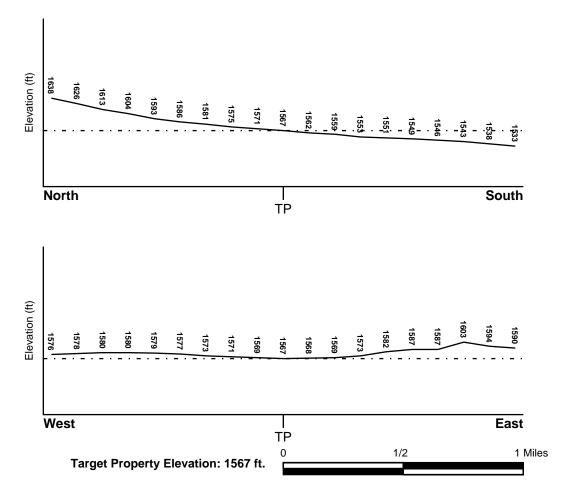
TOPOGRAPHIC INFORMATION

Surface topography may be indicative of the direction of surficial groundwater flow. This information can be used to assist the environmental professional in forming an opinion about the impact of nearby contaminated properties or, should contamination exist on the target property, what downgradient sites might be impacted.

TARGET PROPERTY TOPOGRAPHY

General Topographic Gradient: General South

SURROUNDING TOPOGRAPHY: ELEVATION PROFILES



Source: Topography has been determined from the USGS 7.5' Digital Elevation Model and should be evaluated on a relative (not an absolute) basis. Relative elevation information between sites of close proximity should be field verified.

HYDROLOGIC INFORMATION

Surface water can act as a hydrologic barrier to groundwater flow. Such hydrologic information can be used to assist the environmental professional in forming an opinion about the impact of nearby contaminated properties or, should contamination exist on the target property, what downgradient sites might be impacted.

Refer to the Physical Setting Source Map following this summary for hydrologic information (major waterways and bodies of water).

FEMA FLOOD ZONE

Flood Plain Panel at Target Property	FEMA Source Type
06065C0761G	FEMA FIRM Flood data
Additional Panels in search area:	FEMA Source Type
06065C0765G	FEMA FIRM Flood data
NATIONAL WETLAND INVENTORY	
NWI Quad at Target Property NOT AVAILABLE	NWI Electronic <u>Data Coverage</u> YES - refer to the Overview Map and Detail Map

HYDROGEOLOGIC INFORMATION

Hydrogeologic information obtained by installation of wells on a specific site can often be an indicator of groundwater flow direction in the immediate area. Such hydrogeologic information can be used to assist the environmental professional in forming an opinion about the impact of nearby contaminated properties or, should contamination exist on the target property, what downgradient sites might be impacted.

Site-Specific Hydrogeological Data*:			
Search Radius:	1.25 miles		
Status:	Not found		

AQUIFLOW®

Search Radius: 1.000 Mile.

EDR has developed the AQUIFLOW Information System to provide data on the general direction of groundwater flow at specific points. EDR has reviewed reports submitted by environmental professionals to regulatory authorities at select sites and has extracted the date of the report, groundwater flow direction as determined hydrogeologically, and the depth to water table.

	LOCATION	GENERAL DIRECTION
MAP ID	FROM TP	GROUNDWATER FLOW
A13	1/4 - 1/2 Mile WSW	Not Reported
A14	1/4 - 1/2 Mile WSW	Not Reported
1G	1/4 - 1/2 Mile WSW	Not Reported
2G	1/4 - 1/2 Mile WSW	Not Reported

For additional site information, refer to Physical Setting Source Map Findings.

GROUNDWATER FLOW VELOCITY INFORMATION

Groundwater flow velocity information for a particular site is best determined by a qualified environmental professional using site specific geologic and soil strata data. If such data are not reasonably ascertainable, it may be necessary to rely on other sources of information, including geologic age identification, rock stratigraphic unit and soil characteristics data collected on nearby properties and regional soil information. In general, contaminant plumes move more quickly through sandy-gravelly types of soils than silty-clayey types of soils.

GEOLOGIC INFORMATION IN GENERAL AREA OF TARGET PROPERTY

Geologic information can be used by the environmental professional in forming an opinion about the relative speed at which contaminant migration may be occurring.

ROCK STRATIGRAPHIC UNIT

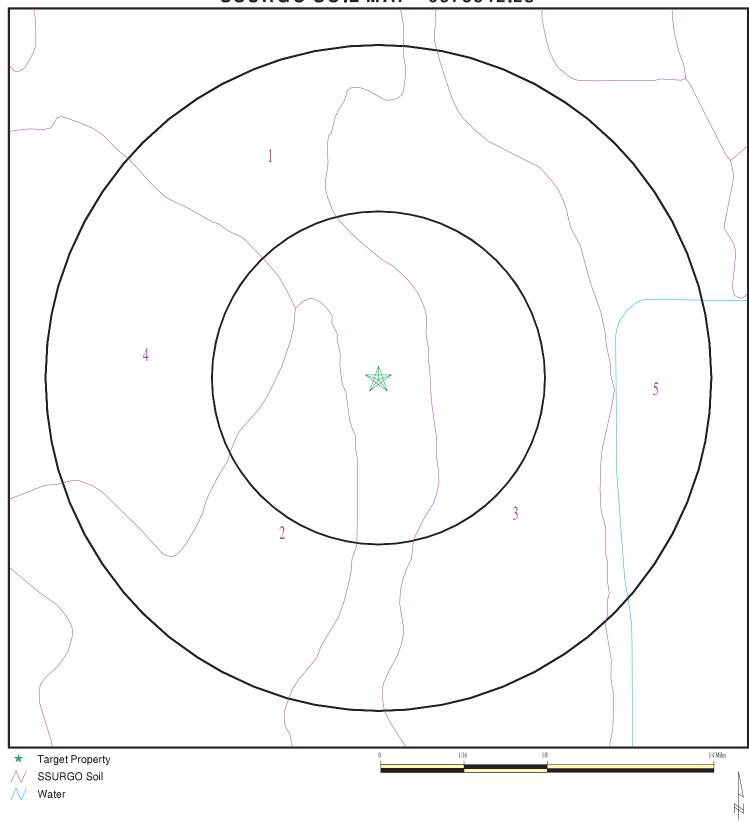
GEOLOGIC AGE IDENTIFICATION

Plutonic and Intrusive Rocks

Era:	Mesozoic	Category:
System:	Cretaceous	
Series:	Cretaceous granitic rocks	
Code:	Kg (decoded above as Era, System	n & Series)

Geologic Age and Rock Stratigraphic Unit Source: P.G. Schruben, R.E. Arndt and W.J. Bawiec, Geology of the Conterminous U.S. at 1:2,500,000 Scale - a digital representation of the 1974 P.B. King and H.M. Beikman Map, USGS Digital Data Series DDS - 11 (1994).





SITE NAME:	P1E-21-07-12
ADDRESS:	13989 MORENO ROSE PL
	MORENO VALLEY CA 92553
LAT/LONG:	33.918327 / 117.220885

DOMINANT SOIL COMPOSITION IN GENERAL AREA OF TARGET PROPERTY

The U.S. Department of Agriculture's (USDA) Soil Conservation Service (SCS) leads the National Cooperative Soil Survey (NCSS) and is responsible for collecting, storing, maintaining and distributing soil survey information for privately owned lands in the United States. A soil map in a soil survey is a representation of soil patterns in a landscape. The following information is based on Soil Conservation Service SSURGO data.

Soil Map ID: 1	
Soil Component Name:	РАСНАРРА
Soil Surface Texture:	fine sandy loam
Hydrologic Group:	Class B - Moderate infiltration rates. Deep and moderately deep, moderately well and well drained soils with moderately coarse textures.
Soil Drainage Class:	Well drained
Hydric Status: Not hydric	
Corrosion Potential - Uncoated Steel:	Low
Depth to Bedrock Min:	> 0 inches
Depth to Watertable Min:	> 0 inches

Soil Layer Information							
	Boundary			Classification		Saturated hydraulic	
Layer	Upper	Lower	Soil Texture Class	AASHTO Group	Unified Soil	conductivity micro m/sec	Soil Reaction (pH)
1	0 inches	20 inches	fine sandy loam	Silt-Clay Materials (more than 35 pct. passing No. 200), Silty Soils.	COARSE-GRAINED SOILS, Sands, Sands with fines, Silty Sand.	Max: 14 Min: 4	Max: 8.4 Min: 6.6
2	20 inches	40 inches	loam	Silt-Clay Materials (more than 35 pct. passing No. 200), Silty Soils.	COARSE-GRAINED SOILS, Sands, Sands with fines, Silty Sand.	Max: 14 Min: 4	Max: 8.4 Min: 6.6
3	40 inches	62 inches	fine sandy loam	Silt-Clay Materials (more than 35 pct. passing No. 200), Silty Soils.	COARSE-GRAINED SOILS, Sands, Sands with fines, Silty Sand.	Max: 14 Min: 4	Max: 8.4 Min: 6.6

Soil Map ID: 2	Soil	Map	ID: 2
----------------	------	-----	-------

Soil Component Name:	EXETER
Soil Surface Texture:	sandy loam
Hydrologic Group:	Class B - Moderate infiltration rates. Deep and moderately deep, moderately well and well drained soils with moderately coarse textures.
Soil Drainage Class:	Well drained
Hydric Status: Not hydric	
Corrosion Potential - Uncoated Steel:	High
Depth to Bedrock Min:	> 0 inches
Depth to Watertable Min:	> 0 inches

Soil Layer Information							
	Bou	Indary		Classification		Saturated hydraulic conductivity micro m/sec	Soil Reaction (pH)
Layer	Upper Lower		Soil Texture Class	AASHTO Group	Unified Soil		
1	0 inches	16 inches	sandy loam	Silt-Clay Materials (more than 35 pct. passing No. 200), Silty Soils.	FINE-GRAINED SOILS, Silts and Clays (liquid limit less than 50%), silt.	Max: 4 Min: 1.4	Max: 8.4 Min: 7.4
2	16 inches	37 inches	sandy clay loam	Silt-Clay Materials (more than 35 pct. passing No. 200), Silty Soils.	FINE-GRAINED SOILS, Silts and Clays (liquid limit less than 50%), silt.	Max: 4 Min: 1.4	Max: 8.4 Min: 7.4
3	37 inches	50 inches	indurated	Silt-Clay Materials (more than 35 pct. passing No. 200), Silty Soils.	FINE-GRAINED SOILS, Silts and Clays (liquid limit less than 50%), silt.	Max: 4 Min: 1.4	Max: 8.4 Min: 7.4
4	50 inches	59 inches	stratified sandy loam to silt loam	Silt-Clay Materials (more than 35 pct. passing No. 200), Silty Soils.	FINE-GRAINED SOILS, Silts and Clays (liquid limit less than 50%), silt.	Max: 4 Min: 1.4	Max: 8.4 Min: 7.4

Soil Map ID: 3	Soil	Map	ID: 3
----------------	------	-----	-------

Soil Component Name:	EXETER
Soil Surface Texture:	sandy loam
Hydrologic Group:	Class B - Moderate infiltration rates. Deep and moderately deep, moderately well and well drained soils with moderately coarse textures.
Soil Drainage Class:	Well drained
Hydric Status: Not hydric	
Corrosion Potential - Uncoated Steel:	High
Depth to Bedrock Min:	> 0 inches
Depth to Watertable Min:	> 0 inches

Soil Layer Information							
	Bou	Boundary Class		Classi	fication	Saturated hydraulic conductivity micro m/sec	Soil Reaction (pH)
Layer	Upper Lower		Soil Texture Class	AASHTO Group	Unified Soil		
1	0 inches	16 inches	sandy loam	Silt-Clay Materials (more than 35 pct. passing No. 200), Silty Soils.	FINE-GRAINED SOILS, Silts and Clays (liquid limit less than 50%), silt.	Max: 4 Min: 1.4	Max: 8.4 Min: 7.4
2	16 inches	37 inches	sandy clay loam	Silt-Clay Materials (more than 35 pct. passing No. 200), Silty Soils.	FINE-GRAINED SOILS, Silts and Clays (liquid limit less than 50%), silt.	Max: 4 Min: 1.4	Max: 8.4 Min: 7.4
3	37 inches	50 inches	indurated	Silt-Clay Materials (more than 35 pct. passing No. 200), Silty Soils.	FINE-GRAINED SOILS, Silts and Clays (liquid limit less than 50%), silt.	Max: 4 Min: 1.4	Max: 8.4 Min: 7.4
4	50 inches	59 inches	stratified sandy loam to silt loam	Silt-Clay Materials (more than 35 pct. passing No. 200), Silty Soils.	FINE-GRAINED SOILS, Silts and Clays (liquid limit less than 50%), silt.	Max: 4 Min: 1.4	Max: 8.4 Min: 7.4

Soil Map ID: 4

Soil Component Name:	GREENFIELD
Soil Surface Texture:	sandy loam
Hydrologic Group:	Class B - Moderate infiltration rates. Deep and moderately deep, moderately well and well drained soils with moderately coarse textures.
Soil Drainage Class:	Well drained
Hydric Status: Not hydric	
Corrosion Potential - Uncoated Steel:	Low
Depth to Bedrock Min:	> 0 inches
Depth to Watertable Min:	> 0 inches

Soil Layer Information							
	Boundary			Classification		Saturated hydraulic	
Layer	Upper	Lower	Soil Texture Class	AASHTO Group	Unified Soil	conductivity micro m/sec	Soil Reaction (pH)
1	0 inches	25 inches	sandy loam	Granular materials (35 pct. or less passing No. 200), Silty, or Clayey Gravel and Sand.	COARSE-GRAINED SOILS, Sands, Sands with fines, Silty Sand.	Max: 42 Min: 14	Max: 8.4 Min: 6.6
2	25 inches	42 inches	fine sandy loam	Granular materials (35 pct. or less passing No. 200), Silty, or Clayey Gravel and Sand.	COARSE-GRAINED SOILS, Sands, Sands with fines, Silty Sand.	Max: 42 Min: 14	Max: 8.4 Min: 6.6
3	42 inches	59 inches	loam	Granular materials (35 pct. or less passing No. 200), Silty, or Clayey Gravel and Sand.	COARSE-GRAINED SOILS, Sands, Sands with fines, Silty Sand.	Max: 42 Min: 14	Max: 8.4 Min: 6.6
4	59 inches	72 inches	stratified loamy sand to sandy loam	Granular materials (35 pct. or less passing No. 200), Silty, or Clayey Gravel and Sand.	COARSE-GRAINED SOILS, Sands, Sands with fines, Silty Sand.	Max: 42 Min: 14	Max: 8.4 Min: 6.6

Soil Map ID: 5

Soil Component Name:	RAMONA
Soil Surface Texture:	very fine sandy loam
Hydrologic Group:	Class B - Moderate infiltration rates. Deep and moderately deep, moderately well and well drained soils with moderately coarse textures.
Soil Drainage Class:	Well drained
Hydric Status: Not hydric	
Corrosion Potential - Uncoated Steel:	Moderate
Depth to Bedrock Min:	> 0 inches
Depth to Watertable Min:	> 0 inches

			Soil Layer	r Information			
	Bou	indary		Classification		Saturated hydraulic	
Layer	Upper	Lower	Soil Texture Class	AASHTO Group	Unified Soil	conductivity micro m/sec	Soil Reaction (pH)
1	0 inches	14 inches	very fine sandy loam	Silt-Clay Materials (more than 35 pct. passing No. 200), Silty Soils.	COARSE-GRAINED SOILS, Sands, Sands with fines, Clayey sand. COARSE-GRAINED SOILS, Sands, Sands with fines, Silty Sand.	Max: 4 Min: 1.4	Max: 8.4 Min: 6.6
2	14 inches	22 inches	fine sandy loam	Silt-Clay Materials (more than 35 pct. passing No. 200), Silty Soils.	COARSE-GRAINED SOILS, Sands, Sands with fines, Clayey sand. COARSE-GRAINED SOILS, Sands, Sands with fines, Silty Sand.	Max: 4 Min: 1.4	Max: 8.4 Min: 6.6
3	22 inches	68 inches	sandy clay loam	Silt-Clay Materials (more than 35 pct. passing No. 200), Silty Soils.	COARSE-GRAINED SOILS, Sands, Sands with fines, Clayey sand. COARSE-GRAINED SOILS, Sands, Sands with fines, Silty Sand.	Max: 4 Min: 1.4	Max: 8.4 Min: 6.6
4	68 inches	74 inches	gravelly sandy loam	Silt-Clay Materials (more than 35 pct. passing No. 200), Silty Soils.	COARSE-GRAINED SOILS, Sands, Sands with fines, Clayey sand. COARSE-GRAINED SOILS, Sands, Sands with fines, Silty Sand.	Max: 4 Min: 1.4	Max: 8.4 Min: 6.6

LOCAL / REGIONAL WATER AGENCY RECORDS

EDR Local/Regional Water Agency records provide water well information to assist the environmental professional in assessing sources that may impact ground water flow direction, and in forming an opinion about the impact of contaminant migration on nearby drinking water wells.

WELL SEARCH DISTANCE INFORMATION

DATABASE	SEARCH DISTANCE (miles)
Federal USGS	1.000
Federal FRDS PWS	Nearest PWS within 1 mile
State Database	1.000

FEDERAL USGS WELL INFORMATION

		LOCATION
MAP ID	WELL ID	FROM TP
No Wells Found		

FEDERAL FRDS PUBLIC WATER SUPPLY SYSTEM INFORMATION

		LOCATION
MAP ID	WELL ID	FROM TP

No PWS System Found

Note: PWS System location is not always the same as well location.

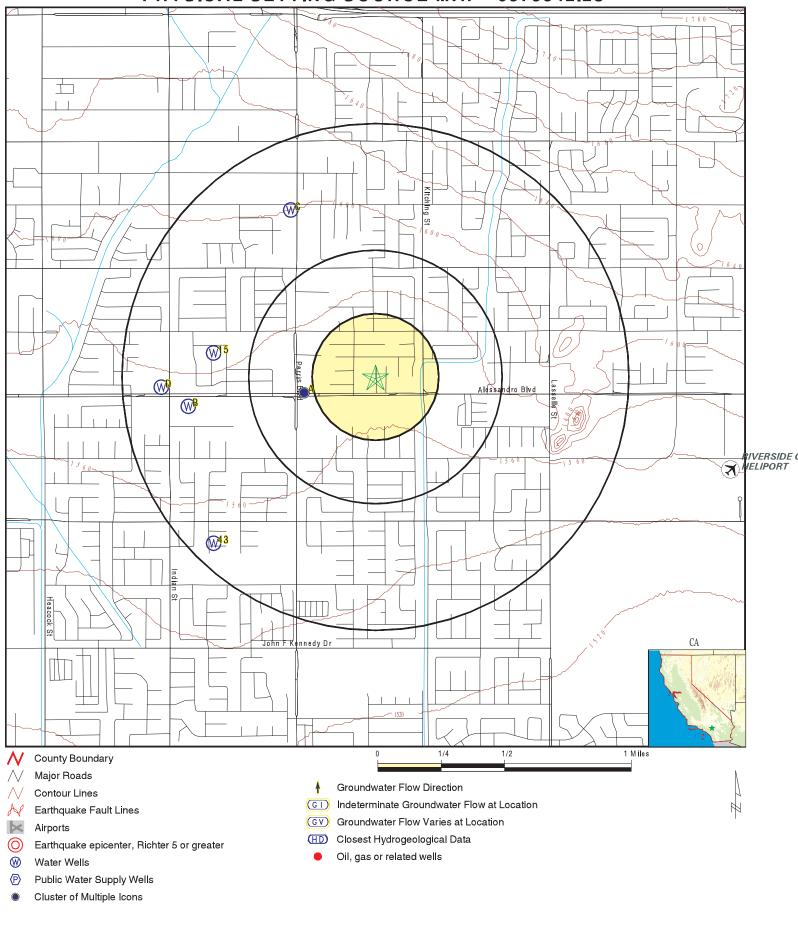
STATE DATABASE WELL INFORMATION

MAP ID	WELL ID	LOCATION FROM TP
		_
A1	CAEDF0000095467	1/4 - 1/2 Mile West
A2	CAEDF0000124193	1/4 - 1/2 Mile West
A3	CAEDF0000122767	1/4 - 1/2 Mile WSW
A4	CAEDF0000044503	1/4 - 1/2 Mile WSW
A5	CAEDF0000011120	1/4 - 1/2 Mile West
A6	CAEDF0000062634	1/4 - 1/2 Mile WSW
A7	CAEDF000008021	1/4 - 1/2 Mile WSW
A8	CAEDF0000069315	1/4 - 1/2 Mile WSW
A9	CAEDF0000049169	1/4 - 1/2 Mile WSW
A10	CAEDF0000007037	1/4 - 1/2 Mile West
A11	CAEDF0000132156	1/4 - 1/2 Mile West
A12	CAEDF0000089877	1/4 - 1/2 Mile WSW
15	CADWR0000035878	1/2 - 1 Mile West
B16	CADDW0000009085	1/2 - 1 Mile West
B17	CADDW0000021366	1/2 - 1 Mile West
C18	CAEDF0000071594	1/2 - 1 Mile NNW
C19	CAEDF0000089878	1/2 - 1 Mile NNW
C20	CAEDF0000058327	1/2 - 1 Mile NNW
C21	CAEDF0000086180	1/2 - 1 Mile NNW
C22	CAEDF0000134299	1/2 - 1 Mile NNW
0LL	0/1201 0000101200	

STATE DATABASE WELL INFORMATION

MAP ID	WELL ID	LOCATION FROM TP
C23	CAEDF0000086210	1/2 - 1 Mile NNW
C24	CAEDF0000009449	1/2 - 1 Mile NNW
C25	CAEDF0000109748	1/2 - 1 Mile NNW
B26	3497	1/2 - 1 Mile West
B27	3498	1/2 - 1 Mile West
D28	CAEDF0000087146	1/2 - 1 Mile West
D29	CAEDF0000021013	1/2 - 1 Mile West
D30	CAEDF0000085898	1/2 - 1 Mile West
D31	CAEDF0000049470	1/2 - 1 Mile West
D32	CAEDF0000133545	1/2 - 1 Mile West
D33	CAEDF0000073410	1/2 - 1 Mile West
D34	CAEDF0000035858	1/2 - 1 Mile West
D35	CAEDF0000123735	1/2 - 1 Mile West
D36	CAEDF0000139554	1/2 - 1 Mile West
D37	CAEDF0000009545	1/2 - 1 Mile West
D38	CAEDF0000065071	1/2 - 1 Mile West
D39	CAEDF0000042671	1/2 - 1 Mile West
D40	CAEDF000006569	1/2 - 1 Mile West
D41	CAEDF0000140537	1/2 - 1 Mile West
D42	CAEDF0000124228	1/2 - 1 Mile West
43	CADWR0000037772	1/2 - 1 Mile SW

PHYSICAL SETTING SOURCE MAP - 6575842.2s



ADDRESS:	P1E-21-07-12 13989 MORENO ROSE PL MORENO VALLEY CA 92553 33.918327 / 117.220885		Priority One Environmental, Inc. Paul Robinson 6575842.2s July 13, 2021 7:18 pm
		Conve	abt @ 2021 EDB Inc. @ 2015 TamTam Pal. 2015

Distance Elevation			Database	EDR ID Number
\1 Vest /4 - 1/2 Mile ligher			CA WELLS	CAEDF0000095467
Well ID: Source:	T0606500535-MW-6 EDF	Well Type: Other Name:	MON MW-6	ITORING
GAMA PFAS Testing: Groundwater Quality Data: GeoTracker Data:	date=&global_id=T060650053	5&assigned_name=MW-6&	store_num=	taDisplay.asp?dataset=EDF&san &global_id=T0606500535&assi
.2 Vest /4 - 1/2 Mile ligher			CA WELLS	CAEDF0000124193
Well ID: Source: GAMA PFAS Testing:	T0606500535-MW-3A EDF Not Reported	Well Type: Other Name:	MW-3	
Groundwater Quality Data:	https://gamagroundwater.wate			laDisplay.asp?dalasel=EDF&san
5	date=&global_id=T060650053	5&assigned_name=MW-3A	&store_num=	aDisplay.asp?dataset=EDF&san
Groundwater Quality Data: GeoTracker Data: 3 VSW /4 - 1/2 Mile	date=&global_id=T060650053 https://geotracker.waterboards	5&assigned_name=MW-3A	&store_num=	
Groundwater Quality Data: GeoTracker Data: VSW /4 - 1/2 Mile ligher Well ID: Source:	date=&global_id=T060650053 https://geotracker.waterboards gned_name=MW-3A T0606500535-MW-5 EDF	5&assigned_name=MW-3A	&store_num= cmd=MWEDFResults CA WELLS	s&global_id=T0606500535&assi
Groundwater Quality Data: GeoTracker Data: 3 VSW /4 - 1/2 Mile ligher Well ID:	date=&global_id=T060650053 https://geotracker.waterboards gned_name=MW-3A T0606500535-MW-5 EDF Not Reported https://gamagroundwater.wate date=&global_id=T060650053	5&assigned_name=MW-3A .ca.gov/profile_report.asp?c Well Type: Other Name: rboards.ca.gov/gama/gama 5&assigned_name=MW-5&	&store_num= cmd=MWEDFResults CA WELLS MON MW-1 map/public/GamaDa store_num=	s&global_id=T0606500535&assi
Groundwater Quality Data: GeoTracker Data: 3 /SW /4 - 1/2 Mile igher Well ID: Source: GAMA PFAS Testing: Groundwater Quality Data:	date=&global_id=T060650053 https://geotracker.waterboards gned_name=MW-3A T0606500535-MW-5 EDF Not Reported https://gamagroundwater.wate date=&global_id=T060650053 https://geotracker.waterboards	5&assigned_name=MW-3A .ca.gov/profile_report.asp?c Well Type: Other Name: rboards.ca.gov/gama/gama 5&assigned_name=MW-5&	&store_num= cmd=MWEDFResults CA WELLS MON MW-1 map/public/GamaDa store_num=	s&global_id=T0606500535&assi CAEDF0000122767 ITORING 5 taDisplay.asp?dataset=EDF&san
Groundwater Quality Data: GeoTracker Data: 3 SW 4 - 1/2 Mile igher Well ID: Source: GAMA PFAS Testing: Groundwater Quality Data: GeoTracker Data:	date=&global_id=T060650053 https://geotracker.waterboards gned_name=MW-3A T0606500535-MW-5 EDF Not Reported https://gamagroundwater.wate date=&global_id=T060650053 https://geotracker.waterboards	5&assigned_name=MW-3A .ca.gov/profile_report.asp?c Well Type: Other Name: rboards.ca.gov/gama/gama 5&assigned_name=MW-5&	&store_num= cmd=MWEDFResults CA WELLS MON MW-1 map/public/GamaDa store_num= cmd=MWEDFResults CA WELLS	S&global_id=T0606500535&assi CAEDF0000122767 ITORING 5 taDisplay.asp?dataset=EDF&san S&global_id=T0606500535&assi CAEDF0000044503 ITORING

Distance Elevation			Database	EDR ID Number
\5 Vest /4 - 1/2 Mile ligher			CA WELLS	CAEDF0000011120
Well ID: Source: GAMA PFAS Testing:	T0606500535-MW-3 EDF Not Reported	Well Type: Other Name:	MON MW-3	ITORING 3
Groundwater Quality Data: GeoTracker Data:	https://gamagroundwater.water date=&global_id=T060650053	5&assigned_name=MW-3&s	store_num=	taDisplay.asp?dataset=EDF&sar &global_id=T0606500535&assi
6 VSW /4 - 1/2 Mile ligher			CA WELLS	CAEDF0000062634
Well ID: Source: GAMA PFAS Testing: Groundwater Quality Data:	T0606500535-MW-9 EDF Not Reported https://gamagroundwater.wate;	Well Type: Other Name: boards.ca.gov/gama/gamai	MW-9	ITORING Э taDisplay.asp?dataset=EDF&sar
	data Ralabal id TOCOCEOOED			
GeoTracker Data:		5&assigned_name=MW-9&s .ca.gov/profile_report.asp?c		&global_id=T0606500535&assi
7 /SW /4 - 1/2 Mile	https://geotracker.waterboards			&global_id=T0606500535&assi CAEDF000008021
7 /SW /4 - 1/2 Mile ligher Well ID: Source:	https://geotracker.waterboards gned_name=MW-9 T0606500535-MW-4A EDF		md=MWEDFResults	CAEDF000008021
7 VSW /4 - 1/2 Mile ligher Well ID:	https://geotracker.waterboards gned_name=MW-9 T0606500535-MW-4A EDF Not Reported https://gamagroundwater.water date=&global_id=T0606500533	.ca.gov/profile_report.asp?c Well Type: Other Name: 'boards.ca.gov/gama/gamar 5&assigned_name=MW-4Aa	md=MWEDFResults CA WELLS MON MW-4 map/public/GamaDa &store_num=	CAEDF000008021
7 /SW /4 - 1/2 Mile igher Well ID: Source: GAMA PFAS Testing: Groundwater Quality Data: GeoTracker Data: /SW /SW	https://geotracker.waterboards gned_name=MW-9 T0606500535-MW-4A EDF Not Reported https://gamagroundwater.water date=&global_id=T0606500533 https://geotracker.waterboards	.ca.gov/profile_report.asp?c Well Type: Other Name: 'boards.ca.gov/gama/gamar 5&assigned_name=MW-4Aa	md=MWEDFResults CA WELLS MON MW-4 map/public/GamaDa &store_num=	CAEDF0000008021 ITORING 4A taDisplay.asp?dataset=EDF&sar
7 /SW /4 - 1/2 Mile igher Well ID: Source: GAMA PFAS Testing: Groundwater Quality Data:	https://geotracker.waterboards gned_name=MW-9 T0606500535-MW-4A EDF Not Reported https://gamagroundwater.water date=&global_id=T0606500533 https://geotracker.waterboards	.ca.gov/profile_report.asp?c Well Type: Other Name: 'boards.ca.gov/gama/gamar 5&assigned_name=MW-4Aa	md=MWEDFResults CA WELLS MON MW-4 map/public/GamaDa &store_num= md=MWEDFResults CA WELLS	CAEDF0000008021 ITORING IA taDisplay.asp?dataset=EDF&sar &global_id=T0606500535&assi CAEDF0000069315

levation			Database	EDR ID Number
9 VSW I4 - 1/2 Mile ligher			CA WELLS	CAEDF0000049169
Well ID: Source: GAMA PFAS Testing:	T0606500535-MW-8 EDF Not Reported	Well Type: Other Name:	MON MW-	ITORING 8
Groundwater Quality Data: GeoTracker Data:	https://gamagroundwater.wate date=&global_id=T060650053	5&assigned_name=MW-8&	store_num=	taDisplay.asp?dataset=EDF&sa s&global_id=T0606500535&assi
10 Vest /4 - 1/2 Mile ligher			CA WELLS	CAEDF000007037
Well ID: Source: GAMA PFAS Testing: Groundwater Quality Data:	T0606500535-MW-1 EDF Not Reported https://gamagroundwater.wate	Well Type: Other Name: erboards.ca.gov/gama/gama	MW-	IITORING 1 taDisplay.asp?dataset=EDF&sa
GeoTracker Data:	date=&global_id=T060650053 https://geotracker.waterboards gned_name=MW-1	-		s&global_id=T0606500535&assi
11 /est /4 - 1/2 Mile igher			CA WELLS	CAEDF0000132156
Well ID: Source: GAMA PFAS Testing:	T0606500535-MW-2 EDF	Well Type: Other Name:	MON MW-:	IITORING 2
Groundwater Quality Data: GeoTracker Data:	date=&global_id=T060650053	5&assigned_name=MW-2&	store_num=	taDisplay.asp?dataset=EDF&sa s&global_id=T0606500535&assi
12 /SW /4 - 1/2 Mile ligher			CA WELLS	CAEDF0000089877
Well ID: Source:	T0606500535-MW-7 EDF	Well Type: Other Name:	MON MW-	IITORING 7
GAMA PFAS Testing:	Not Reported		man/nublia/CamaDa	taDisplay.asp?dataset=EDF&sa

Map ID Direction Distance Elevation					Database	EDR ID Number
A13 WSW 1/4 - 1/2 Mile Higher	Site ID: Groundwater Flow: Shallow Water Dep Deep Water Depth: Average Water Dep Date:	th:	980609 Not Reported Not Reported Not Reported 50 ft 12/22/1998		AQUIFLOW	50186
A14 WSW 1/4 - 1/2 Mile Higher	Site ID: Groundwater Flow: Shallow Water Dep Deep Water Depth: Average Water Dep Date:	th:	083303232T Not Reported Not Reported Not Reported 50 ft 12/22/1998		AQUIFLOW	50185
15 West 1/2 - 1 Mile Higher					CA WELLS	CADWR0000035878
Well ID: Source: Other Name Groundwate GeoTracker	r Quality Data:	03S03W07 https://gan	nt of Water Resources 7Q001S nagroundwater.waterboard bal_id=&assigned_name=(Well Type: GAMA PFAS Testing: s.ca.gov/gama/gamamap/ 03S03W07Q001S&store_1	public/GamaData	eported aDisplay.asp?dataset=DWR&samp_
B16 West 1/2 - 1 Mile Higher					CA WELLS	CADDW0000009085
Well ID: Source: Other Name Groundwate GeoTracker	r Quality Data:	WELL 02 https://gan	nt of Health Services magroundwater.waterboard bal_id=&assigned_name=3		/public/GamaData	CIPAL eported aDisplay.asp?dataset=DHS&samp_
B17 West 1/2 - 1 Mile Higher					CA WELLS	CADDW0000021366
Well ID: Source: Other Name	r Quality Data:	WELL 01 - https://gan	nt of Health Services ABANDONED nagroundwater.waterboard bal_id=&assigned_name=3		/public/GamaData	CIPAL eported aDisplay.asp?dataset=DHS&samp_

Direction Distance Elevation			Database	EDR ID Number
C18 NNW 1/2 - 1 Mile Higher			CA WELLS	CAEDF0000071594
Well ID: Source: GAMA PFAS Testing:	T0606547819-MW-6 EDF Not Reported	Well Type: Other Name:	MON MW-0	ITORING 3
Groundwater Quality Data: GeoTracker Data:	https://gamagroundwater.wate date=&global_id=T060654781	9&assigned_name=MW-6&	store_num=	taDisplay.asp?dataset=EDF&sam &global_id=T0606547819&assi
C19 NNW I/2 - 1 Mile Higher			CA WELLS	CAEDF0000089878
Well ID:	T0606547819-MW-5 EDF	Well Type: Other Name:	MON MW-	ITORING
Source: GAMA PFAS Testing:	Not Reported			
	Not Reported https://gamagroundwater.wate date=&global_id=T060654781	9&assigned_name=MW-5&	store_num=	taDisplay.asp?dataset=EDF&sam &global_id=T0606547819&assi
GAMA PFAS Testing: Groundwater Quality Data: GeoTracker Data:	Not Reported https://gamagroundwater.wate date=&global_id=T060654781 https://geotracker.waterboards	9&assigned_name=MW-5&	store_num=	
GAMA PFAS Testing: Groundwater Quality Data: GeoTracker Data: 20 NNW 1/2 - 1 Mile Higher Well ID: Source:	Not Reported https://gamagroundwater.wate date=&global_id=T060654781 https://geotracker.waterboards gned_name=MW-5 T0606547819-MW-8 EDF	9&assigned_name=MW-5&	store_num= md=MWEDFResults CA WELLS	&global_id=T0606547819&assi
GAMA PFAS Testing: Groundwater Quality Data: GeoTracker Data: 200 NNW 1/2 - 1 Mile Higher Well ID:	Not Reported https://gamagroundwater.wate date=&global_id=T060654781 https://geotracker.waterboards gned_name=MW-5 T0606547819-MW-8 EDF Not Reported https://gamagroundwater.wate date=&global_id=T060654781	9&assigned_name=MW-5&s s.ca.gov/profile_report.asp?c Well Type: Other Name: erboards.ca.gov/gama/gamai 9&assigned_name=MW-8&s	store_num= md=MWEDFResults CA WELLS MON MW-t map/public/GamaDa store_num=	&global_id=T0606547819&assi
GAMA PFAS Testing: Groundwater Quality Data: GeoTracker Data: C20 NWW //2 - 1 Mile Higher Well ID: Source: GAMA PFAS Testing: Groundwater Quality Data:	Not Reported https://gamagroundwater.wate date=&global_id=T060654781 https://geotracker.waterboards gned_name=MW-5 T0606547819-MW-8 EDF Not Reported https://gamagroundwater.wate date=&global_id=T060654781 https://geotracker.waterboards	9&assigned_name=MW-5&s s.ca.gov/profile_report.asp?c Well Type: Other Name: erboards.ca.gov/gama/gamai 9&assigned_name=MW-8&s	store_num= md=MWEDFResults CA WELLS MON MW-t map/public/GamaDa store_num=	&global_id=T0606547819&assi CAEDF0000058327 ITORING 3 taDisplay.asp?dataset=EDF&sam
GAMA PFAS Testing: Groundwater Quality Data: GeoTracker Data: C20 NWW /2 - 1 Mile ligher Well ID: Source: GAMA PFAS Testing: Groundwater Quality Data: GeoTracker Data: C21 NWW /2 - 1 Mile	Not Reported https://gamagroundwater.wate date=&global_id=T060654781 https://geotracker.waterboards gned_name=MW-5 T0606547819-MW-8 EDF Not Reported https://gamagroundwater.wate date=&global_id=T060654781 https://geotracker.waterboards	9&assigned_name=MW-5&s s.ca.gov/profile_report.asp?c Well Type: Other Name: erboards.ca.gov/gama/gamai 9&assigned_name=MW-8&s	store_num= imd=MWEDFResults CA WELLS MON MW-1 map/public/GamaDa store_num= imd=MWEDFResults CA WELLS	*&global_id=T0606547819&assi CAEDF0000058327 ITORING 3 taDisplay.asp?dataset=EDF&sam *&global_id=T0606547819&assi CAEDF0000086180 ITORING

Elevation			Database	EDR ID Number
C22 NNW 1/2 - 1 Mile Higher			CA WELLS	CAEDF0000134299
Well ID: Source: GAMA PFAS Testing:	T0606547819-MW-1 EDF Not Reported	Well Type: Other Name:	MON MW-	ITORING I
Groundwater Quality Data: GeoTracker Data:	https://gamagroundwater.wate date=&global_id=T060654781	9&assigned_name=MW-1&s	store_num=	taDisplay.asp?dataset=EDF&samp &global_id=T0606547819&assi
C23 NNW 1/2 - 1 Mile Higher			CA WELLS	CAEDF0000086210
Well ID: Source: GAMA PFAS Testing:	T0606547819-MW-7 EDF Not Reported	Well Type: Other Name:	MON MW-	ITORING 7
Groundwater Quality Data: GeoTracker Data:	date=&global_id=T060654781	9&assigned_name=MW-7&	store_num=	taDisplay.asp?dataset=EDF&samp &global_id=T0606547819&assi
NNW 1/2 - 1 Mile			CA WELLS	CAEDF000009449
NNW 1/2 - 1 Mile	T0606547819-MW-4 EDF	Well Type: Other Name:		ITORING
	EDF Not Reported https://gamagroundwater.wate date=&global_id=T060654781	Other Name: erboards.ca.gov/gama/gamai 9&assigned_name=MW-4&	MON MW-/ map/public/GamaDa store_num=	ITORING
NNW 1/2 - 1 Mile Higher Well ID: Source: GAMA PFAS Testing: Groundwater Quality Data:	EDF Not Reported https://gamagroundwater.wate date=&global_id=T060654781 https://geotracker.waterboards	Other Name: erboards.ca.gov/gama/gamai 9&assigned_name=MW-4&	MON MW-/ map/public/GamaDa store_num=	ITORING 1 taDisplay.asp?dataset=EDF&samp
NNW I/2 - 1 Mile Higher Well ID: Source: GAMA PFAS Testing: Groundwater Quality Data: GeoTracker Data: C25 NNW I/2 - 1 Mile	EDF Not Reported https://gamagroundwater.wate date=&global_id=T060654781 https://geotracker.waterboards	Other Name: erboards.ca.gov/gama/gamai 9&assigned_name=MW-4&	MON MW-/ map/public/GamaDa store_num= md=MWEDFResults	ITORING 4 taDisplay.asp?dataset=EDF&samp &global_id=T0606547819&assi CAEDF0000109748

Distance Elevation			Database	EDR ID Number
26 /est /2 - 1 Mile ligher			CA WELLS	3497
Seq:	3497	Prim sta c:	03S/03W-0	6N02 S
Frds no:	3310010001	County:	33	
District:	14	User id:	WAT	
System no:	3310010	Water type:	G	
Source nam:	WELL 01 - ABANDONED	Station ty:	WELL/AMB	NT/MUN/INTAKE/SUPPL
Latitude:	335500.0	Longitude:	1171400.0	
Precision:	8	Status:	AB	
Comment 1:	Not Reported	Comment 2:	Not Reporte	ed
Comment 3:	Not Reported	Comment 4:	Not Reporte	
Comment 5:	Not Reported	Comment 6:	Not Reporte	
Comment 7:	Not Reported			
System no:	3310010	System nam:	Moreno Val	ley Mutual Wc
Hqname:	EDGEMONT GARDENS MUTUAL WTR CO	Address:	24195 Fir A	venue
City:	Moreno Valley	State:	CA	
Zip:	92553	Zip ext:	Not Reporte	ed
Pop serv:	3000	Connection:	850	
Area serve:	SUNNYMEAD & VICINITY			
ligher	2400	Drim etc. etc.	000/0014/0	
Seq: Frds no:	3498 3310010002	Prim sta c: County:	03S/03W-00 33	01003 5
District:	14	User id:	WAT	
System no:	3310010	Water type:	G	
Source nam:	WELL 02	Station ty:	-	NT/MUN/INTAKE/SUPPL
Latitude:	335500.0	Longitude:	1171400.0	NT/WON/INTAKE/SOTTE
Precision:	8	Status:	AR	
Comment 1:	Not Reported	Comment 2:	Not Reporte	h
Comment 3:	Not Reported	Comment 4:	Not Reporte	
Comment 5:	Not Reported	Comment 6:	Not Reporte	
Comment 7:	Not Reported			
System no:	3310010	System nam:	Moreno Val	ley Mutual Wc
Hqname:	EDGEMONT GARDENS MUTUAL WTR CO	Address:	24195 Fir A	venue
City:	Moreno Valley	State:	CA	
Zip:	92553	Zip ext:	Not Reporte	ed
Pop serv:	3000	Connection:	850	
	SUNNYMEAD & VICINITY			
Area serve:				
028 Vest /2 - 1 Mile			CA WELLS	CAEDF0000087146
28 Vest /2 - 1 Mile ligher				
28 /est /2 - 1 Mile	T0606599291-MW08 EDF	Well Type: Other Name:		ITORING

Groundwater Quality Data:

https://gamagroundwater.waterboards.ca.gov/gama/gamamap/public/GamaDataDisplay.asp?dataset=EDF&samp_ date=&global_id=T0606599291&assigned_name=MW08&store_num=

GeoTracker Data:

https://geotracker.waterboards.ca.gov/profile_report.asp?cmd=MWEDFResults&global_id=T0606599291&assi gned_name=MW08

D29 West 1/2 - 1 Mile Higher			CA WELLS	CAEDF0000021013	
Well ID: Source: GAMA PFAS Testing: Groundwater Quality Data:	T0606599291-MW13 EDF Not Reported https://gamagroundwater.wate date=&global_id=T060659929	91&assigned_name=MW13&	MW1 map/public/GamaDat store_num=	aDisplay.asp?dataset=ED	
GeoTracker Data:	https://geotracker.waterboard gned_name=MW13	s.ca.gov/profile_report.asp?c	ma=mvveDFResuits	&global_id=10606599291	&assi
D30 West 1/2 - 1 Mile Higher			CA WELLS	CAEDF0000085898	
Well ID: Source:	T0606599291-MW17 EDF	Well Type: Other Name:	MON MW1	ITORING	
GAMA PFAS Testing: Groundwater Quality Data:	Not Reported https://gamagroundwater.wate)F&samp_
GeoTracker Data:	date=&globa_id=T060659929 https://geotracker.waterboard gned_name=MW17	91&assigned_name=MW17&	store_num=		
D31 West 1/2 - 1 Mile Higher			CA WELLS	CAEDF0000049470	
Well ID: Source:	T0606599291-MW03 EDF	Well Type: Other Name:	MON MW0	ITORING	
GAMA PFAS Testing: Groundwater Quality Data:	Not Reported https://gamagroundwater.wate		-)F&samp_
GeoTracker Data:	date=&global_id=T060659929 https://geotracker.waterboard gned_name=MW03			&global_id=T0606599291	&assi
D32 West 1/2 - 1 Mile Higher			CA WELLS	CAEDF0000133545	
Well ID: Source: GAMA PFAS Testing: Croundwater Quality Data:	T0606599291-MW02 EDF Not Reported	Well Type: Other Name:	MWO		
Groundwater Quality Data: GeoTracker Data:	https://gamagroundwater.wate date=&global_id=T060659929 https://geotracker.waterboard gned_name=MW02	91&assigned_name=MW02&	store_num=		

Map ID Direction Distance				
Elevation			Database	EDR ID Number
D33 West 1/2 - 1 Mile Higher			CA WELLS	CAEDF0000073410
Well ID: Source: GAMA PFAS Testing: Groundwater Quality Data: GeoTracker Data:	date=&global_id=T060659929	1&assigned_name=MW04&s	MW0 nap/public/GamaDa store_num=	IITORING i4 taDisplay.asp?dataset=EDF&samp_ s&global_id=T0606599291&assi
D34 West 1/2 - 1 Mile Higher Well ID: Source:	T0606599291-MW05 EDF	Well Type: Other Name:	CA WELLS MON MW0	CAEDF0000035858
GAMA PFAS Testing: Groundwater Quality Data: GeoTracker Data:	date=&global_id=T060659929	1&assigned_name=MW05&	store_num=	taDisplay.asp?dataset=EDF&samp_ s&global_id=T0606599291&assi
D35 West 1/2 - 1 Mile Higher			CA WELLS	CAEDF0000123735
Well ID: Source: GAMA PFAS Testing: Groundwater Quality Data: GeoTracker Data:	date=&global_id=T060659929	1&assigned_name=MW11&	MW1 nap/public/GamaDa store_num=	IITORING 1 taDisplay.asp?dataset=EDF&samp_ s&global_id=T0606599291&assi
D36 West 1/2 - 1 Mile Higher			CA WELLS	CAEDF0000139554
Well ID: Source: GAMA PFAS Testing: Groundwater Quality Data: GeoTracker Data:	date=&global_id=T060659929	1&assigned_name=MW01&	MW0 nap/public/GamaDa store_num=	IITORING 11 taDisplay.asp?dataset=EDF&samp_ s&global_id=T0606599291&assi

Distance Elevation			Database	EDR ID Number
D37 West 1/2 - 1 Mile Higher			CA WELLS	CAEDF000009545
Well ID: Source: GAMA PFAS Testing: Groundwater Quality Data: GeoTracker Data:	date=&global_id=T060659929	1&assigned_name=MW14&	MW1 map/public/GamaDa store_num=	IITORING 4 taDisplay.asp?dataset=EDF&samp s&global_id=T0606599291&assi
D38 West 1/2 - 1 Mile Higher			CA WELLS	CAEDF0000065071
Well ID: Source: GAMA PFAS Testing: Groundwater Quality Data: GeoTracker Data:	date=&global_id=T060659929	1&assigned_name=MW06&	MW0 map/public/GamaDa store_num=	IITORING 16 taDisplay.asp?dataset=EDF&samp s&global_id=T0606599291&assi
D39 West I/2 - 1 Mile Higher			CA WELLS	CAEDF0000042671
Well ID: Source: GAMA PFAS Testing: Groundwater Quality Data: GeoTracker Data:	date=&global_id=T060659929	1&assigned_name=MW07&	MW0 map/public/GamaDa store_num=	IITORING ¹⁷ taDisplay.asp?dataset=EDF&samp s&global_id=T0606599291&assi
D40 West 1/2 - 1 Mile Higher			CA WELLS	CAEDF000006569
Well ID: Source: GAMA PFAS Testing: Groundwater Quality Data: GeoTracker Data:	date=&global_id=T060659929	1&assigned_name=MW10&	MW1 map/public/GamaDa store_num=	IITORING 0 taDisplay.asp?dataset=EDF&samp s&global_id=T0606599291&assi

Map ID Direction Distance Elevation					Database	EDR I	D Number
D41 West 1/2 - 1 Mile Higher					CA WELLS	CAEDFO	0000140537
Well ID: Source: GAMA PFA: Groundwate GeoTracker	er Quality Data:	date=&global_id=T0	vater.waterboard 606599291&assi	gned_name=MW098	MW0 map/public/GamaDat	taDisplay.a	sp?dataset=EDF&samp_ =T0606599291&assi
D42 West 1/2 - 1 Mile Higher					CA WELLS	CAEDFO	0000124228
Well ID: Source: GAMA PFA Groundwate GeoTracker	er Quality Data:	date=&global_id=T0	vater.waterboard 606599291&assi	gned_name=MW128	MW1: map/public/GamaDat	taDisplay.a	sp?dataset=EDF&samp_ =T0606599291&assi
43 SW 1/2 - 1 Mile Lower					CA WELLS	CADWR	0000037772
Well ID: Source: Other Name Groundwate GeoTracker	er Quality Data:		vater.waterboard	Well Type: GAMA PFAS Testi s.ca.gov/gama/gama i3S03W18K001S&st	map/public/GamaDat	eported taDisplay.a	sp?dataset=DWR&samp_
1G WSW 1/4 - 1/2 Mile Lower	Site ID: Groundwater Flow: Shallow Water Dep Deep Water Depth: Average Water Dep Date:	Not Rep	orted		AQUIFLOW	50186	
2G WSW 1/4 - 1/2 Mile Lower	Site ID: Groundwater Flow: Shallow Water Dep Deep Water Depth: Average Water Dep Date:	Not Rep	orted orted orted		AQUIFLOW	50185	

AREA RADON INFORMATION

State Database: CA Radon

Radon Test Results

Zipcode	Num Tests	> 4 pCi/L
92553	13	0

Federal EPA Radon Zone for RIVERSIDE County: 2

```
Note: Zone 1 indoor average level > 4 pCi/L.
: Zone 2 indoor average level >= 2 pCi/L and <= 4 pCi/L.
: Zone 3 indoor average level < 2 pCi/L.
```

Federal Area Radon Information for RIVERSIDE COUNTY, CA

Number of sites tested: 12

Area	Average Activity	% <4 pCi/L	% 4-20 pCi/L	% >20 pCi/L
Living Area - 1st Floor	0.117 pCi/L	100%	0%	0%
Living Area - 2nd Floor	0.450 pCi/L	100%	0%	0%
Basement	1.700 pCi/L	100%	0%	0%

TOPOGRAPHIC INFORMATION

USGS 7.5' Digital Elevation Model (DEM)

Source: United States Geologic Survey

EDR acquired the USGS 7.5' Digital Elevation Model in 2002 and updated it in 2006. The 7.5 minute DEM corresponds to the USGS 1:24,000- and 1:25,000-scale topographic quadrangle maps. The DEM provides elevation data with consistent elevation units and projection.

Current USGS 7.5 Minute Topographic Map Source: U.S. Geological Survey

HYDROLOGIC INFORMATION

Flood Zone Data: This data was obtained from the Federal Emergency Management Agency (FEMA). It depicts 100-year and 500-year flood zones as defined by FEMA. It includes the National Flood Hazard Layer (NFHL) which incorporates Flood Insurance Rate Map (FIRM) data and Q3 data from FEMA in areas not covered by NFHL.

Source: FEMA Telephone: 877-336-2627 Date of Government Version: 2003, 2015

NWI: National Wetlands Inventory. This data, available in select counties across the country, was obtained by EDR in 2002, 2005 and 2010 from the U.S. Fish and Wildlife Service.

State Wetlands Data: Wetland Inventory

Source: Department of Fish and Wildlife Telephone: 916-445-0411

HYDROGEOLOGIC INFORMATION

AQUIFLOW^R Information System

Source: EDR proprietary database of groundwater flow information

EDR has developed the AQUIFLOW Information System (AIS) to provide data on the general direction of groundwater flow at specific points. EDR has reviewed reports submitted to regulatory authorities at select sites and has extracted the date of the report, hydrogeologically determined groundwater flow direction and depth to water table information.

GEOLOGIC INFORMATION

Geologic Age and Rock Stratigraphic Unit

Source: P.G. Schruben, R.E. Arndt and W.J. Bawiec, Geology of the Conterminous U.S. at 1:2,500,000 Scale - A digital representation of the 1974 P.B. King and H.M. Beikman Map, USGS Digital Data Series DDS - 11 (1994).

STATSGO: State Soil Geographic Database

Source: Department of Agriculture, Natural Resources Conservation Service (NRCS) The U.S. Department of Agriculture's (USDA) Natural Resources Conservation Service (NRCS) leads the national Conservation Soil Survey (NCSS) and is responsible for collecting, storing, maintaining and distributing soil survey information for privately owned lands in the United States. A soil map in a soil survey is a representation of soil patterns in a landscape. Soil maps for STATSGO are compiled by generalizing more detailed (SSURGO) soil survey maps.

SSURGO: Soil Survey Geographic Database

Source: Department of Agriculture, Natural Resources Conservation Service (NRCS) Telephone: 800-672-5559

SSURGO is the most detailed level of mapping done by the Natural Resources Conservation Service, mapping scales generally range from 1:12,000 to 1:63,360. Field mapping methods using national standards are used to construct the soil maps in the Soil Survey Geographic (SSURGO) database. SSURGO digitizing duplicates the original soil survey maps. This level of mapping is designed for use by landowners, townships and county natural resource planning and management.

LOCAL / REGIONAL WATER AGENCY RECORDS

FEDERAL WATER WELLS

PWS: Public Water Systems

Source: EPA/Office of Drinking Water

Telephone: 202-564-3750

Public Water System data from the Federal Reporting Data System. A PWS is any water system which provides water to at least 25 people for at least 60 days annually. PWSs provide water from wells, rivers and other sources.

PWS ENF: Public Water Systems Violation and Enforcement Data

Source: EPA/Office of Drinking Water

Telephone: 202-564-3750

Violation and Enforcement data for Public Water Systems from the Safe Drinking Water Information System (SDWIS) after August 1995. Prior to August 1995, the data came from the Federal Reporting Data System (FRDS).

USGS Water Wells: USGS National Water Inventory System (NWIS)

This database contains descriptive information on sites where the USGS collects or has collected data on surface water and/or groundwater. The groundwater data includes information on wells, springs, and other sources of groundwater.

OTHER STATE DATABASE INFORMATION

Groundwater Ambient Monitoring & Assessment Program

State Water Resources Control Board

Telephone: 916-341-5577

The GAMA Program is Californias comprehensive groundwater quality monitoring program. GAMA collects data by testing the untreated, raw water in different types of wells for naturally-occurring and man-made chemicals. The GAMA data includes Domestic, Monitoring and Municipal well types from the following sources, Department of Water Resources, Department of Heath Services, EDF, Agricultural Lands, Lawrence Livermore National Laboratory, Department of Pesticide Regulation, United States Geological Survey, Groundwater Ambient Monitoring and Assessment Program and Local Groundwater Projects.

Water Well Database Source: Department of Water Resources Telephone: 916-651-9648

California Drinking Water Quality Database

Source: Department of Public Health

Telephone: 916-324-2319

The database includes all drinking water compliance and special studies monitoring for the state of California since 1984. It consists of over 3,200,000 individual analyses along with well and water system information.

California Oil and Gas Well Locations

Source: Dept of Conservation, Geologic Energy Management Division Telephone: 916-323-1779 Oil and Gas well locations in the state.

California Earthquake Fault Lines

Source: California Division of Mines and Geology

The fault lines displayed on EDR's Topographic map are digitized quaternary fault lines prepared in 1975 by the United State Geological Survey. Additional information (also from 1975) regarding activity at specific fault lines comes from California's Preliminary Fault Activity Map prepared by the California Division of Mines and Geology.

RADON

State Database: CA Radon Source: Department of Public Health Telephone: 916-210-8558 Radon Database for California

PHYSICAL SETTING SOURCE RECORDS SEARCHED

Area Radon Information Source: USGS Telephone: 703-356-4020 The National Radon Database has been developed by the U.S. Environmental Protection Agency (USEPA) and is a compilation of the EPA/State Residential Radon Survey and the National Residential Radon Survey. The study covers the years 1986 - 1992. Where necessary data has been supplemented by information collected at private sources such as universities and research institutions.

EPA Radon Zones Source: EPA Telephone: 703-356-4020 Sections 307 & 309 of IRAA directed EPA to list and identify areas of U.S. with the potential for elevated indoor radon levels.

OTHER

Airport Landing Facilities: Private and public use landing facilities Source: Federal Aviation Administration, 800-457-6656

Epicenters: World earthquake epicenters, Richter 5 or greater Source: Department of Commerce, National Oceanic and Atmospheric Administration

California Earthquake Fault Lines: The fault lines displayed on EDR's Topographic map are digitized quaternary fault lines, prepared in 1975 by the United State Geological Survey. Additional information (also from 1975) regarding activity at specific fault lines comes from California's Preliminary Fault Activity Map prepared by the California Division of Mines and Geology.

STREET AND ADDRESS INFORMATION

© 2015 TomTom North America, Inc. All rights reserved. This material is proprietary and the subject of copyright protection and other intellectual property rights owned by or licensed to Tele Atlas North America, Inc. The use of this material is subject to the terms of a license agreement. You will be held liable for any unauthorized copying or disclosure of this material.

P1E-21-07-12 13989 MORENO ROSE PL MORENO VALLEY, CA 92553

Inquiry Number: 6575842.5 July 16, 2021

The EDR-City Directory Image Report



6 Armstrong Road Shelton, CT 06484 800.352.0050 www.edrnet.com

TABLE OF CONTENTS

SECTION

Executive Summary

Findings

City Directory Images

Thank you for your business. Please contact EDR at 1-800-352-0050 with any questions or comments.

Disclaimer - Copyright and Trademark Notice

This Report contains certain information obtained from a variety of public and other sources reasonably available to Environmental Data Resources, Inc. It cannot be concluded from this Report that coverage information for the target and surrounding properties does not exist from other sources. NO WARRANTY EXPRESSED OR IMPLIED, IS MADE WHATSOEVER IN CONNECTION WITH THIS REPORT. ENVIRONMENTAL DATA RESOURCES, INC. SPECIFICALLY DISCLAIMS THE MAKING OF ANY SUCH WARRANTIES, INCLUDING WITHOUT LIMITATION, MERCHANTABILITY OR FITNESS FOR A PARTICULAR USE OR PURPOSE ALL RISK IS ASSUMED BY THE USER. IN NO EVENT SHALL ENVIRONMENTAL DATA RESOURCES, INC. BE LIABLE TO ANYONE, WHETHER ARISING OUT OF ERRORS OR OMISSIONS, NEGLIGENCE, ACCIDENT OR ANY OTHER CAUSE, FOR ANY LOSS OR DAMAGE, INCLUDING, WITHOUT LIMITATION, SPECIAL, INCIDENTAL, CONSEQUENTIAL, OR EXEMPLARY DAMAGES. ANY LIABILITY ON THE PART OF ENVIRONMENTAL DATA RESOURCES, INC. IS STRICTLY LIMITED TO A REFUND OF THE AMOUNT PAID FOR THIS REPORT. Purchaser accepts this Report "AS IS". Any analyses, estimates, ratings, environmental risk levels or risk codes provided in this Report are provided for illustrative purposes only, and are not intended to provide, nor should they be interpreted as providing any facts regarding, or prediction orforecast of, any environmental risk for any property. Only a Phase I Environmental Site Assessment performed by an environmental professional can provide information regarding the environmental risk for any property. Additionally, the information provided in this Report is not to be construed as legal advice.

Copyright 2020 by Environmental Data Resources, Inc. All rights reserved. Reproduction in any media or format, in whole or in part, of any report or map of Environmental Data Resources, Inc. or its affiliates is prohibited without prior written permission.

EDR and its logos (including Sanborn and Sanborn Map) are trademarks of Environmental Data Resources, Inc. or its affiliates. All other trademarks used herein are the property of their respective owners.

EXECUTIVE SUMMARY

DESCRIPTION

Environmental Data Resources, Inc.'s (EDR) City Directory Report is a screening tool designed to assist environmental professionals in evaluating potential liability on a target property resulting from past activities. EDR's City Directory Report includes a search of available city directory data at 5 year intervals.

RECORD SOURCES

EDR's Digital Archive combines historical directory listings from sources such as Cole Information and Dun & Brad street. These standard sources of property information complement and enhance each other to provide a more comprehensive report.

EDR is licensed to reproduce certain City Directory works by the copyright holders of those works. The purchaser of this EDR City Directory Report may include it in report(s) delivered to a customer. Reproduction of City Directories without permission of the publisher or licensed vendor may be a violation of copyright.



RESEARCH SUMMARY

The following research sources were consulted in the preparation of this report. A check mark indicates where information was identified in the source and provided in this report.

<u>Year</u>	<u>Target Street</u>	Cross Street	<u>Source</u>
2017	\checkmark		EDR Digital Archive
2014	\checkmark		EDR Digital Archive
2010	\checkmark		EDR Digital Archive
2005	\checkmark		EDR Digital Archive
2000	\checkmark		EDR Digital Archive
1995	\checkmark		EDR Digital Archive
1992	\checkmark		EDR Digital Archive
1986	\checkmark		HAINES AND COMPANY
1980	\checkmark		HAINES AND COMPANY
1976	\checkmark		HAINES AND COMPANY
1973	\checkmark		HAINES AND COMPANY

FINDINGS

TARGET PROPERTY STREET

13989 MORENO ROSE PL MORENO VALLEY, CA 92553

<u>Year</u>	<u>CD Image</u>	<u>Source</u>
MORENO	ROSE PL	
2017	pg A1	EDR Digital Archive
2014	pg A3	EDR Digital Archive
2010	pg A5	EDR Digital Archive
2005	pg A7	EDR Digital Archive
2000	pg A9	EDR Digital Archive
1995	pg A11	EDR Digital Archive
1992	pg A13	EDR Digital Archive
1986	pg A15	HAINES AND COMPANY
1980	pg A17	HAINES AND COMPANY
1976	pg A19	HAINES AND COMPANY
1973	pg A21	HAINES AND COMPANY

<u>SARAH ST</u>


2017	pg A2	EDR Digital Archive
2014	pg A4	EDR Digital Archive
2010	pg A6	EDR Digital Archive
2005	pg A8	EDR Digital Archive
2000	pg A10	EDR Digital Archive
1995	pg A12	EDR Digital Archive
1992	pg A14	EDR Digital Archive
1986	pg A16	HAINES AND COMPANY
1980	pg A18	HAINES AND COMPANY
1976	pg A20	HAINES AND COMPANY
1973	pg A22	HAINES AND COMPANY

FINDINGS

CROSS STREETS

No Cross Streets Identified

City Directory Images




-

Source EDR Digital Archive

MORENO ROSE PL 2017

13881	OM, PIEN
13891	OM, PIEN
13900	MARTINEZ, RAUL
13915	BURNETT, DAVID W
13926	VILLA, ANNETTE M
13927	OJOKOT, BENJAMIN
13938	YEPEZ, ANGEL B
13939	YOUNG, LAWRENCE E
13963	VILLALVA, ASHLEY
13975	SAULS, DAVION
13988	NGUYEN, CHERRY



-

Source EDR Digital Archive

SARAH ST 2017

13880 JASSO, JUAN 13890 MEDINA, CHARISSE M 13900 AYALA, IGNACIO P 13914 HILDRETH, LAWRENCE A 13926 MCCABE, SHANNON 13938 DELGADO, LUCY 13950 DIXON, LANALA M 13962 MORGAN, JAMIE C 13974 LEWIS, FRANCES E 13988 TRUDEAU, TRAVIS

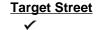


-

Source EDR Digital Archive

MORENO ROSE PL 2014

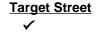
13880	AUGUSTENBORG, MICHELLE
13890	ARTEAGA, FERMIN
13891	BRIBER, LEON
13900	WOOD, CLINTON W
13901	OCCUPANT UNKNOWN,
13914	CALVERLEY, L R
13915	SERNA, WENDY
13926	OCCUPANT UNKNOWN,
13927	OJOKOT, BENJAMIN
13938	OCCUPANT UNKNOWN,
13939	JACKSON, HAYWARD
13950	CARDINEL, DANIEL
13951	OCCUPANT UNKNOWN,
13962	GONZALEZ, VALERIE
	SMITH, TRIONA
13963	OCCUPANT UNKNOWN,
13974	LANSING, BOUNNHONG
13975	CHHUN, HOUT
13988	VALENZUELA, SUSAN V
13989	HOFFMAN, AMY



-

Source EDR Digital Archive

- 13880THONGVANH, BOUNHIENG13890MONTGOMERY, MICHAEL E
- 13914 RIBEIRO, EUGENE
- 13926 OCCUPANT UNKNOWN,
- 13938 DELGADO, LUCY
- 13950 OCCUPANT UNKNOWN,
- 13962 MORGAN, JAMIE C
- 13974 SANCHEZ, JOSE
- 13988 JEFFERSON, VERONA M

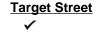


-

Source EDR Digital Archive

MORENO ROSE PL 2010


13880	GOBEA, SERGIO
13881	BRANSFORD, TRINETTE
13890	BURNEY, CHERYL
13891	OM, PIEN
13900	BAKER, L
13901	OCCUPANT UNKNOWN,
13905	JUAN, MICHAEL J
13914	CALVERLEY, L R
13915	SERNA, SENGTHIEN
13926	MELGOZA, STEPHANIE
13927	MARTINEZ, JOSE C
13938	SOMVANG, HONGDY
13939	SANCHEZ, HILDA
13950	OCCUPANT UNKNOWN,
13951	SANTANA, RAFAEL C
13962	CRANDLE, SHANNON M
	LOMELI, I
13963	PHANTHAWONG, KAE
13974	BELLAMY, CARLOS G
13975	MACIAS, EDWARD
13988	VALENZUELA, SUSAN V
13989	HOFFMAN, AMY



-

Source EDR Digital Archive

- 13890 JONES-LOUIS, KARLA
 13900 KIM, PHORN
 13914 HEL, SUNGKHA
 13926 HARRIS, JOAN
 13938 OCCUPANT UNKNOWN,
 13950 PHIMMASANE, SYTHONG
 13962 SPELLS, GREGORY
 13974 GORDON, LORELEI
 YTJ TOWING
- 13988 GILL, ELLEN J

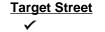


-

Source EDR Digital Archive

MORENO ROSE PL 2005

13880	TAYLOR, JANICE
13881	MAPLES, BONNIEJO J
13891	PHANTHAWONG, KAE
13900	WILDER, SHARON L
13905	JUAN, MICHAEL J
13914	OCCUPANT UNKNOWN,
13915	CRUICKSHANK, TANIA L
13926	MASTERS, N
13927	BRONSON, JIMMY
13938	SAAVEDRA, STEVEN
13939	SANCHEZ, HILDA
13950	JOHNSON, M
13951	SANTANA, RAFAEL
13962	ANDERSON, SANDRA G
	KNIGHT, DEBORAH A
13963	OCCUPANT UNKNOWN,
13974	SAYAVONG, KHEK
13975	MACIAS, EDWARD
13988	SIHACONF, SUNNY S
13989	RIBEIRO, EUGENE W



-

Source EDR Digital Archive

SARAH ST 2005

13880 GILMORE, STEVEN
13890 JONES, KARLA
13900 OCCUPANT UNKNOWN,
13914 OCCUPANT UNKNOWN,
13926 KELLY, R
13938 OCCUPANT UNKNOWN,
13962 OCCUPANT UNKNOWN,
13974 PURDY, JASON
13988 CLEMENS, TRAVIS

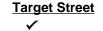


-

Source EDR Digital Archive

MORENO ROSE PL 2000

13890 JONES, WANDA J 13891 OCCUPANT UNKNOWN, 13901 OCCUPANT UNKNOWN, 13914 OCCUPANT UNKNOWN, 13926 OCCUPANT UNKNOWN, 13927 OCCUPANT UNKNOWN, 13938 OCCUPANT UNKNOWN, 13939 OCCUPANT UNKNOWN, 13950 SHANNON, PAMELA 13951 OCCUPANT UNKNOWN, 13963 OCCUPANT UNKNOWN, 13975 OCCUPANT UNKNOWN, 13989 **RIBEIRO, E W**




-

Source EDR Digital Archive

SARAH ST 2000

13926 CLARK, GREGORY
13938 SLEDTE, C
13962 OCCUPANT UNKNOWN,
13974 OCCUPANT UNKNOWN,
13988 ADAMS, CAROLYN

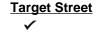


-

Source EDR Digital Archive

MORENO ROSE PL 1995

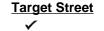
13890	DOSTER, DELORES
13900	OCCUPANT UNKNOWNN
13901	LEAVELLE, K
13914	LACEY, T
13915	CARSON, JAS
13926	OCCUPANT UNKNOWNN
13927	DUPUIS, CAROL
13938	BENTON, JOHN
13939	HOLLOWAY, PATRINA
13950	POSEY, FAYE
13951	OCCUPANT UNKNOWNN
13962	NUENKAW, CHITRA
13963	DELGADO, LETTI
13974	VANANTWERP, LILLIAN M
13975	OCCUPANT UNKNOWNN
13976	OCCUPANT UNKNOWNN
13988	CLARK, MATTHEW E
13989	ANDERSON, PAUL
	DAVIS, JOHN
	LANGKANS, CYNTHIA L
	RIBEIRO, E W



-

Source EDR Digital Archive

- 13890 OCCUPANT UNKNOWNN
 13900 OCCUPANT UNKNOWNN
 13926 KING, WILLIAM
 13938 OCCUPANT UNKNOWNN
 13950 OCCUPANT UNKNOWNN
 13962 HUNT, RHONDA L
- 13974 OCCUPANT UNKNOWNN

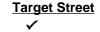


-

Source EDR Digital Archive

MORENO ROSE PL 1992

13926 REYES, MARIA
13974 SOUVANNA, KHILY S
13989 ANDERSON, PAUL RIBEIRO, E W



-

Source EDR Digital Archive

SARAH ST 1992

13926 KING, WILLIAM13974 RATTANASINH, CHAMPA13988 WALKER, ANDRE




-

<u>Source</u> HAINES AND COMPANY

MORENO ROSE PL 198	36
--------------------	----

13880	VANG YEE	242-7451 +6
13881	КНЕМРНОММА КНАММУ	
13890	VANG PANG YING	924-1347 5
13891	XXXXX	00
13900	VANG CHIA XANG	924-3126 5
13914	XXXX	00
13915	HER JOU LEE	924-0637 +0
13926	XXXX	00
13927	SOUNG YING GNIA	924-3065 +6
13939	SAECHAO SAENG TA	924-0660 +0
13951	XXXX	00
13962	XXXX	00
13963	THAO LUE	924-6930 +6
13974	THONGVILAY NITH	242-4904 +0
13975	MEZA EVELYN	924-6256 +6
13988	SYDAVONG SOUKSAMON	NE 242-4026 +6
13989	ANDERSON JEWEL	242-2177 +0
	ANDERSON PAUL	242-2177 4
	RIBEIRO EUGENE	242-2177 +0
	RIBEIRO LEXIA	242-2177 +0
	0 BUS 20 RES	11 NEW



-

Source HAINES AND COMPANY

	AH 923 NYMEA		SORATE
13950	SOUNG BEI	E WANG	924-4813 5
13962	YANG PANG PAO		924-0332 +6
13974	RATTANASINH CHAMPA		924-6023 +6
13988	XXXX		00
*	0 BUS	4 RES	2 NEW



-

<u>Source</u> HAINES AND COMPANY

	MORENO ROSE PL 19	980
	ENO ROSE PL	92388
13880 13881 13890 13891	XXXX SCHAUER RANDY ANDRIST S HUCKE BETH DUGGAN DEBORAH	00 653-9796 +0 653-1622 9 653-6018 +0 653-7630 9
13900 13901 13914 13915 13926 13927	XXXX ELLIS TIMOTHY B ROBBINS MICHAEL WALLACE MICHAEL B GREVE JOHN R	$\begin{array}{r} 00\\ 653-4868+0\\ 653-8725+0\\ 653-9254 \\ 653-6542+0 \end{array}$
13938 13939 13951 13962	XXXX ESPINOSA STEVE XXXX XXXX	00 653-8734 +0 00 00
13963 13974 13975 13988 *	PELLAND KENT BAKER KENDELL BARTHOLOMEW ROBT VELIZ DOMINGO 0 BUS 18 RES	653-4552 7 653-7452 +0 653-0203 +0 653-8637 +0 9 NEW



-

<u>Source</u> HAINES AND COMPANY

SARA	AH 92388	SUNN	YMEAD
13880	MYERS TERRY	,	653-4317+0
13890	FARR THOS		653-4018 6
13900	DELOREY ROE	BT	653-2725 7
13914	XXXX		00
13926	HAWLEY ROBI	ſ	653-4423 7
13935	ISENHOWER M	IP	653-5141+0
13938	XXXX		00
13974	LAMM PETER		653-0015+0
13988	BARRERA DAN	IL	653-7252+0
*	OBUS	9 RES	4 NEW

	<u>Targ</u>	get Street	<u>Cross S</u>	<u>street</u>	<u>Source</u>	
	\checkmark	•	-		HAINES AND COMPANY	
		MOF		OSE PL	1976	
	MORE	NO ROSE	PL.	92388	SUNNYMEAD	
	TIOTIL				1 11 12 1 11 11 11 11 11 11 11 11	
	14100				PATRIAL CONTRACTOR	
	13880	XXXX			00	
5	13881	KNIGHT	MERR	ITT L	653-8702+6	
5	13890	XXXX			00	
5	13901	JORGEN	SEN L	ARRY	653-4459+6	
2	13915	ZUNDEL	SONJ	A	653-8744+6	
3	13926	CALDWE	LL JO	N	653-2429+6	
	13927	KILPAT	RICK	JAS C	653-6966+6	
	13938				653-2005+6	
5	13939			6	653-2598 5	
-	13950			-	653-1370+6	
3	13951				653-4090+6	
	13962	GONZAL			653-1525 4	
5	13963			-	653-1660 5	
5	13974				653-5020 5	
5		SHETTE			653-2006+6	
5	13988				653-4750 5	
	12000	JOHNSO			653-4750 5	
	13989	BJERKE			653-1643+6	
5		JONES			653-1643+6	
				20 RES		
5		0 0	05	LU KL		

Target Street Cross Street ✓

-

<u>Source</u> HAINES AND COMPANY

	SARAH 92	2388 SUNN	YMEAD	
•				
	13880 SIMM	IONS ISAAC	L	653-5691 4
	13890 FARR	THOS		653-4018+6
l	13900 ADAM	O FELIX		653-2725+6
	WATS	ON ALAN		653-2725+6
	13914 NATA	LE EDW		653-4189
	13926 BIXL	ERCE		653-1226+6
	13938 XXX	X		00
	13950 EDGE	LL P		653-6040 4
l	13962 SAND	ERS GED R		653-2345+6
	13974 MILL	ER RODNEY		653-5339+6
	13988 DENN	IS JOHN		653-5824
	* 0	BUS 11	RES	6 NEW
I				

Target Street Cross Street ✓

-

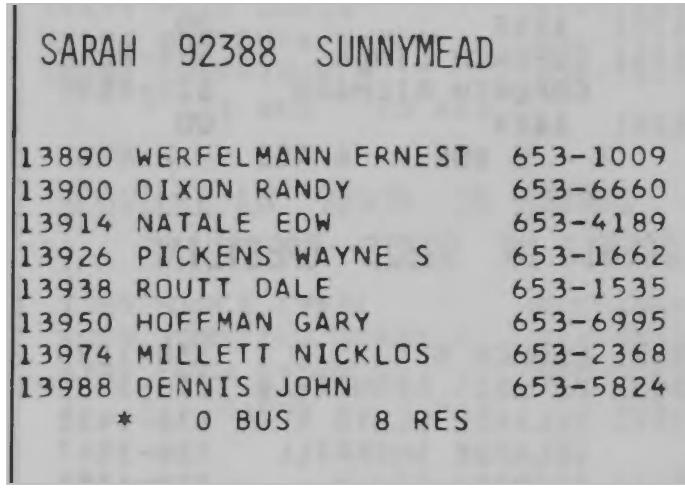
<u>Source</u> HAINES AND COMPANY

MORENO ROSE PL 1973

MORE	NO ROSE	PL 923	88 SUNNYMEAD
13881 13891 13900 13901 13914 13914 13915 13926 13927 13938 13939 13950 13951 13963 13988	JACOBSO GURIN J MILLER GRAY HA MILLS L WILSON RAMEY F VELAZOL MAYFIEL MURPHY PRATTER WHITMOR STANDFI HAZEN E	ON ROLLAN ARTHUR L ARTY A ARRY L MERVIN E OBT S DEZ REINA D DAVID JACK B JIMMY E CHERRY	ID V 653-2518 653-5669 653-7875 653-4327 653-2309 653-2309 653-2540 653-2540 653-3292 LDO 653-4142 L 653-5191 653-1916 653-2440 653-1888
13989	SPENCER 0 BL	GERALD	653-6008 ES



Source HAINES AND COMPANY





KEITH JONES, DIRECTOR

July 23, 2021

Riverside County Hazardous Materials has reopened to limited in-person services. We will be implementing the best practices to serve our customers in person while preventing the transmission and spread of COVID-19.

Due to the ongoing COVID-19 national state of emergency, and Orders by the Riverside County Health Officer, the Riverside County Department of Environmental Health has continued to request that our employees work remotely to support you.

Records Request services will continue to be available but please be patient with us and understand that staff is limited.

Responses will be provided **temporarily via email** and will resume to respond via US Mail once the pandemic has rectified.

During this time records will be provided in five different ways after fees are paid.

- 1) In office appointments for viewing of larger files only
- 2) Email Only small files no larger than ¼ inch qualify
- 3) US Mail files that are appropriately sized for mailing will qualify Additional Copy and Reproduction Fees will apply
- 4) USPS / FedEx larger files that are unable to be mailed via US Mail will be shipped at the requestor's expense Additional Copy and Reproduction Fees will apply
- 5) Pick Up By appointment only Additional Copy and Reproduction Fees will apply

For questions please call (951) 358-5055 or visit our website for information www.rivcoeh.org

Environmental Protection & Oversight Division Hazardous Materials Management Branch Attn: Records Management P.O. Box 7909 Riverside, CA 92513-7909 Ph: (951) 358-5055 Fax (951) 358-5342

*additional fees may include costs for appt. cancellation/no show, time per service, scan/fax/mail of documents, cd/dvd

4065 County Circle Drive, Room 104, Riverside CA 92503 (951) 358-5055 Fax (951) 358-5342 Mailing Address: P.O. Box 7909, Riverside, CA 92513-7909



KEITH JONES, DIRECTOR

RELEASE OF RECORDS RESPONSE

July 23, 2021

Service Request No: 51785

Priority One Environmental, Inc 40686 Chiantri Cir Murrieta, CA 92562 Attn: Paul Robinson

Your request concerning **Hazardous Materials Management Records** has been received and a file search has been conducted. The appropriate action has been taken.

Site Address	City	Records Found
13880 – 1375 Moreno Rose Place	Moreno Valley	🗆 YES 🖾 NO
THIS IS NOT AN INVOICE	Estimated Cost	\$0.00

If no records are found, no further action will be taken.

If records are found, please contact our office at (951) 358-5055 to schedule a file review appointment. Records will be available for 30 days from the date of this letter, after which a new Records Request will need to be submitted.

** There is a clerical records research fee of \$.50 for the first page, plus \$.10 per additional

page **Records will not be made available until this fee is paid**

Other fees may apply

Note: Additional time for processing may be required

Appointments are scheduled in one (1) hour increments, not to exceed two (2) hours.

Environmental Protection & Oversight Division Hazardous Materials Management Branch Attn: Records Management P.O. Box 7909 Riverside, CA 92513-7909 Ph: (951) 358-5055 Fax (951) 358-5342

*additional fees may include costs for appt. cancellation/no show, time per service, scan/fax/mail of documents, cd/dvd

4065 County Circle Drive, Room 104, Riverside CA 92503 (951) 358-5055 Fax (951) 358-5342 Mailing Address: P.O. Box 7909, Riverside, CA 92513-7909



KEITH JONES, DIRECTOR

July 23, 2021

Riverside County Hazardous Materials has reopened to limited in-person services. We will be implementing the best practices to serve our customers in person while preventing the transmission and spread of COVID-19.

Due to the ongoing COVID-19 national state of emergency, and Orders by the Riverside County Health Officer, the Riverside County Department of Environmental Health has continued to request that our employees work remotely to support you.

Records Request services will continue to be available but please be patient with us and understand that staff is limited.

Responses will be provided **temporarily via email** and will resume to respond via US Mail once the pandemic has rectified.

During this time records will be provided in five different ways after fees are paid.

- 1) In office appointments for viewing of larger files only
- 2) Email Only small files no larger than ¼ inch qualify
- 3) US Mail files that are appropriately sized for mailing will qualify Additional Copy and Reproduction Fees will apply
- 4) USPS / FedEx larger files that are unable to be mailed via US Mail will be shipped at the requestor's expense Additional Copy and Reproduction Fees will apply
- 5) Pick Up By appointment only Additional Copy and Reproduction Fees will apply

For questions please call (951) 358-5055 or visit our website for information www.rivcoeh.org

Environmental Protection & Oversight Division Hazardous Materials Management Branch Attn: Records Management P.O. Box 7909 Riverside, CA 92513-7909 Ph: (951) 358-5055 Fax (951) 358-5342

*additional fees may include costs for appt. cancellation/no show, time per service, scan/fax/mail of documents, cd/dvd

4065 County Circle Drive, Room 104, Riverside CA 92503 (951) 358-5055 Fax (951) 358-5342 Mailing Address: P.O. Box 7909, Riverside, CA 92513-7909



KEITH JONES, DIRECTOR

RELEASE OF RECORDS RESPONSE

July 23, 2021

Service Request No: 51786

Priority One Environmental, Inc 40686 Chiantri Cir Murrieta, CA 92562 Attn: Paul Robinson

Your request concerning **Hazardous Materials Management Records** has been received and a file search has been conducted. The appropriate action has been taken.

Site Address	City	Records Found
13880 – 13974 Sarah Street	Moreno Valley	🗆 YES 🖾 NO
THIS IS NOT AN INVOICE	Estimated Cost	\$0.00

If no records are found, no further action will be taken.

If records are found, please contact our office at (951) 358-5055 to schedule a file review appointment. Records will be available for 30 days from the date of this letter, after which a new Records Request will need to be submitted.

** There is a clerical records research fee of \$.50 for the first page, plus \$.10 per additional

page **Records will not be made available until this fee is paid**

Other fees may apply

Note: Additional time for processing may be required

Appointments are scheduled in one (1) hour increments, not to exceed two (2) hours.

Environmental Protection & Oversight Division Hazardous Materials Management Branch Attn: Records Management P.O. Box 7909 Riverside, CA 92513-7909 Ph: (951) 358-5055 Fax (951) 358-5342

*additional fees may include costs for appt. cancellation/no show, time per service, scan/fax/mail of documents, cd/dvd

4065 County Circle Drive, Room 104, Riverside CA 92503 (951) 358-5055 Fax (951) 358-5342 Mailing Address: P.O. Box 7909, Riverside, CA 92513-7909



Assessor - County Clerk - Recorder Riverside County, CA

Property Detail						
	Assessment No.	479220024				
	APN	479220024				
13989 MORENO ROSE PL MORENO VALLEY CA 92553	Property Type	Apartment 21 - 40 Units				
	Neighborhood	Apartments - Menifee / Perris / Moreno Valley				
	Acreage	8.99				

Legal Description

8.99 ACRES M/L IN POR LOT 7 BLK 101 MB 011/010 SB BEAR VALLEY & ALESSANDRO DEVELOPMENT CO Lot 7 Block 101 SubdivisionName BEAR VALLEY & ALESSANDRO DEVELOPMENT CO Acres 008.99 M/L LotType Lot RecMapType Map Book RecordedCOCode SB MapPlatB 011 MapPlatP 010 PortionLot Portion

	Value History (Part 1)										
Year	Reason Date		Mark	et Value		Factored Base Year Value					
real	Reason Date	Land	Improvement	Living Improvement	Total	Land	Improvement	Living Improvement	Total		
2017	Other 01/01/2017					\$79,611	\$437,926		\$517,537		
2018	Other 01/01/2018					\$81,203	\$446,684		\$527,887		
2019	01/01/2019					\$82,827	\$455,617		\$538,444		
2020	01/01/2020					\$84,483	\$464,729		\$549,212		
2021	01/01/2021					\$3,525,000	\$3,235,000		\$6,760,000		

	Value History (Part 2)										
Vaar	Restricted Value				Assessed Value			Penalty	Exemption	Net Taxable Value	
Year	Land	Improvement	Living Improvement	Total	Land	Improvement	Living Improvement	Total			
2017					\$79,611	\$437,926		\$517,537			\$517,537
2018					\$81,203	\$446,684		\$527,887			\$527,887
2019					\$82,827	\$455,617		\$538,444			\$538,444
2020					\$84,483	\$464,729		\$549,212			\$549,212
2021					\$3,525,000	\$3,235,000		\$6,760,000			\$6,760,000

Transfer History								
Doc # Sales Price Date Vacant Land								
2020-0637230	\$6,760,000	12/15/2020	False					
2017-0457610	\$0	11/2/2017	False					
2006-0308627	\$0	4/28/2006	False					
1989-0198172-S	\$0	6/16/1989	False					
1981-0000028-D	\$0	1/5/1981	False					

Features	
i cutui co	

Land Details							
Primary Use	Land Type	Acres	Eff. Frontage	Eff. Depth			
Commercial	LandLine 01 / 479220024 / Commercial	8.99	0.00	0.00			

13880 Moreno Rose Pl. - Building Details

Address 13989 MORENO ROSE PL

Type Apartment 21 - 40 Units Year Built 1956

Floor Areas						
Description	Description Level Gross Area Finished Area Construction Typ					
Main Dwelling	Ground	1098.00	1098.00	Wood or Light Steel (D)		
	Unit Counts					
Units/Cos	Units/Costs		ategory	Description		
2	2		om Count	Bedroom		
1		Ro	om Count	Bath - Full		

13880 Sarah Pl. - Building Details

Address 13989 MORENO ROSE PL

Type Apartment 21 - 40 Units

Year Built 1956

Floor Areas					
Description	Level	Gross Area	Finished Area	Construction Type	
Main Dwelling	Ground	768.00	768.00	Wood or Light Steel (D)	
Unit Counts					
Units/Cost	Units/Costs		ategory	Description	
2		Rc	om Count	Bedroom	
1		Rc	om Count	Bath - Full	

13881 Moreno Rose Pl. - Building Details

Address 13989 MORENO ROSE PL

Type Apartment 21 - 40 Units Year Built 1956

	Floor Areas						
Description	Description Level Gross Area Finished Area Construction Type						
Main Dwelling	Ground	768.00	768.00	Wood or Light Steel (D)			
	Unit Counts						
Units/Cos	Units/Costs		Category	Description			
2	2		oom Count	Bedroom			
1	1		oom Count	Bath - Full			

13890 Moreno Rose Pl. - Building Details

Address 13989 MORENO ROSE PL Type Apartment 21 - 40 Units

Year Built 1956

Floor Areas						
Description	Description Level Gross Area Finished Area Construction					
Main Dwelling	Ground	768.00	768.00	Wood or Light Steel (D)		
	Unit Counts					
Units/Cos	Units/Costs		Category	Description		
2	2		oom Count	Bedroom		
1		Ro	oom Count	Bath - Full		

13890 Sarah Pl. - Building Details

Address 13989 MORENO ROSE PL

Type Apartment 21 - 40 Units

Year Built 1956

Floor Areas						
Description	Level	Gross Area Finished Area Construction		Construction Type		
Main Dwelling	Ground	768.00	768.00	Wood or Light Steel (D)		
	Unit Counts					
Units/Cos	Units/Costs		Category	Description		
2		Rc	oom Count	Bedroom		
1		Rc	oom Count	Bath - Full		

Address 13989 MORENO ROSE PL

Type Apartment 21 - 40 Units Year Built 1956

	Floor Areas					
Description	Description Level Gross Area Finished Area Construction Type					
Main Dwelling	Ground	768.00	768.00	Wood or Light Steel (D)		
		Unit	Counts			
Units/Cos	Units/Costs Category Description			Description		
2	2		om Count	Bedroom		
1	1 Room Count			Bath - Full		

Address 13989 MORENO ROSE PL

Type Apartment 21 - 40 Units Year Built 1956

	Floor Areas					
Description	Description Level Gross Area Finished Area Construction Type					
Main Dwelling	Ground	768.00	768.00	Wood or Light Steel (D)		
	Unit Counts					
Units/Cos	Units/Costs Category Description			Description		
2		Rc	oom Count	Bedroom		
1	1 Room Count		oom Count	Bath - Full		

Address 13989 MORENO ROSE PL

Type Apartment 21 - 40 Units

Year Built 1956

Floor Areas						
Description	Description Level Gross Area Finished Area Construction Type					
Main Dwelling	Ground	768.00	768.00	Wood or Light Steel (D)		
	Unit Counts					
Units/Cost	Units/Costs Category Description			Description		
2	2 Roon		oom Count	Bedroom		
1	1 Room		oom Count	Bath - Full		

Address 13989 MORENO ROSE PL

Type Apartment 21 - 40 Units Year Built 1956

	Floor Areas					
Description	Description Level Gross Area Finished Area Construction Type					
Main Dwelling	Ground	768.00	768.00	Wood or Light Steel (D)		
	Unit Counts					
Units/Cos	Units/Costs Category Description			Description		
2		Rc	oom Count	Bedroom		
1	1		oom Count	Bath - Full		

Address 13989 MORENO ROSE PL Type Apartment 21 - 40 Units

Year Built 1956

	Floor Areas					
Description	Description Level Gross Area Finished Area Construction Type					
Main Dwelling	Ground	768.00	768.00	Wood or Light Steel (D)		
	Unit Counts					
Units/Cos	Units/Costs Category Descr			Description		
2		Rc	om Count	Bedroom		
1	1 Room Count		om Count	Bath - Full		

Address 13989 MORENO ROSE PL

Type Apartment 21 - 40 Units

Year Built 1956

Floor Areas						
Description	Description Level Gross Area Finished Area Construction Type					
Main Dwelling	Ground	768.00	768.00	Wood or Light Steel (D)		
	Unit Counts					
Units/Cost	Units/Costs Category Description			Description		
2	2 Roor		oom Count	Bedroom		
1	1 Room		oom Count	Bath - Full		

Address 13989 MORENO ROSE PL Type Apartment 21 - 40 Units

Year Built 1956

	Floor Areas					
Description	Description Level Gross Area Finished Area Construction Type					
Main Dwelling	Ground	768.00	768.00	Wood or Light Steel (D)		
		Unit	Counts			
Units/Cos	Units/Costs Category Description			Description		
2		Ro	om Count	Bedroom		
1	1		om Count	Bath - Full		

Address 13989 MORENO ROSE PL Type Apartment 21 - 40 Units

Year Built 1956

	Floor Areas					
Description	Description Level Gross Area Finished Area Construction Type					
Main Dwelling	Ground	768.00	768.00	Wood or Light Steel (D)		
		Unit	Counts			
Units/Cos	Units/Costs Category			Description		
2		Rc	oom Count	Bedroom		
1	1 R		oom Count	Bath - Full		

Address 13989 MORENO ROSE PL

Type Apartment 21 - 40 Units

Year Built 1956

	Floor Areas					
Description	Description Level Gross Area Finished Area Construction Type					
Main Dwelling	Ground	744.00	744.00	Wood or Light Steel (D)		
	Unit Counts					
Units/Cost	Units/Costs Category Description			Description		
2	2 Room		oom Count	Bedroom		
1		Rc	oom Count	Bath - Full		

Address 13989 MORENO ROSE PL

Type Apartment 21 - 40 Units Year Built 1956

	Floor Areas					
Description	Description Level Gross Area Finished Area Construction Type					
Main Dwelling	Ground	768.00	768.00	Wood or Light Steel (D)		
		Unit	Counts			
Units/Cos	Units/Costs Category			Description		
2		Rc	oom Count	Bedroom		
1		Rc	oom Count	Bath - Full		

Address 13989 MORENO ROSE PL Type Apartment 21 - 40 Units

Year Built 1956

	Floor Areas					
Description	Description Level Gross Area Finished Area Construction Type					
Main Dwelling	Ground	768.00	768.00	Wood or Light Steel (D)		
	Unit Counts					
Units/Cost	Units/Costs Category Description			Description		
2		Room Count		Bedroom		
1		Room Count		Bath - Full		

Address 13989 MORENO ROSE PL

Type Apartment 21 - 40 Units

Year Built 1956

	Floor Areas					
Description	Description Level Gross Area Finished Area Construction Type					
Main Dwelling	Ground	744.00	744.00	Wood or Light Steel (D)		
	Unit Counts					
Units/Cost	Units/Costs Category Description			Description		
2	2 Room		oom Count	Bedroom		
1		Rc	oom Count	Bath - Full		

Address 13989 MORENO ROSE PL

Type Apartment 21 - 40 Units Year Built 1956

	Floor Areas					
Description	Description Level Gross Area Finished Area Construction Type					
Main Dwelling	Ground	768.00	768.00	Wood or Light Steel (D)		
		Unit	Counts			
Units/Cos	Units/Costs Category			Description		
2		Room Count		Bedroom		
1	1 Room Count		om Count	Bath - Full		

Address 13989 MORENO ROSE PL Type Apartment 21 - 40 Units

Year Built 1956

	Floor Areas					
Description	Description Level Gross Area Finished Area Construction Type					
Main Dwelling	Ground	768.00	768.00	Wood or Light Steel (D)		
		Unit	Counts			
Units/Cos	Units/Costs Category			Description		
2		Room Count		Bedroom		
1	1 Room Count		om Count	Bath - Full		

Address 13989 MORENO ROSE PL

Type Apartment 21 - 40 Units

Year Built 1956

Floor Areas						
Description	Description Level Gross Area Finished Area Construction Type					
Main Dwelling	Ground	744.00	744.00	Wood or Light Steel (D)		
		Unit	Counts			
Units/Cos	Units/Costs Category Desc			Description		
2	2		om Count	Bedroom		
1 R		om Count	Bath - Full			

Address 13989 MORENO ROSE PL

Type Apartment 21 - 40 Units Year Built 1956

	Floor Areas					
Description	Description Level Gross Area Finished Area Construction Type					
Main Dwelling	Ground	768.00	768.00	Wood or Light Steel (D)		
	Unit Counts					
Units/Cost	Units/Costs Category			Description		
2	2 Room Count		oom Count	Bedroom		
1	1 Room Count		Bath - Full			

Address 13989 MORENO ROSE PL

Type Apartment 21 - 40 Units Year Built 1956

	Floor Areas					
Description	Description Level Gross Area Finished Area Construction Type					
Main Dwelling	Ground	768.00	768.00	Wood or Light Steel (D)		
		Unit	Counts			
Units/Cos	Units/Costs Category			Description		
2		Room Count		Bedroom		
1	1 Room Count		om Count	Bath - Full		

Address 13989 MORENO ROSE PL

Type Apartment 21 - 40 Units

Year Built 1956

Floor Areas						
Description	Description Level Gross Area Finished Area Construction Type					
Main Dwelling	Ground	744.00	744.00	Wood or Light Steel (D)		
		Unit	Counts			
Units/Cost	Units/Costs Category			Description		
2	2 Roo		om Count	Bedroom		
1 Roc		om Count	Bath - Full			

Address 13989 MORENO ROSE PL Type Apartment 21 - 40 Units

Year Built 1956

	Floor Areas					
Description	Description Level Gross Area Finished Area Construction Type					
Main Dwelling	Ground	768.00	768.00	Wood or Light Steel (D)		
	Unit Counts					
Units/Cos	Units/Costs Category		Category	Description		
2		Rc	oom Count	Bedroom		
1		Room Count		Bath - Full		

Address 13989 MORENO ROSE PL

Type Apartment 21 - 40 Units Year Built 1956

Floor Areas						
Description	Description Level Gross Area Finished Area Construction Type					
Main Dwelling	Ground	768.00	768.00	Wood or Light Steel (D)		
		Unit	Counts			
Units/Cos	Units/Costs Category			Description		
2	2		oom Count	Bedroom		
1 Roo		oom Count	Bath - Full			

Address 13989 MORENO ROSE PL

Type Apartment 21 - 40 Units

Year Built 1956

Floor Areas						
Description	Description Level Gross Area Finished Area Construction Type					
Main Dwelling	Ground	744.00	744.00	Wood or Light Steel (D)		
	Unit Counts					
Units/Cost	Units/Costs Category D			Description		
2	2 Roo		oom Count	Bedroom		
1 Roc		oom Count	Bath - Full			

Address 13989 MORENO ROSE PL

Type Apartment 21 - 40 Units Year Built 1956

Floor Areas						
Description	Description Level Gross Area Finished Area Construction Type					
Main Dwelling	Ground	768.00	768.00	Wood or Light Steel (D)		
		Unit	Counts			
Units/Cos	Units/Costs Category			Description		
2	2		oom Count	Bedroom		
1 Roo		oom Count	Bath - Full			

Address 13989 MORENO ROSE PL Type Apartment 21 - 40 Units

Year Built 1956

	Floor Areas					
Description	Description Level Gross Area Finished Area Construction Type					
Main Dwelling	Ground	768.00	768.00	Wood or Light Steel (D)		
		Unit	Counts			
Units/Cost	Units/Costs Category			Description		
2	2 Roo		oom Count	Bedroom		
1	1 Room Count		oom Count	Bath - Full		

Address 13989 MORENO ROSE PL

Type Apartment 21 - 40 Units

Year Built 1956

Floor Areas						
Description	Description Level Gross Area Finished Area Construction Type					
Main Dwelling	Ground	744.00	744.00	Wood or Light Steel (D)		
	Unit Counts					
Units/Cost	Units/Costs Category D			Description		
2	2 Roo		oom Count	Bedroom		
1 Roc		oom Count	Bath - Full			

Address 13989 MORENO ROSE PL Type Apartment 21 - 40 Units

Year Built 1956

Image: Sketch Image

Floor Areas				
Description	Level	Gross Area	Finished Area	Construction Type
Main Dwelling	Ground	768.00	768.00	Wood or Light Steel (D)
Unit Counts				
Units/Costs		C	ategory	Description
2		Ro	om Count	Bedroom
1		Rc	om Count	Bath - Full

Riverside County is not liable for erroneous or incomplete data. California Revenue and Taxation Code Sec. 408.3 (d)

Date Printed: 7/13/2021



PRIORITY ONE ENVIRONMENTAL LOS ANGELES – TEMECULA 800-704-4193 www.priority1environmental.com

Paul J. Robinson

Priority1environmental@gmail.com

Professional Employment History

- **Priority One Environmental, Inc.,** Los Angeles, CA (**Owner**) Corporate President / Office Director, 2015 - Present Managing the operation of an environmental phase one site assessment firm.
- Dynamic Earth Consultants, Inc., Reseda, CA (Co-Owner) Corporate President / Office Director, 2010 to 2015 Managing the operation of a geotechnical and environmental consulting firm.
- Enviro-Assess Inc., Bonners Ferry, ID *Field Technician (Part Time)*, 2011 to 2013 Performing environmental site assessment and inspection
- Brian A. Robinson & Associates, Inc., Tarzana, CA Staff Engineer / Office Manager, 2010 to 2013 Field Technician / Office Manager, 2008 to 2010 Laboratory Technician / Field Technician, 2004 to 2008 Assisting in the management and operation of a geotechnical and environmental consulting firm.

Education

• California State University, Northridge, CA Bachelor of Arts, Geography, 2009

Professional Experience

- Analyze and evaluate geologic, environmental and engineering site characteristics.
- Perform geologic, environmental and engineering field investigations, laboratory testing, and in-field quality assurance testing.
- Write geologic, environmental and engineering reports; computer drafting; review reports and literature.
- Prepare complex reports for clients ensuring full compliance with city and county codes.
- o Communicate professionally with clients, professionals, and officials to ensure effective project completion.
- o Schedule appointments, estimate project costs, determine project deadlines and manage customer projects.
- o Prepare proposals, invoices and receipts for clients, manage company bookkeeping.
- Office management and receptionist skills: time and employee management, supply management, filing, phone work, typing, maintain company website and manage company advertizing.

Additional Skills and Knowledge

Windows XP, Vista, 7 and 8; Max OS X; MS Word, Excel, PowerPoint; Word Perfect; Quattro Pro; CorelDraw X5; Adobe Creative Suite 6 (i.e. Illustrator & Photoshop); ESRI (i.e. ArcGIS, ArcMap, ArcCatalog).