

An Employee-Owned Company

August 10, 2022

Mr. Brian King Empire Construction Management, Inc. 2280 Wardlow Circle, Suite 250 Corona, CA 92878

Reference: Biological Resources Letter Report for the Crystal Cove Apartments Project, Moreno Valley, California

(RECON Number 10113)

Dear Mr. King:

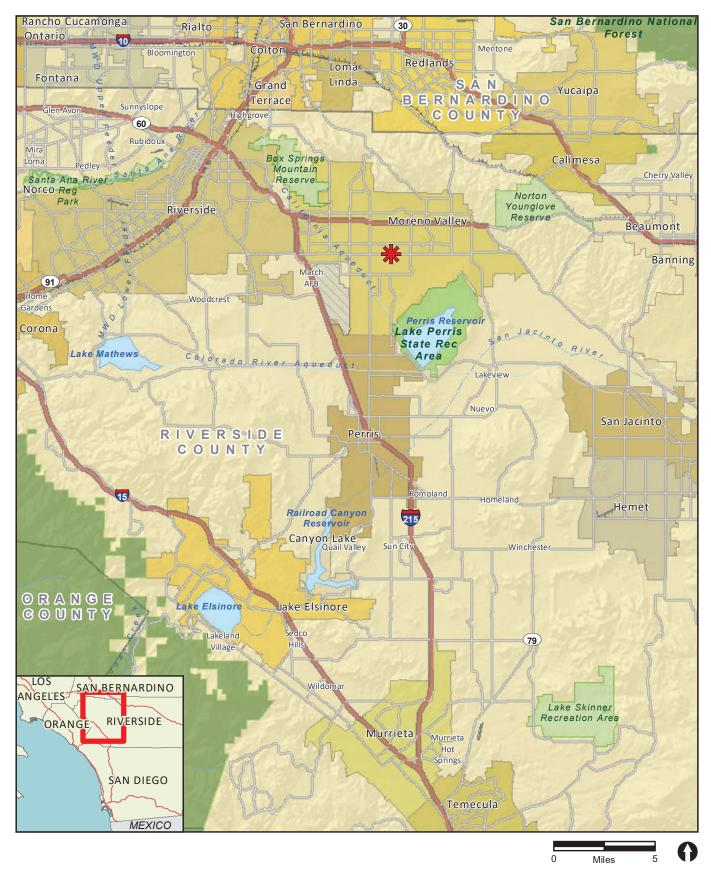
This report summarizes the biological resources survey methods and results, assessment of potential impacts to biological resources, and recommended avoidance, minimization, and mitigation measures for the proposed Crystal Cove Apartments Project (project).

PROJECT LOCATION AND DESCRIPTION

The project is located in the central portion of the city of Moreno Valley approximately 4.2 miles east of Interstate 215 (Figure 1). The project is located within Township 03 South, Range 03 West of the U.S. Geological Survey (USGS) 7.5-minute topographic map, Sunnymead quadrangle (Figure 2). The 8.00-acre project site is located on Assessor's Parcel Number 484-030-028, southwest of the intersection of Alessandro Boulevard and Lasselle Street. The project site is currently undeveloped. Figure 3 shows the project location on an aerial photograph.

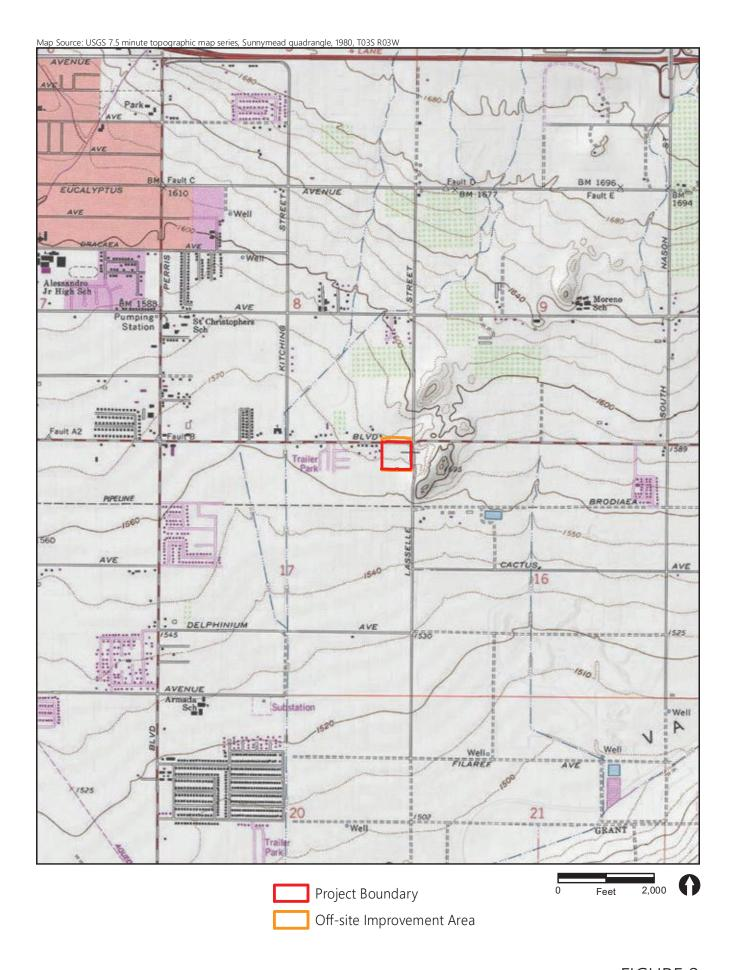
The project would develop a 200-unit apartment complex that would consist of nine separate buildings, providing a total of 92 one-bedroom apartments and 108 two-bedroom apartments. The total floor area of all the units within the nine apartment buildings would equal 186,540 square feet. The project would also provide a recreation center building with an outdoor pool. The project would provide a total of 354 parking spaces consisting of 221 covered parking spaces, 133 uncovered parking spaces, 12 Americans with Disabilities Act compliant parking spaces, and 36 electric vehicle parking spaces wired for future installation of charging equipment. Access to the project site would be provided via a new connection to Alessandro Boulevard central to the northern project boundary and a new connection to Copper Cove Lane central to the southern project boundary. The project would also make off-site roadway and parkway improvements within the right-of-way of Alessandro Boulevard along the northern project boundary, as well as off-site roadway improvements with the right-of-way of Copper Cove Lane along the southern project boundary. These off-site improvements would total 1.41 acres, which would increase the total project area to 9.41 acres.

The project is not located inside or adjacent to any Criteria Area, Criteria Cell, or Conservation Area identified for conservation potential by the Western Riverside Multiple Species Habitat Conservation Plan (MSHCP); however, portions of the project and surrounding areas are located within a MSHCP burrowing owl (*Athene cunicularia hypugaea*) survey area (Western Riverside County Regional Conservation Authority [WRCRCA] 2006).













Mr. Brian King Page 5 August 10, 2022

METHODS

RECON biologist Jade Woll conducted a general biological survey to determine potential biological resources within the project area as well as a burrowing owl habitat assessment in accordance with the guidelines developed for the MSHCP to verify conditions within the site (WRCRCA 2006). The survey area included the entire 9.41-acre project area, as well as the surrounding 500-foot buffer (Figure 4). Databases reviewed included the WRCRCA MSHCP Information Map (WRCRCA 2022); California Natural Diversity Database (CNDDB; California Department of Fish and Wildlife [CDFW] 2022a), the All Species Occurrence Database (U.S. Fish and Wildlife Service [USFWS] 2022a), and National Wetlands Inventory (USFWS 2022b).

SURVEY RESULTS

Vegetation Communities

The project area supports two vegetation community/land cover types: non-native grassland and residential/urban/exotic (Table 1; Photographs 1–4). All plant species observed during the general survey are presented in Attachment 1.

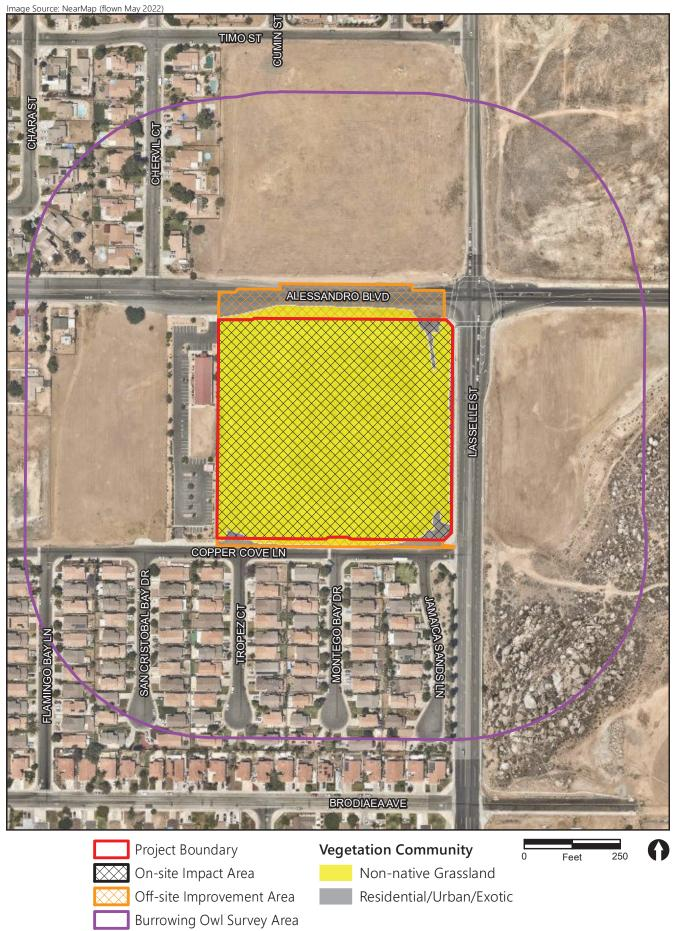
Table 1 Land Cover Types within the Project Area (acres)					
Land Cover Types	Project Site	Off-Site Improvement Area	Project Area Total		
Non-native Grassland	7.78	0.46	8.24		
Residential/Urban/Exotic	0.22	0.94	1.17		
Total	8.00	1.41	9.41		

Non-native grassland is a vegetation community characterized by a dense to sparse cover of annual grasses that have evolved to persist in concert with human agricultural practices. The site was dominated by wall barley (*Hordeum murinum*), common fiddleneck (*Amsinckia menziesii*), and short-pod mustard (*Hirschfeldia incana*). The non-native grassland totals 8.24 acres.

Residential/urban/exotic habitat is composed of areas that have been previously disturbed and no longer function as a native or naturalized vegetation community and any land that has been constructed upon, containing permanent or semi-permanent structures, pavement or hardscape, or landscaped areas that are regularly maintained and/or irrigated. Vegetation, if present, is dominated by short-pod mustard and long-beak filaree (*Erodium botrys*). The residential/urban/exotic land occurs along the northern, southern, and eastern boundary edge. The residential/urban/exotic land totals 1.17 acres.

Wildlife

Wildlife species detected within the biological study area include species commonly found in urban habitats red-tailed hawk (*Buteo jamaicensis*), northern mockingbird (*Mimus polyglottos*), and Anna's hummingbird (*Calypte anna*). All wildlife species observed during the general survey are presented in Attachment 2.







PHOTOGRAPH 1 View of Project Site Looking Northwest



PHOTOGRAPH 2 View of Project Site Looking Southeast





PHOTOGRAPH 3 View of Project Site Looking Southwest



PHOTOGRAPH 4 View of Project Site Looking West



Mr. Brian King Page 9 August 10, 2022

SENSITIVE RESOURCES

For purposes of this report, species will be considered sensitive if they are (1) covered species under the MSHCP; (2) listed or proposed to be listed by state or federal agencies as threatened or endangered; (3) on California Rare Plant Rank (CRPR) 1B (considered endangered throughout its range), CRPR 2 (considered endangered in California but more common elsewhere), CRPR 3 (more information about the plant's distribution and rarity needed), and CRPR 4 (plants of limited distribution) of the California Native Plant Society (CNPS) Inventory of Rare and Endangered Vascular Plants of California (2022); or (4) considered rare, endangered, or threatened by the CNDDB (CDFW 2022b, 2022c, 2022d, 2022e). Vegetation community/land cover type sensitivity follows the MSHCP (WRCRCA 2003).

Sensitive Plants

No sensitive plant species were identified within the project area, and no sensitive plant species are anticipated to occur due to the highly disturbed nature of the site. No sensitive plant species are known to occur within one mile of the project area, based on a database review.

Sensitive Wildlife

No sensitive wildlife species were identified within the project area. However, three sensitive wildlife species, burrowing owl (*Athene cunicularia*), California horned lark (*Eremophila alpestris actia*), and Stephens' kangaroo rat (*Dipodomys stephensi*) have a moderate to high potential to occur within the project area. Sensitive wildlife species known to occur within one mile of the project area, based on a database review, are presented with an evaluation of their potential for occurrence in Attachment 3.

Burrowing owl. The burrowing owl is a MSHCP-covered species and a CDFW species of special concern. This species has a high potential to nest and forage within the project area due to the presence of suitable burrows surrounded by low-lying vegetation, and prey species (e.g., ground squirrels).

California horned lark. The California horned lark is a CDFW watch list species and a covered species under the MSHCP. This species has a high potential to nest and forage within the project area due to the presence of disturbed habitat with suitable openings for nesting.

Stephens' kangaroo rat. The Stephens' kangaroo rat is federally listed as threatened, state listed as threatened, and an MSHCP-covered species. This species has a moderate potential to occur due to the presence of grassland and open areas.

Stephens' kangaroo rat fee area. In 1996, USFWS approved the Stephens' Kangaroo Rat Habitat Conservation Plan (HCP) and granted an incidental take permit for Riverside County covering an estimated 30,000 acres of occupied habitat within eight member cities: Perris, Temecula, Murrieta, Lake Elsinore, Corona, Riverside, Moreno Valley, and Hemet (Riverside County Habitat Conservation Agency [RCHCA] 1996). The Stephens' kangaroo rat HCP authorizes the incidental take of half of the occupied habitat remaining in the HCP plan area while using development fees to implement the plan, purchase private property, and create a reserve system. The Stephens' Kangaroo Rat HCP and corresponding permits are in effect for areas covered by the MSHCP; however, the Stephens' Kangaroo Rat HCP and the MSHCP remain separate. The Stephens' Kangaroo Rat fee areas are subject to mandatory conservation measures as outlined in the Stephens' Kangaroo Rat HCP (RCHCA 1996) and as subsequently modified. The entire 9.41-acre project area is not part of a Stephens' kangaroo rat core reserve but does occur within the Stephens' kangaroo rat fee area (RCHCA 1996). As the survey area is situated outside of a Stephens' kangaroo rat core reserve, focused Stephens' kangaroo rat surveys are not required.

Mr. Brian King Page 10 August 10, 2022

Jurisdictional Waters

No potential jurisdictional waters, including wetlands, vernal pools, or non-wetland waters, were observed within or adjacent to the project area. During the general bio survey, no riparian or riverine features were recorded on-site.

IMPACTS

The project will impact a total of 8.00 acres of land on-site for project construction and 1.41 acres of off-site improvements for access.

Vegetation Communities

The project would result in a total of 8.24 acres of direct impacts to non-native grassland and 1.17 acres of direct impacts to residential/urban/exotic (Table 2; Figure 4). Impacts to non-native grassland and residential/urban/exotic are not considered significant as the project is consistent with the MSHCP Conservation Criteria and considered a Covered Project under the MSHCP, as discussed below. Thus, no mitigation is required for impacts to vegetation communities as a result of the project.

Table 2 Project Impacts to Vegetation Communities and Land Cover Types within the Project Area					
	Existing Acreage	Project Site	Off-site Improvement		
	within the	Impacts	Area Impacts	Total Project	
Land Cover Types	Project Area	(Acres)	(Acres)	Impacts	
Non-native Grassland	8.24	7.78	0.46	8.24	
Residential/Urban/Exotic	1.17	0.22	0.95	1.17	
TOTAL	9.41	8.00	1.41	9.41	

Sensitive Wildlife

Burrowing owl. Although no evidence of burrowing owls were present on-site, suitable burrows and prey species were identified during the MSHCP protocol habitat assessment. Due to the presence of suitable habitat and burrows, per the MSHCP guidelines, Step II-Part B Focused Burrowing Owl surveys were conducted during the breeding season (WRCRCA 2022; RECON 2022a, 2022b). The Step II-Part B focused burrowing owl surveys were conducted on four separate dates: May 24 and 25, and June 8 and 10, 2022. The surveys were conducted between two hours before sunset and one hour after sunset or one hour before sunrise and two hours after sunrise. Meandering transects were walked through all suitable habitat identified within the project boundary and burrows were inspected for sign (e.g., pellets, whitewash, feathers). The 500-foot buffer was surveyed from the project boundary using binoculars, as permission to survey within the buffer was not granted. Although burrows were observed on-site and within the 500-foot buffer, no burrowing owls or sign were observed during these focused surveys. However, due to the presence of suitable burrows and prey species, the project has the potential to result in direct impacts to burrowing owl as a result of vegetation removal, grading, and construction within the project impact footprint. Direct impacts to this species would be considered significant and require mitigation as outlined in the MSHCP.

Nesting and migratory birds. Direct impacts to nesting and migratory birds, including California horned lark, could potentially result should vegetation removal or grading within the project impact footprint occur during the general avian breeding season (February 1 to September 15). These species are protected by the California Fish and Game

Mr. Brian King Page 11 August 10, 2022

Code (CFGC) Section 3503.5, and direct impacts to nesting individuals would need to be avoided. Measures to avoid impacts to nesting and migratory birds are described below.

Stephens' kangaroo rat fee area. The project would result in a total of 8.24 acres of non-native grassland and 1.17 acres of residential/urban/exotic land within the Stephens' kangaroo rat Fee Area. Though this land cover type is not sensitive and this species is not expected to occur within the project area, impacts within the Stephens' kangaroo rat Fee Area would require mitigation (RCHCA 1996; WRCRCA 2003).

AVOIDANCE, MINIMIZATION, AND MITIGATION MEASURES

As discussed above, project impacts to residential/urban/exotic habitat would be less than significant and would not require mitigation. The project would also not impact any sensitive plant species or potential jurisdictional waters; therefore, no mitigation would be required. Potential direct and/or indirect impacts to burrowing owl, migratory and nesting birds, and Stephens' kangaroo rat would be addressed through the following avoidance, minimization, and mitigation measures below.

BIO-1: Burrowing Owl

Due to the presence of suitable burrows and prey species identified on-site, prior to project construction, 30-day preconstruction surveys following the protocol established in the *Burrowing Owl Survey Instructions for the Western Riverside Multiple Species Habitat Conservation Plan Area* shall be conducted in accordance with the requirements of the MSHCP (WRCRCA 2006). Take of active nests shall be avoided. If burrowing owls are detected, the WRCRCA, and CDFW shall be notified in 48 hours. A burrowing owl relocation plan for active or passive relocation will be required to be developed and is subject to review and approval by WRCRCA and CDFW.

BIO-2: Migratory and Nesting Birds

To remain in compliance with the Migratory Bird Treaty Act (MBTA) and CFGC 3503 and 3503.5, no direct impacts shall occur to any nesting birds, their eggs, chicks, or nests. If vegetation removal activities were to occur during the bird breeding season of February 1 to September 15, a qualified biologist will conduct pre-construction surveys no more than three days prior to the commencement of project activities to identify locations of nests. If nests or breeding activities are located in the project area, a qualified biologist shall establish a clearly marked appropriate exclusionary buffer or other avoidance and minimization measures around the nest. Avoidance and minimization measures shall be maintained until the young have fledged and no further nesting is detected. If no nesting birds are detected during the pre-construction survey, no further measures are required.

BIO-3: Stephens' Kangaroo Rat Fee Area

Prior to the issuance of a development permit, the applicant shall pay an impact and mitigation fee of \$500 per gross acre for impacts to 9.41 acres within the Stephens' Kangaroo Rat fee area. This mitigation fee is intended to include all impacts located within the parcel to be developed and the area disturbed by related off-site improvements.

MSHCP Consistency

This section demonstrates the compliance of the project with respect to biological aspects of the MSHCP. More specifically, the project was evaluated in respect to Section 6.1.2 (Protection of Species Associated with Riparian/Riverine Areas and Vernal Pools), Section 6.1.3 (Protection of Narrow Endemic Plant Species), Section 6.1.4 (Guidelines Pertaining to the Urban/Wildlands Interface), and Section 6.3.2 (Additional Survey Needs and Procedures) of Volume I of the MSHCP. This analysis is discussed further below.

Mr. Brian King Page 12 August 10, 2022

Protection of Species Associated with Riparian/Riverine Areas and Vernal Pools (Section 6.1.2)

No riparian/riverine areas or vernal pools were identified through the desktop analysis or site verification survey. Therefore, the project is consistent with the requirements for the Protection of Species Associated with Riparian/Riverine Areas and Vernal Pools in Section 6.1.2 of the MSHCP, and no additional surveys, analysis, or mitigation is required.

Protection of Narrow Endemic Plant Species (Section 6.1.3)

The project is located outside the MSHCP Narrow Endemic Plant Species Survey Area and no narrow endemic plants are anticipated to occur within the project area due to the disturbed nature of the site and lack of suitable habitat. Therefore, the project is consistent with the requirements for the Additional Surveys Needs and Procedures in Section 6.1.3 of the MSHCP, and no additional surveys or mitigation is required.

Guidelines Pertaining to the Urban/Wildland Interface (Section 6.1.4)

The MSHCP Urban/Wildland Interface Guidelines are intended to address indirect effects associated with development located in proximity to a MSHCP Conservation Area. The project area is not located inside or adjacent to any Criteria Area, Criteria Cell, or Conservation Area identified for conservation potential by the MSHCP; therefore, these guidelines do not apply.

Additional Survey Needs and Procedures (Section 6.3.2)

According to the MSHCP, additional surveys as identified by the MSHCP Additional Survey Areas may be needed for certain plant and wildlife species in order to achieve coverage for these species. The project area is located within the MSHCP Survey Area for burrowing owl. The project area is not located within any other MSHCP Additional Survey Areas for criteria area species survey area plants, amphibians, mammals, or any special linkage areas.

Burrowing Owl

The project is located within the MSHCP survey area for burrowing owl. Therefore, a burrowing owl habitat assessment was conducted pursuant to the *Burrowing Owl Survey Instructions for the Western Riverside Multiple Species Habitat Conservation Plan Area* (WRCRCA 2006). The project area and 500-foot buffer contain suitable burrows, prey species, and habitat to support this species. Due to the presence of suitable habitat, four breeding season surveys following the guidelines developed for the MSHCP were conducted. Although burrows were observed on-site and within the 500-foot buffer, no burrowing owls or sign were observed during these focused surveys.

A pre-construction survey is required within 30 days prior to ground disturbance to ensure no burrowing owls have entered the site to avoid direct take of burrowing owls, if present. The survey will include all areas where suitable habitat is present within the survey area. Additionally, if burrowing owls have colonized the project area prior to the initiation of construction, the project proponent shall immediately inform the Wildlife Agencies and the WRCRCA. Approval of a Burrowing Owl Protection and Relocation Plan by the Wildlife Agencies prior to initiating ground disturbance would be required. Translocation of any owls present on-site would be required to occur within the non-breeding season. With implementation of the 30-day preconstruction survey and the Burrowing Owl Protection and Relocation Plan, if warranted, impacts to burrowing owl, including possible take of active nests, would be avoided.

Mr. Brian King Page 13

August 10, 2022

If you have any questions or require further information, please contact me at jwoll@reconenvironmental.com or (619) 308-9333 extension 117.

Sincerely,

Jade/Woll Biologist

JCW:jg

Attachments

REFERENCES CITED

American Society of Mammalogists

2021 Mammalian Species (online). http://www.mammalsociety.org/publications/mammalian-species.

Bradley, R. D., L. K. Ammerman, R. J. Baker, L. C. Bradley, J. A. Cook, R. C. Dowler, C. Jones, D. J. Schimdly, F. B. Stangl Jr., R. A. Van Den Bussche, and B. Wursig

2014 Revised Checklist of North American Mammals North of Mexico. Occasional Papers, Museum of Texas Tech University No. 327. October.

Brenzel, K. N.

2012 Sunset Western Garden Book. Sunset Publishing. Menlo Park, California.

California Department of Fish and Wildlife (CDFW)

- 2022a Natural Diversity Database. Nongame-Heritage Program, California Department of Fish and Wildlife, Sacramento. RareFind Version 5.2.14. Accessed March.
- 2022b Special Animals List. Periodic Publication.
- 2022c Special Vascular Plants, Bryophytes, and Lichens List.
- 2022d State and Federally Listed Endangered, Threatened, and Rare Plants of California.
- 2022e State and Federally Listed Endangered, Threatened, and Rare Animals of California. California Natural Diversity Database. Natural Resources Agency. March.

California Native Plant Society, Rare Plant Program

Inventory of Rare and Endangered Plants of California (online edition, v9-01 0.0). Available at http://www.rareplants.cnps.org. Accessed March.

Chesser, R. T., S. M. Billerman, K. J. Burns, C. Cicero, J. L. Dunn, A. W. Kratter, I. J. Lovette, N. A. Mason, P. C. Rasmussen, J. V. Remsen, Jr., D. F. Stotz, and K. Winker

2021 Checklist of North and Middle American Birds (online). American Ornithological Society. Available at http://checklist.aou.org/taxa/.

Mr. Brian King

Page 14

August 10, 2022

Crother, B. I., R. M. Bonett, J. Boundy, F. T. Burbrink, K. de Queiroz, D. R. Frost, R. Highton, J. B. Iverson, E. L. Jockusch, F. Kraus, K. L. Krysko, A. D. Leaché, E. Moriarty Lemmon, R. W. McDiarmid, J. R. Mendelson III, P. A. Meylan, T. W. Reeder, S. Ruane, and M. E. Seidel

2017 Scientific and Standard English Names of Amphibians and Reptiles of North America North of Mexico, with Comments Regarding Confidence in our Understanding, Eighth Edition. Society for the Study of Amphibians and Reptiles Herpetological Circular No. 43.

Jennings, M. R., and M. P. Hayes

1994 Amphibian and Reptile Species of Special Concern in California. Final report submitted to the California Department of Fish and Game, Inland Fisheries Division, Rancho Cordova, CA. Contract number 8023.

Jepson Flora Project (eds.)

2020 Jepson eFlora. Available at https://ucjeps.berkeley.edu/eflora/.

Harvey, M. J., J. S. Altenbach, and T. L. Best

2011 Bats of the United States and Canada. The Johns Hopkins University Press, Baltimore.

NatureServe

2021 NatureServe Explorer. https://www.natureserve.org/.

RECON Environmental, Inc. (RECON)

2022a Habitat Assessment and Burrowing Owl Focused Survey Results at the Crystal Cove Apartments Project Survey Area.

2022b Burrowing Owl Focused Survey Results for the Crystal Cove Apartments Project

Riverside County Habitat Conservation Agency (RCHCA)

1996 Habitat Conservation Plan for the Stephens' Kangaroo Rat in Western Riverside County.

Tremor, S., D. Stokes, W. Spencer, J. Diffendorfer, H. Thomas, S. Chivers, and P. Unitt (Editors) 2017 San Diego County Mammal Atlas. San Diego Natural History Museum.

U.S. Department of Agriculture (USDA)

2021 Plants Database. Accessed from http://plants.usda.gov.

U.S. Fish and Wildlife Service (USFWS)

2022a All Species Occurrences GIS Database. Carlsbad Fish and Wildlife Office. Accessed December.

2022b National Wetlands Inventory. Accessed March.

U.S. Geological Survey (USGS)

1988 7.5-minute topographic map, Sunnymead quadrangle.

Unitt, P. A.

2004 San Diego County Bird Atlas. San Diego Natural History Museum.

Mr. Brian King Page 15 August 10, 2022

Western Bat Working Group (WBWG)

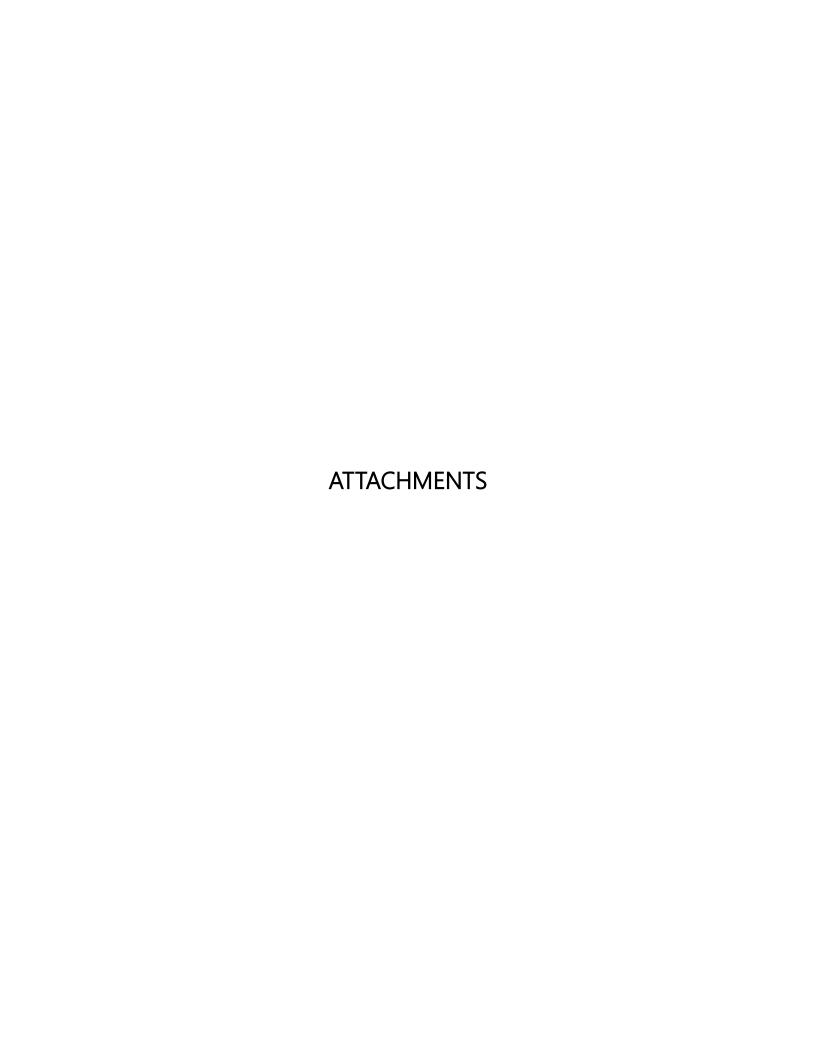
2017 Western Bat Species (species accounts). http://wbwg.org/western-bat-species/.

Western Riverside County Regional Conservation Authority (WRCRCA)

2003 Final Western Riverside County Multiple Species Habitat Conservation Plan.

2006 Burrowing Owl Survey Instructions for the Western Riverside Multiple Species Habitat Conservation Plan Area.

2022 MSHCP Informational Map. Accessed from https://www.wrc-rca.org/rcamaps/. March.



ATTACHMENT 1

Plant Species Observed

		Attachment 1 Plant Species Observed		
Major Plant Group	Family	Scientific Name/Common Name	Habitat	Origin
		Corethrogyne filaginifolia var. filaginifolia / California sand-aster	NNG	N
		Dittrichia graveolens / stinkwort	NNG, RES	1
	Asteraceae / Sunflower Family	Heterotheca grandiflora / telegraph weed	NNG	N
		Oncosiphon piluliferum / stinknet, globe chamomile	NNG	I
		Sonchus oleraceus / common sow thistle	NNG, RES	I
	D : /D 5 :1	Amsinckia menziesii / Menzie fiddleneck, small-flowered fiddleneck, rancher's	NNG	N
	Boraginaceae / Borage Family	fireweed		
Angiosperms: Eudicots	Proceigagon (Crusiforna) / Mustard Family	Hirschfeldia incana / short-pod mustard	NNG, RES	I
	Brassicaceae (Cruciferae) / Mustard Family	Sisymbrium orientale / hare's-ear cabbage	NNG, RES	I
	Chenopodiaceae / Goosefoot Family	Salsola tragus / Russian thistle, tumbleweed	NNG, RES	I
	Geraniaceae / Geranium Family	Erodium botrys / long-beak filaree	NNG	I
	Malvaceae / Mallow Family	Malva neglecta / common mallow, cheeses	NNG	I
	Oxalidaceae / Oxalis Family	Oxalis pes-caprae / Bermuda buttercup	NNG	I
	Solanaceae / Nightshade Family	Datura wrightii / western Jimson weed	NNG	N
		Avena sp. / oats		I
Angiosperms: Monocots	Poaceae (Gramineae) / Grass Family	Bromus diandrus / ripgut grass	NNG	I
		Hordeum murinum / wall barley	NNG	-

NOTE: Scientific and common names were primarily derived from Jepson eFlora (Jepson Flora Project 2020). In instances where common names were not provided in this resource, common names were obtained from Rebman and Simpson (2014). Additional common names were obtained from the USDA maintained database (USDA 2021) or the *Sunset Western Garden Book* (Brenzel 2001), the Integrated Taxonomic Information System database (ITIS 2022), the Plant Finder (Missouri Botanical Garden 2022), or SelecTree (Urban Forest Ecosystems Institute at Cal Poly 2022) for ornamental/horticultural plants.

ORIGIN

N = Native to locality.

I = Introduced species from outside locality.

HABITATS

RES = Residential/Urban/Exotic

NNG = Non-native grassland

ATTACHMENT 2

Wildlife Species Observed

Attachment 2 Wildlife Species Observed					
Major Wildlife Group	Family	Scientific Name / Common Name	Origin	Occupied Habitat	Evidence of Occurrence
	Accipitridae / Hawks, Kites, & Eagles	Buteo jamaicensis / red-tailed hawk	N	F	0
	Columbidae / Pigeons & Doves	N	Off-site	V	
	Trochilidae / Hummingbirds Calypte anna / Anna's hummingbird			F	0
Birds	Tyrannidae / Tyrant Flycatchers	Tyrannus vociferans / Cassin's kingbird	N	Off-site	0
bii us	Corvidae / Crows, Jays, & Magpies	Corvus brachyrhynchos / American crow	N	NNG	0
		Corvus corax / common raven	N	F	0
	Mimidae / Mockingbirds & Thrashers	Mimus polyglottos / northern mockingbird	N	Off-site	V
	Fringillidae / Finches	Spinus [=Carduelis] psaltria / lesser goldfinch	N	Off-site	0
Mammals	Sciuridae / Squirrels & Chipmunks	Otopermophilus [=Spermophilus] beecheyi / California ground squirrel	N	NNG	0

NOTE: Zoological nomenclature for invertebrates is in accordance with the NatureServe 2021 and Evans 2008; for fish with NatureServe 2021; for reptiles and amphibians with Crother et. al (2017); for birds with Chesser et al. 2021; for mammals with Bradley et al. (2014), American Society of Mammalogists 2021. Determination of the potential occurrence for listed, sensitive, or noteworthy species is based upon known ranges and habitat preferences for species follows Eriksen and Belk 1999, Nature Festivals of San Diego County 2002, Evans 2008, Page et al. 2013, Jennings and Hayes 1994, Unitt 2004, Tremor et. al. 2017, Western Bat Working Group 2017, and Harvey et. al 2011.

HABITATS

F = flying overheard NNG = Non-native grassland

EVIDENCE OF OCCURRENCE

O = Observed

V = Vocalization

ORIGIN

N =Native to locality.

ATTACHMENT 3

Sensitive Wildlife Species Occurring or with the Potential to Occur

Sensitive Wildlife Species Occurring or with the Potential to Occur								
			Federal		Western		Potential to Occur On-Site	Basis for Determination of Occurrence
Major Wildlife Group	Family	Scientific Name / Common Name	Status	State Status		Habitat Preference / Requirements	(Observed or L/M/H/U)	Potential
	Teiidae / Whiptail Lizards	Aspidoscelis hyperythra beldingi		WL	MSHCP	Chaparral, coastal sage scrub with	U	This species is not expected to occur
		[=Cnemidophorus hyperythrus] /				coarse sandy soils and scattered		due to lack of suitable habitat. This
		Belding's orange-throated				brush.		species has been known to occur
Reptiles		whiptail						within a one-mile radius of the project
першез								boundary (CDFW 2022a).
	Strigidae / Typical Owls	Athene cunicularia / burrowing		SSC	MSHCP,	Grassland, agricultural land, coastal	Н	This species has a high potential to
	Strigidae / Typical Owis	1 .		1	1	_	П	
		owl			6.3.2	dunes. Require rodent burrows.		occur due to the presence of suitable
						Declining resident.		rodent burrows with low-lying
								vegetation. This species has been
								known to occur within one-mile of the
Birds								project boundary (CDFW 2022a).
	Alaudidae / Larks	Eremophila alpestris actia /		WL	MSHCP	Sandy shores, mesas, disturbed	Н	This species has a high potential to
		California horned lark				areas, grasslands, agricultural lands,		occur due to the presence of disturbed
						sparse creosote bush scrub.		habitat with suitable openings for
								nesting.
	Vespertilionidae / Vesper Bats	Lasiurus xanthinus / western		SSC		Active year-round. Roosts in the	U	This species is unlikely to occur due to
		yellow bat				foliage of trees in arid habitats,		the lack of suitable roosting and
						particularly in native and exotic palm		foraging habit. This species has been
						trees. Forage for a variety of flying		known to occur within a one-mile
						insects over streams and ponds.		radius of the project boundary (CDFW
						Ranges from southern California and		2022a).
						Arizona into western Mexico.		20228).
	Heteromyidae / Pocket Mice &	Chaetodipus fallax fallax /		SSC	MSHCP	San Diego County west of	U	This species is unlikely to occur due to
	Kangaroo Rats	northwestern San Diego pocket				mountains in sparse, disturbed		the project being outside of the
		mouse				coastal sage scrub or grasslands		expected range. This species has been
						with sandy soils.		known to occur within a one-mile
Mammals						With sandy sons.		radius of the project boundary (CDFW
Mariniais								2022a).
		Dipodomys stephensi / Stephens'	FT	СТ	MSHCP,	Grassland, open areas.	М	This species has a moderate potential
		kangaroo rat			SKR HCP			to occur due to the presence of
								grassland and open areas. This species
								has been known to occur within a one
								mile radius of the project boundary
								(CDFW 2022a).
		Perognathus longimembris		SSC	MSHCP,	Desert riparian, scrub, wash. Coastal	U	This species is not expected to occur
		brevinasus / Los Angeles pocket			6.3.2	scrub and sagebrush. Localized.		due to lack of suitable habitat. This
		mouse				-		species has been known to occur
								within a one-mile radius of the project
								boundary (CDFW 2022a).
ntroduced species	1		L	1	l	1		boundary (CDI VV ZUZZa).

Attachment 3

Sensitive Wildlife Species Occurring or with the Potential to Occur

NOTE: Zoological nomenclature for invertebrates is in accordance with the NatureServe 2021 and Evans 2008; for fish with NatureServe 2021; for reptiles and amphibians with Crother et. al (2017); for birds with Chesser et al. 2021; for mammals with Bradley et al. (2014), American Society of Mammalogists 2021. Determination of the potential occurrence for listed, sensitive, or noteworthy species is based upon known ranges and habitat preferences for species follows Eriksen and Belk 1999, Nature Festivals of San Diego County 2002, Evans 2008, Page et al. 2013, Jennings and Hayes 1994, Unitt 2004, Tremor et. al. 2017, Western Bat Working Group 2017, and Harvey et. al 2011. Federal and state listing status is based on California Department of Fish and Wildlife, Natural Diversity Database (CDFW) 2022a.

STATUS CODES

Federal Status

FT = Listed as threatened by the federal government

State Status

SCT = State candidate for listing as Threatened

SSC = California Department of Fish and Wildlife species of special concern

WL = California Department of Fish and Wildlife watch list species

Western Riverside

MSHCP = County Multiple Species Habitat Conservation Plan covered species

6.3.2 = Species subject to survey requirements and avoidance measures in Section 6.3.2, Additional Survey Needs and Procedures of the MSHCP

SKR HCP = Stephens' Kangaroo Rat Habitat Conservation Program covered species

POTENTIAL TO OCCUR ON-SITE

M = Medium

H = High

U = Unexpected