# PHASE I ENVIRONMENTAL SITE ASSESSMENT ASSESSOR'S PARCEL NUMBER (APN) 479-140-022 MORENO VALLEY, RIVERSIDE COUNTY, CALIFORNIA 92553

December 23, 2020

Project No. 2597-CR

Prepared For:

Citivest Commercial Investments, LLC 4340 Von Karman Avenue, Suite 110 Newport Beach, California 92660



December 23, 2020 Project No. 2597-CR

## Citivest Commercial Investments, LLC

4340 Von Karman Avenue, Suite 110 Newport Beach, California 92660

Attention: Mr. Dana Haynes

Subject: Phase I Environmental Site Assessment

Assessor's Parcel Number (APN) 479-140-022 Moreno Valley, Riverside County, California 92553

Dear Mr. Haynes:

GEOTEK, INC. (GEOTEK) is pleased to present this Phase I Environmental Site Assessment for the above-referenced subject Site. Services were conducted in substantial conformance with the scope and limitations of the American Society of Testing and Materials E 1527-13, "Standard Practice for Environmental Site Assessments: Phase I Environmental Site Assessment Process," which is approved to meet the requirements of the federal All Appropriate Inquiries (AAI) standards as set forth in the Code of Federal Regulations, Title 40, Section 312 (40 CFR 312), and GEOTEK'S Proposal No. P-1203720-CR, dated December 14, 2020.

This Phase I Environmental Site Assessment has not revealed evidence of an environmental condition or concern in connection with the subject Site.

We appreciate this opportunity to be of service. If you have any questions, or if we can be of further service, please contact us at (951) 710-1160.

Sincerely, GEOTEK, INC.



Edward H. LaMont Principal Geologist, CEG 1892 Expires 07/31/2022

amah. Scott

Edul H. Kot

J. Michael Batten, CEM, REPA Environmental Services Manager Registered Environmental Property Assessor No. 113162 Expires 06/15/2021

J. Michael Batter

Anna M. Scott Project Geologist



## **TABLE OF CONTENTS**

1.0 E	XECU	ITIVE SUMMARY	. I
2.0 IN	NTRO	DUCTION	.3
2.1	Purf	POSE	.3
2.2	Sco	PE OF WORK	.3
2.3	SIGN	IIFICANT ASSUMPTIONS	.4
2.4	LIMIT	tations and Exceptions	.4
2.5	SPEC	CIAL TERMS AND CONDITIONS	.5
		ANCE	
3.0 D	ESCR	iption of site and surrounding area	.6
3.1	SITE	LOCATION AND LEGAL DESCRIPTION	.6
3.2	SITE	and Vicinity General Characteristics	.6
3.3	CUR	rent Property Use	.6
3.4	SITE	IMPROVEMENTS	.6
3.	<b>4</b> . I	HAZARDOUS SUBSTANCES	.6
3.	4.2	Storage Tanks	
3.	4.3	POLY-CHLORINATED BIPHENYLS (PCBs)	.7
3.	4.4	CONTROLLED SUBSTANCES	.7
3.	4.5	Indications of Solid Waste Disposal	.7
3.	4.6	UTILITY SUPPLY	.7
3.	4.7	Drainage	.7
3.	4.8	OTHER CONDITIONS OF CONCERN	.7
3.	4.9	Interviews	8.
3.5	CUR	rent Adjoining Property Use	8.
4.0 C	LIENT	T PROVIDED INFORMATION	.9
<b>4</b> . I	Envi	ironmental Clean Up Liens	.9
4.2	Аст	ivity and Use Limitations	.9
4.3	SPEC	CIALIZED KNOWLEDGE	.9
4.4	Purc	CHASE PRICE	9
4.5	Cor	1MONLY KNOWN INFORMATION	9
4.6	OBV	ious Indicators of Contamination	.9
4.7	OWI	NER, PROPERTY MANAGER AND OCCUPANT INFORMATION	9
4.8	REAS	SON FOR PERFORMING PHASE I ESA	C
4.9	Отн	ier User Provided Information	C
5.0 PI	ROPE	RTY PHYSICAL SETTING	ı
5. l	REGI	IONAL GEOLOGYI	I
5.2	Loc	al Geologic Setting and Topography	I
5.3	VICIN	NITY SURFACE DRAINAGE	ı



## Project No. 2597-CR December 23, 2020 Page ii

## **TABLE OF CONTENTS**

5.	. <mark>4 H</mark> YD	ROGEOLOGY	. 12
6.0	ENVIR	ONMENTAL REGULATORY RECORDS REVIEW	13
6.	I Env	RONMENTAL DATABASE RECORDS SEARCH	. 13
6.	.2 Disc	cussion of Regulatory Records	. 14
	6.2.I	NATIONAL PRIORITY LIST	. 14
	6.2.2	SUPERFUND ENTERPRISE MANAGEMENT SYSTEM	. 15
	6.2.3	RESOURCE CONSERVATION AND RECOVERY ACT	. 15
	6.2.4	EMERGENCY RESPONSE NOTIFICATION SYSTEM	. 16
	6.2.5	FEDERAL INSTITUTIONAL CONTROL/ENGINEERING CONTROL REGISTRIES	. 16
	6.2.6	STATE RESPONSE SITES	. 16
	6.2.7	ENVIROSTOR DATABASE	. 16
	6.2.8	CALIFORNIA HAZARDOUS MATERIAL INCIDENT REPORT SYSTEM	. 17
	6.2.9	SOLID WASTE FACILITIES LIST	. 17
	6.2.10	LEAKING UNDERGROUND STORAGE TANKS LIST	. 17
	6.2.11	Underground Storage Tanks List	. 18
	6.2.12	SPILLS, LEAKS, INVESTIGATION AND CLEANUP COST RECOVERY LISTING (SLIC)	. 19
	6.2.13	STATE INSTITUTIONAL CONTROL/ENGINEERING CONTROL REGISTRIES	. 19
	6.2.14	TRIBAL DATABASES	. 20
	6.2.15	OTHER DATABASES	. 20
	6.2.16	DRY CLEANERS	. 21
	6.2.17	UNMAPPABLE FACILITIES	. 21
6.	.3 Loc	al Regulatory Agency Records	. 21
7.0	VAPOR	R ENCROACHMENT SCREEN	22
8.0	SITE AI	ND SURROUNDING AREA HISTORY	23
8.	.I Hist	ORICAL SITE USAGE	. 23
	8.1.1	AERIAL PHOTOGRAPH REVIEW	. 23
	8.1.2	TOPOGRAPHIC MAP REVIEW	. 23
	8.1.3	BUILDING DEPARTMENT RECORDS	. 23
	8.1.4	CITY DIRECTORY REVIEW	. 24
	8.1.5	SANBORN MAP REVIEW	. 24
	8.1.6	CHAIN OF TITLE	. 24
8.	.2 Hist	ORICAL IMMEDIATELY SURROUNDING PROPERTY USAGE	. 24
	8.2.I	AERIAL PHOTOGRAPH REVIEW	. 24
	8.2.2	TOPOGRAPHIC MAP REVIEW	. 25
	8.2.3	CITY DIRECTORIES	. 25
	8.2.4	SANBORN MAP REVIEW	. 25
8.	3 Hist	ORICAL USE SUMMARY	. 26



## Citivest Commercial Investments, LLC

APN 479-140-022

Moreno Valley, Riverside County, California

Project No. 2597-CR December 23, 2020 Page iii

## **TABLE OF CONTENTS**

9.0	SIGNIFICANT DATA GAPS	27
	CONCLUSIONS AND RECOMMENDATIONS	
11.0	CERTIFICATIONS	29
12.0	REFERENCES	30

## LIST OF APPENDICES

Appendix A: Figures

Appendix B: Supporting Documents

Appendix C: Photographs

Appendix D: Vapor Encroachment Screen

Appendix E: Environmental Database Report

Appendix F: Project Team Qualifications



Page I

#### 1.0 EXECUTIVE SUMMARY

GEOTEK, INC. (GEOTEK) has performed a Phase I Environmental Site Assessment (ESA) for the subject property: APN 479-140-022 (the "Site"), located in the City of Moreno Valley, Riverside County, California. Our services were conducted in substantial conformance with the scope and limitations of the American Society of Testing and Materials (ASTM) E 1527-13, "Standard Practice for Environmental Site Assessments: Phase I Environmental Site Assessment Process", which is approved to meet the requirements of the federal All Appropriate Inquiries (AAI) standards as set forth in the Code of Federal Regulations, Title 40, Section 312 (40 CFR 312), and GEOTEK Proposal No. P-1203720-CR, dated December 14, 2020. Any additions or deletions from our scope of services are discussed in the appropriate sections of this assessment.

A representative of GEOTEK conducted a Site reconnaissance on December 17, 2020. The weather was slightly cool and the sky was clear. The square shaped Site is currently comprised of one (I) parcel of land and encompasses a total of approximately 9.39 acres. The Site can generally be accessed from Patricia Lane.

The Site is vacant and undeveloped. Visual evidence of hazardous substances and wastes was not observed during our Site reconnaissance. Visual indication of spills, leaks and stains was not observed. No pungent or acrid odors were observed emanating from the Site.

The Site is in an area largely characterized by residential development. The Site is bounded by a residential development to the west and north; the Site is bounded by Cottonwood Avenue, followed by a residence and commercial properties to the south. The Site is bounded by a Patricia Lane, followed by residential development and residential development to the east.

Based on readily available historic information, the Site has been vacant and undeveloped land since at least 1938. The surrounding properties appear to historically have been vacant land or utilized for residential development since at least 1938. The residential development to the west and north of the Site can be observed in an aerial photograph dated 1959.

The Site does not appear on the environmental database report obtained for this assessment. There is one (I) facility located just south of Cottonwood Avenue listed on the database report. There are I2 additional facilities listed on the database report within the various search distances specified by ASTM E 1527-13. Due to their listings or locations, these facilities do not represent an environmental concern to the Site.

This Phase I Environmental Site Assessment has not revealed evidence of an environmental condition or concern in connection with the subject Site.



This executive summary does not contain all the information that is found in the full report. The report should be read in its entirety to obtain a more complete understanding of the information provided and to aid in any decisions made or actions taken based on this information.



#### 2.0 INTRODUCTION

GEOTEK, INC. (GEOTEK) has performed a Phase I Environmental Site Assessment (ESA) for APN 479-140-022 (the "Site"), located in the City of Moreno Valley, Riverside County, California.

## 2.1 PURPOSE

The purpose of this Phase I ESA was to identify and evaluate actual and potential environmental conditions involving the subject Site. It was not the purpose of this assessment to determine the degree or extent of contamination, if any, but rather the potential for contamination.

## 2.2 SCOPE OF WORK

The Phase I ESA is a general characterization of environmental concerns based on reasonably ascertainable information and observations. GEOTEK performed the Phase I ESA in substantial accordance with ASTM E 1527-13. The following services were provided for the assessment:

- A reconnaissance of the Site and surrounding properties to visually assess current utilization and indications of potential surface contamination. This was accomplished by driving the Site boundaries, and then traversing the Site until the entire Site had been surveyed.
- A reconnaissance of the surrounding area for approximately one-half mile was conducted, without entering the properties, making observations concerning property uses, conditions, and housekeeping.
- A review of the geologic and hydro-geologic settings was conducted using reasonably ascertainable public records and documents.
- An environmental database report was obtained from a data service provider. This database report compiles and locates documented "hazardous waste" facilities within specific minimum search distances as defined by ASTM E 1527-13. If necessary, additional information on identified facilities was gathered by a file review at the appropriate federal, state, local, and/or tribal regulatory agency.
- A review of reasonably ascertainable historical records (including aerial photographs, topographic maps, building records, and city directories) was conducted to assess the historical land utilization and indications of potential contamination or sources of contamination for the Site.



 This report was prepared, which relates the findings of this study and presents our conclusions and recommendations.

Specific items not included in this Scope of Services are water analysis, asbestos containing materials analysis, radon analysis, lead-based paint analysis, lead in drinking water, wetlands, regulatory compliance, cultural and historic resources, industrial hygiene, health and safety, ecological resources, endangered species, indoor air quality, vapor intrusion testing, high voltage power lines, and other items not within the scope of ASTM E 1527-13.

#### 2.3 SIGNIFICANT ASSUMPTIONS

Specific assumptions by GEOTEK for this assessment include:

- GEOTEK had permission to access the Site grounds;
- The client has provided GEOTEK with available geotechnical or environmental reports for the Site:
- The client has provided GEOTEK with known current or historic uses of hazardous materials at the Site, or with other specialized knowledge of the environmental history of the Site and surrounding area;
- The client is not the sole and absolute source of information;
- Seller has provided proper and complete access to their knowledge, both written and verbal, and GEOTEK can rely on the information.

## 2.4 LIMITATIONS AND EXCEPTIONS

GEOTEK conducted a Phase I Environmental Site Assessment in substantial accordance with ASTM E 1527-13 and as authorized by Citivest Commercial Investments, LLC. This study does not include sampling of groundwater and/or materials on-site for environmental testing. This report is intended for the use of Citivest Commercial Investments, LLC. The contents should not be relied upon by any party other than the aforementioned without the express written consent of GEOTEK.

The findings, conclusions, and recommendations made in this report are based on the information that was made available to GEOTEK, in most instances from public records. The



information is relevant to the date of our site work and should not be relied on to represent conditions at any later date. The opinions and conclusions expressed herein are based on information obtained during our assessment and on our experience and current standards of technical practice. GEOTEK makes no other warranties, either express or implied, concerning the completeness of the data furnished to us. GEOTEK cannot be responsible for conditions or consequences arising from relevant facts that were concealed, withheld, or not fully disclosed at the time our assessment was undertaken. GEOTEK is not responsible, nor liable for work, testing or recommendations performed or provided by others. This Phase I Environmental Site Assessment is not and should not be construed as a warranty or guarantee about the presence or absence of environmental hazards or contaminants, which may affect the subject site. Facts, conditions, and acceptable risk factors change with time; accordingly, this report should be viewed within this context.

Specific limitations to the scope of ASTM E 1527-13 due to contract limitations, availability of resources, and/or encountered Site conditions are discussed in the appropriate section(s) of this report.

## 2.5 SPECIAL TERMS AND CONDITIONS

This assessment report is presented as fulfilling the standard requirements of most financial institutions, governmental regulatory agencies, ASTM, and generally accepted industry standards and practices. Please refer to GEOTEK Proposal No. P-1203720-CR for complete terms and conditions for this assessment.

## 2.6 RELIANCE

This assessment has been prepared for the exclusive use and may be relied upon Citivest Commercial Investments, LLC and their successors and assignees. Third party reliance letters may be issued upon request and upon the payment of the, then current, fee for such letters. All third parties relying on this report, by such reliance, agree to be bound by the General Conditions and Limitations agreed to Citivest Commercial Investments, LLC. No reliance by any party is permitted without such agreement, regardless of the content of the reliance letter itself.



## 3.0 DESCRIPTION OF SITE AND SURROUNDING AREA

The objective of describing the Site and surrounding area is to document current conditions as observed and to obtain information which would indicate the likelihood of a recognized environmental condition in connection with the Site. A representative of GEOTEK conducted a Site reconnaissance on December 17, 2020. The weather was slightly cool and the sky was clear. The Site can generally be accessed from Patricia Lane.

## 3.1 SITE LOCATION AND LEGAL DESCRIPTION

The Site is located north of Cottonwood Avenue and west of Patricia Lane in the City of Moreno Valley, Riverside County, California. According to the U.S. Geological Survey (USGS) Sunnymead Quadrangle topographic map sheet (7.5-minute series), the Site is located in Section 8, Township 3 South, Range 3 West, San Bernardino Baseline and Meridian (see Figure 1 in Appendix A and documents in Appendix B). The Site is also known as Riverside County Assessor's Parcel Number 479-140-022. Additional legal descriptions for the Site are provided in Appendix B (Pacific Coast Title Company, 2019).

## 3.2 SITE AND VICINITY GENERAL CHARACTERISTICS

The Site is vacant and undeveloped. The Site is in an area largely characterized by residential development.

## 3.3 CURRENT PROPERTY USE

The Site is vacant and undeveloped.

#### 3.4 SITE IMPROVEMENTS

The Site is vacant and undeveloped. Photographs of the Site are included in Appendix C.

#### 3.4.1 HAZARDOUS SUBSTANCES

Visual evidence of hazardous substances and wastes was not observed during our Site reconnaissance. Visual indication of spills, leaks and stains was not observed. No pungent or acrid odors were observed emanating from the Site.



#### 3.4.2 STORAGE TANKS

GEOTEK did not observe evidence of underground storage tanks (such as vent pipes, fill pipes, regular-shaped depressions, etc.) on the Site.

## 3.4.3 POLY-CHLORINATED BIPHENYLS (PCBs)

GEOTEK did not observe suspect equipment (transformers, elevators, hydraulic lift mechanisms, trash compactors, etc.) which may contain PCBs on the Site.

#### 3.4.4 CONTROLLED SUBSTANCES

GEOTEK consulted the U.S. Drug Enforcement Agency (DEA) website to cross-check the Site address against published facilities subject to DEA enforcement. The Site did not appear on the list of published facilities. A copy of the DEA printout is included in Appendix B.

GEOTEK did not observe evidence of illegal or controlled substances being used or manufactured at the Site.

## 3.4.5 Indications of Solid Waste Disposal

Waste disposal for the Site and Site area is provided by Waste Management.

#### 3.4.6 UTILITY SUPPLY

Water and sewer services for the Site and area are provided by Eastern Municipal Water District. Electric service for the Site and area are provided by Southern California Edison. Natural gas services for the Site and area are provided by Southern California Gas.

#### 3.4.7 Drainage

Natural drainage at the Site is generally to the south, conforming to the natural topography in the area. Ponded water was not observed during our Site reconnaissance.

#### 3.4.8 OTHER CONDITIONS OF CONCERN

No visual indication of conditions of concern (water wells, drywells, cesspools, etc.) that would indicate a recognized environmental condition was observed during the Site reconnaissance.



## 3.4.9 INTERVIEWS

GEOTEK interviewed the following individual while performing this assessment, in the form of completing a *User Questionnaire*:

Mr. Al Marshall (a representative of the current Site owner) completed a User Questionnaire.

Information from this interview is incorporated into the appropriate sections of this report.

## 3.5 CURRENT ADJOINING PROPERTY USE

The Site is in an area largely characterized by residential development. The Site is bounded by a residential development to the west and north; the Site is bounded by Cottonwood Avenue, followed by a residence and commercial properties to the south. The Site is bounded by a Patricia Lane, followed by residential development and residential development to the east.



## 4.0 CLIENT PROVIDED INFORMATION

As a form of interview, a representative of the current Site owner completed a "User Questionnaire" for the Site in accordance with ASTM E 1527-13. A copy of the completed questionnaire is included in Appendix B.

## 4.1 ENVIRONMENTAL CLEAN UP LIENS

Mr. Al Marshall is not aware of any environmental clean-up liens at the Site.

## 4.2 ACTIVITY AND USE LIMITATIONS

Mr. Al Marshall is not aware of any activity use limitations at the Site.

## 4.3 SPECIALIZED KNOWLEDGE

Mr. Al Marshall is not aware of any specialized knowledge of the Site or nearby properties.

#### 4.4 PURCHASE PRICE

Mr. Al Marshall states that the purchase price being paid for the Site reasonably reflects the fair market value of the property.

#### 4.5 COMMONLY KNOWN INFORMATION

Mr. Al Marshall states that he is not aware of commonly known or reasonably ascertainable information for the Site.

#### 4.6 OBVIOUS INDICATORS OF CONTAMINATION

Mr. Al Marshall states that he is not aware of obvious indicators of a likely environmental impact at the Site.

## 4.7 OWNER, PROPERTY MANAGER AND OCCUPANT INFORMATION

It is our understanding that Cottonwood 939 LLC, a Limited Liability Company currently owns and manages the Site. The Site is currently unoccupied.



Moreno Valley, Riverside County, California

#### 4.8 REASON FOR PERFORMING PHASE I ESA

This Phase I ESA was performed at the request of Citivest Commercial Investments, LLC as part of their due diligence for possible future improvements on the Site.

#### 4.9 OTHER USER PROVIDED INFORMATION

GEOTEK was not provided with any other information for the Site by Citivest Commercial Investments, LLC.



#### 5.0 PROPERTY PHYSICAL SETTING

Surface and subsurface environments are of interest because they control the movement of water-born contaminants, which could be transported to and from the subject Site. GEOTEK reviewed information regarding the physical setting of the subject Site and immediately surrounding area.

## 5.1 REGIONAL GEOLOGY

The subject property is situated in the Peninsular Ranges geomorphic province. The Peninsular Ranges province is one of the largest geomorphic units in western North America. Basically, it extends roughly 975 miles from the north and northeasterly adjacent the Transverse Ranges geomorphic province to the tip of Baja California. This province varies in width from about 30 to 100 miles. It is bounded on the west by the Pacific Ocean, on the south by the Gulf of California and on the east by the Colorado Desert Province.

The Peninsular Ranges are essentially a series of northwest-southeast oriented fault blocks. Three major fault zones are found in this province. The Elsinore Fault zone and the San Jacinto Fault zones trend northwest-southeast and are found in the near the middle of the province. The San Andreas Fault zone borders the northeasterly margin of the province.

## 5.2 LOCAL GEOLOGIC SETTING AND TOPOGRAPHY

The Site and Site area are understood to be underlain by alluvium. Additional data regarding soil survey information for the Site and Site area is also included in Appendix B.

The Site and Site area can be considered as having relatively flat terrain. Based on the USGS topographic map for the area and other documents reviewed for this report, the elevation of the subject Site is approximately 1,585 feet above mean sea level.

## 5.3 VICINITY SURFACE DRAINAGE

Natural drainage at the Site is interpreted to be to the south following the natural topography in the area. Storm water does not appear to drain towards the Site from the adjacent properties due to existing streets and/or improvements.

According to the Federal Emergency Management Agency (FEMA), the Site is not located within special flood hazard zone (see Appendix D).



## 5.4 HYDROGEOLOGY

According to a review of historical groundwater data (California Department of Water Resources and California State Water Resources Control Board groundwater well data [http://wdl.water.ca.gov and http://geotracker.waterboards.ca.gov]) and in-house information, depth to groundwater is greater than 50 feet below ground surface (bgs) in the general site area, with a flow direction to the south.



Page 13

## 6.0 ENVIRONMENTAL REGULATORY RECORDS REVIEW

The records review is conducted to help identify known recognized environmental conditions at the Site and/or on adjacent or nearby properties which may have impacted the subject Site.

## 6.1 ENVIRONMENTAL DATABASE RECORDS SEARCH

GEOTEK obtained and reviewed an environmental database report of the federal and state environmental records specified by ASTM E 1527-13. The database report was provided by Environmental Data Resources, Inc. (EDR) of Shelton, Connecticut. Additionally, orphan or unmappable sites listed by EDR were reviewed for the approximate minimum search distances noted and included in our discussion, if applicable. Refer to Appendix E for a copy of the database report.

ENVIRONMENTAL DATABASE	MINIMUM SEARCH DISTANCE	SITE	ADJACENT	TOTAL LISTED
U.S. Environmental Protection Agency (EPA) - National Priorities List (NPL), including delisted NPL	1.0 Mile	No	0	0
EPA – Superfund Enterprise Management System (SEMS), including archived sites (formerly CERCLIS)	0.5 Mile	No	0	0
EPA – Resource Conservation and Recovery Act (RCRA), Corrective Action Facilities (CORRACTS)	1.0 Mile	No	0	0
EPA – RCRA, Transportation, Storage, and Disposal facilities (TSD)	0.5 Mile	No	0	0
EPA - RCRA Generators	Site and Adjacent	No	0	I
EPA – Emergency Response Notification System (ERNS)	Site	No	N/A	0
Federal institutional control/engineering control registries	0.5 Mile	No	0	0
California Environmental Protection Agency (CEPA)  – State Response Sites (Response, formerly Annual Work Plan and Bond Expenditure Plan)	I.0 Mile	No	0	0



Moreno Valley, Riverside County, California

ENVIRONMENTAL DATABASE	MINIMUM SEARCH DISTANCE	SITE	ADJACENT	TOTAL LISTED
CEPA – EnviroStor Database (formerly CALSITES)	0.5 Mile	No	0	2
CEPA – CHMIRS - California Hazardous Materials Information Reporting System	Site	No	No	0
CEPA - Solid Waste Fill/Landfill (SWF/LF), Solid Waste Assessment Test (SWAT)/Waste Management Unit Database System (WMUDS) and Recycling Facilities (SWRCY)	0.5	No	0	0
CEPA – Leaking Underground Storage Tanks (LUST)	0.5 Mile	No	0	6
CEPA – Underground Storage Tanks (UST), including historic USTs	Site and Adjacent	No	0	3
CEPA – Spills, Leaks, Investigations & Cleanup Cost Recovery Listing (SLIC)	0.5 Mile	No	0	0
State institutional control/engineering control registries	Site	No	N/A	0
Local and/or Tribal databases	Up To I.0 Mile	No	0	0
Drycleaners	0.25 Mile	No	0	0
Other databases	Up to 1.0 Mile	No	0	ı
Unmappable facilities	Up to 1.0 Mile	No	0	ı

N/A – Not Applicable

## 6.2 DISCUSSION OF REGULATORY RECORDS

## 6.2.1 NATIONAL PRIORITY LIST

The National Priority List (NPL) is the EPA's list of confirmed or proposed Superfund sites. Our review of this data includes sites which have been delisted from the NPL. The NPL is searched for a 1.0-mile distance.

The Site does not appear on the NPL. There are no facilities on the NPL within 1.0-mile of the Site.



Page 15

The Superfund Enterprise Management System (SEMS, formerly CERCLIS) is a compilation of sites that the EPA has investigated or is currently investigating for a release or threatened release of hazardous substances. Our review of SEMS sites includes archive (no further remedial action planned) facilities. The SEMS list is searched for a 0.5-mile distance.

The Site does not appear on the SEMS list. The Site does appear on the SEMS-ARCHIVE list.

There are no facilities on the SEMS list within 0.5-mile of the Site. There are no facilities on the SEMS-ARCHIVE list within 0.5-mile of the Site.

#### 6.2.3 RESOURCE CONSERVATION AND RECOVERY ACT

The Resource Conservation and Recovery Act compile selective information on facilities which generate, transport, store, treat and or dispose of hazardous waste. RCRA facilities can be listed on one of three databases:

Corrective Action Facilities (CORRACTS) are facilities undergoing corrective action. A corrective action order is issued pursuant to RCRA Section 3008(h) when there has been a release of hazardous waste or constituents into the environment from a RCRA facility. The CORRACTS list is searched for a 1.0-mile distance.

The Site does not appear on the CORRACTS list. There are no facilities on the CORRACTS list within I.0-mile of the Site.

Transportation, Storage, and Disposal Facilities (TSD) includes facilities that transport, store
or dispose of hazardous waste and are not listed on the RCRA Generators list. The
TSD is searched for a 0.5-mile distance.

The Site does not appear on the RCRA TSD list. There are no facilities on the RCRA TSD list within 0.5-mile of the Site.

Generators List identifies and tracks hazardous waste from the point of generation to the point of disposal. The RCRA Generators database is a compilation by the EPA of reporting facilities that generate hazardous waste. The RCRA generators list is searched for the Site and adjacent properties.



The Site does not appear on the RCRA Generators list.

There is one (I) RCRA Generator facility listed within 0.25 mile of the Site. The facility is not located immediately adjacent the Site; hence, this facility is not considered an environmental concern to the Site.

## 6.2.4 EMERGENCY RESPONSE NOTIFICATION SYSTEM

The Emergency Response Notification System (ERNS) is a national database used to collect information on reported releases of oil or hazardous substances. The ERNS list is searched for the Site. The Site does not appear on the ERNS list.

#### 6.2.5 FEDERAL INSTITUTIONAL CONTROL/ENGINEERING CONTROL REGISTRIES

The EPA maintains three (3) databases which list sites that have institutional and/or engineering controls in place as part of their operations. These databases are searched for a 0.5-mile distance.

The Site does not appear on these databases. There are no facilities on these databases within 0.5-mile of the Site.

## 6.2.6 STATE RESPONSE SITES

The State Response Sites (RESPONSE) records are the state equivalent to the federal National Priorities List (NPL) database. The RESPONSE is searched for a 1.0-mile distance.

The Site does not appear on the on the RESPONSE. There are no RESPONSE facilities listed within a 1.0-mile distance of the Site.

## 6.2.7 ENVIROSTOR DATABASE

The EnviroStor Database (EnviroStor, formerly CALSITES) records are the state equivalent to the federal SEMS database. EnviroStor is searched for a 0.5-mile distance.

The Site does not appear on the EnviroStor database.

There are two (2) EnviroStor facilities within 0.5 mile of the Site. The first facility is listed as Moreno Valley Regional Learning Center, located at NEC Perris Boulevard & Bay Avenue. The



facility is listed as being located 0.125 to 0.25 (0.241) mile south-southwest of the Site. The facility status is listed as "no further action".

The second facility is listed as Bay Avenue Elementary School, located at 24801 Bay Avenue. The facility is listed as being located 0.25 to 0.5 (0.411) mile southwest of the Site. The facility status is listed as "no further action".

Due to the facility locations (hydro-geologically down-gradient) and status listings, these facilities do not represent an environmental concern to the Site.

#### 6.2.8 CALIFORNIA HAZARDOUS MATERIAL INCIDENT REPORT SYSTEM

The California Hazardous Material Incident Report Systems (CHMIRS) is a state database used to collect information on reported hazardous materials incidents (accidental leaks and spills). The CHMIRS list is searched for a 0.25-mile distance.

The Site does not appear on the CHMIRS list. There are no CHMIRS facilities located within 0.25 mile of the Site.

## 6.2.9 SOLID WASTE FACILITIES LIST

The Solid Waste Fill/Landfill (SWF/LF), Waste Management Unit Database System (WMUDS)/Solid Waste Assessment Test (SWAT), and Solid Waste Recycling Facilities (SWRCY) databases includes information pertaining to closed and open solid waste facilities operating in the state of California. The SWF/LF, WMUDS/SWAT and SWRCY databases are searched for a 0.5-mile distance.

The Site does not appear on the SWF/LF, WMUDS/SWAT or SWRCY lists.

There are no facilities on the SWF/LF, WMUDS/SWAT or SWRCY lists within 0.5-mile of the Site.

## 6.2.10 LEAKING UNDERGROUND STORAGE TANKS LIST

The California Leaking Underground Storage Tanks (LUST) list is a compilation of petroleum storage tank sites that have reported a release. The LUST list is searched for a 0.5-mile distance.



The Site does not appear on the LUST list.

There are six (6) facilities listed as being on the LUST list within 0.5-mile of the Site. The table below provides the facility name, address, location in relation to the Site and the facility status.

No.	Facility Name	Address	Location in Relation to Site	Facility Status
I	Circle K #0872	13261 Perris Boulevard	0.125 to 0.25 (0.177) mile NW (Cross-Gradient)	Leak Being Confirmed
2	Circle K #0872	13261 Perris Boulevard	0.125 to 0.25 (0.177) mile NW (Cross-Gradient)	Completed-Case Closed
3	Sunnymead District Maintenance Yard	25241 Cottonwood Avenue	Less than 0.125 (0.021) mile SE (Down-Gradient)	Case Closed
4	Sunnymead District Maintenance Yard	25241 Cottonwood	Less than 0.125 (0.021) mile SE (Down-Gradient)	Completed-Case Closed
5	Tosco/76 Station	25020	0.25 to 0.25 (0.488) mile SSW (Down-Gradient)	Preliminary Site Assessment Underway
6	Tosco/76 Station	25020 Alessandro Boulevard	0.25 to 0.25 (0.488) mile SSW (Down-Gradient)	Completed-Case Closed

Facility numbers 1 and 2 appear to be one in the same. Facility numbers 3 and 4 appear to be one in the same. And facility numbers 5 and 6 appear to be one in the same.

Due to their distances and locations hydro-geologically down- or cross-gradient, these facilities do not represent an environmental concern to the Site.

## 6.2.11 Underground Storage Tanks List

The California Underground Storage Tank (UST) list is a compilation of petroleum storage tank sites that are registered with the state of California. The UST list is searched for the Site and adjacent properties.

The Site did not appear on the UST list.



There are two (2) facilities listed on the UST list. The first facility is listed as Circle K #2700872, located at 13261 Perris Boulevard. The facility is listed as being located 0.125 to 0.25 (0.177) mile northwest of the Site.

The second facility is listed as County of Riverside Fleet Services, located at 25241 Cottonwood Avenue. The facility is listed as being located less than 0.125 (0.021) mile southeast of the Site.

The Site does not appear on the HIST UST list.

There is one (I) facility listed on the HIST UST list. The facility is listed as Sunnymead Road Yard, located at 24241 Cottonwood Avenue. The facility is listed as being located less than 0.125 (0.021) mile southeast of the Site.

None of the facilities are considered an environmental concern to the Site due to their distances and no reported leaks.

6.2.12 SPILLS, LEAKS, INVESTIGATION AND CLEANUP COST RECOVERY LISTING (SLIC)

The SLIC database is compiled by the CEPA California Regional Water Quality Control Board, San Ana Region. It is designed to protect and restore water quality from spills, leaks, and similar discharges. The SLIC is searched for a 0.5-mile distance.

The Site does not appear on the SLIC. There are no SLIC facilities listed within a 0.5-mile distance of the Site.

## 6.2.13 STATE INSTITUTIONAL CONTROL/ENGINEERING CONTROL REGISTRIES

The State of California maintains institutional and engineering control databases or registries. This lists sites with engineering or institutional controls in place. Institutional controls include administrative measures intended to prevent exposure to contaminants remaining on site. Engineering controls include various forms of caps, building foundations, liners, and treatment methods. The State Institutional Control/Engineering Control Registries is searched for the Site.

The subject Site does not appear on the State Institutional Control/Engineering Control Registries.



#### 6.2.14 TRIBAL DATABASES

Tribal governments are under the jurisdiction of the EPA for environmental concerns. Currently, the EPA Region 9 publishes LUST and UST information for tribes in Arizona, California, Hawaii, Nevada, and the Pacific Territories. The LUST database is searched for 0.5 mile, and the UST database is searched for 0.25 mile.

The Site does not appear on the Tribal LUST or UST databases. No facilities were identified on the Tribal LUST or UST databases within 0.5 mile of the Site.

## 6.2.15 OTHER DATABASES

EDR compiles information from multiple federal, state, local, and proprietary databases. Most are secondary or tertiary or redundant. Facilities compiled on these other databases are evaluated based on the severity of the listing, distance, and location.

The Site does not appear on the environmental database report obtained for this assessment.

One (I) facility located greater than 0.5-mile from the Site appears on the ENVIROSTOR list. The facility status is listed as "no further action".

- One (I) facility appears on the AST list.
- One (1) facility appears on the SCH list.
- Four (4) facilities appear on the CERS HAZ WASTE list.
- Two (2) facilities appear on the SWEEPS UST list.
- Two (2) facilities appear on the CA FID UST list.
- Two (2) facilities appear on the CERS TANKS list.
- Seven (7) facilities appear on the RCRA NonGen/NLR list.

Three (3) facilities appear on the Cortese list. All three facilities are listed with a status of "completed-case closed".



Two (2) facilities appear on the HIST CORTESE list.

Based on our review of these listings, these facilities do not represent an environmental concern to the Site.

#### 6.2.16 DRY CLEANERS

The DRYCLEANERS list is compiled and provided by EDR. The DRYCLEANER database is searched for a 0.25-mile distance.

The Site does not appear on the DRYCLEANER list.

There is one (I) DRYCLEANER facility listed within 0.25-mile of the Site. The facility is listed as Dryclean West, Inc., located at 13373 Perris Boulevard. The facility is listed as being located 0.125 to 0.25 (0.131) mile west-northwest of the Site. It is listed as "inactive." Due to the facility location and status, this facility is not considered an environmental concern to the Site.

#### 6.2.17 UNMAPPABLE FACILITIES

GEOTEK reviewed the listing of "orphan" or unmappable facilities in the database report.

There is one (I) unmapped facility in the report. Based on the listings provided for the orphan facility, this facility does not represent a concern to the Site.

## 6.3 LOCAL REGULATORY AGENCY RECORDS

GEOTEK contacted the City of Moreno Valley Police and Fire Departments regarding underground or above ground storage tanks, hazardous material permits or business plans, emergency responses, spills, inspections, or other information of an environmental or hazardous nature.

Neither of these agencies had any information for the Site.



## 7.0 VAPOR ENCROACHMENT SCREEN

The purpose of a Vapor Encroachment Screen (VES) is to identify, to the extent feasible, if a Vapor Encroachment Condition (VEC) exists at the Site.

A Vapor Encroachment Screen Report was generated for the Site and Site area utilizing EDR's Vapor Encroachment Worksheet. It was determined that there are no historical dry cleaners or auto stations within 600 feet and/or up gradient from the Site.

It is our opinion that a VEC in not likely to exist at the subject Site. The Vapor Encroachment Screen report is included in Appendix D.



Page 23

#### 8.0 SITE AND SURROUNDING AREA HISTORY

In order to construct the history of the Site and the surrounding area, GEOTEK reviewed reasonably ascertainable public documents, including aerial photographs, topographic maps, building records, city directories, fire insurance maps, and county assessor history records.

## 8.1 HISTORICAL SITE USAGE

## 8.1.1 Aerial Photograph Review

GEOTEK reviewed aerial photographs dated 1938, 1949, 1953, 1959, 1967, 1978, 1985, 1989, 1997, 2002, 2006, 2009, 2012, 2016 and 2018 (see Appendix B).

The Site appears to be vacant and undeveloped land in the 1938, 1949, 1953, 1959, 1967, 1978, 1985, 1989, 1997, 2002, 2006, 2009, 2012, 2016 and 2018 aerial photographs.

A 2018 aerial photograph is utilized for Figure 2 (Appendix A).

## 8.1.2 TOPOGRAPHIC MAP REVIEW

GEOTEK reviewed the Elsinore Quadrangle (30-minute series), dated 1901; the Perris Quadrangle (15-minute series), dated 1942; the Perris Quadrangle (15-minute series), dated 1943; the Sunnymead Quadrangle (7.5-minute series), dated 1953; the Sunnymead Quadrangle (7.5-minute series), dated 1967; the Sunnymead Quadrangle (7.5-minute series), dated 1973; the Sunnymead Quadrangle (7.5-minute series), dated 1980; and the Sunnymead Quadrangle (7.5-minute series), dated 2012 (see Appendix B).

The Site appears to be vacant land on the 1901, 1942, 1943, 1953, 1967, 1973 and 1980 topographic map sheets.

The 2012 topographic map sheet shows little detail other than streets in the vicinity.

A 2012 topographic map sheet is utilized for Figure 1 (Appendix A).

#### 8.1.3 BUILDING DEPARTMENT RECORDS

Building department records were not readily obtainable for the Site as no address was provided; hence, records were not reviewed as part of this assessment.



## 8.1.4 CITY DIRECTORY REVIEW

GEOTEK obtained The EDR – City Directory Image Report, as obtained from and provided by EDR, and included in Appendix B. A Site address was not provided for this assessment.

#### 8.1.5 SANBORN MAP REVIEW

Sanborn Fire Insurance Maps for the parcel were requested from EDR-Sanborn, which owns and maintains the largest and most complete collection of the maps. Source sheets were not available for the Site. The Sanborn Map Report is included in Appendix B.

#### 8.1.6 CHAIN OF TITLE

GEOTEK has not received, nor was authorized to obtain Chain-of-Title documents for the Site. A preliminary title report was provided but does not include chain of title information.

## 8.2 HISTORICAL IMMEDIATELY SURROUNDING PROPERTY USAGE

## 8.2.1 AERIAL PHOTOGRAPH REVIEW

GEOTEK reviewed aerial photographs dated 1938, 1949, 1953, 1959, 1967, 1978, 1985, 1989, 1997, 2002, 2006, 2009, 2012, 2016 and 2018 (see Appendix B).

The surrounding properties to the west, north and east appear to be vacant land in the 1938 and 1949 aerial photographs. A residential structure can be observed to the south of the Site.

The surrounding properties to the north, east and south appear to be vacant land in the 1953 aerial photograph. A few residences can be observed to the west of the Site.

The property to the east of the Site appears to be vacant land in the 1959, 1967, 1978, 1985, 1989, 1997 and 2002 aerial photographs. Residential structures can be observed to the north and west. Scattered structures can be observed to the south.

Residential structures can be observed to the east of the Site in the 2006 aerial photograph.

The surrounding properties appear similar to the current conditions in the 2009, 2012, 2016 and 2018 aerial photographs.



Page 25

GEOTEK reviewed the Elsinore Quadrangle (30-minute series), dated 1901; the Perris Quadrangle (15-minute series), dated 1942; the Perris Quadrangle (15-minute series), dated 1943; the Sunnymead Quadrangle (7.5-minute series), dated 1953; the Sunnymead Quadrangle (7.5-minute series), dated 1967; the Sunnymead Quadrangle (7.5-minute series), dated 1973; the Sunnymead Quadrangle (7.5-minute series), dated 1980; and the Sunnymead Quadrangle (7.5-minute series), dated 2012 (see Appendix B).

The surrounding properties appear to be vacant land on the 1901 topographic map sheet.

A structure can be observed to the south of the Site on the 1942, 1943 and 1953 topographic map sheets. The remaining properties appear to be vacant land.

Residential structures can be observed to the north and west of the Site on the 1967, 1973 and 1980 topographic map sheets. The property to the east appears to be vacant land. Two structures can be observed to the south.

The 2012 maps show little detail other than streets in the vicinity.

The 2012 map is presented as Figure 1 in Appendix A.

## 8.2.3 CITY DIRECTORIES

GEOTEK has reviewed a City Directory Image report obtained from and provided by EDR for the Site and surrounding property addresses. The City Directory Image report provides information on several nearby property addresses. These listings do not appear to be an environmental concern to the Site. A copy of the City Directory Image report is included in Appendix B.

#### 8.2.4 SANBORN MAP REVIEW

Sanborn Maps for the Site were requested from EDR-Sanborn, which owns and maintains the largest and most complete collection of the maps. According to EDR, source sheets were not available for the property; therefore, it is not likely that source sheets would be available for the adjoining properties. The Sanborn Map Report is included in Appendix B.



## 8.3 HISTORICAL USE SUMMARY

Based on readily available historic information, the Site has been vacant and undeveloped land since at least 1938. The surrounding properties appear to historically have been vacant land or utilized for residential development since at least 1938. The residential development to the west and north of the Site can be observed in an aerial photograph dated 1959.

Data gaps exist from 1901 to 1938, 1959 to 1967 and 1989 to 1997 due to the limited records which are reasonably ascertainable in the local area. However, it is our opinion that additional historic information, if it were to become available, is not likely to change the conclusions or recommendations of this assessment.



## 9.0 SIGNIFICANT DATA GAPS

No significant data gaps were discovered while performing this Phase I Environmental Site Assessment. Therefore, it is our opinion that sufficient information was obtained to identify current Site conditions and past Site usage.

Minor data gaps include:

- Gaps in the historic records from 1901 to 1938, 1959 to 1967 and 1989 to 1997;
- GEOTEK has not received nor reviewed Chain-of-Title documents for the Site.

It is our opinion that additional information, if it were to become available, is not likely to change the conclusions or recommendations of this assessment.



## 10.0 CONCLUSIONS AND RECOMMENDATIONS

GEOTEK has performed a Phase I Environmental Site Assessment (ESA) for the subject Site in substantial conformance with the scope and limitations of ASTM E 1527-13 and GEOTEK Proposal No. P-1203720-CR, dated December 14, 2020. Any exceptions to, or deletions from, this practice are described in the appropriate sections of this report.

This Phase I Environmental Site Assessment has not revealed evidence of an environmental condition or concern in connection with the subject Site.



## Project No. 2597-CR December 23, 2020 Page 29

#### 11.0 **CERTIFICATIONS**

I declare that, to the best of my professional knowledge and belief, I meet the definition of Environmental Professional as defined in 40 CFR 312. I have the specific qualifications based on education, training, and experience to assess a property of the nature, history, and setting of the subject Site. I have developed and performed the all appropriate inquiries in conformance with the standards and practices set forth in 40 CFR 312.

The qualifications of the Project Team are included in Appendix F.

We appreciate this opportunity to be of service. If you have any questions, or if we can be of further service, please contact us at (951) 710-1160.

Sincerely, GEOTEK, INC.



Edward H. LaMont Principal Geologist, CEG 1892

Edul H. GT

Exp. 07/31/2022

J. Michael Batten, CEM, REPA **Environmental Services Manager** Registered Environmental Property Assessor No. 113162 Expires 06/15/2021

J. Michael Batter

Anna M. Scott Project Geologist

G:\Projects\2551 to 2600\2597CR Citivest Commercial Investments, LLC APNs 479-140-022 Moreno Valley\Phase I ESA\2597CR Phase I Environmental Site Assessment APN 479-140-022.DOC



## 12.0 REFERENCES

## CALIFORNIA, STATE OF

- Dibblee, T.W. and Minch, J.A., 2003, "Geologic of the Sunnymead/South ½ of Redlands Quadrangles, San Bernardino and Riverside Counties, California," Dibblee Geological Foundation, Dibblee Foundation Map DF-110, scale 1:24,000
- Water Resources, Department of Hydrologic Data

## ENVIRONMENTAL DATA RESOURCES, INC.

- Aerial Photo Decade Package, Inquiry No. 6305822.8 dated December 17, 2020
- Certified Sanborn Map Report, Inquiry No. 6305822.3, dated December 17, 2020
- City Directory Image Report, Inquiry No. 6305822.5, dated December 21, 2020
- Historical Topo Map Report, Inquiry No. 6305822.4, dated December 17, 2020
- Radius Map Report, Inquiry No. 6305822.2s, dated December 17, 2020
- Vapor Encroachment Screen Report, Inquiry No. 6305822.2s, dated December 22, 2020

## MORENO VALLEY, CITY OF

- Fire Department, Records Inquiry
- Police Department, Records Inquiry

## PACIFIC COAST TITLE COMPANY

Preliminary Report, Order No. 10126057, dated September 12, 2019

## RIVERSIDE, COUNTY OF

Assessor's Office, Records Inquiry

## U.S. GOVERNMENT

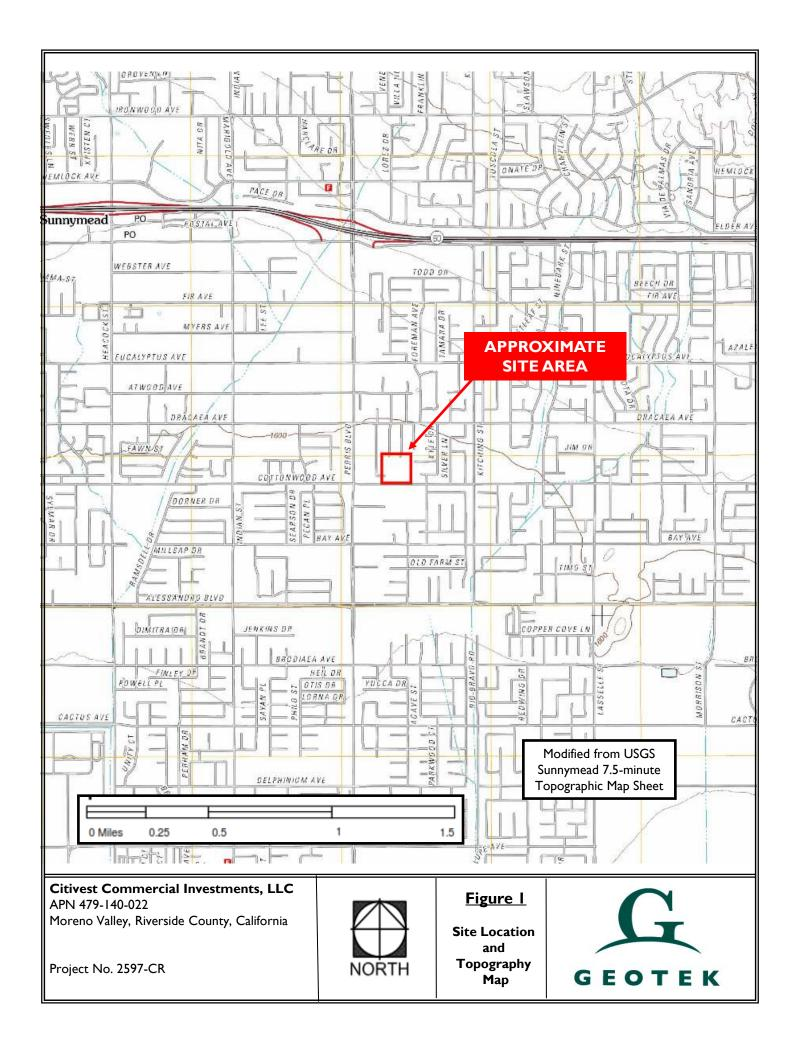
- Drug Enforcement Agency
- Records inquiry, <a href="http://www.dea.gov/seizures">http://www.dea.gov/seizures</a>
- Federal Emergency Management, Agency (FEMA)



# **APPENDIX A**

## **FIGURES**







## Citivest Commercial Investments, LLC APN 479-140-022 Moreno Valley, Riverside County, California

GeoTek Project No. 2597-CR

## Figure 2

General Site Layout Map



# **APPENDIX B**

## **SUPPORTING DOCUMENTS**



### APN 479-140-022

Corttonwood Avenue/Perris Boulevard Moreno Valley, CA 92553

Inquiry Number: 6305822.8

December 17, 2020

# The EDR Aerial Photo Decade Package



## **EDR Aerial Photo Decade Package**

12/17/20

Site Name: Client Name:

APN 479-140-022 Geotek

Corttonwood Avenue/Perris Bo
Moreno Valley, CA 92553
EDR Inquiry # 6305822.8

1548 North Maple Street
Corona, CA 92880
Contact: Anna M. Scott



Environmental Data Resources, Inc. (EDR) Aerial Photo Decade Package is a screening tool designed to assist environmental professionals in evaluating potential liability on a target property resulting from past activities. EDR's professional researchers provide digitally reproduced historical aerial photographs, and when available, provide one photo per decade.

#### Search Results:

<u>Year</u>	<u>Scale</u>	<u>Details</u>	Source
2016	1"=500'	Flight Year: 2016	USDA/NAIP
2012	1"=500'	Flight Year: 2012	USDA/NAIP
2009	1"=500'	Flight Year: 2009	USDA/NAIP
2006	1"=500'	Flight Year: 2006	USDA/NAIP
2002	1"=500'	Acquisition Date: January 01, 2002	USGS/DOQQ
1997	1"=500'	Acquisition Date: January 01, 1997	USGS/DOQQ
1989	1"=500'	Flight Date: August 15, 1989	USDA
1985	1"=500'	Flight Date: July 28, 1985	USDA
1978	1"=500'	Flight Date: September 20, 1978	USDA
1967	1"=500'	Flight Date: May 15, 1967	USDA
1959	1"=500'	Flight Date: October 15, 1959	USDA
1953	1"=500'	Flight Date: August 28, 1953	USDA
1949	1"=500'	Flight Date: June 08, 1949	USDA
1938	1"=500'	Flight Date: June 14, 1938	USDA

When delivered electronically by EDR, the aerial photo images included with this report are for ONE TIME USE ONLY. Further reproduction of these aerial photo images is prohibited without permission from EDR. For more information contact your EDR Account Executive.

#### **Disclaimer - Copyright and Trademark Notice**

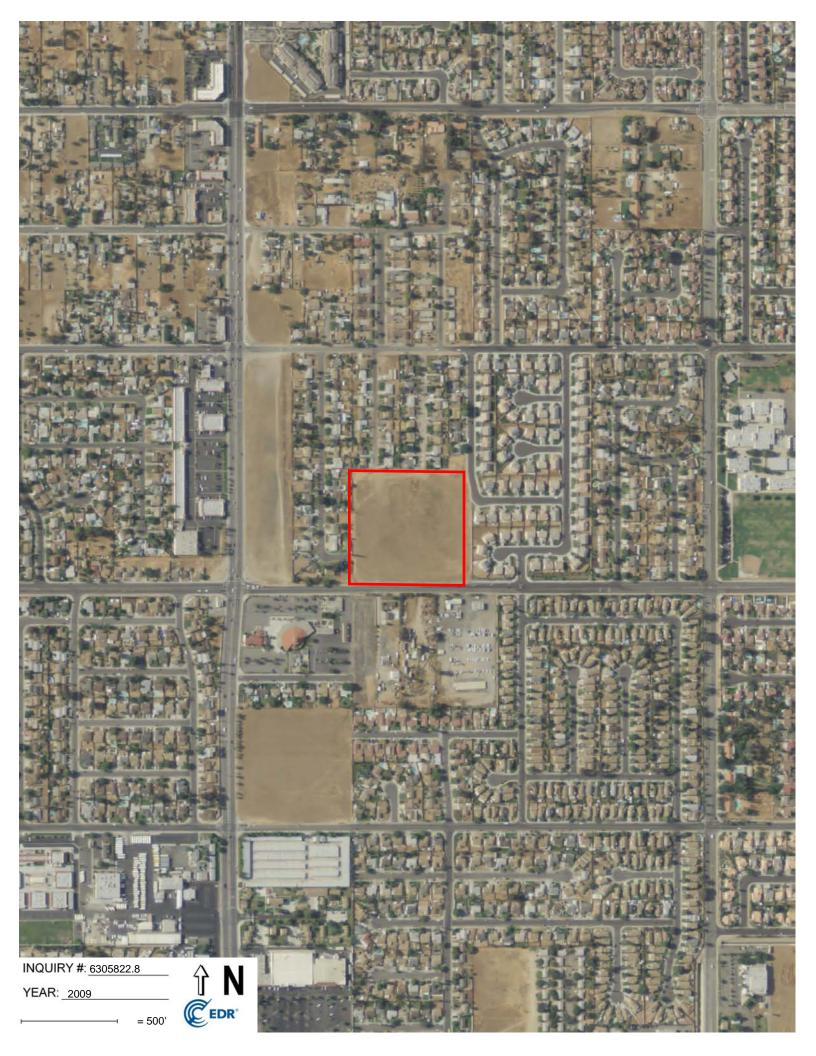
This Report contains certain information obtained from a variety of public and other sources reasonably available to Environmental Data Resources, Inc. It cannot be concluded from this Report that coverage information for the target and surrounding properties does not exist from other sources. NO WARRANTY EXPRESSED OR IMPLIED, IS MADE WHATSOEVER IN CONNECTION WITH THIS REPORT. ENVIRONMENTAL DATA RESOURCES, INC. SPECIFICALLY DISCLAIMS THE MAKING OF ANY SUCH WARRANTIES, INCLUDING WITHOUT LIMITATION, MERCHANTABILITY OR FITNESS FOR A PARTICULAR USE OR PURPOSE. ALL RISK IS ASSUMED BY THE USER. IN NO EVENT SHALL ENVIRONMENTAL DATA RESOURCES, INC. BE LIABLE TO ANYONE, WHETHER ARISING OUT OF ERRORS OR OMISSIONS, NEGLIGENCE, ACCIDENT OR ANY OTHER CAUSE, FOR ANY LOSS OF DAMAGE, INCLUDING, WITHOUT LIMITATION, SPECIAL, INCIDENTAL, CONSEQUENTIAL, OR EXEMPLARY DAMAGES. ANY LIABILITY ON THE PART OF ENVIRONMENTAL DATA RESOURCES, INC. IS STRICTLY LIMITED TO A REFUND OF THE AMOUNT PAID FOR THIS REPORT. Purchaser accepts this Report "AS IS". Any analyses, estimates, ratings, environmental risk levels or risk codes provided in this Report are provided for illustrative purposes only, and are not intended to provide, nor should they be interpreted as providing any facts regarding, or prediction or forecast of, any environmental risk for any property. Only a Phase I Environmental Site Assessment performed by an environmental professional can provide information regarding the environmental risk for any property. Additionally, the information provided in this Report is not to be construed as legal advice.

Copyright 2020 by Environmental Data Resources, Inc. All rights reserved. Reproduction in any media or format, in whole or in part, of any report or map of Environmental Data Resources, Inc., or its affiliates, is prohibited without prior written permission.

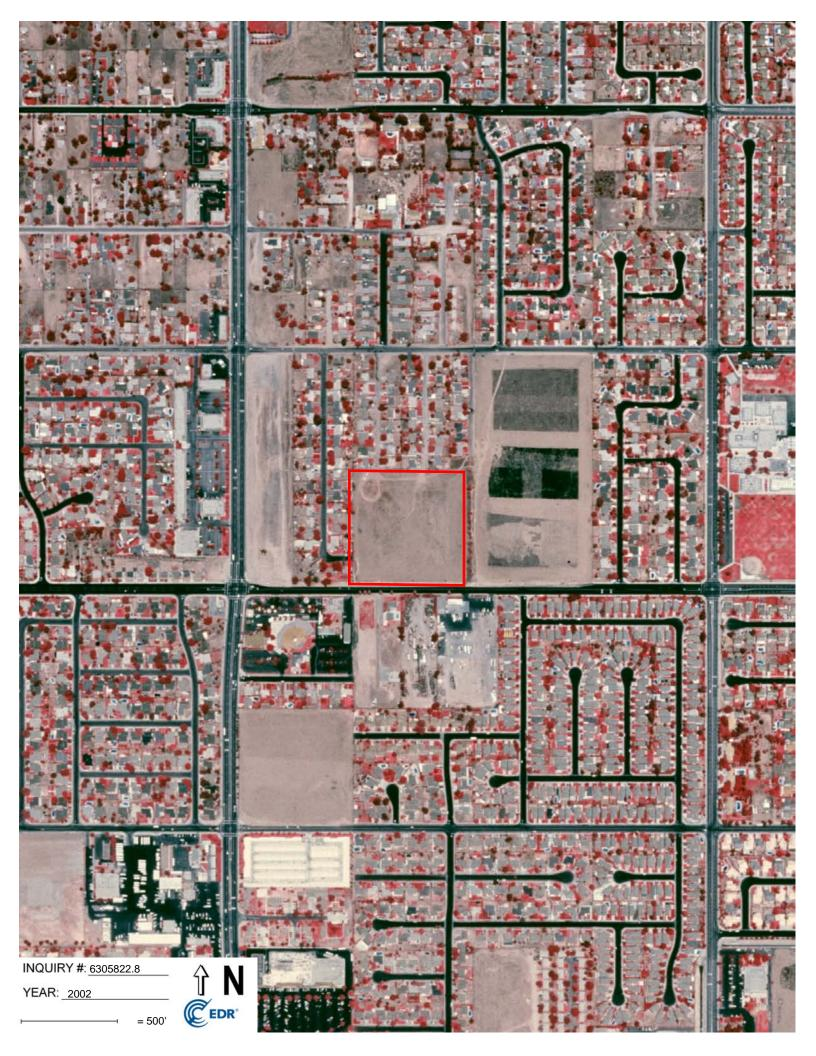
EDR and its logos (including Sanborn and Sanborn Map) are trademarks of Environmental Data Resources, Inc. or its affiliates. All other trademarks used herein are the property of their respective owners.


























YEAR: 1959


= 500'





YEAR: 1949

= 500'



APN 479-140-022 Corttonwood Avenue/Perris Boulevard Moreno Valley, CA 92553

Inquiry Number: 6305822.3

December 17, 2020

# **Certified Sanborn® Map Report**



6 Armstrong Road, 4th floor Shelton, CT 06484 Toll Free: 800.352.0050 www.edrnet.com

12/17/20

## **Certified Sanborn® Map Report**

Site Name: Client Name:

APN 479-140-022 Geotek

Corttonwood Avenue/Perris Bo
Moreno Valley, CA 92553

EDR Inquiry # 6305822.3

1548 North Maple Street
Corona, CA 92880
Contact: Anna M. Scott



The Sanborn Library has been searched by EDR and maps covering the target property location as provided by Geotek were identified for the years listed below. The Sanborn Library is the largest, most complete collection of fire insurance maps. The collection includes maps from Sanborn, Bromley, Perris & Browne, Hopkins, Barlow, and others. Only Environmental Data Resources Inc. (EDR) is authorized to grant rights for commercial reproduction of maps by the Sanborn Library LLC, the copyright holder for the collection. Results can be authenticated by visiting www.edrnet.com/sanborn.

The Sanborn Library is continually enhanced with newly identified map archives. This report accesses all maps in the collection as of the day this report was generated.

#### Certified Sanborn Results:

Certification # 7B6D-40F1-AE00

PO# NA

Project 2597-CR

#### **UNMAPPED PROPERTY**

This report certifies that the complete holdings of the Sanborn Library, LLC collection have been searched based on client supplied target property information, and fire insurance maps covering the target property were not found.



Sanborn® Library search results

Certification #: 7B6D-40F1-AE00

The Sanborn Library includes more than 1.2 million fire insurance maps from Sanborn, Bromley, Perris & Browne, Hopkins, Barlow and others which track historical property usage in approximately 12,000 American cities and towns. Collections searched:

✓ Library of Congress

University Publications of America

EDR Private Collection

The Sanborn Library LLC Since 1866™

#### **Limited Permission To Make Copies**

Geotek (the client) is permitted to make up to FIVE photocopies of this Sanborn Map transmittal and each fire insurance map accompanying this report solely for the limited use of its customer. No one other than the client is authorized to make copies. Upon request made directly to an EDR Account Executive, the client may be permitted to make a limited number of additional photocopies. This permission is conditioned upon compliance by the client, its customer and their agents with EDR's copyright policy; a copy of which is available upon request.

#### **Disclaimer - Copyright and Trademark Notice**

This Report contains certain information obtained from a variety of public and other sources reasonably available to Environmental Data Resources, Inc. It cannot be concluded from this Report that coverage information for the target and surrounding properties does not exist from other sources. NO WARRANTY EXPRESSED OR IMPLIED, IS MADE WHATSOEVER IN CONNECTION WITH THIS REPORT. ENVIRONMENTAL DATA RESOURCES, INC. SPECIFICALLY DISCLAIMS THE MAKING OF ANY SUCH WARRANTIES, INCLUDING WITHOUT LIMITATION, MERCHANTABILITY OR FITNESS FOR A PARTICULAR USE OR PURPOSE. ALL RISK IS ASSUMED BY THE USER. IN NO EVENT SHALL ENVIRONMENTAL DATA RESOURCES, INC. BE LIABLE TO ANYONE, WHETHER ARISING OUT OF ERRORS OR OMISSIONS, NEGLIGENCE, ACCIDENT OR ANY OTHER CAUSE, FOR ANY LOSS OF DAMAGE, INCLUDING, WITHOUT LIMITATION, SPECIAL, INCIDENTAL, CONSEQUENTIAL, OR EXEMPLARY DAMAGES. ANY LIABILITY ON THE PART OF ENVIRONMENTAL DATA RESOURCES, INC. IS STRICTLY LIMITED TO A REFUND OF THE AMOUNT PAID FOR THIS REPORT. Purchaser accepts this Report "AS IS". Any analyses, estimates, ratings, environmental risk levels or risk codes provided in this Report are provided for illustrative purposes only, and are not intended to provide, nor should they be interpreted as providing any facts regarding, or prediction or forecast of, any environmental risk for any property. Only a Phase I Environmental Site Assessment performed by an environmental professional can provide information regarding the environmental risk for any property. Additionally, the information provided in this Report is not to be construed as legal advice.

Copyright 2020 by Environmental Data Resources, Inc. All rights reserved. Reproduction in any media or format, in whole or in part, of any report or map of Environmental Data Resources, Inc., or its affiliates, is prohibited without prior written permission.

EDR and its logos (including Sanborn and Sanborn Map) are trademarks of Environmental Data Resources, Inc. or its affiliates. All other trademarks used herein are the property of their respective owners.

page 2

#### APN 479-140-022

Corttonwood Avenue-Perris Boulevard Moreno Valley, CA 92553

Inquiry Number: 6305822.5

December 21, 2020

# The EDR-City Directory Image Report



#### **TABLE OF CONTENTS**

#### **SECTION**

**Executive Summary** 

**Findings** 

**City Directory Images** 

**Thank you for your business.**Please contact EDR at 1-800-352-0050 with any questions or comments.

#### **Disclaimer - Copyright and Trademark Notice**

This Report contains certain information obtained from a variety of public and other sources reasonably available to Environmental Data Resources, Inc. It cannot be concluded from this Report that coverage information for the target and surrounding properties does not exist from other sources. NO WARRANTY EXPRESSED OR IMPLIED, IS MADE WHATSOEVER IN CONNECTION WITH THIS REPORT. ENVIRONMENTAL DATA RESOURCES, INC. SPECIFICALLY DISCLAIMS THE MAKING OF ANY SUCH WARRANTIES, INCLUDING WITHOUT LIMITATION, MERCHANTABILITY OR FITNESS FOR A PARTICULAR USE OR PURPOSE. ALL RISK IS ASSUMED BY THE USER. IN NO EVENT SHALL ENVIRONMENTAL DATA RESOURCES, INC. BE LIABLE TO ANYONE, WHETHER ARISING OUT OF ERRORS OR OMISSIONS, NEGLIGENCE, ACCIDENT OR ANY OTHER CAUSE, FOR ANY LOSS OR DAMAGE, INCLUDING. WITHOUT LIMITATION, SPECIAL, INCIDENTAL, CONSEQUENTIAL, OR EXEMPLARY DAMAGES. ANY LIABILITY ON THE PART OF ENVIRONMENTAL DATA RESOURCES, INC. IS STRICTLY LIMITED TO A REFUND OF THE AMOUNT PAID FOR THIS REPORT. Purchaser accepts this Report "AS IS". Any analyses, estimates, ratings, environmental risk levels or risk codes provided in this Report are provided for illustrative purposes only, and are not intended to provide, nor should they be interpreted as providing any facts regarding, or prediction orforecast of, any environmental risk for any property. Only a Phase I Environmental Site Assessment performed by an environmental professional can provide information regarding the environmental risk for any property. Additionally, the information provided in this Report is not to be construed as legal advice.

Copyright 2020 by Environmental Data Resources, Inc. All rights reserved. Reproduction in any media or format, in whole or in part, of any report or map of Environmental Data Resources, Inc. or its affiliates is prohibited without prior written permission.

EDR and its logos (including Sanborn and Sanborn Map) are trademarks of Environmental Data Resources, Inc. or its affiliates. All other trademarks used herein are the property of their respective owners.

#### **EXECUTIVE SUMMARY**

#### **DESCRIPTION**

Environmental Data Resources, Inc.'s (EDR) City Directory Report is a screening tool designed to assist environmental professionals in evaluating potential liability on a target property resulting from past activities. EDR's City Directory Report includes a search of available city directory data at 5 year intervals.

#### **RECORD SOURCES**

EDR's Digital Archive combines historical directory listings from sources such as Cole Information and Dun & Bradstreet. These standard sources of property information complement and enhance each other to provide a more comprehensive report.

EDR is licensed to reproduce certain City Directory works by the copyright holders of those works. The purchaser of this EDR City Directory Report may include it in report(s) delivered to a customer. Reproduction of City Directories without permission of the publisher or licensed vendor may be a violation of copyright.



#### **RESEARCH SUMMARY**

The following research sources were consulted in the preparation of this report. A check mark indicates where information was identified in the source and provided in this report.

<u>Year</u>	Target Street	Cross Street	<u>Source</u>
2017		$\overline{\checkmark}$	EDR Digital Archive
2014		$\overline{\checkmark}$	EDR Digital Archive
2010	$\square$	$\overline{\checkmark}$	EDR Digital Archive
2005	$\square$	$\overline{\checkmark}$	EDR Digital Archive
2000	$\square$	$\overline{\checkmark}$	EDR Digital Archive
1995	$\square$	$\overline{\checkmark}$	EDR Digital Archive
1992	$\square$	$\overline{\checkmark}$	EDR Digital Archive
1990	$\overline{\checkmark}$	$\overline{\checkmark}$	Haines Criss-Cross Directory
1985	$\square$	$\overline{\checkmark}$	Haines Criss-Cross Directory
1980	$\overline{\checkmark}$	$\overline{\checkmark}$	Haines Criss-Cross Directory
1976	$\square$	$\overline{\checkmark}$	Haines Criss-Cross Directory
1973	$\overline{\checkmark}$		Haines Criss-Cross Directory

## **FINDINGS**

### TARGET PROPERTY STREET

Corttonwood Avenue-Perris Boulevard Moreno Valley, CA 92553

<u>Year</u>	<u>CD Image</u>	<u>Source</u>
COTTONW	VOOD AVE	
2017	pg A2	EDR Digital Archive
2014	pg A13	EDR Digital Archive
2010	pg A23	EDR Digital Archive
2005	pg A30	EDR Digital Archive
2000	pg A35	EDR Digital Archive
1995	pg A40	EDR Digital Archive
1992	pg A45	EDR Digital Archive
1990	pg A49	Haines Criss-Cross Directory
1990	pg A50	Haines Criss-Cross Directory
1985	pg A52	Haines Criss-Cross Directory
1980	pg A54	Haines Criss-Cross Directory
1976	pg A56	Haines Criss-Cross Directory
1973	pg A58	Haines Criss-Cross Directory

6305822-5 Page 2

## **FINDINGS**

## **CROSS STREETS**

<u>Year</u>	<u>CD Image</u>	<u>Source</u>
PERRIS BL	<u>VD</u>	
2017	pg. A7	EDR Digital Archive
2014	pg. A18	EDR Digital Archive
2010	pg. A26	EDR Digital Archive
2005	pg. A32	EDR Digital Archive
2000	pg. A37	EDR Digital Archive
1995	pg. A41	EDR Digital Archive
1992	pg. A46	EDR Digital Archive
1990	pg. A51	Haines Criss-Cross Directory
1985	pg. A53	Haines Criss-Cross Directory
1980	pg. A55	Haines Criss-Cross Directory
1976	pg. A57	Haines Criss-Cross Directory
1973	pg. A59	Haines Criss-Cross Directory
1973	pg. A60	Haines Criss-Cross Directory

6305822-5 Page 3



<u>Target Street</u> <u>Cross Street</u> <u>Source</u>

✓ - EDR Digital Archive

### **COTTONWOOD AVE 2017**

24115 ACEVES, KARLA

ACOSTA, BEATRIZ

ADAMS, JASMIN

ALANIS, MANUEL M

ALVARADO, ALFONSO A

ANDRADE, RODRIGO

ARJONA, NATALI

ATTALLA, ELAMIR

BEAME, ARLAENA

BENITEZ, YURITZA

BLACKBURN, AARIONA

BLOW, MARTINE C

BONILLA, JOSE R

BONNER, SANTEL

BROWN, LORENZO

BYRD, ALONDRA L

CALDERON, VANESSA

CAMPOS, ELVIRA M

CAMPOS, RAMIRO M

CANZATER, KENNETH

CARRASCO, CANDELARIA

CARRINGTON, BREA

CARTER, JOI M

CASILLAS, ELIAS

CASTILLO, JOSE D

CASTRO, KATHLEEN T

CERVANTES, ARCELIA

CHAFIN, MISON S

CHANG, YOUNA

CHAPMAN, LARRY A

CHAVEZ, CINDY

CHRISTMAS, KATHERINE G

CLAK, VICTORIA

CLAY, TANGELA

CONTERAS, THERESA T

CORNELIO, ELIZABETH

CRUZ, DOMINGO

CRUZ, PABLO

CUANAL, MIGUEL J

DANNER, SANDRA K

DAVIS, CHERYL A

DELACRUZ, CIRILO

DELEON, M

DELEON, MARIANA

DIAZ, VERONICA

ENRIQUEZ, KAREN

ENRIQUEZ, KASSANDRA

ESPARZA, ALBERTO

ESPARZA, RENEE

ESPINOZA, ADRIAN

<u>Target Street</u> <u>Cross Street</u> <u>Source</u>

✓ - EDR Digital Archive

## COTTONWOOD AVE 2017 (Cont'd)

24115 ESPINOZA, VERENICE

ESTRADA, MARIA A

EVERETT, KAPREAL T

FAKHREDDINE, AHMAD H

FELIX, ILLIANNA L

FERNANDEZ, AMANDA

FERNANDEZ, ELIZABETH M

FLORES, FRANCISCO

FLORES, JANET

FREDERICK, JOKEBA

FRIAS, MARIA

GAINES, ALTHEA

GAMA, MARIA C

GARCIA, ALENI

GARCIA, HERIBERTO

GARCIA, MARCELA

GIVENS, MORRIS

GONZALEZ, FERNANDO

GONZALEZ, JOSE E

GONZALEZ, SANDRA

GORDON, WILLIAM

GRAY, TAJENAE

GREEN, DANESHA

GRIMES, DALE

**GUTIERREZ, ANGEL** 

**GUTIERREZ, LUIS** 

GUTIERREZ, SUSANA

HAMPTON, JAMES A

HANSEN, TERESA

HEREDIA, RICHARD

HERNANDEZ, LUIS

HO, ANN M

HOLT, DAVID

JONES, SHATOYA

JULE, FRANK

KNIGHT, FELICIA

KOOPERMAN, JESSICA L

LANGALI, EDNA

LARIS, PAULA H

LAVIN, CANDICE

LEAL, TIBERIO

LOFTON, AMBER J

LOPEZ SILVIA V

LOPEZ, BERTHA S

LOPEZ, SULEM

MAGANA, JACQUELINE

MARISCAL, JOSE

MARTINEZ, SANDRA

MASOOD, SAFA

MAYA, MARTHA

<u>Target Street</u> <u>Cross Street</u> <u>Source</u>

✓ - EDR Digital Archive

## COTTONWOOD AVE 2017 (Cont'd)

24115 MAYS, MARQUITA

MAYS, MARTEL

MCCOY, RANDALL

MCCOY, TAMMY J

MCNEAL, T

MEDRANO, RAQUEL

MENDOZA, ERIKA

MILBURN, JENN

MIRANDA, MARIA

MIRANDA, NAHARAI

MOOERS, MICHELLE

MORALES, IRMA

MORRIS, PRINCESS

NAVARRETE, SALVADOR

NNABIL, YOUSEFF

OLGUIN, JOAQUIN

OLIPHANT, KEITH

OPETAIA, ANGELICA

ORTIZ, MIRIAM

PALAFOX, ROQUE E

PANIAGUA, PEDRO A

PARKER, JEROME

PARRA, JOEL

PENA, ELENA

PENA, FRANK R

PENALOSA, NERISSA O

PEREZ, ARMANDO

PEREZ, BIANCA V

PEREZ, EDGAR

PERKINS, LEONNA

PHELIX, LAKEYA

PONCE, CAROLINA

PORRAS, HENRY D

PUENTE, EUGENIO QUEVEDO, JULIO C

QUEVEDO, UCEIO C

QUINTANA, BRENTON K

RADU, BECKY B

RAMIREZ, HECTOR

RAMOS, GISELA

RANDLE, CORY

RANDLE, SHARDA

RAYMUNDO, MARGARITA

RAZO, MARBELLA

RECINOS, GLADIS

RENDON, MARTHA

REYES, ALBERTO

REYES, MANUEL D

RICARDO, FAJARDO

RILEY, BRITTANY

RIOS, ABEL

**Target Street Source** Cross Street **EDR Digital Archive** 

#### (Cont'd) COTTONWOOD AVE 2017

24115 RIZO, DULCE

ROBINSON, BILLY

ROBINSON, PATRICIA A

RODRIGUEZ, ALEX

RODRIGUEZ, DAVID Q

RODRIGUEZ, EBELIN

RODRIGUEZ, JOSE

RODRIGUEZ, MARIO

ROMERO, ANTONIO

ROMERO, JESSENIA

SAAD, MANAL

SALAZAR, SALVADOR

SALEH, YOUSEF N

SANCHEZ, JOSE E

SANDOVAL, BLANCA H

SARINANA, FRANCES D

SCHALOW, DEREK

SHAHZAD, AMIR

SHUMAN, CATHERINE

SIMPSON, TRAVIS B

SJEM, DARLEEN

SMITH, JONATHAN

SOBERANES, ELIZABETH

SORIANO, OSWALDO

SOTO, SERGIO

TELLEZ, ANNA M

TERRELL, JAMEE

THABATA, AMANI

THABATAH, MOHMOUD H

TORRES, ENRIQUE

TRIANO, MAYTE

URROZ, MARIA C

VALDES, DYLAN G

VASQUEZ, ELIZABETH

VERA, ELISEO

VERGARA, CARLOS

VEYNA, NIZA

VILLANUEVA, SUSAN

VILLEGAS, CANDIS E

VILLEGAS, MARISELA

VIZCARRA, MELISSA

WASHINGTON, LATASHA

WEAVER, TONI

WESTCOTT, LISA

WHITAKER, JAMILLAH

WHITE, CARLA

WILLIAMS, LIZA

WILSON, FAITH

WILSON, SHAPRIE

WILSON, SYMONE

Target Street Cross Street Source

→ EDR Digital Archive

## COTTONWOOD AVE 2017 (Cont'd)

24115	ZAMALLOA, BORIS F
	ZAMBRARO, ANA
	ZERO, ARDWAN
24306	
24318	WALL, STEVEN A
24330	HERNANDEZ, MIGUEL A
24340	DAVIS, RONALD G
24352	VASQUEZ, OMAR
24364	OCHOA, DANIEL G
24376	VARGAS, VALENTIN M
24395	HERNANDEZ, ROSARIO
24421	•
24435	LEBLANC, BRENDA V
24451	,
24461	TERRY, JANECE L
24830	, -
24854	- , -
24858	
24862	RICHARDSON, BARBARA L
24894	
	RODRIGUEZ, ANDY
	GARCIA, ISMAEL I
25075	
25165	,
25652	GREEN, MARCUS
25654	_ ,
25658	,
25666	- ,
25696	,
25710	NICHOLS, LOUIE R
25746 25748	ORTEGA, PETER D
25746 25750	DAVIS, FRANKIE G THERRIEN, NORMA D
25752	ALEMAN, EDUARDO N
25754	•
25756	•
25758	ATLANTIS DISTRIBUTORS
20700	MILLER, TYSON
25901	BURGOS, MANOLO
25941	•
25947	
25961	
25991	PEREA, ANA A
26321	WHITAKER, MITCHELL B
26341	AGRAS, CONRADO O
26345	•
26401	
26421	•

## PERRIS BLVD 2017

12230	GARCIAS SUPPLEMENTS OF MORENO VALLE PALACIOS VICTOR LAW OFFICE
	UHURU DOLLS & FIGUERINES
12240	OREILLY AUTO PARTS
12252	COAST DENTAL
	TITLEMAX OF MORENO VALLEY CA 1
12254	PAPA JOHNS PIZZA
	SECRET GARDEN MANAGEMENT COMPANY
12256	ALBERTITAS MEXICAN FOOD
	HOLLYWOOD NAILS & SPA
.2202	PROGRESSIVE
12264	ANH THU QUACH DDS
1220-	HARRY KARMA DDS
	SPARKLE FAMILY DENTISTRY
12268	ALLSTATE
12270	SUBWAY
10071	TOOTY FROOTY MORENO VALLEY 1
	L A 2 MOVAL
_	WALGREENS
12276	
40000	MORENO SMOKE SHOP INC
12280	
12320	
	DOLLAR TREE
	PERRIS BURGERS
12350	BANK OF AMERICA
	BANK OF AMERICA FINANCIAL CENTER
12370	
12371	MCDONALDS
12400	24 HOUR EMERGENCY LOCKSMITH
	CARMINAS MEXICAN FOOD
	GARAGE DOOR REPAIR
	GARAGEDOOR REPAIR MORENO VALLEY
	VALERO
12605	LITTLE BAMBINOS PIZZA INC
12607	SEMI & NEW THRIFT STORE
12615	JUAN POLLO
12630	MARGIRITAS GRILL RESTAURANT & CATER
12656	A LIPSTICK BAIL BONDS
	A1 AIR DUCT CLEANING
	AA ACCIDENT ATTORNEYS PLC
	ABSOLUTE BAIL BONDS
	ACCELERATED APPRAISALS
	ACCIDENT LAWYERS PLC
	ACE WEED ABATEMENT INC
	ACR SERVICES
	ACTIVE DRILLING & PUMP SUPPLY
	AIR CONDITIONING BY AMERICAN INDEPEN
	ALADDIN BAIL BONDS
	AMERICAN LIBERTY BAIL BONDS
	VINITIONIA FIDENTI DAIL DOINDO

<u>Target Street</u> <u>Cross Street</u> <u>Source</u>
- ∠ EDR Digital Archive

PERRIS BLVD 2017 (Cont'd)

12656 ANTIMITE TERMITE & PEST CONTROL

AUTOZONE

**BEKINS** 

**BERGENER & ASSOCIATES** 

**BEST IMPRESSIONS** 

BEST TAX SERVICE

**BLUEBIRD PUBLISHING** 

**BROTHERS TOWING INC** 

**BUDGET TRUCK RENTAL** 

CALIFORNIA ATTORNEY GROUP

**CONSUMERS LAW GROUP ADS** 

CYNTHIAS HAIR CARE

DAILY BLOSSOM

DIG DUG UNDERGROUND INC

DR PLUMBER

**E & M CONSTRUCTION** 

**EXCEL STEAM CARPET & UPHOLSTERY CLEA** 

GERALD A SPALA ATTORNEY AT LAW

**GOTTA HAVIT PROP SHOP** 

GREAT DEAL INSURANCE SVS INC

H & P FIRE EQUIPMENT

**H&R BLOCK** 

HERBERT BAIL BONDS

HI FIDELITY PRODUCTIONS

HIGHLAND FAIRVIEW PROPERTIES

HOLDER PLUMBING

**HURST REAL ESTATE** 

KAMPF SCHIAVONE & ASSOCIATES APC

KENS LOCK & KEY

KWONS PAINTING INC

L & H PAINTING

LAW OFFICE OF WILLIAM

LOCK & KEY SERVICES INC

LOW COST OUTLET

LYNCH L O QUALITY WELLS & PUMPS INC

M & M REFRIGERATION & AIR CONDITIONI

MAGNOLIA HEATING & COOLING

MISSION HILLS MORTGAGE

MORENO VALLEY ENGINE

MORENO VALLEY TAXI

MOSS BROS BUICKGMC INC

NASEEM A ATTAR MD INC

NYMANS DRAPERIES PAT

ORDER WM VAN ATTORNEY

PREFERRED SERVICE HEATING

PREFERRED SERVICE HEATING & AC

PREFERRED SERVICES HEATING & AC

**QUALITY PLUMBING** 

R & R TILE

RANCHO PLUMBING

PERRIS BLVD 2017 (Cont'd)

12656 RENEWAL LIFE FELLOWSHIP

**ROSS FENCE** 

SAN BERNARDINO & RIVERSIDE COUNTIES

SAVE ON CARPET & TILE SERVICEMASTER CLEAN

**SERVPRO** 

SEVENTHDAY AVENTIST CHURCH

STANLEY PEST CONTROL STATE FARM INSURANCE

SUNGADA STUDIOS

THE BEE GUYS BEE REMOVAL

TIME WARNER CABLE

WASHINGTON MORTGAGE CORP

WESTERN CARPET CARE

WESTERN FIRE CO

WRIGHT SEPTIC TANK SERVICE

YU 1 PAINTING

12715 PARKER, CHERYL A

12725 ST CHRISTOPHER DENTISTRY

12729 AGUILAR, FERNANDO

12760 BELLOC, ISAAC

CHACON, FRANK

HARRIS, ANGELA B

KINDER, JEANEAL E

NGUYEN, ANDREW

POLANCO, JOSE A

SHALIKAR, FRESHTA

SHILELDS, ANTHONY C

SMITH, BRITTENY

12765 EPHRAIM, ROBERT F

SAAVEDRA, JUAN A

12773 DUNLAP, NADEL

12777 VALDEZ, RUTH A

12800 ALBA, YESENIA E

EBRAHIMI, EVAN R

LECARO, MARTHA A

MAYNEZ, SALVADOR D

MCDANIEL, MICHAEL

ROMERO, GRACIELA

STROBL, JIM G

TORRES, ROSIE V

12801 TURNER, SHEILA

12819 CARNES, STEPHANIE D

12830 FAUX, BRIAN R

GARCIA, JAQUELIN

SANCHEZ, ERVEY

TANKSLEY, ROBERT L

12860 BOYCE, VERNON

PERKINS, TERESA

POPE, DEBORAH B

PERRIS BLVD 2017 (Cont'd)

12860 STUART, RICHARD

TRAPP, BENNIE G

TRAPP, GENE

WITCKEN, MARY

12875 MINGUCHA, HECTOR

12900 CASTILLO, DAVID

DAVID CASTILLO DDS

INGE HARDY DDS

MAYNARD POPUE DDS MERVIN ELSTROM DDS

MOHAMED A HASSAN DDS MS

PAM STILSON DDS

RELIABLE ONTIME FREIGHT LLC

SUNNYMEAD DENTAL GROUP

12950 ALVARADO, JESSE P

BARLOW, BENNIE

CARPO, MODESTO

CAZARES, ELVA

CORRAL, J

DEAR, ELEANOR

ETHRIDGE, GLADYS M

HARRIS, M

LAM, TUAN T

MELAY, FRANCES

MIELE, MARK R

MILLER, KATHERINE M

MORA, JOAN S

MUSE, DORIS J

NAVA, ALICIA

OROZCO, JOSE

RODRIGUEZ, MARTHA A

SINGLETON, ANNRITA

SOTO, GUADALUPE

SPRAGLEY, LARRY

12970 VILLAGRAN, MARTHA

12980 ALLEN, GILBERT

APULU, ROSSLYN

BAINES, SHIRLEY

BEELES, MILO

BROWN, YVONNE C

BUENA, M

CARPINTER, IRESE

COKASH, CAROL

COOLEY, Z

FERNANDEZ, OLIVIA

FOSTER, JAMES

HEREDIA, EMILIA

MARTIN, RENELL

MELEIKA, GEORGETTE

MENDEZ, MIREYA Q

PERRIS BLVD 2017 (Cont'd)

12980 QUEA, ROSA

RESTREPO, VILMA RICKS, ROSALIND R SHIPP, RONALD L SMITH, ARTICE WALKER, JO A WARREN, EMMA WILLIAMS, CHERAL WILLIAMS, DOMINGO D

ZAMORANO, MARGARET
12981 50 STATE CAR TRANSPORTATION

ADT SECURITY SERVICES

ALTICORE REALTY BARAKAH MARKETING

BLUE VISION INVESTMENT LLC CARDSERVICE NEW ACCOUNTS E & E INCOME TAX SERVICE ELITE PROFESSIONAL CENTRE

FRED JEFFERSON MEMORIAL HOME FOR BOY

J & D INCOME TAX

MEDHANIT ALEM MEDICAL CLINIC

MORENO VALLEY COUNTY BAIL BONDS

PERRIS ISLE RODRIGUEZ

SERENITY PROPERTY MANAGEMENT

U S IMMIGRATION LAW OFFICE

13027 CARIB ENTERPRISE

FAITH CENTER CHRISTIAN BOOK & BIBLE

13057 POPULAR JEWELRY & LOAN

13117 A & A DISCOUNTS

ALS BUSINESS SERVICE COMPLETE PC SPECIALIST KIDS NUTRITIONAL CENTER RAQUELS JEWLERY & GIFTS STRONG ARM SECURITY

13121 ASHLEYS PARTY PALACE

FRANK S LIQUORS & MARKET

FRESH HELADOS

MARTHAS HAIR FASHION

13143 STEVENS, JOE

13157 URRUTIA, ROSY

13373 99 CENT ONLY STORES

ALL STAR PIZZA

CARNICERIA LAS GLORIAS

**ELEGANTIA INC** 

FAMILY DENTAL CARE FAMILY FISH MARKET GLOBAL REALTY

JAR INSURANCE SERVICES

LYDIAS HAIR DESIGNERS

PERRIS BLVD 2017 (Cont'd)

13373 MANILA RANCH
MIRIAMS BEAUTY SALON
OBY INTERNATIONAL
PARAGON TATTOO STUDIO
PETER PAUL FELICIANO DMD

RCA

RODRIGUEZ MATTRESS TAQUERIA 2 PORTRILLOS TIKAL INSURANCE SERVICES

TOOTY FROOTY MORENO VALLEY 2

**UNITED FURNITURE** 

**VALLEY DECORATORS & DESIGN** 

VALLEY LIQUOR & MARKET ZAPATAZ RESTAURANT

13473 DOLLAR GENERAL STORE

13608 NELLUM, ASHONDA

13816 SIC, RICARDO

13911 BAY ELEMENTARY SCHOOL

MORENO VALLEY UNIFIED SCHOOL DISTRIC

13945 KFC 13949 KFC

14055 AGUAYO INSURANCE SOLUTIONS

BOOST MOBILE CHECK N GO

**GASRDEN OF ROSESD** 

K & K NAIL SPA

LIDIAS HAIR DESIGNERS

14070 WSS

14090 3 COLORS JEWELERS

ASENCIO, M

**BUCKINGHAM PALACE STUDIOS** 

CIGARETTE PLUS LYDIA HAIR DESIGN

14175 ABLE STORAGE

#### **COTTONWOOD AVE 2014**

24115 ACOSTA, BEATRIZ

ADAMS, JASMIN

AGUILAR, FRANCISCO J

ALANIS, MANUEL M

ALBA, JESUS

ALVARADO, ALFONSO A

ARJONA, NATALI

ARLINE, VICTORIA S

ATTALLA, ELAMIR

BEANE, ARLAENA

BERROSPE, HENRY

BHATTI, AMNA

BLOW, MARTINE C

BLOW, SHARESE

BONILLA, JOSE R

BROWN, REGENIA L

BRUNSON, JASMINE

CALDERON, VANESSA

CANZATER, KENNETH

CARRASCO, CANDELARIA

CARRILLO, AMY

CASTELLANOS, HECTOR

CASTILLO, JOSE D

CHAFIN, MISON S

CHANG, YOUNA

CHAVEZ, CINDY

CHAVEZ, SILVIA

CHROMY, JENNIFER

CIANCIO, TONI A

CLAY, MARQUITA

CONTREAS, MARIA T

CORNELIO, ELIZABETH

CRUZ, PABLO R

CUANAL, MIGUEL J

DANNER, SANDRA K

DAVIS, CHERYL A

DELACRUZ, CIRILO

DELEON, M

DERRAGON, NICHOLAS

DIAZ, ALDHAIR

DICKERSON, GREGORY O

DRUMMOND, SHIQUINTA

ENRIQUEZ, KAREN

ESTRADA, MARIA A

FAKHREDDINE, AHMAD H

FALCON, JESSE C

FARHA, KHADIGAH

FELICIA, SPRINGER Y

FERNANDEZ, AMANDA

FERNANDEZ, ROBERTO

#### COTTONWOOD AVE 2014 (Cont'd)

24115 FLORES, GERARDO

FONTES, CARLA C

FORDHAM, LAQUITTA

FRIAS, MARIA

GAMA, MARIA C

GARCIA, YVONNE

GILL, ELLEN J

GINES, ZULMA

GOMEZ, LUZ

GONZALEZ, FERNANDO

GONZALEZ, JOSE

GORDAN, IAN

GORDON, WILLIAM

**GUTIERREZ, SUSANA** 

HABIL, NERMEEN

HARRIS, TOYA H

HARVEY, UNNETTE

HEACOCK PLACE APARTMENTS

HEREDIA, RICHARD

HERENDEZ, CARLOS

HERNANDEZ, LETICIA

ISMAIL, YUSEF H

JABARA, MONA A

JIMENEZ, IRENE

JULE, FRANK

KAPREAL, EVERETT

LARIS, PAULA H

LEAL, TIBERIO

LOFTON, AMBER J

LOPEZ, ESTRELLA

LOPEZ, SARA

LOPEZ, SULEM

MAHNKE, RAQUEL

MARTINEZ, MINDY

MASOOD, SAFA

MAYS, MARQUITA

MAYS, MARTEL

MEDINA, CHARISSE

MEJIA, JESTINA

MENDOZA, ERIKA

MEZA, KRISTY D

MIRANDA, MARIA

MORALES, IRMA

MORENO, MARIA

MURPHY, TERRI

NEGRETE, CINTHIA

NUNEZ, SELENE

OLIPHANT, KEITH

OLIVARES, MARIA D

OPETAIA, ANGELICA

#### COTTONWOOD AVE 2014 (Cont'd)

24115 ORTEGA, BLANCA C

ORTIZ, FRANCISCO

PANIAGUA, PEDRO A

PENA, ELENA

PEREZ, BIANCA V

PEREZ, EDGAR

PEREZ, JESSE S

PEREZ, QUIRINO

PERKINS, SHIRKETTA

PINEDA, ELMER

PORRAS, HENRY D

PUENTE, EUGENIO

QUESADA, REFUJIO

QUEVEDO, JULIO C

QUINTANA, BRENTON K

QUINTERO, MARISSA

RADU, BECKY B

REYES, MANUEL D

RIOS, ABEL

RIOS, BRENDA

RIZO, RAMIRO

ROBINSON, BILLY

ROBLES, NERI

RODRIGUEZ, DAVID Q

RODRIGUEZ, SAMANTHA

ROMERO, ANTONIO

SALAZAR, SALVADOR

SALEH, YOUSEF

SALGADO, DESIREE

SANCHEZ, RAMON

SANDOVAL, BLANCA H

SCHALOW, DEREK

SCORZA, AYANA

SCOTT, CAROL

SERRANO, TERESA

SMITH, PATRICIA

SOBERANES, ELIZABETH

SORIANO, OSWALDO

SPIVEY, TRACY L

SULT, ROBERT L

TAYLOR, JASMINE R

TERRELL, JAMEE

THABATAH, HANAN

VALENZUELA, CRESENCIO

VASQUEZ, ELIZABETH

VELASCO, EMELLY

VERDUSCO, MARIA

VIZCARRA, MELISSA

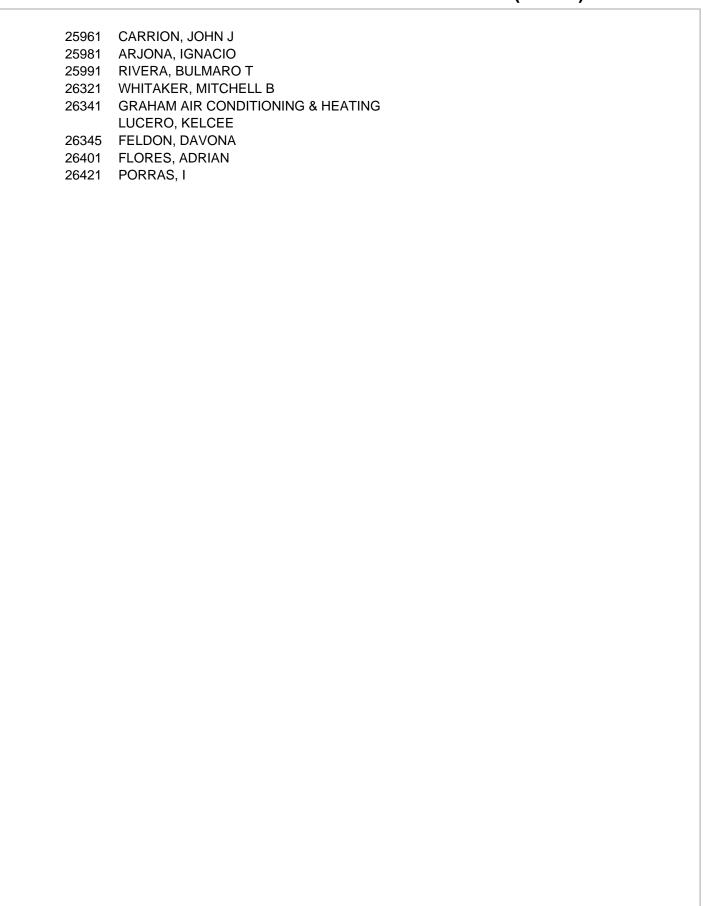
WHITAKER, JAMILLAH

WILLIAMS, LIZA

# COTTONWOOD AVE 2014 (Cont'd)

24115	WILLIAMS, TRACY
24113	ZAMALLOA, BORIS F
	ZAMBRANO, ANA
24250	SNYDER, LEON E
24280	VANGOEY, JASON M
24306	BOLANOS, VICTOR F
24318	WALL, STEVEN A
24330	HERNANDEZ, MIGUEL A
24340	OCCUPANT UNKNOWN,
24352	VASQUEZ, OMAR
24364	VARGAS, HERIBERTO D
24376	VARGAS, VALENTIN M
24381	OCCUPANT UNKNOWN,
24395	HICKS, ALEXIS
2.000	MCARTHUR, JAMES L
	PIERRE, CALVIN
24421	SALDANA, JUAN M
24435	HAYES, JACOB
24451	MASON, RICKY H
24461	TERRY, JANECE L
24830	TUCKER, TEREASA L
24850	TRAN, JONE
24854	PINTOR, SALVADOR
24858	HERNANDEZ, RUBEN
24862	ATILANO, ARACELI
	RICHARDSON, BARBARA
24894	REYES, ALBERTO
24904	BARRON, RODANIEL N
24916	VACA, GUSTAVO C
24926	ALAMO, RICARDO
24936	OCCUPANT UNKNOWN,
24960	PINEDA, GARCIA I
25165	COSTALES, F
	LATHROP, MIKE
25652	PONCE, ANA
25658	HEIM, FRANK J
25666	BENOIT, CHRISTIANA M
25696	HENDERSON, JOHN
25710	NICHOLS, LOUIE R
25746	ORTEGA, PETER D
25748	DAVIS, FRANKIE G
25750	THERRIEN, NORMA D
25752	ALEMAN, EDUARDO N
25754	BROWN, DEWAIN H
25756	GUTIERREZ, RAFAEL
25758	ATLANTIS DISTRIBUTORS
0=0::	MILLER, TYSON
25901	CUBRAL, LUIS
25941	WASS, PETER W
25947	WASS, LINDA

### COTTONWOOD AVE 2014 (Cont'd)



12230	HCR HOMES & LANDS
	NEW, CHRISTIAN
	PALACIOS VICTOR LAW OFFICE OF
	UHURU DOLLS & FIGUERINES
12240	OREILLY AUTO PARTS
12254	PAPA JOHNS PIZZA
12256	ALBERTITAS MEXICAN FOOD
12262	HOLLYWOOD NAILS & SPA
	PROGRESSIVE
12264	SPARKLE FAMILY DENTISTRY
12268	ALLSTATE
12270	SUBWAY SANDWICHES
	TOOTY FROOTY
12274	L A 2 MOVAL
12276	DIVINE FASHION OUTLET
	MORENO SMOKE SHOP INC
12280	SAVON DRUGS
12320	DDS DISCOUNTS
	DOLLAR TREE
12341	PERRIS BURGERS
12350	BANK OF AMERICA
12370	DESTINY HOME HEALTH
12371	MCDONALDS
12400	CARMINAS MEXICAN FOOD
	ULTRAMAR
12531	PROGRESSIVE
12600	SQUEAKY KLEAN SERVICE
12601	AUTOZONE
12605	LITTLE BAMBINOS PIZZA INC
12607	SEMI & NEW THRIFT STORE
12612	JACKSON, JAMIEN
12615	JUAN POLLO NUMBER 101
12630	MARGIRITAS GRILL RESTAURANT & CATER
12656	ACTION RESTORATION
	AMERICAN LIBERTY BAIL BONDS
	BROTHERS TOWING INC
	DIG DUG UNDERGROUND INC
	JEREMY GARZON STATE FARM INSURANCE
	LOCK & KEY SERVICES INC
	MISSION HILLS MORTGAGE
	MOSS BROS BUICKGMC INC
	OAKLEAF INFANT & CHILDCARE AGENCY
	PENSKE TRUCK RENTAL
	PREFERRED SERVICE HEATING & AC
	VAN ORDER WM ATTORNEY
12680	SCRUGGS, DAIJA
12715	CUNNIFF, CRAIG P
12725	ST CHRISTOPHER DENTISTRY
	AGUILAR, FERNANDO
12760	BEAN, JAMES L

PERRIS BLVD 2014 (Cont'd)

12760 CURRY, DIANA D GILES, KEITH G HARRIS, ANGELA M HUNG, STEPHEN W KINDER, JEANEAL E MANN, JAMES M RUMPH, MYRTLE F 12765 CORBIN, RONISHA EPHRAIM, ROBERT F SAAVEDRA, JUAN A 12773 DUNLAP, NADEL 12777 HOME GALLERY 12795 IZVERNARI, MARTHA 12800 BENTON, GLENN EBRAHIMI, EVAN R FOSTER, NICOLE A GOMSI, NOELLE N NUNEZ, AUSTREDERTA STROBL, JIM J TORRES, ROSIE V WALKER, DEIRDRE WHITE, AARON 12801 OCCUPANT UNKNOWN, TURNER, SHEILA 12819 KATRENICH, WILLIAM N 12830 COLE, DAVID DIAZ, ARLEEN M FAUX, FRANKLIN J GARCIA, VIRGINIA LEON, GINA TANKSLEY, ROBERT L 12833 OCCUPANT UNKNOWN, 12860 CHANG, NOAH **GUTIERREZ, CARLOS** MATUS, ARTURO E MILLER, PAUL L PERKINS, TERESA TRAPP, BENNIE G WILLIAMS, TONI R 12865 HURST, DOMONIC E 12875 MINGUCHA, HECTOR 12900 CASTILLO DAVID DDS **ELLSTROM MERVIN DDS** HARDY INGE DDS HARRISON KENNETH T DDS MS HASSAN MOHAMED A DDS MS **OXYFRESH WORLD WIDE** POGUE MAYNARD DDS

STILSON PAM DDS

SUNNYMEAD DENTAL GROUP

PERRIS BLVD 2014 (Cont'd)

12950 BARLOW, BENNIE

CASPER, REBECCA

DEAREVALO, MARGARITA S

GOODRICH, ROBERT

GRAY, ESTELLA

KHALIL, LATIF

LAM, TUAN T

MCMILLAN, C

MEDINA, DANIEL

MELAY, FRANCES

MILLER, BOBBIE

MORALES, ROSALIA

OROZCO, JOSE

RIVERA, JOSE

ROBERSON, JOE

SADIE, KERR

SILVA, DEAREVALO M

SIMMONS, JEAN F

SINGLETON, ANNRITA

SMITH, M

SOTO, GUADALUPE

TORRES, AIDA M

12960 ANDERSON, DORIS G

12970 ANDERSON, VERNELLE

CHAFIN, LLOYD

CHAPRON, CLEVELAND

CISNEROS, JUAN

CORDAZ, HIRMA

GASCA, RAFAEL

GOMEZ, ALBERTO

HENDERSON, WILDA

JAMES, CAROLYN

MOORE, ARLEANA A RUIZ, ROSA

SIMMONS, JAMES

SIMS, SHIRLEY

VALENCIA, JAIME O

VALENZUELA, ALICIA C

VILLAGRAN, MARTHA

12980 ALLEN, GILBERT

BEELES, MILO

BUENA, LEO

COKASH, CAROL

CONLEY, WINIFRED

EDDY, VIRGINIA

FERNANDEZ, OLIVIA

FLORES, ARMANDO

FOLKES, ANNIE

HERMOSILLO, MAGDLENA

HIMES, TANIYSHA

PERRIS BLVD 2014 (Cont'd)

12980 LEVIN, SHELDON LOPEZ, CRISTOBAL MELEIKA, GEORGETTE MILTON, BERTHA PASKINS, LEANDRA PIERCE, LAKISHA QUEA, ROSA RICKS, ROSALIND SERNA, R SHIPP, RONALD L SMITH, ARTICE STOKLEY, WENLIE WARREN, EMMA WILLIAMS, DOMINGO D WILLIAMS, JOHNNIE WINSTON, H 12981 **50 STATE CAR TRANSPORTATION** ALTICORE REALTY **DISCOUNT LEGAL SERVICES** E & E INCOME TAX SERVICE FARMERS INSURANCE GROUP FRED JEFFERSON MEMORIAL HOME FOR BOY INLAND EMPIRE TRANSPORT J & D INCOME TAX LEONHARD MARIA FARMERS INSURANCE MEDHANIT ALEM MEDICAL CLINIC REGIONAL SECURITY PATROL **RODRIGUEZ** SERENITY PROPERTY MANAGEMENT **USIMMIGRATION LAW OFFICE** 13027 CARIB ENTERPRISE FAITH CENTER CHRISTIAN BOOK & BIBLE 13117 A & A DISCOUNTS COMPLETE PC SPECIALISTS KIDS NUTRITIONAL CENTER RAQUELS JEWLERY & GIFTS SUN VALLEY REAL ESTATE VANCE, WARREN L ASHLEYS PARTY PALACE 13121 CASILLAS, NELIDA FRANK S LIQUORS & MARKET MARTHAS HAIR FASHION PERRIS INTERNET CAFE 13141 OCCUPANT UNKNOWN, 13143 ESCOBEDO, BEATRICE L 13151 GOLTRY, A 13153 OCCUPANT UNKNOWN,

13157

13161

13231

OCCUPANT UNKNOWN,

OCCUPANT UNKNOWN,

GOODYEAR

6305822.5 Page: A21

PERRIS BLVD 2014 (Cont'd)

13373 99 BARGIN MART

A CENTER FOR FAMILY DENTAL CARE

ALL STAR PIZZA

CARNICERIA LAS GLORIAS

**CLINICA MEDICA PARA TODOS** 

**FAMILY DENTAL CARE** 

**FAMILY FISH MARKET** 

FELICIANO PETER PAUL DMD

FORMOSA RENTALS LLC

**GLOBAL REALTY** 

JAR INSURANCE SERVICES

LYDIAS HAIR DESIGNERS

MANILA RANCH

MIRIAMS BEAUTY SALON

**OBY INTERNATIONAL** 

PARAGON TATTOO STUDIO

**RODRIGUEZ MATTRESS** 

**TECHTREND INC** 

TIKAL INSURANCE SERVICES

TOOTY FROOTY

**VALLEY DECORATORS & DESIGN** 

VALLEY LIQUOR & MARKET

ZAPATAZ RESTAURANT

13473 DOLLAR GENERAL STORE

13608 BANDA, MAURICIO

13620 CASTILLO, ELI

13816 SIC, RICARDO

13836 OROSZO, JOSE

13911 BAY ELEMENTARY

MORENO VALLEY UNIFIED SCHOOL DISTRIC

13945 KFC MORENO VALLEY

14055 AGUAYO INSURANCE SOLUTIONS

GARDEN OF ROSES

GASRDEN OF ROSESD

LIDIAS HAIR DESIGNERS

LOS AMAYA ELECTRONICA Y

LOS AMAYA ELECTRONICA Y DISCOT

14070 WSS56

14090 3 COLORS JEWELERS

CIGARETTE PLUS

14175 ABLE STORAGE

**BUDGET TRUCK RENTAL** 

#### **COTTONWOOD AVE 2010**

24115 ADAMS, RICHARD

AGUILAR, ADALINA

ALANIS, MANUEL M

ALBA, JESUS

ALHYATI, HUSSEIN S

ALVAREZ, MONICA

AMADOR, G

AVILA-GUERRERO, HUGO A

BARKER, TIFFANI

BLANCA, ANTONIA

BLOW, SHARESE

BOJORQUEZ, JOSEFINA

CARR, RICHARD R

CASH, LANIESHA J

CASTILLO, VERENICE

CHROMY, JENNIFER

CIANCIO, TONI A

CORONA, VANESSA

CRUZ, PABLO R

CUANAL, MIGUEL J

DAVIS, JEANETTE S

DAVIS, TANICE

DESPARD, MARIA

DIAZ, JORGE A

DIAZPARRA, JOEL

DICKERSON, GREGORY O

DRAYTON, LASHUNDRA

ESCALERA, MARIA I

FALCON, JESSE C

FLORES, CHARLES

GARCIA, ANGIE S

GARDUNO, CARMEN

GRIMES, LATRICE L

HARVEY, UNNETTE

HEACOCK PLACE APARTMENTS

HERENDEZ, CARLOS

HUSSEIN, MOHAMED

ISMAIL, YUSEF H

JONES, CANDICE M

JULE, FRANK

KIM, YOUNMI

LEON, EDITH T

LOMELI, DAISY

LOPEZ, ESTRELLA

MARTIN, PAUL L

MARTINEZ, ALFONSO A

MAYNEZ, ELIZABETH

MCBRIDE, NICOLE

MCCOY, TAMMY J

MCMARTIN, SARAH

#### COTTONWOOD AVE 2010 (Cont'd)

24115 MEDRANO, RAMONA

MEJIA, IRENE

MENDOZA, LORENA

MEZA, KRISTY D

MIRAMONTES, BERENICE

MIRANDER, ABEL

MOORE, TARINO

MORALES, LEANNA

MORALESRODRIGUEZ, ADRIANA

MORENO, MARIA

MUNOZ, KRISTINA

NEGRETE, MELISSA

NIETO, NACANI L

NUNEZ, BERTHA

OLIVARES, MARIA D

ORTIZ, FERNANDO

PACHECO, SOCORRO

PENA, MAGDALENA

PEREZ, MORENO A

PINEDA, ELMER

POPEJOY, LYNN

QUEVEDO, LUIS C

QUEZADA, CRISTINA

QUINTANA, DARLENE

RACHAL, JANAE M

RANGEL, TOMASA

ROBINSON, BILLY

RODRIGUEZ, ALEX

RODRIGUEZ, DAVID

ROJAS, KIARA

ROMERO, ANTONIO

RUVAKABA, LAURA

SALAZAR, SALVADOR

SALGADO, DESIREE

SANCHEZ, ERIKA

SANDOVAL, JORGE

SPIVEY, TRACY L

SUTTER, KIMBERLY L

VASQUEZ, ISAI

VEGA, ALEXA

VENEGAS, SERGIO

VERA, BLANCA A

VERDUSCO, MARIA

VIZCARRA, MELISSA

YOUNGE, CORONDA

ZAMALLOA, BORIS F

ZAMBADA, ISMAEL

ZAMORA, ROSEMARY

24250 SNYDER, MICHAEL L

24280 OCCUPANT UNKNOWN,

# COTTONWOOD AVE 2010 (Cont'd)

24306	YANN, CHANBURI
24318	WALL, STEVEN A
24330	OCCUPANT UNKNOWN,
24340	DAVIS, RONALD G
24352	SILVA, MARIA
24376	MENDEZ, VALENTIN M
24370	OCCUPANT UNKNOWN,
	·
24395	MCARTHUR, JAMES L
24421	NEWTON, JEFFERY P
24435	LEBLANC, BRENDA V
24451	MASON, RICKY H
24461	OCCUPANT UNKNOWN,
24830	LOPEZ, TOMAS B
24850	SHEN, CAROLINE
24854	PINTOR, SALVADOR
24858	HERNANDEZ, SILVI
24862	RICHARDSON, BARBARA
24894	OCCUPANT UNKNOWN,
24904	BARRON, RODANIEL N
24916	VACA, GUSTAVO C
24926	OCHOA, MANUEL
24930	FLESNER, DAVID H
24936 24960	VILLANUEVA, ANTHONY
24966 25165	FLORES, RODOLFO LATHROP, RON
23103	LE, VICK K
	LEKATHY, SUONG
25654	EVANS, TINA
25658	HEIM, FRANK J
25696	DIETEREN, JEANNE E
25710	NICHOLS, LOUIE R
25746	ORTEGA, PETER D
25748	DAVIS, FRANKIE G
25750	THERRIEN, NORMA D
25752	ALEMAN, EDUARDO N
25754	BROWNIE ELECTRIC
_0.0.	VELASQUEZ, M
25756	GUTIERREZ, RAFAEL
25758	ATLANTIS DISTRIBUTORS
	MILLER, GARY L
25901	STIGER, REGINALD A
25941	WASS, PETER W
25947	RIVERA, PEDRO
25961	CARRION, JOHN J
25981	DIAZ, JULIE
25991	CISNEROS, GUADALUPE
26321	WHITAKER, MITCHELL B
26341	VEGA, JESUS
26401	FLORES, ADRIAN
26421	OCCUPANT UNKNOWN,

40000	FIDOT FINANCIAL OVO
	FIRST FINANCIAL SVC
	KRAGEN AUTO PARTS
12252	GAME CRAZY
400=4	HOLLYWOOD VIDEO
	PAPA JOHNS PIZZA
12256	
12262	
12264	
	SPARKLE FAMILY DENTISTRY
	MICHAEL DOUGHNUT SHOP
	AAA CASH ADVANCE
12274	
	WEBSTERS AVON BEAUTY CTR
	WALGREENS
12276	REALTY BENEFIT
	SMOKE PLUS
12278	
	CVS PHARMACY
12320	2202.00000
	DOLLAR TREE
	PERRIS BURGERS
	SELECTREMEDY 74
12370	PARK PLACE REALTY
12371	
12380	MERCER, HERBERT A
12400	CARMINAS MEXICAN FOOD
	ULTRAMAR
12531	7ELEVEN
12601	
12605	
12607	
12612	JACKSON, JAMIEN
12615	JUAN POLLO
12630	MARGARITAS GRILL & RESTAURANT
12656	FLORES BAIL BONDS
	LOCK & KEY SVC INC
	MISSION HILLS MORTGAGE BANKERS
	MORENO GENERAL SVC
	PREFERRED SERVICE HEATING & AC
	SHERWINWILLIAMS
	VONS
	WILLIAM R VANORDER LAW OFFICE
12680	SCRUGGS, DAIJA
12715	CUNNIFF, CRAIG P
12725	ST CHRISTOPHER DENTISTRY
12729	PASCUAL, MARCOS
12760	AGUILAR, JAIME B
	EBRAHIMI, EVAN
	GILES, KEITH G
	HUNG, STEPHEN W

(Cont'd) 2010

12760 KINDER, JEANEAL E NAVARRO, RAINER C RUMPH, MYRTLE F VASQUEZ, ADRIANA 12765 AMBRIS, ESMERALDA NICHOLS, MARY SAAVEDRA, JUAN A SALINAS, OLEGARIA 12773 SALVATORE, MICHAEL A 12775 BIRT, BRANDON 12777 MUNIZ, VICTORIA 12795 IZVERNARI, MARTHA 12800 BENTON, MARK A EBRAHIMI, EVAN R HERNANDEZ, MARIO JENKINS, ROBERT E NUNEZ, AUSTREDERTA SANIGA, DENISE A STROBL, JIM J TORRES, H 12801 OCCUPANT UNKNOWN, PHOUTHIRATH, SUBANH 12819 OCCUPANT UNKNOWN, 12830 DIAZ, ARLEEN M FAUX, BRIAN H MANSELL, PASCAL D MATZNER, MARK E PEREZ, OMAR RUIZ, RAFAEL O TRUEHEART, SHELA VILLAGRANA, MARTHA ZUNIGA, JUANA 12833 OCCUPANT UNKNOWN, 12860 BROWN, BARBARA J BRYANT, KEVIN D CHANDLER, KRISHNA CONTRERAS, BENJAMIN M DUARTE, MARIO M LOPEZ, FRANCISCA I MEADOR, MARY K SCOTT, DARREN T STELTON, MARIA C STEUART, RICHARD 12875 CAHOE, THOMAS B 12891 INLAND TOWER REAL ESTATE 12900 HARRISON KENNETH T DDS HASSAN MOHAMED DDS HASSAN, MOHAMED SUNNYMEAD DENTAL GROUP BRADFORD, DOROTHY 12950

PERRIS BLVD 2010 (Cont'd)

12950 CORRAL, MARIA

DENNIS, R

GOODRICH, ROBERT

GRIM, JOYCE

GUTIERREZ, MARIA

HAMILTON, D

JIMENEZ, ANA R

LOPEZ, ISABEL

MILLER, BOBBIE

MORELOS, EVA

MUSE, DORIS J

MUYA, ERLINDA

OROZCO, RAUL

OVERTON, DOROTHY J

RODRIGUEZ, MARTHA

ROMINGTON, HOWARD

SADIE, KERR

SALAS, MARIA

SINGLETON, ANNRITA

TORRES, AIDA M

VARGAS, JUAN

12960 ANDERSON, DURWOOD G

12970 VALENZUELA, ALICIA C

12980 EUBANKS, SUE

12981 ACAPULCO TRAVEL

ACOSTA INSURANCE

CARDSERVICE INTERNATIONAL INC

CARDSERVICE NEW ACCOUNTS

CONTRACTORS STATE LICENSE BRD

DESTINY HOME HEALTH AGENCY

E & E INCOME TAX SVC

FIRST PREMIER FUNDING

FRED JEFFERSON MEMORIAL FOSTER

INLAND EMPIRE ACCIDENTINJURY

MARIA LEONHARD INSURANCE

RIVERSIDE LIFE SVC

SAFETY PRO

SIMPLY MARVELOUS

13027 CARIB ENTERPRISE

FAITH CENTER CHRISTIAN BOOK

FAITH SOUTHERN BAPTIST CHURCH

HIGHER PRAISE CHURCH OF GOD

13057 POPULAR JEWELRY & LOAN

13117 COMPLETE PC SPECIALISTS

**CREATIVE NAILS** 

KIDS NUTRITIONAL CTR

M & M HAIR SALON

OCHOAS INCOME TAX SVC

PEDROS TACO SHOP

**RAQUELS JEWELRY & GIFTS** 

2010

(Cont'd)

13117	SUN VALLEY REAL ESTATE
_	
13121	
	FRANKS LIQUORS
	GARCIA, NAVARRO J
	MARTHAS HAIR FASHION
	NAVARRO, JAVIER G
	NOVEGA INSURANCE
	PANADERIA GUADALAJARA
13141	GUILLEN, AURORA L
13153	MENDEZ, MARIA D
13157	OCCUPANT UNKNOWN,
13231	JUST TIRES
	CIRCLE K
	2FAST 2AIRPPORT
13373	
	ALL STAR PIZZA
	CARNICERIA LAS GLORIAS MARKET
	CLINICA MEDICA PARA TODOS
	DANIEL, NUTRITION
	EXOTIC TROPICAL FISHTHE WORLD
	FAMILY DENTAL CARE
	FAMILY FISH MARKET
	FASHIONISTA BOULEVARD
	GLOBAL REALTY
	LOS PICANTES RESTAURANT
	LYDIAS HAIR DESIGNERS
	MANILLA RANCH
	MIRIAMS BEAUTY SALON
	OBY INTL
	PARAGON TATTOO STUDIO
	QUEENS PROFESSIONAL HAIR
	SANCHEZ FLOWER SHOP
	STEVEN & SON MATTRESS
	TIKAL INSURANCE SVC
	UNITED FURNITURE
	VALLEY DECORATORS & DESIGN
	VALLEY LIQUOR & MARKET
13608	LLAMAS, ERNESTINA
13620	FLEPES, EDID
	OCCUPANT UNKNOWN,
	LUKE, TISHA R
	BAY ELEMENTARY SCHOOL
10011	MORENO VALLEY UNIFIED SCH DIST
40045	
	KFC
14055	AGREDANO REYNOSO INSURANCE INC
	ARIS INSURANCE SVC
	CHECK N GO
	LIDIAS HAIR DESIGNERS
	RAMIREZ, YESENIA
14175	ABLE STORAGE
	BUDGET TRUCK RENTAL
	DODGET TROOK RENTAL

#### **COTTONWOOD AVE 2005**

24115 ALANIS, MANUEL

ALBA, JESUS

AYALA, MARTHA

BECERRA, FERNANDO

BEMMERLY, RACHEL T

BONILLA, GABRIEL

CHAVEZ, JACQUELINE S

CHERNIN, NICHOLE L

COTTONWOOD PLACE APARTMENTS

CROWDER, AMANI

CRUZ, PABLO R

DAVIS, CHERYL A

DAVIS, JEANETTE S

DELARIVA, IRMA

DELROSARIO, RUDY S

FALCON, JESSE C

FERNANDEZ, VICTOR

FRANCO, OSCAR

FRIAS, ARMANDO M

GABRIEL, EDITA T

HARRIS, TOYA L

HUDSON, YVONNE

JANG WON LEE JANITOR SERVICE

LARKIN, CHRISTINE

LASTER, JAMES

LEE, CHONG W

LOPEZ, ALLYSON P

MARTIN, BRANDA

MARTINEZ, CLAUDIA

MEZA, KRISTY D

NIETO, NACANI L

OROZCO, IMELDA M

PALAFOX, FIDEL

PERFECT TOUCH CLEANING CO

PORTER, JILL E

ROBERTSON, SHARON S

ROBINSON, ADRIANA M

ROSALES, ANGEL L

RUVALCABA, LAURA

STINSON, GERALD

SUMERLIN, GAYLYNN A

TORRES, JUDITH

24250 SNYDER, LEON E

24280 LARSON, ERIC

24306 PEREZ, JOSE L

24318 WALL, STEVEN A

24330 HERNANDEZ, MIGUEL A

24340 DAVIS, RONALD G

24364 OCHOA, DANIEL

24376 MENDEZ, VALENTIN

## COTTONWOOD AVE 2005 (Cont'd)

24381	LINDSEY, JAMES R
24395	MCARTHUR, JAMES L
24421	NEWTON, JEFFERY P
24435	LEBLANC, BRENDA V
24451	MASON, RICKY H
24461	OCCUPANT UNKNOWN,
24830	TUCKER, TEREASA
24850	SHEN, CAROLINE
24854	PINTOR, SALVADOR
24858	EDWARDS, JEREMY C
24862	
	RICO, DAVID
24894	
24916	GARCIA, RICHARD
24926	STUMP, JAMES
24930	FLESNER, DAVID H
24936	PEREZ, MARIA
24960	OCCUPANT UNKNOWN,
25165	LATHROP, RON
25632	MACIEL, SERENCA
25652	RUSH, RICK
25654	PRECIADO, SONYA
25658	,
25666	OCCUPANT UNKNOWN,
25696	GREGORY, SYLVIA A
25710	NICHOLS, LOUIE R
25746	ORTEGA, PETER D
25748	DAVIS, FRANKIE G
25750	THERRIEN, NORMA D
25752	ALEMAN HANDYMAN SERVICES
	ALEMAN, EDUARDO I
25754	
25756	ROMERO, SUSAN
25758	ATLANTIS DISTRIBUTORS
05004	MILLER, GARY L
25901	MORENO, MANUEL
25941	OCCUPANT UNKNOWN,
25947	OCCUPANT UNKNOWN,
25961	BIG JOHNS TRUCKIN
25004	MATHNEY, GARY L
25981	ALGUIRE, NANCY A CISNEROS, GUADALUPE
25991 26321	WHITAKER, MITCHELL B
26341	HOLT, RICHARD E
26341	MORELAND, KAREN J
26345	PORRAS, INGRID M
2042 I	FUNKAS, INGKID IVI

#### **EDR** Digital Archive

### PERRIS BLVD 2005

12240	KRAGEN AUTO PARTS
12240	
12252	
	BANTA KAMAY SANDATA SELF DEFENSE ART
12264	G. 7 II II I I I I I I I I I I I I I I I
	AAA CASH ADVANCE
12274	LA 2 MO VAL
	TUTTI FROOTY
12275	WALGREEN DRUG STORES
	WALGREENS PHARMACY
_	AMERICAN CLEANERS
12280	
	SAV ON PHARMACY # 9610
	PERRIS BURGERS
12350	BANK OF AMERICA
	BANKAMERICA NA
12370	COUNTRYWIDE HOME LOANS INC
	MORENO ACUPRESSURE
	PARK PLACE REALTY GMAC
	ROBINSON ANITA REALTOR
12380	MERCER, HERBERT A
12400	
12531	
12601	AUTOZONE
	TERESAS CRAFTS & GIFT SHOP
12607	
	NORTHSTAR IMPEX CORP
12612	·
12615	
12656	
	RIZIO & NELSON
12715	,
12725	
	SAINT CHRISTOPHER DENTISTRY
12729	•
12760	•
	HALLUMS, THEO
	JOHNSON, DIANA A
	KERN, CHARLES R
	KINDER, JEANEAL E
	MARSHALL, REBA
	QUINTERO, JAZMIN
	RUMPH, MYRTLE F
	WANG, QIAN
12765	NICHOLS, MARY
12773	,
12775	,
12777	•
12800	BENTON, MARK A
	CAVAZOS ARTHUR

PERRIS BLVD 2005 (Cont'd)

12800 DELEON, TIFFANY N DEUS, THOMAS GOLYER, JENNIFER HOWARD, SHERRELLE MALAVE, OMAR F SANIGA, DENISE A TORRES, H 12801 PHOUTHIRATH, SUBANH 12819 OCCUPANT UNKNOWN, 12830 ARMENDARIZ, JESUS E CLAYTON, DARLENE FAUX, BRIAN H FURBUSH, WILLIAM GWATNEY, LOLA HLAVACIK, LYNDA HOPPER, EARL W MANSELL, PASCAL PONDER, RHODA RAMIN, FRAUKE E ROTHWELL, DANIEL A SCOOTER KING INC 12833 OCCUPANT UNKNOWN. 12860 BROWN, BARBARA J DUARTE, MARIO I IHLE, ELDEAN H LAKEY, DANIEL N LUCK, GERALDINE OLISENE FAUATEAS TREE N CNCRT OLISENE FAUATEAS TREE N CONCRETE STELTON, MARIA C TORREZ, ELVIA TRAPP, BENNIE G 12891 **NEW EMPIRE HOME LAONS** 12900 CASTILLO DAVID DDS SUNNYMEAD DENTAL GROUP 12981 **BAJA BUSINESS SERVICES** CREATIVE SURFACE FLOOR COVERING DESTINY HOME HEALTH AGENCY EAGLE ONE MORTGAGE GROUP CORP FRED JEFFERSON MEMORIAL HOMES **GROUPING CENTER THE** INLAND TOWER REAL ESTATE INS FORMS PREPARATION SERVICE LANDMARK MEDICAL SERVICES LEONHARD MARIA INSURANCE LOVING OPTIONS MERCHANT SERVICES DIVISION MERCHANTS SERVICES INC

> MORENO ESCROW INC QWEST MEDICAL

> > 6305822.5 Page: A33

2005

(Cont'd)

40007	AAA MEDICAL OUDDLY OFNITED
13027	AAA MEDICAL SUPPLY CENTER
	CARIB REALTY OF MORENO VALLEY COLLEGE BAPTIST CHURCH OF ARTESIA CO
	GREATER FAITH CHRISTIAN FELLOWSHIP
12117	ADELPHI NURSING AGENCY
13117	CASA CENTURY ON EDUARDO CARRIZO
	COMPLETE PC SPECIALIST
	FLOORING ZONE
	LAZER COMMUNICATIONS
	M & M HAIR SALON
	SELL N SAVE REALTY & FINANCIAL SERVI
	SUN VALLEY REAL ESTATE
13121	NOVEDADES NAYARIT
	PANADERIA PAN DE VIDA
	WUZ UP WITH THE PARTY
13141	FERNANDO, ELENA
13157	MELGAR, BARBARA
13161	BIG MAR ENTERPRISES
13231	JUST TIRES
13371	VALLEY LIQUOR & DELI
13373	
	A COMING OF AGE FOSTER FAMILY AGENCY
	ALL STAR PIZZA
	BOTANICA GUADALUPE PALM RDNG
	BOTANICALS GUADALUPE PALM READING
	CLINICA MEDICAL PARA TODOS
	DYE VERSITY HAIR SALON
	EL MEZQUITE MEXICAN RESTAURANT ESTATE SALES WAREHO
	FAMILY DENTAL CARE
	FELICIANO PETER PAUL DMD
	GLOBAL REALTY
	LIBERTY MEDICAL SUPPLY
	MANILA RANCH
	MICAMA HOME FASHIONS
	NEW JUDAH CHRISTIAN FELLOWSHIP
	RED ANCHOR FISH MARKET
	SUPER V 4
	TECHTREND INC
	UNITED FURNITURE
	VALLEY LIQUOR
	VALLEY MART
13608	BELTRAN, JORGE L
13620	,
13816	JUAREZ, DIANA
	LUKE, LATISHA R
	MORENO VALLEY COMMUNITY LEARNING CEN
	KENTUCKY FRIED CHICKEN
14175	ABLE STORAGE

#### **COTTONWOOD AVE 2000**

24115 AGUILAR, ISABEL

AIONO, LITIC

AMOROCHO, ARTURO J

BENITEZ, ROSA M

CASTELLANOS, LUIS H

CASTRO, K

DALTON, YVONNE

DANNEWITZ, CHERYL A

DARBY, WILLIE

DAVIS, CHERYL

DELOACH, PERNELL

ESCOBAR, ADELA M

ESTRELLA, C M

FERNANDEZ, E

FLORES, JAZMIN

FRAZER, KEITH

FRIAS, MARIA

FRYE, SCOTT J

GRAY, NIKIA

HARDIN, TAMRA

HORN, RACHEL

IRIARTE, GERARDO

JACKSON, MICHAEL

JANUARY, YOLANDA

JOHNSON, ANTHONY

LOPEZ, LUIS H

MATTHEWS, SHAWNA

MELGOZA, MARIA L

MONTES, M

MORENO, AMPARO

OWENS, T

PALAFOX, FIDEL

PALMER, K D

PENA, LETICIA S

PEREZ, MICAELA

PERRY, ALVIN C

PUENTES, EILEEN

RANKIN, KYLE S

ROMERO, MANUEL G

SARINANA, FRANCES D

STINSON, G

TOVAR, AZENATH

24250 SNYDER, LEON E

24280 MORENO, F

24306 PALOS, RAUL M

24318 WALL, STEVEN A

24330 OCCUPANT UNKNOWN,

24364 CASTANEDA, TERESA

24376 MENDEZ, VALENTI

24381 LINDSEY, JAMES R

## COTTONWOOD AVE 2000 (Cont'd)

24395	FARIAS, JANETTE E
24415	SOUKSANTI, RISS
24421	OCCUPANT UNKNOWN,
24435	LEBLANC, BRENDA V
24451	BARNETT, ROBERT E
24830	TUCKER, MICHAEL
24850	SHEN, C
24854	TEMORES, JOSE
24862	OCCUPANT UNKNOWN,
24916	GRCIA, RICHARD
24926	MERCADO, PAULA
24930	UY, SAY
25165	LATHROP, RON
	MCCALLUM, MARY
25652	STEVENSON, JEAN
25658	OCCUPANT UNKNOWN,
25666	BENOIT, ALLEN W
25696	OCCUPANT UNKNOWN,
25710	NICHOLS, LOUIE R
25746	ORTEGA, PETER D
25752	ALEMAN, EDUARDO
25754	BROWN, DEWAIN H
25758	ATLANTIS DISTRIBUTORS
	MILLER, GARY
25961	MATHNEY, GARY
25981	ALGUIRE, NANCY A
25991	LINDSEY, K
26321	WHITAKER, M
26341	GREEN, NANCY
	HOLT, RICHARD
26345	OCCUPANT UNKNOWN,
26401	CEASER, J J
26421	ALLEN, JOSEPH K

6305822.5 Page: A36

12252	HOLLYWOOD VIDEO
12232	OCCUPANT UNKNOWN,
12258	BANTA KAMAY SANDATA SYSTEM SELF DEFENSE ARTS
	HOLLYWOOD HAIR & NAILS
	KARNA HARRY DDS
	TEACHERS PET EDUCATIONAL SUPPLIES
	L A 2 MO VAL
	SAV ON DRUGS MORENO VALLEY
	SUPER TERIYAKI BOWL
12362	JENNY CRAIG WEIGHT LOSS CENTRES MORENO VALLEY
12370	BETTER HOMES & GARDENS PARK PLACE REALTY
	PARK PLACE REALTY BETTER HOMES & GARDENS
12371	MCDONALDS RESTAURANTS
12400	GAS 4 LESS
12531	7 ELEVEN FOOD STORES
12601	CHIEF AUTO PARTS
12605	SAVER CUTS
	LEWIS CLEANERS
	LITTLE CAESARS PIZZA
	BISHOPS CARPET & UPHOLSTERY CLEANING & EMERGENCY WATER RES
	LANHAM, CHERYL
	CALUBAD, NANDI
12760	DEMEULLE, JAMES
	ELLINGSEN, ROBERT A
	GILES, KEITH
	GOLDEN, L W
	HUNG, STEPHEN W KERN, CHARLES
	KINDER, JEANEAL
	QUINTERO, STEVE
	TAITT, HAZEL D
12765	LETT, HARRY
	OCCUPANT UNKNOWN,
12777	OCCUPANT UNKNOWN,
12800	ANGELO, ROBERT D
	BOWER, CHARLES A
	DELEON, VANESSA A
	EDWARDS, P
	HOWARD, S
	LAYDEN, NORMA
	SISSON, LOWELL
	STORCH, WILLIAM S
	WHITNEY, MICHAEL J
12801	OCCUPANT UNKNOWN,
12819	CARNES, ROBERT D
12830	LANGELIER, TERESA
	LAROE, CHERICE P
	OVERMAN, MATSUKO
	POOLE, CHERICE
	TURNER, ALISA

(Cont'd)

12830 WIEBE, BARRY 12833 OCCUPANT UNKNOWN, 12860 BROWN, BARBARA J IHLE, ELDEAN H OLIVER, ROBERT PHILLIPS, EXA L STELTON, MARIA C TRAPP, BENNIE G 12865 SPARKS, E D 12900 HARDY INGE DDS KUNIHIRA DANL M DDS 12981 BEAMANS RADIOGRAPHIC LABORATORY CALIFORNIA STAT OF CONTRACTORS STAT LICENSE BD MORENO ESCROW SMILE & LEARN AT LOW COST TRAFFIC SCHOOL 13027 CALIFORNIA STATE OF ASSEMBLY **FAITH BAPTIST CHURCH** FAITH SOUTHERN BAPTIST CHURCH GRANLUND BRETT ASSEMBLYMAN 65TH DISTRICT MCCOY ENGINEERING 13057 **ABORTION SERVICES** 13117 COMONT EVICTION SERVICE CREATIVE NAILS HARDY LARRY SUPER TACO TRAVIS & TRAVIS ATTORNEYS AT LAW VALLEY HEIGHTS MORTGAGE 13121 BESSIES BEST **NEW LIFE CHRUCH** 13141 RUNDELL, BRANDI 13143 WADE, CONNERY M 13161 BIG MAR ENTERPRISES 13231 WINSTON TIRE COMPANY 13261 CIRCLE K FOOD STORES 13373 99 CENTS BARGAIN MART A & S FAMILY PAGING A CENTER FOR FAMILY DENTAL CARE ALL STAR PIZZA CHECKS CASHED MONEY ORDERS EAGLES DEBBIE DS INSPIRATIONAL AFRO AMERICAN GIFTS VIDEOS MUSIC B **EAGLES CHECK CASHING EL MEZQUITE MARISCOS & TACOS FAMILY DENTAL CARE** FOOD STAMP ISSUING CENTER FORD THOMAS DR MANILA RANCH MATEO CARPET MORENO VALLEY CHECK CASHING PROFESSIONAL WEIGHT LOSS CLINIC **QUALITY STATIONERS** 

PERRIS BLVD 2000 (Cont'd)

13373	RAMIREZ ANGEL
	RED ANCHOR FISH MARKET
	SUPER V 4
	TALBERT MEDICAL GROUP
	VALLEY PAIN MANAGEMENT MEDICAL CLINIC INCORPORATED
13473	BARGAIN FAIR
	SUPERIOR THRIFT
13620	NAVARRO, RAMIRO
13816	OCCUPANT UNKNOWN,
13911	MORENO VALLEY UNIFIED SCHOOL DISTRICT
13949	KENTUCKY FRIED CHICKEN

### **COTTONWOOD AVE 1995**

	001101
24280	ORTIZ, ARMANDO
24306	OCCUPANT UNKNOWNN
24318	WALL, STEVE
24330	OCCUPANT UNKNOWNN
24340	OCCUPANT UNKNOWNN
24352	VENTURI, RUTH
24364	FAULKNER, SHAUN
24376	
24381	LINDSEY, JAMES R
24395	MCARTHUR, AVY
	RANGEL, M
24421	MORALES, JOHNNY D
24435	
24461	•
24830	
24850	•
	GOMEZ, JOSE J
24854	
24858	MERDITH, LINDA
24862	,
24894	= ,
24974	
25165	LATHROP, RON
	MCCALLUM, MARY
25652	STEVENSON, JEAN
25658	HEIM, OTTOMAR
25666	HANSEN, REBECCA
25696	OCCUPANT UNKNOWNN
25710	OCCUPANT UNKNOWNN
25746	ORTEGA, PETER D
25750	THERRIEN, JOSEPH
25752	OCCUPANT UNKNOWNN
25754	BROWN, HANK
25756	GARCIA, ADRIANA
25758	ATLANTIS DISTRIBUTOR
25901	OCHOA, LARRY
25941	OCCUPANT UNKNOWNN
25947	WASS, ROBERT
25961	MATHNEY, GARY
26285	ARIAS, F
	ROBERT JACKSON
26321	WHITAKER, M
26341	OCCUPANT UNKNOWNN
26345	
26401	
26421	OCCUPANT UNKNOWNN
20721	

12230	M & M WHOLESALE
12240	
12240	MACFARLANE, MELODEE
	MAIL BOXES ETC
	RAMIREZ, CELIA
	SALAZAR, JOSE
	SLINEY, DAVID
	SOUTHERN CALIF CHRISTIAN TIMES
	YOUNG, EVELYN
12252	•
	GRAZIANOS PIZZA RESTAURANT
12260	
12264	KARNA, HARRY
	SPARKLE FAMILY DENTISTRY
12268	ITS ABOUT TIME
12274	FENNEMA & HUTTER
12280	SAV ON DRUGS
12370	COUNTRYWIDE THRIFT & LOANS
12371	MC DONALDS
12400	ZOHURA CORP
12531	7 ELEVEN FOOD STORE
12601	CHIEF AUTO PARTS
12607	MR CLEANERS
12630	MARGARITAS MEXICAN FOOD
12685	
12715	, -
12725	
12729	,
12760	,
	ARAKAWA, PATRICK Y
	MCELROY, TERRY
	MORRIS, F
	PAGDONSOLAN, ZONIA
	STRINGER, JEFFERY L
40705	VARGAS, PABLO
12765	, -
12773	
12775 12777	,
12777	
12000	BRITT, M
	HAHN, PAULINE
	MUNIZ, WILLIAM
	OSULLIVAN, JOHN J
	SERBIN, JUAN J
	SRROBL, JIM
	VASQUEZ, T
	WHITNEY, MICHAEL J
12801	GARNICA, HILDA
12001	OCCUPANT UNION/NA

12819 OCCUPANT UNKNOWNN

PERRIS BLVD 1995 (Cont'd)

12830 BARTLEY, V

DUNNING, MICHAEL P

FAUX, BEVERLY

ISSA, CHERYL

LOVESEE, ROGER

MCDONALD, DENETTA OVERMAN, MATSUKO

PINEDO, RICHARD

SHADER, F R

12833 RODRIGUEZ, RAFAEL

12836 MEDINA, LOUIE

12860 HOMER, C

IHLE, ELDEAN H

LAMBARRI, ELVIRA

MAULDIN, SANDRA

PHILLIPS, EXA L

ROME, ALBERT

STELTON, MARIA C

THYDEN, JONI L

ULMAN, ALVIN

12865 SPARKS, E D

12875 OCCUPANT UNKNOWNN

12900 DAN NEWBOLD DDS

DOUGLAS J MC KENDRY DDS

INGE HARDY DDS

INGE, HARDY

JOHN CUMMINGS DDS

KENNETH T HARRISON DDS

KUNIHIRA, DANIEL M

MARINO VALLEY PERIODONTAL GRP

MCKENDRY, DOUGLAS J

MERVIN L ELLSTROM DDS

SUNNYMEAD DENTAL GROUP

12919 VELAZQUEZ, JUAN

12925 OCCUPANT UNKNOWNN

12981 AHMAD, B

**BAKHTIAR AHMAD MD** 

BEAMNAS RADIO GRAPHIC LAB

COWANS SECURITY & PATROL SVC

FARMERS INSURANCE GROUP

**INLAND SPEECH & LANGUAGE CTR** 

INTEGRITY FINANCIAL SVC

JAMES, DB

JOSE LIMON MD

LIMON, JOSE M

MARK, NOVY

MORENO ESCROW

MORENO, ESCROW

13027 ALPHA OMEGA FOUNDATION

DANA CONSTRUCTION INC

PERRIS BLVD 1995 (Cont'd)

13027 GENERAL REAL ESTATE

INLAND PACIFIC ESCROW INC ORANGE CREST MORTGAGE

STROUD, WILLIE

**VONDORA KARAKY TAX PREPARATION** 

13117 CREATIVE NAILS

DONUTS PLUS

HIGUCHI TAILOR SHOP

VALLEY HEIGHTS MORTGAGE

13121 C F DISCOUNT STORE

FRANKS LIQUORS MARCUM, LARRY

MINAS HAIR FASHION PANADERIA PAN DE VIDA

VCR REPAIR VIDEO SHOW

13141 OCCUPANT UNKNOWNN

13151 OCCUPANT UNKNOWNN

13161 BIG MAR ENTERPRISES

KAULIA, K K

13231 WINSTON TIRE CO

13261 CIRCLE K FOOD STORE

13373 BREAD RANCH

**CASH PLUS** 

**DESIGN HOUSE INTERIORS** 

DONATO, LORI A

DRY CLEAN WEST INC

EYE CARE OF MORENO VALLEY

**FAMILY DENTAL CARE** 

**FHP INC** 

FHP MORENO VALLEY PHARMACY

FITNESS WORLD

FOUR STAR PIZZA

HAIR DESIGNS BY BONITA

INLAND CHIROPRACTIC SPORTS CTR

INLAND EMPIRE HOT SPRINGS SPAS

JONI AT NIP & CUT

LION BUSINESS INTL CORP

LOTSA OAK

MORENO VALLEY TROPICAL FISH

NIP & CUT THE NAIL & HAIR

NIP N CUT

PEDRO S ALUPAY MD

**QUALITY STATIONERS** 

QUALITY VACUUM & SEWING

RED ANCHOR FISH MARKET

RICE, DEBBIE

SCHMIDT, FRED

SENOR BIG ED

SHANNONS HEALTH FOODS

PERRIS BLVD 1995

(Cont'd)

13373	SUN VALLEY REAL ESTATE
	VALLEY LIQUOR & MARKET
	VALLEY MEDICAL PAIN CLINIC
	WESTERN UNION
	WHITE, BUFFALO
13473	STANDARD BRANDS PAINT
13510	ST CHRISTOPHERS CHURCH
13760	JEFFERYS, JIM
13776	OCCUPANT UNKNOWNN
13778	BURDINE, DIONA
13800	OCCUPANT UNKNOWNN
13802	OCCUPANT UNKNOWNN
13816	IBARRA, CARMEN
13836	HOWARD, MELVIN
13911	MARCH MOUNTAIN HIGH SCHOOL
	MORENO VALLEY COMMUNITY ADULT
13949	KFC
14050	KEG ROOM

## **COTTONWOOD AVE 1992**

24306	WHYNOTT, PEGGY
24340	MCGREW, LOUISE
24352	VENTURI, RUTH
24395	RANGEL, M
24421	ROBILLARD, MICHAEL
24830	TUCKER, MICHAEL
24850	REMY, ALLAN M
24858	MERDITH, LINDA
24960	BURNETT, THOMAS
25165	LATHROP, RON
	MCCALLUM, MARY
25652	STEVENSON, JEAN
25658	HEIM, OTTOMAR
25754	GARNER, BRUCE
25758	ATLANTIS DSTRBTR
25947	WASS, ROBERT
25961	MATHNEY, GARY
26285	SUNNYMEAD POULTRY
26321	WHITAKER, M
26345	RODRIGUEZ, RALPH
26401	BOOTH, LONNIE J

1992

12240	AUTOMBL CLUB SO CA
	MAIL BOXES ETC USA
12252	GREAT WSTRN BK SVGS
12254	•
12260	GREAT WSTRN BANK
12262	FANTASTIC SAMS
12264	SHAH, S
	SPARKLE DENTISTRY
12268	ITS ABOUT TIME
12270	CANYON SPG FNCL
12274	HUTTER RALPH F OD
12276	HALLMARK WEST RLTY
12278	2 HOUR MOR VLY CLNR
12280	SAV ON DRUGS
12350	SECURITY PAC
12362	JENNY CRG WGHT LSS
12370	COUNTRYWIDE THRIFT
12371	MCDONALDS REST
12400	K FOOD MART
12531	SEVEN 11 FOOD 17940
12601	CHIEF AUTO PARTS
12605	SOFTWARE&CO
12607	M R CLEANERS
12615	PAPIS TACOS AL CRBN
12630	MARGARITAS MXCN FD
12656	CAL WESTERN TERMITE
12715	LANHAM, CHERYL
12725	TODD, JAMES
12760	JAGOURS, GARY
	MACEDO, B P
	MAY, VERLA D
12765	
12777	HAMPE, ROBERT L
12800	HAHN, PAULINE
	MUNIZ, WILLIAM
	VASQUEZ, T
12801	GARNICA, HILDA
12860	DESAL, BIPLN
	HOMER, C
	ULMAN, ALVIN
12865	SPARKS, E D
12900	INGE, HARDY
12919	VELAZQUEZ, JUAN
12981	ANDREAS ELCTRLYS
	BRUNMIER JAS D INS
	COWANS SECRTY&PATRL
	FARMERS INS AGENT
	GIORDANO TONY INS
	GREATER SUBRBN MRTG
	JAMES, D B
	•

<u>Target Street</u> <u>Cross Street</u> <u>Source</u>
- ∠ EDR Digital Archive

PERRIS BLVD 1992 (Cont'd)

12981 LIMON JOSE M MD

MARK, NOVY

MORENO ESCROW

MORENO, ESCROW

13027 ALLSTATE INS SALES

CENTURY 21 GEN RE DANA CONSTRUCTION EDUCATNL PRTNRSHP INLAND PAC ESCROW

ORANGE CREST MRTG

SEA PAC MORTGAGE

13117 A M DONUTS

A&L JANITORIAL SERV COMPUTER BALANCE SH

**CREATIVE NAILS** 

**EMPIRE CONSULTING** 

**VALLEY HEIGHTS MRTG** 

13121 CANDY&FUN

FRANKS LIQUORS

LEES BASEBALL CARDS MINAS HAIR FASHION PANADERIA PANDEVIDA

V C R REPAIR VIDEO SHOW

13153 PRIESTLEY, STACEY

13161 BIG MAR ENTERPRISES

13231 WINSTON TIRE CO

13261 CIRCLE K FOOD 872

13373 BREAD RANCH

BROWN, KAREN

**CASH PLUS** 

DONATO LORI ANN

DONATO, LORI A

DRYCLEAN WEST INC

**EMYS** 

EYE CARE MORENO VLY

F H P INC

FELICIANO PETER DMD

FITNESS WORLD

FOUR STAR PIZZA

HAIR DESIGNS BONITA

HOT SPRING SPAS

INLAND CHIROPRTC CT

LEVYS MRNO VLY FLWR

LOTSA OAK

MORENO VLY FISH

PETKIN ROBT LAND CO

**QUALITY STATIONERS** 

RED ANCHOR FISH MKT

RICE DEBBIE

Target Street Cross Street Source

- ✓ EDR Digital Archive

PERRIS BLVD 1992 (Cont'd)

13373 RICE, DEBBIE SENOR BIG ED SHANNONS HEALTH FDS SUN VLY REAL ESTATE TRAVEL STATION VALLEY LIQUOR&MKT VIDEO, RAY WALKER CHAS E INTRS WESTRN UNION PCK UP WHITE BUFFALO WHITE, BUFFALO 13473 STANDRD BRAND PAINT 13510 ST CHRISTOPHERS CH TEMPLE OF PRAISE CH 13620 FISHER, LEONARD 13776 VARGAS, ANGEL 13778 WASHINGTON, C 13802 GARCIA, C 13911 MORENO VLY MARCH HI 13949 KENTUCKY FRIED CHKN 14050 **KEG ROOM** 14360 BAUTISTA, ANITA 128602 MAULDIN, S

<u>Target Street</u> <u>Cross Street</u> <u>Source</u>

✓ - Haines Criss-Cross Directory

## **COTTONWOOD AVE 1990**

	20055	00000 1487	20	ı
	22855	GORES Mildred	00 +0	li
	22867	HILTON Patricia L	00 +0	ı
	22881	CAMERENA Joaquin L	00 4	ı
0	22901	MARTIN Roosevelt T	00 5	ı
7	23119	*GARCIA EDUARDO A MD	656-1006+0	ı
3		MATULEWICZ Jacki	653-1819 +0	ı
		*OJEDA ALONSO R MD	653-2255+0	ı
7		*PARKVIEW MED CINIC	656-1006+0	ı
		*STATE FARM INS AGNT	653-1819+0	ı
0	23300	*MORENO VLY HIGH SC	653-8464+0	ı
		*MORENO VLY MORENO	653-8464+0	ı
1		*MORENO VLY SC WORK	653-7787	ı
-	24250	SNYDER Leon	00 2	ı
	24280		00 +0	ı
	24318		924-6503 6	ı
		BLACKSTONE Sandy	924-6503	ı
	24330	OLIPHANT John	247-7756 +0	ı
-	24340	MCGREW Louise	242-2265 6	ı
	24352	VENTURI Ruth	242-5408 6	ı
	24364	RINGROSE Eileen C	242-5498	ı
		RINGROSE Lloyd	242-5498	ı
8	24376	WHITEHEAD Michelle	00 +0	ı
		WOLFE Shelley	247-5319 +0	ı
7	24381	LINDSEY Jas R	242-3315 6	ı
6	24395	RANGEL M	924-0604 +0	ı
8	27000	ROSE M	924-0604 +0	ı
	24421	FOWLER Thedford	924-4121 9	ı
	27721	HAMILTON David	00 6	ı
	24435	LEBLANC Nanette K	00 8	ı
	24451	DIXON Cheryl	924-5698 +0	ı
	24461	DIDIO Vincent J	242-5003 6	ı
	24830			ı
- 1		TUCKER Michael		ı
	24850	REMY Allan M	242-7337 6	ı
-	24854	SABLAN Maria G	00 2	ı
	24858	EDWARDS Jeremy C	00 +0	ı
0		MERDITH Linda	242-6491 6	ı
١	24904	XXXX	00	ı
		ALLEN Sharlene L	00 4	ı
-1		MARTINEZ Laura M	00 4	ı
1		MCCALLUM M	242-1257 6	ı
		HEIM Frank J	00 +0	ı
	25666		00 7	
		DUNCAN Barbara L	00 5	ı
	25746	ORTEGA Peter D	00 7	ı
0	25748	DAVIS Frank G	00 4	ı
	25750	THERRIEN Joseph U	00 7	ı
3	25752	HUTCHINSON Karl F	00 4	ı
5	25754	BAKER Dorian S	00 5	ı
		GARNER Bruce	247-2122 9	
	25756	HUSETH Hattie	242-6181 7	
_			00 +0	
-			00 9	
		WASS Jason L	00 +0	
_	25947		242-2014 6	
3		PHOTOCOPIED, IN ANY MA		

## **COTTONWOOD AVE 1990**

COTT	ONWOOD AV	92388 CONT	
	MATHREY Gary	142-8303	3
25551	ALGUIRE Nancy A	00	4
	ZIP CODE 923	360	
26241	ALLEN Joseph K	00	
26285	. SUNNYMEAD POULTRY		1
56251	MHITAKER Cynthin	924-2745	
26341	BRADY Neil J	024-2745 042-6677	2
26345	RODRIGUEZ Ralph	924-6,59	-
26401	CARGLE Robert	00	3
PENUI	WHITAKER E	924-9020	1
26421	ALLEN JOS	042-1365	
26481	WARD JOEK	242-3720	0
26700	MORENO VLY MORENO	242-2614	6
27027	XXXX	00	
27034	MACIBOBA BIII	242-7504	
	MACIBORA Lee	242-7504	
27040	SCARFONE Lewrence	242-7036	-
27041	WAITE NR	924-7438	-
27115	DOXARAS Roper	00	4
27130	SENGER John S	00	2
27212	BELL Edith M	00	1
27241	EDMISTON A	242-7634	3
	HOFMAN E T	242-3068	-
27293	TYNDALL DAVID L	00	-
27305	GLOD Richard M	00	1
27315	MCKEE Stephen G	00	1
27331	DOUGHTON C D	242-3802	-
27381	CHANDLER Barry	00	1
	ESPE Carl ESPE Lavon E	924-3219	
	SMITH Phillip B	924-3219	4-6
27383	GWARTNEY Zed A	00	-
27385	XXXX	00	
27389	PRESTON Clarence E	242-1909	-
27395	WARD Prince C	00	1
27476		242-3065	-
27520	ERICKSON Darione	924-2652	
	ERICKSON Lloyd	924-2652	
27521	CARLSON Berger	242-3942	-
	HERMANSON Britt D	00	-
27530	BUCK Robert D	00	1
27591		242-2931	-
27603	CHACON Juan Jr	00	1
27624	MCNEIL David	242-0758	(
27634	ROMANDETTA Dominick	242-0332	-
27640	NUKAYA Jack	242-1802	1
27764	DOUGHTY Wm C	242-6213	-
27784	JOHNSON Judy	242-5636	
27831		00	1
27913		924-6260	3
27931	XXXX	00	
28520		924-4451	
29260	PRIVOT Margarita  12 BUS 164 RES	247-4931 46 NEW	
	TO BLUE THE STATE OF	AD DU W	

	19 DLVD		č
PE PE	RRIS BLVD		
	ZIP CODE 923	388	
12531		242-6669	
12601	*CHIEF AUTO PARTS	00 242-4353	
12605	*FELICIA&CO	924-0730	+1
12607	*M R CLEANERS *PAPIS TACOS AL CRBN	924-5848 924-5522	
12630	*MARGARITAS MXCN FD	924-2500	. 5
12656	*MIDAS MUFFLER&BRAKE *CHAMBER OF COMMERC	E 924-1928	+0
	0000044440	00 924-1928	
12715	*MORENO VLY C OF C EDWARDS Floyd	242-1041	
12725	TODD Jas	242-3651	
12760	APARTMENTS		
	FELDMAN Tina M GITTENS Hazel D	00 242-3591	+(
	JAGOURS Gary	924-5799	+(
		924-5799 00	+0
	MAY Verla D	242-1767	7
	PARK Karen WISE James	242-0759	+0
12760	CAAVICDDA Albert	00	,
12765	SAAVEDRA Albert MENCHACA Alex M VALENZUELA Virginia HUTCHINSON Danl HAMPE Robt L	00	2
12775	VALENZUELA Virginia	924-3920	8 0
12775 12777			9
12795	XXXX BOWER Mary K		-
12000	BRITTA Marietta K	00	+0
	COINER Tom	924-8676	9 6
	FINCH Ursula HAHN Pauline	242-2664 242-7229	6
	HARDNETT Nina M	00	9
	STROBL Margaret A VASQUEZ T	242-0847	5 6
1200	WOLTKAMP Deborah J	00	+0
12819	COLE Michael SUMY Roy	924-5409 242-4205	+0
12830.	OLIVE WOOD VLG	00	
	BULLINGTON Susan E *HOFF L CEMENT CONTR LANDRY John A	924-0356	6
	LANDRY John A	00	4
	NEAL Verl OVERMAN Matsuko	242-3089	6
	SENTER Mamie	242-1838	+0
12830.	WINCHELL Tom	924-7702	7
12833	WILLIAMSON Curtis E	924-6616	
12860	WILLIAMSON Linda BALDENEGRO Hector	924-6616	4
	CARPENTER Brenda M	00	4
	COOPER Otis L DILLON Melvin A SPARKS E D SMETHURST Alan R	00	+0
12865	SPARKS E D	242-4796	6
12875	SMITH Joylynn	247-2233	+0
	SMITH Paul	247-2233 -	+0
12901	RODRIGUEZ Alberto J SABLAN Vicente C	00	4 2
12981	DAVIS P A	242-4524	6
13027	*ACORN REALTY INVSTS *BOYD MORTGAGE SERV	242-1512	+0
.0002	*DANA CONSTRUCTION	247-3392	+0
13057	KENDALL Wartha	242-0399 242-4849	6
13141	KRUGER William F	00	2
13143	DAUGHERTY Jeffrey	247-4314 247-4910 00	+0
13153	MONTOYA Elizabeth XXXX	247-4910	7
13157	XXXX *BIG MAR ENTERPRISES	242-4422	6
	MARTIN Gary D	00	1
13231 13261	*WINSTON TIRE CO	924-0864	9
13373	*CIRCLE K FOOD 872 *COMNCTN OUTLET	924-3660	+0
	*EYE CARE MORENO VLY *SCHMIDT FRED OD	924-3711-	+0
	*WEST COAST SPAS	247-7727 -	+0
13485	RIOS Irene SALGADO Frank R	00	5
13510	DELUNEY Jerry C *LORD OF LIFE PRESCH *LORD OF LIFE PRSCHL	00	8
	*LORD OF LIFE PRESCH	924-7050	9
	*MORENO VLY COUNSING	924-0788	6
13620	MORENO VLY COUNSING GLENN Elizabeth NELSON Gary R RIOS Jesus A	242-7385	+0
13776	RIOS Jesus A	00	4
	RIOS Jesus A SOLORIO Carlos V VARGAS Jaime P	00	4 9
13778	WASHINGTON C	242-7230	7
13800	BROWN Robert L	00	4
	AREVALOS Jose M	00 +	10
		924-9914	0
	SOLORIO Carlos V VARGAS Jaime P WASHINGTON C BROWN Robert L ALDAMA Martin G AREVALOS Jose M XXXX		-86
	*MORENO VLY SC ADMIN *MORENO VLY SC MEDIA	924-8588	9
	*MORENO VLY SC ADMIN *MORENO VLY SC MEDIA *MORENO VLY SC TRANS	924-8588 242-1677	96
	*MORENO VLY SC MEDIA *MORENO VLY SC TRANS *MORENO VLY MRCH MTN *KENTICKY FOIED CHKN	924-8588 242-1677 242-1233 247-1014	9669
13814 13911 13912 13949 14050	*MORENO VLY SC MEDIA *MORENO VLY SC TRANS *MORENO VLY MRCH MTN *KENTUCKY FRIED CHKN *KEG ROOM	924-9932	6
13814 13911 13912 13949 14050 14700	*MORENO VLY SC MEDIA *MORENO VLY SC TRANS *MORENO VLY MRCH MTN *KENTUCKY FRIED CHKN *KEG ROOM *GERBER CHILDREN CTR YOUNG Kenneth W	242-0707	+0
13814 13911 13912 13949 14050 14700	*MORENO VLY SC MEDIA *MORENO VLY SC TRANS *MORENO VLY MRCH MTN *KENTUCKY FRIED CHKN *KEG ROOM *GERBER CHILDREN CTR YOUNG Kenneth W EDWARDS Helen	242-0707 - 00 242-1327	+0
13814 13911 13912 13949 14050 14700 14719 14739	*MORENO VLY SC MEDIA *MORENO VLY SC TRANS *MORENO VLY MRCH MTN *KENTUCKY FRIED CHKN *KEG ROOM *GERBER CHILDREN CTR YOUNG Kenneth W EDWARDS Helen *EDWARDS Walter!	242-0707 - 00 242-1327 242-1327	+0 5
13814 13911 13912 13949 14050 14719 14739	*MORENO VLY SC MEDIA *MORENO VLY SC TRANS *MORENO VLY MRCH MTN *KENTUCKY FRIED CHKN *KEG ROOM *GERBER CHILDREN CTR YOUNG Kenneth W EDWARDS Helen	242-0707-00 242-1327 242-1327 242-6918 242-6918	+0 5

## **COTTONWOOD AVE 1985**

	TONWOOD AV S NYMEAD	92388
23300	AIR FORCE JR ROTC	653-7585 2
23300	MORENO VLY HIGH SC	653-5464 1
	MORENO VLY SC ADULT	653-2714 2
	MORENO VLY SC PASS	656-4786 4
	MORENO VLY SC POOL	653-3311+5
	MORENO VLY SC WORK	653-7787
23481	XXXX	00
24250	XXXX	00
24280	DECORTE BEATRICE	653-9742
	DECORTE JAS	653-9742 3
24306	MUMAW SAM	656-2713 +5
24318	XXXX	00
24340	SWAIN GENE	924-1303 +5
24352	VENTURI RUTH RINGROSE LLOYD	653-5498 7 653-5498
24364 24376	BUSH TOM W	653-4029 +5
24381	LINDSEY JAS R	653-3415 1
24395	XXXX	00
24435	XXXX	00
24451	BOUCHER RICHARD C	653-5472 9
24461	DIDIO VINCENT J	653-5143 6
24685	XXXX	00
24830	TUCKER MICHAEL	653-4177 0
24850	REMY ALLAN M	653-3967
24854	XXXX	00
24858	MERDITH LINDA	653-6491 4
24862	CARTWRIGHT JAS	924-4633 +5
24865	XXXX	00
24904	XXXX	00
24916	MCDONALD MICHAEL	924-5643 +5
24926	XXXX	00
24930	XXXX	00
24960	XXXX	00
25131	XXXX	00
25165	MCCALLUM M	653-1247 4
25748	DAVIS FRANKIE G	653-8775 7
25750	XXXX	00
25752	HUTCHINSON KARL	653-3594 9
25754	XXXX	00
25756	HUSETH NELIUS	653-6181
25758	XXXX	00
25941	SMITH DOYLE	653-8701 1
25947	WASS ROBT	653-2014
25961	XXXX	00
25981	XXXX	00
25991 26285	SUNNYMEAD POULTRY	924-1106+5
26321	WHITAKER MITCHELL	924-2745 +5
26341	BRADY NEIL	653-8677
26345	GRIEWE KENNETH	653-0383
26401	BRODY S W	653-0463
26421	XXXX	00
26481	WARD JACK	653-3720 6
26700	MORENO ELEMENTRY SC	653-2614
	MORENO VLY SC GIFTD	924-2241+5
27027	FRANCIS GLENN	656-6001 4
27034	MACIBOBA BILL	656-7514 +5
27040	SCARFONE LAWRENCE	653-7036 (
27041	WAITE N R	653-1058
27130	XXXX	00
27132	XXXX	00
27212	BELL R C MRS	653-3067
27241	EDMISTON A	653-7634
	HOFMAN E T	653-3068
27289	SMITH PHYLLIS	924-2559 +5
27291	XXXX	00
27293	TYNDALL DAVID L	656-1833
27315	XXXX	00
27331	DOUGHTON C D	653-3802 9
27381	XXXX	00
27383	XXXX	00
27385	XXXX	00
27389	PRESTON CLARENCE E	653-1906
27395	XXXX	00
27476	CRAWFORD BEN	653-3065
27520	CARLSON LLOYD	924-2652 +5
27521 27591	CARLSON BERGER	653-3942 3
27603	BRADLEY S E XXXX	653-2931
27624	MCNEIL DAVID	653-0758 +5
27634	CARLSON DAVID	653-1738
27640	NUKAYA JACK	653-1738
27764	DOUGHTY WILLIAM C	
27784	WAGGONER CLARENCE	653-6213 9 653-5275
27913	CARRILLO FRANCISCO	924-2707 +5
27931	RAMIREZ JUAN	653-4061
29260	PRIVOT RENEE	924-4132 +5
29826	GALVAN ABEL	656-2489
		15 NEW
	9 BUS 79 RES	

	T EIXING BEVB 190	
	01110	00000 0000
PERRIS		92388 CONT
12875		00
12901	XXXX	00
12925	XXXX	00
12981	DAVIS NORMAN A	653-4524
13057	XXXX	00
13141	ASTORIAN CRAIG	924-4709 +5
13143	XXXX	00
13151	XXXX	00
13153	XXXX	00
13157	XXXX	00
13161	BIG MAR ENTERPRISES	653-4422 2
13237	XXXX	00
13261	CIRCLE K FOOD 872	653-7715
13485	XXXX	00
13510	ALESSANDRO PRE SCH	653-0323 2
	ST CHRISTOPHERS CH	924-1968+5
	ST CHRISTOPHERS CLB	
13582	XXXX	00
13620	LUTTRELL WILLIS	653-2742 0
13635	XXXX	00
13776	XXXX	00
	WASHINGTON C	653-7230
13800	COSTA ERMA	653-2051 2
13802	ARAIS ANTONIO	653-7971 2
13814	POWERS JESSE J	653-7376 8
13816	XXXX	00
13836	KRASTEL RICHARD	924-1506 +5
13890	XXXX	00
13911	MORENO VLY SC ADMIN	
10011	MORENO VLY SC TRANS	
13912	MARCH MT HI SCHOOL	
14050	KEG ROOM	653-9942
14500	XXXX	00
	XXXX	
		00
	EDWARDS WALTER L	656-1327 0
14890	HUNSICKER JOHN SKY TRAILS MBL VLG	653-6004 2
The second build by the building of the second buildings of the second buildin	SKY IMAII S MMI VI S	

## **COTTONWOOD AVE 1980**

23300*	MORENO VLY HI SCHL	
*	SC MORENO VLY ADULT SC MORENO VLY WORK	653-2714 653-7787+0
23481 24250	XXXX SNYDER LEON	00 653-1784
24280	XXXX	00
24318	DECORTE BEATRICE	
	DECORTE JAS	
24330	TALLANT K	653-3289
24340	BARBER JERRY	
		653-5408
		653-5498
		00
24381		00
	BARSTOW PHILLIP	653-9454+1
	BOUCHER RICHARD C	00 653-5472
24461	DIDIO VINCENT J	653-5143
24685	XXXX	00
24830	TUCKER DOYL	653-4177+1
24000	TUCKER HENRY A	653-8663
24850	REMY ALLAN M	653-3967
24854	XXXX	00
24858	EDWARDS BILLY	653-6491
24862	GARRETT ROBT	653-0866+
24894	PARKER JAS N 2D	653-3279 +
24904	YOUNG TOM	653-6524
24916	XXXX	00
24926	COONS MELVIN	653-2054
	COONS POLLIE	653-2054
24930	ALMQUIST ELIZABETH	653-4090+
24936	FRANKLIN WM L	653-3884
24960	WARN MICHAEL E	653-7404+
25131	TATE HAZEL	653-6260
25165	EDMISTON M	653-1247
25183	XXXX	00
25241*	FAWCETT MEL	<b>653-3426</b> 653-1779
25632	XXXX	00
25642	XXXX	00
25644	XXXX	653-3524
25648 25650	PYLE RHONDA L	653-3524
25658		653-4102+
25666		653-1331
25710		653-6527
20,10	BUNKER JOSEPH L	
25746		653-3991
25748		653-8775
25750	THERRIEN JOS U	653-2387
25752	HUTCHINSON KARL	653-3594
25754	COOK J	653-9709
25756	HUSETH NELIUS	653-6181
25901	DAVIS DAVID W	653-7286
25941	SHERMAN ROBT	653-4949+1
25947	WASS ROBT	653-2014
25961	XXXX	00
25981	HUSSEY M H	653-2012
25991	XXXX	00
26285	MERCHANT DOUGLAS	653-2848
26321	TANNER ROBERT CAPT	653-4361
26341	BRADY NEIL J	653-8677
26345	GRIEWE KENNETH	653-0383
26401	BRODY S W	653-0463
26421	ALLEN JOSEPH	653-5815
26481	WARD JACK	653-3720
26700*	MORENO ELEMENTRY SC MORENO ELEMENTRY SC	653-2614
27027	XXXX	00
27040	SCARFONE LAWRENCE WAITE N R	653-7036+1
		653-1058
27130	GUNNELS GARY L TSGT	653-0394 +0
27132	BOLWAIRE DON	653-9208+1
27212	BELL R C MRS	653-3067
27241	HOFMAN E T	653-3068
27289 27291	ARAIS ANTONIO	653-7041
	HIGGINS CHAS E	653-9431
27293		

FE	KKIS BLVD	1900
11301	FUUCHAULT VEHNUN E	053-1022 0
11641	SNYDER JERRY	653-0405+0
11650	MISER RHODA MRS	653-2022
11673	MCFADDEN EARL L	653-1346 + <b>0</b>
11701	BROWN CARL	653-5992 8
11725	DARGITZ R L	653-2023
11734	XXXX	00
11755	XXXX	00
11846	LIST N	653-9210 9
20.00	TILLERY A	653-9210 9
11730	OKERT TERRY	653-2937+0
11866	VONBATSCH EARLE	653-1402 9
11885	XXXX	00
11971	BONITA MELVIN L	653-5851+0
11987	GOZZO JAS	653-3378 4
11991	PROVENCE THOS C	653-4830
12196 12371	CARLSON BERGER	00 653-3942
12400*		653-9815 5
12531*		653-6669+0
12656	XXXX	00
12685*		653-6730+0
*	MORENO VLY YOUTH	653-0450+0
12715	EDWARDS FLOYD	653-1041
12725	COCHRAN CHERYL	653-5556 8
12729	XXXX	00
12765	RHOADES JIM	653-7737 6
12773	HEISE CALLIE	653-4072+0
12775	HEISE C	653-2771 9
12795	XXXX	00
12801	HAYES FRANK E	653-2410
12819	XXXX	00
12833	WILLIAMSON CURTIS	653-3425 9
12865	SPARKS E D	653-4796 9
12875	GREEN CHAS A JR	653-3697
12901	JOHNSON PAUL J	653-2584
12925	LOMELI ERNEST	653-3954 +0
12981	DAVIS NORMAN A	653-4524 653-4849 6
13057	SANDERS L D PENA RICHARD	653-4849 6 656-1517+0
13143	XXXX	00
13151	METHENY RENEE	653-9731 9
13153	BALDWIN HERMAN	653-9445 8
13237	XXXX	00
13261*		653-7715 5
13485	HEDRICK A O	653-2912
13510★	MARCH MT HI SCHOOL	653-1233
*	STCHRISTOPHERS CLUB	653-7695 8
13582	XXXX	00
13620	LUTTRELL WILLIS	653-2742+0
13510★	STCHRISTOPHERS CH	653-5310
13635	XXXX	00
13776	XXXX	00
13778	WASHINGTON C	653-7230
13800	WATFORD J DAN	653-8939+0
13802 13814	XXXX DOWEDS IDENE	00 653-7376 8
13014	POWERS IRENE POWERS JESSE J	653-7376 8
13816	XXXX	00
13836	URQUIZA GLORIA	653-8830+0
13890	XXXX	00
13911*	SC MORENO VLY ADMIN	653-8441
13311*	SC MORENO VLY TRNSP	653-1677
14050*	KEG ROOM	653-9942 4
14500	XXXX	00
14631	ULRICH JOHN W	653-4475
14739	EDWARDS WALTER L	656-1327+0
14740	TOTTEN ALZBETH	653-3665+0
14890		
100	BARRIGAR FRED N	653-6582 8

## **COTTONWOOD AVE 1976**

23300	*MORENO	VLY	HIGH	SCH	653	-84	64-	+6
	*MORENO	VLY	SC A	DULT	653	-27	14	+6
24352	FITCH E	ARL	RAY		653	-81	92.	+6
24364	RINGROS	SE LL	OYD		653			
24381	GODINA	CONN	IE	,	653	-70	51	16
24421	*BARSTON	IAM W	NTEN	ANCE	653	-41	76	+6
24461	V DIDIO	INCE	NT J		653	-51	43	+6
24685					00			
24830	CREASEY	YD			653.	-41	77	4
	TUCKER				653.	-22	13	
24850	REMY AL				653.		-	
24854	XXXX				00	-		
24858		BIL	LY		653		31	16
	JOHNSON				653.			
	GOODWIN				653			
24904					653.			
	LOVETT				653-			
	SCHUETT			M	653	-82	04	6
	WOOD JE				653-			
	MANUEL							
			MIE		-			
	TATE HA				653.			
	EDMISTO							
	*VALLEY	SEME	R SE			-33	481	-6
	XXXX				00			_
	FAWCETT				653-			
	*RIVERSO	0 00	ROAD			-34	26	4
	XXXX				00			
	XXXX				00			
	XXXX				00			
	RAY DEN				653-			
25658	MYNATT	BETT	Y	(	653-	-63	824	6
25666	BENOIT	ALLE	N	(	653-	-13	31	
	ORTEGA		R	(	653-	-39	91	5
25748	HANES B	EN		(	653-	-20	29	
25750	THERRIE				653-	-23	87	5
25752	DAWSON	LARR	Y	(	653-	-17	91	4
25754	WALKER	JIMM	IE E	(	653-	-59	58	
25756	HUSETH		US	(	653-	-61	81	
25901	BACHAR	CJ		(	653-	-35	05+	-6
25941	COTTICK	RON	ALD		653-			-6
25947	WASS RO	BT		(	553-	-20	14	
25961	XXXX			(	00			
25981	HUSSEY	MH		(	553-	-20	12	
25991	XXXX			(	00			
26481	WARD JA	CK		(	553-	37	20+	6
26700	MORENO	SCHO	OL	6	553-			
	MORENO							
	JENKINS	CHA	SN	6	553-	43	91	
	WAITE N	R	1111	6	553-	10	58	
	STAGER				553-			4
	VAUGHN							
	BELL R							
	HOFMAN							
	KIRTLEY			6				6
	XXXX					1		
	TRIMBLE	PAU				33	95	5
27381	HINDMAN	ALB	FRT I	1 6	53-	301	30+	6
	PERRY R							
	PRESTON							
	CRAWFOR			6				
	BURNS N				53-			5
	BRADLEY							
	CHACON							4
	HOFFMAN							
		CUR		4 0			0+	0
	XXXX 7 BU	c						
HILL	1 60	3	) K	- 3	23	HEI	•	

				_			_						_
110	065	BAL	TES									49	
110	79		SHA					JR				36	
	080		EFMA XXX	114	СПЕ	31	EK	JA	00		۷.	,0	-
	91		RRY	RA	YMO	DND	W				-25	54	5
111	10		OGE			RRY						97	
	009		BER									044	
112			INSC									78	
	269		PHE									34	
	115		OWN									740	
	73		XX	HU	KFI	"	_		00			7	
	80		YOS	IR	VIN	I E					-10	070	0
114	95	TAE	OR	ED	GAR	T						14	
	20		IES									200	
115			KPA					-				781	
115			DER					5				323	
116	50		ER									22	
	73		MER									534	
116			ERT				G					321	
117		DAR	GIT	Z	R L				65	3-	-20	123	3
117			XX						00				
117			DLE				IEL					706	
	346		HLE	R	E A	•			00		.15	323	,
119	85		XX						00				
	87		ZO	JA	S						33	378	3
119			VEN			105	C					330	
123			LSO						65	3-	39	942	2
		SAL	AS	GE	0		13			_		356	
		JAM										315	
126	564	HOM						V				97	
27	115		KWO									141	
-	25		KLE									21	
		PAT										72	
27			ADE						65	3-	77	137	7+
127		CAS	TEL	OE:	SE	ARI	E					554	
127			LAN									774	
27			ELO	1	NHC	31	)				58	358	3
27			XX			-			00		21	10	
128			ES	FR	ANK	E			00		24	10	'
128			NSO	N	FAR	1 /	19				51	38	3
128			NST									72	
128			EN						65	3-	36	97	,
			EN						65				
29			NSO						65				
29			IS				1		65			24	
30			DER						65				
31			SLE						65				
31			SEN						65	3-	54	35	+
31	53		RLI						65				
31			ICO	T (	GAB	RIE	LL		65		66	31	
32			XX						00		77	1 5	,
		CIR					K		65				
34		HED					AN						
-		ST							65	~		2 0	
35			XX						00				
36	20	ROW	SEY	H	JBE	RT			65	3-	36	94	
.36			XX						00				
37			XX	CT	284				00		72	20	
	78		HIN				IVD		65				
	02		SW						65				
	14		TER						65				
38			ANI	AI	HTE	ONY	1		65	3-	48	65	+1
	90	XX	XX						00				
39		MOR											
		MOR		VI	- Y	SC	MI	TNC	65	3-	14	77	1
		MOR		VI		SC	TO	TNC	65	3-	16	77	
40		KEG				30	1 1		65				
		ULR			HI	W			65				
47	39	DUN	NIN	GTO			VI		65				
		HAI							65	3-	44	33	
		5							LG	2	25	5.	
2	1		ERS						65				
6	4		DWI						65				
	6		IST				1		65				
	8		EMA						65				
	7	DOR	MAN	T					65	3-	75	23	
4	2		DAL						65				
			ANK				J		65				
	5		DET		EN	R			65				
0	5		D J ES		CE	F			65				
			-	100	-	-							

Target Street Cross Street Source

→ Haines Criss-Cross Directory

## **COTTONWOOD AVE 1973**

THE PERSON NAMED OF THE OWNER, OR OTHER	F-3-10 - NT S S - 1
The state of the s	
24352 KARGE HARLAND	653-4650
24364 RINGROSE LLOYD	653-5498
24685 MORE ROSA L	653-2918
24830 TUCKER HENRY A	653-2213
24850 REMY ALLAN M	653-3967
24854 SMITH ANTHONY G	653-7125
24858 REID HARRIET D	653-3881
24894 JOSLIN RUTH ANN	653-2205
24916 MARTIN ROBT G	653-3429
24930 TREUTEL NORBERT	653-2484
25131 TATE ALLEN	653-3665
25183*TRIANGLE ROCK PROD	
25241 HARKINS J E	653-3426
25642 IRVINE BRIAN	653-7059
25644 BURNS JAS N	653-7897
25648 RAY DENNIS ALLEN	653-7797
25650 VEALE ALLEN	653-5627
VEALE DOMINOUE	653-5627
25658 DOWLING NORMAN R	653-3096
25666 BENDIT ALLEN	653-1331
25746 WIENECKE M MAJ	653-6196
25748 HANES BEN	653-2029
25754 WALKER JIMMIE E	653-5958
25756 HUSETH NELIUS	653-6181
25901 GOIN LARRY G	653-7639
25941 WIGGINS BUDDY	653-2792
25947 WASS ROBT	653-2014
25961 JONES HOOVER C	653-1377
25981 HUSSEY M H	653-2012
25991 HAMEL WM	653-2016
26481 DIDIO VINCENT J	653-5143
26700*MORENO SCHOOL	
*MORENO SCHOOL KTCH	
27027 JENKINS CHAS N	
	653-1058
27130 GRISWOLD JANE	
27132 VAUGHN LAWRENCE H	
27212 BELL R C MRS	
27241 HOFMAN E T	653-3068
	653-3050
	653-3080
	653-4044
	653-3065
27591 BRADLEY S E	
27764 NORWOOD RICHARD K	
* 3 BUS 42 RES	
CONTRACTOR OF STREET	
The state of the s	

		PERRIS BLVD I	913	
1	•	BROWN MURPHY W		655-1140
П	11473	MCKITRICK CAL		653-2421
п	11480	MCROY IRVIN E		653-1070
	11495	TABOR EDGAR T		653-2047
п	11520	RYAN A J		653-2042
П	11531	KIRKPATRICK F W		653-2788
	11581	FOUCRAULT HELEN	S	653-1822
п	11641	HOBAN JOS D		653-2968
п	11650	MISER RHODA MRS		653-2022
Н	11673	LEVESQUE RHEAL C		653-2543
п	11681	EGGERT HARRY G		653-1821
П	11725	DARGITZ R L		653-2023
п	11734	MAHER M J		653-4742
	11755	SKATES JESSE		653-2828
п	11846	KAEHLER E A		653-1823
1	11885	LOZA ROBT		653-6882
	11971	VINTI JOHN		653-3886
П	11987	MCGOVERAN D B		653-1671
	11991	PROVENCE THOS C		653-4830
п	12371	CARLSON BERGER		653-3942
п		CUMMINGS THOS		653-6558
	12656	MAYFIELD LARRY		653-2082
П	12715	EDWARDS FLOYD		653-1041
П	12725	HODGSON GERTRUDE		653-5860
п	12765	RHODES JIM		653-7737
	12773	FLUITER J		653-3534
	12775	CASTELLON LEE		653-6403
	12777	MARALL FRED C		653-2773
п	127951	SORRELSESTARK RF	GTN	653-3944
	12801	HAYES FRANK E		653-2410
	12819	TODRIFF ROY J		653-4949
П	12833	JOHNSON EARL A		653-6527
П	12865	JOHNSTON GRACE R		653-2272
П	12875	GREEN CHAS A JR		653-3697
П	28.00	GREEN MARIE ANN		653-3697
Н	12901	JOHNSON PAUL J		653-2584
	12981	DAVIS NORMAN A		653-4524
-	13141	COX M C		653-4617
2	13143	PICKLE DANL		653-5394
	13151	ESQUIVEL JOHN M		653-4348
-				

Haines Criss-Cross Directory

PERRIS BLVD 92	2388 CONT
13153 COSTA SALVATORE	653-7547
13485 HEDRICK A O	653-2912
13510 * MORENO VLY HI ANNE	X653-1233
*ST CHRISTOPHERS CH	653-5310
13582 OBRIAN DENNIS J	653-6930
	653-4752
13000 0000000 20000	653-7401
13620 WELD TERRY	
13635 SEAGO RICHARD K	653-6924
13778 WASHINGTON C	653-7230
13802 ROSS WILLIE RAY	653-4534
13814 CARTER PRESTON L	653-4746
13890 RESENDIZ ARMANDO	653-5871
13911 * MORENO VLY SC MNTM	NC 653-1677
*MORENO VLY SC TRNS	SP653-1677
*MORENO VLY SCH DIS	
	452-0020
	653-9920
14631 ULRICH JOHN W	653-4415
14739 WILLYARD J E	653-3908
14740 HAIR E E	653-4433
14890 SKY TRLS MBL VL	3
	100 0001

APN 479-140-022 Corttonwood Avenue/Perris Boulevard Moreno Valley, CA 92553

Inquiry Number: 6305822.4

December 17, 2020

## **EDR Historical Topo Map Report**

with QuadMatch™



#### **EDR Historical Topo Map Report**

12/17/20

Site Name: Client Name:

APN 479-140-022

Corttonwood Avenue/Perris Bo Moreno Valley, CA 92553 EDR Inquiry # 6305822.4 Geotek

1548 North Maple Street Corona, CA 92880 Contact: Anna M. Scott



EDR Topographic Map Library has been searched by EDR and maps covering the target property location as provided by Geotek were identified for the years listed below. EDR's Historical Topo Map Report is designed to assist professionals in evaluating potential liability on a target property resulting from past activities. EDRs Historical Topo Map Report includes a search of a collection of public and private color historical topographic maps, dating back to the late 1800s.

Search Results:		Coordinates:	
P.O.#	NA	Latitude:	33.925507 33° 55' 32" North
Project:	2597-CR	Longitude:	-117.223156 -117° 13' 23" West
		UTM Zone:	Zone 11 North
		UTM X Meters:	479374.04
		UTM Y Meters:	3753918.81
		Elevation:	1589.56' above sea level

#### **Maps Provided:**

2012

1980

1973

1967

1953

1943

1942

1901

#### **Disclaimer - Copyright and Trademark Notice**

This Report contains certain information obtained from a variety of public and other sources reasonably available to Environmental Data Resources, Inc. It cannot be concluded from this Report that coverage information for the target and surrounding properties does not exist from other sources. NO WARRANTY EXPRESSED OR IMPLIED, IS MADE WHATSOEVER IN CONNECTION WITH THIS REPORT. ENVIRONMENTAL DATA RESOURCES, INC. SPECIFICALLY DISCLAIMS THE MAKING OF ANY SUCH WARRANTIES, INCLUDING WITHOUT LIMITATION, MERCHANTABILITY OR FITNESS FOR A PARTICULAR USE OR PURPOSE. ALL RISK IS ASSUMED BY THE USER. IN NO EVENT SHALL ENVIRONMENTAL DATA RESOURCES, INC. BE LIABLE TO ANYONE, WHETHER ARISING OUT OF ERRORS OR OMISSIONS, NEGLIGENCE, ACCIDENT OR ANY OTHER CAUSE, FOR ANY LOSS OF DAMAGE, INCLUDING, WITHOUT LIMITATION, SPECIAL, INCIDENTAL, CONSEQUENTIAL, OR EXEMPLARY DAMAGES. ANY LIABILITY ON THE PART OF ENVIRONMENTAL DATA RESOURCES, INC. IS STRICTLY LIMITED TO A REFUND OF THE AMOUNT PAID FOR THIS REPORT. Purchaser accepts this Report "AS IS". Any analyses, estimates, ratings, environmental risk levels or risk codes provided in this Report are provided for illustrative purposes only, and are not intended to provide, nor should they be interpreted as providing any facts regarding, or prediction or forecast of, any environmental risk for any property. Only a Phase I Environmental Site Assessment performed by an environmental professional can provide information regarding the environmental risk for any property. Additionally, the information provided in this Report is not to be construed as legal advice.

Copyright 2020 by Environmental Data Resources, Inc. All rights reserved. Reproduction in any media or format, in whole or in part, of any report or map of Environmental Data Resources, Inc., or its affiliates, is prohibited without prior written permission.

EDR and its logos (including Sanborn and Sanborn Map) are trademarks of Environmental Data Resources, Inc. or its affiliates. All other trademarks used herein are the property of their respective owners.

#### **Topo Sheet Key**

This EDR Topo Map Report is based upon the following USGS topographic map sheets.

#### 2012 Source Sheets



Sunnymead 2012 7.5-minute, 24000

#### 1980 Source Sheets



Sunnymead 1980 7.5-minute, 24000 Aerial Photo Revised 1978

#### 1973 Source Sheets



Sunnymead 1973 7.5-minute, 24000 Aerial Photo Revised 1973

#### 1967 Source Sheets



Sunnymead 1967 7.5-minute, 24000 Aerial Photo Revised 1966

#### **Topo Sheet Key**

This EDR Topo Map Report is based upon the following USGS topographic map sheets.

#### 1953 Source Sheets



Sunnymead 1953 7.5-minute, 24000 Aerial Photo Revised 1951

#### 1943 Source Sheets



PERRIS 1943 15-minute, 62500

#### 1942 Source Sheets



Perris 1942 15-minute, 62500 Aerial Photo Revised 1939

#### 1901 Source Sheets



Elsinore 1901 30-minute, 125000

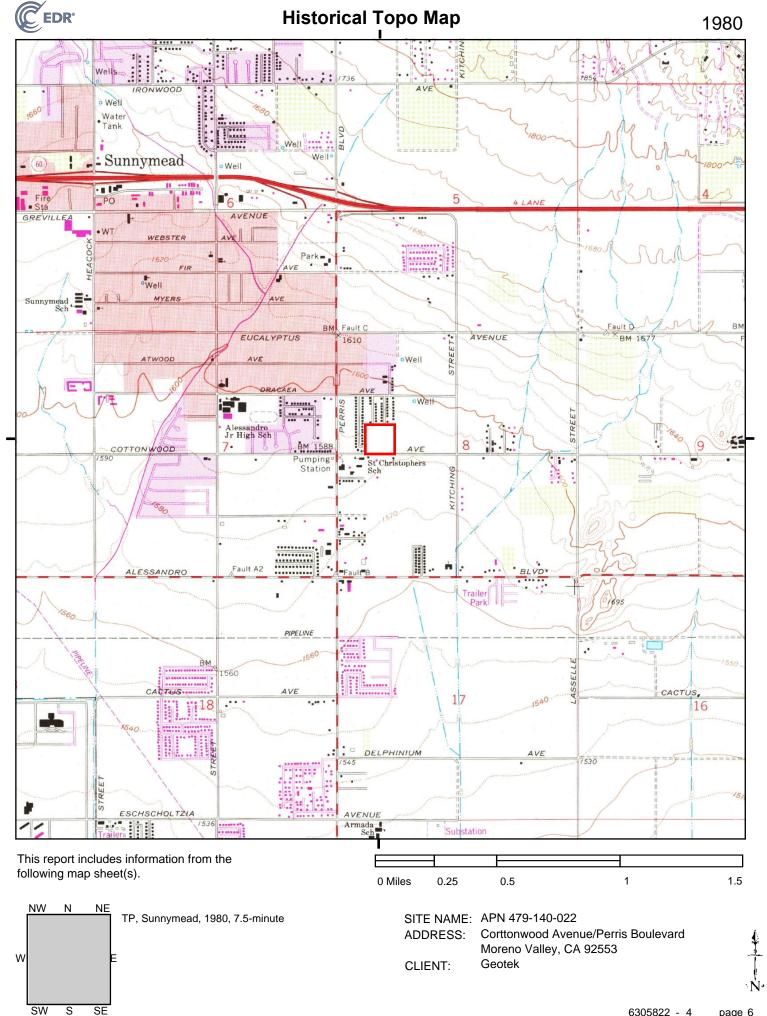
CLIENT:

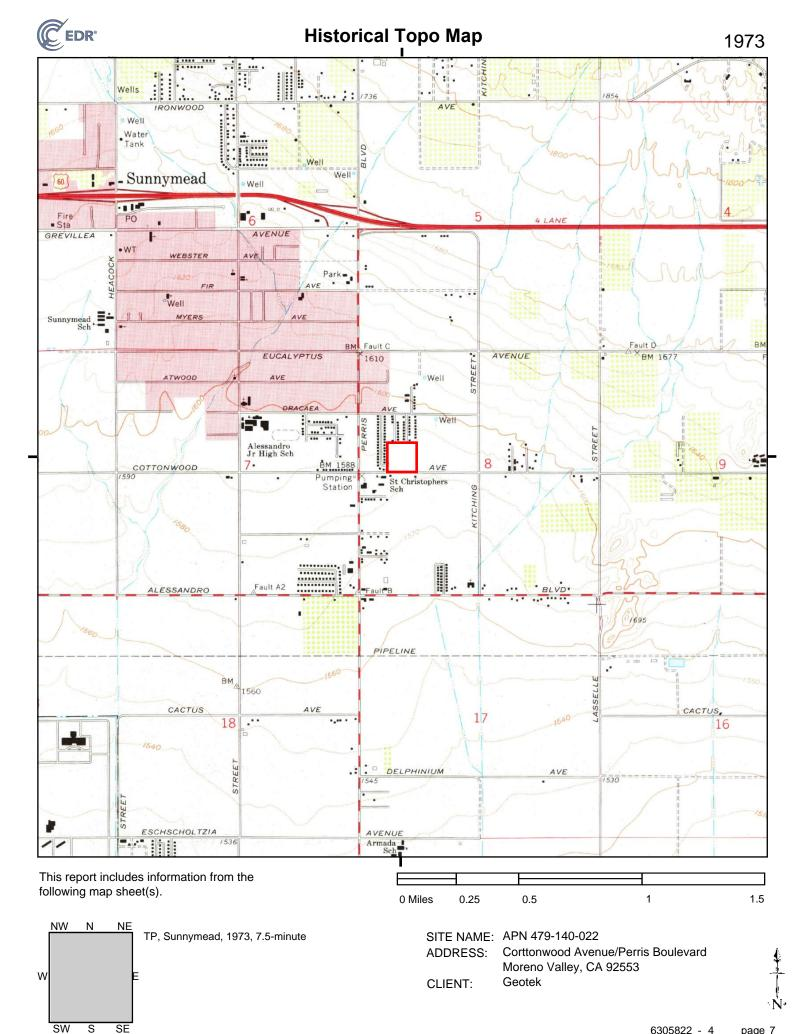
SW

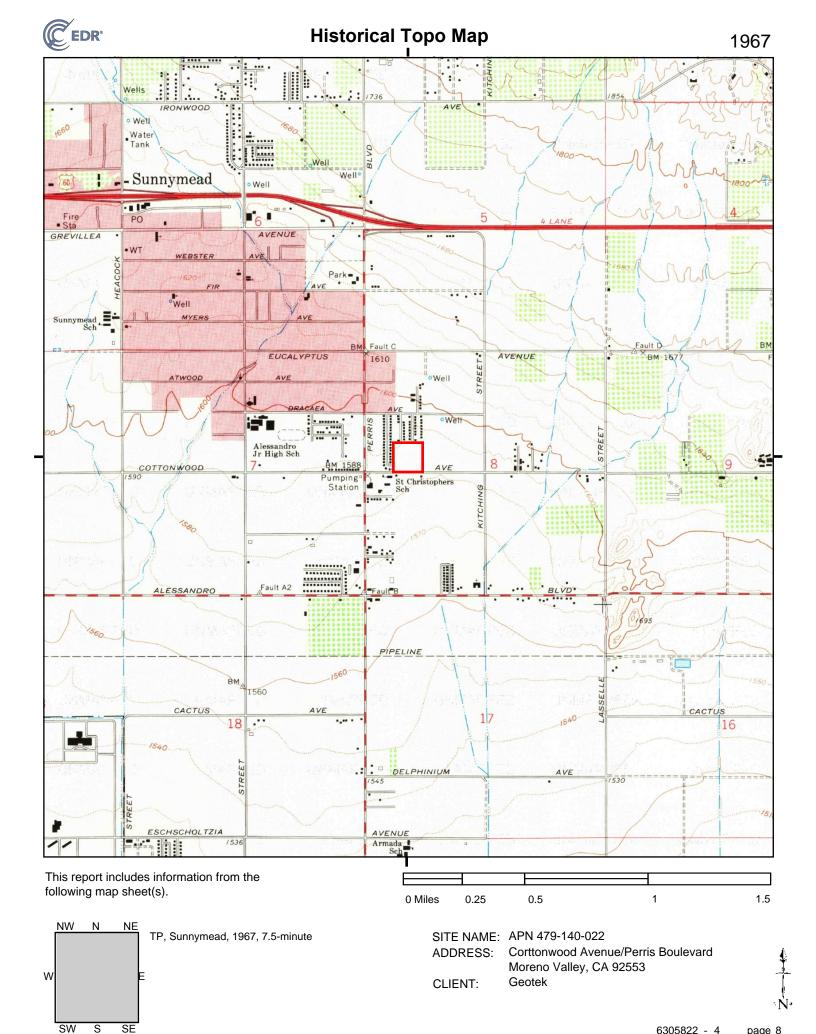
S

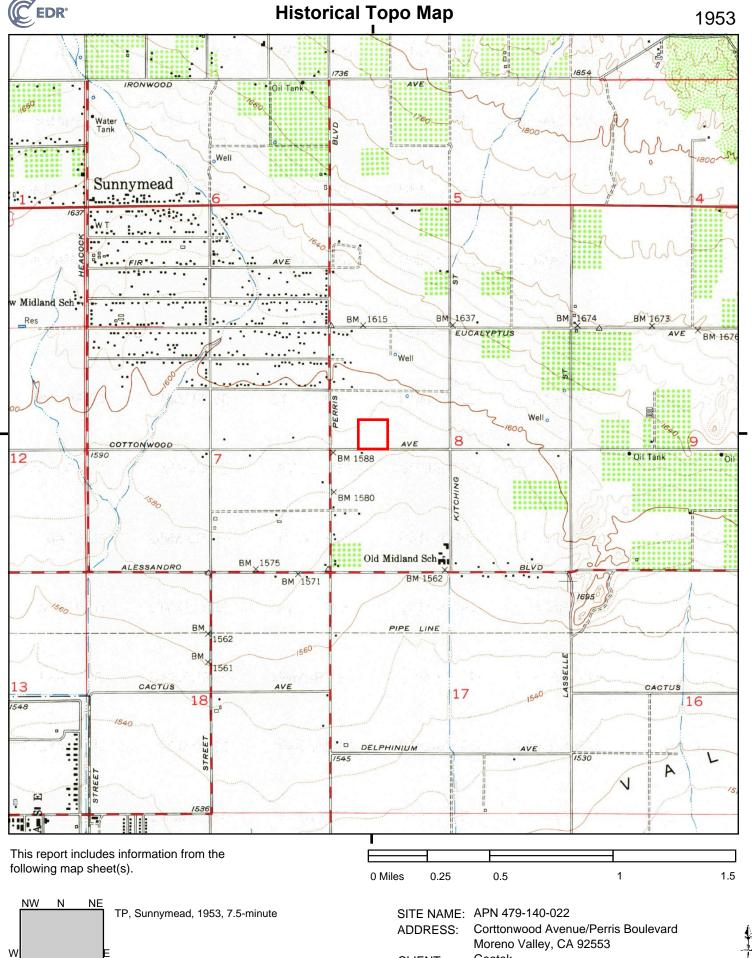
SE

Geotek

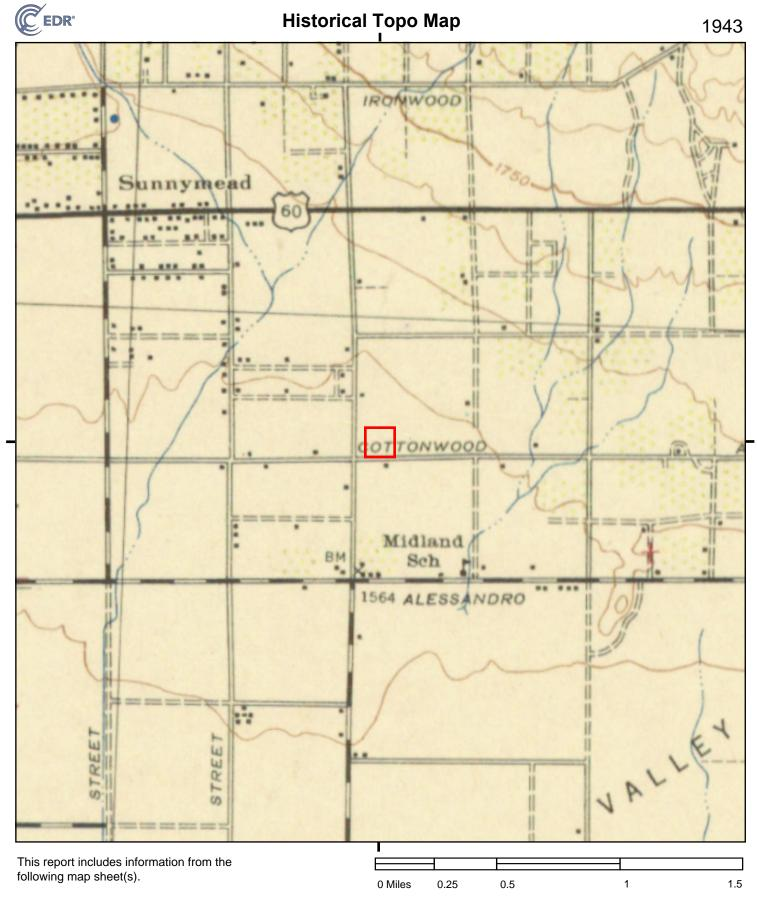












TP, PERRIS, 1943, 15-minute W SW

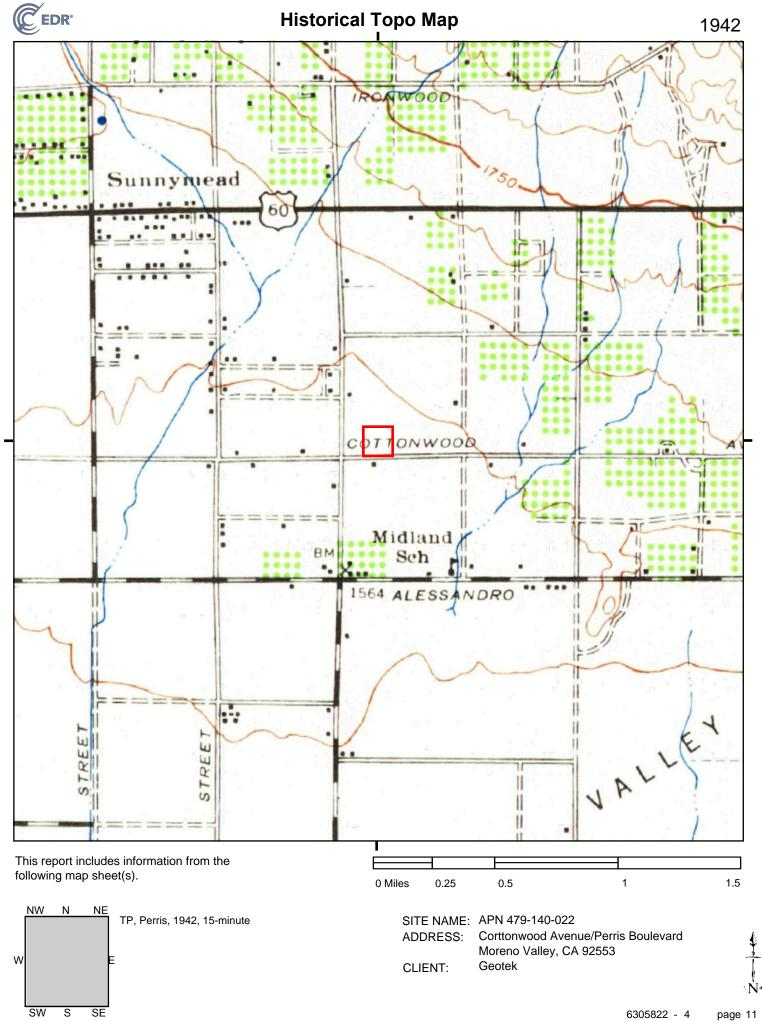
S

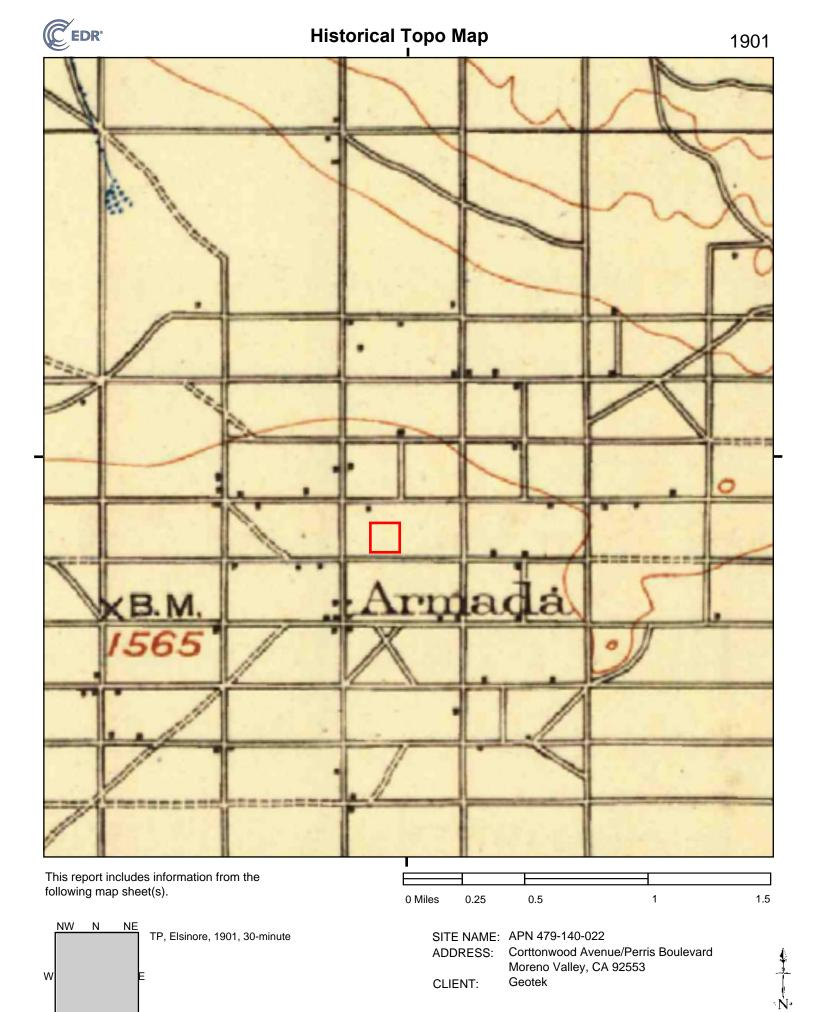
SITE NAME: APN 479-140-022

Corttonwood Avenue/Perris Boulevard ADDRESS:

Moreno Valley, CA 92553

Geotek CLIENT:





6305822 - 4 page 12

#### **USER QUESTIONNAIRE**

#### INTRODUCTION

In order to qualify for one of the Landowner Liability Protections offered by the Small Business Liability Relief and Brownfields Revitalization Act of 2002, the user must provide the following information (if available) to the environmental professional. Failure to provide this information could result in a determination that "all appropriate inquiry" is not complete.

(I) Are you aware of any environmental cleanup liens against the property that are filed or recorded under federal, tribal, state or local law?

CIRCLE YES of NO

If yes, please explain in detail.

(2) Are you aware of any Act Use Limitations (AUL), such as engineering controls, land use restrictions or institutional controls that are in place at the site and/or have been filed or recorded in a registry under federal, tribal, state or local law?

YES or NO

If yes, please explain.

(3) As the *user* of this Environmental Site Assessment (ESA) do you have any specialized knowledge or familiarity related to the *property* or nearby properties? For example, are you involved in the same line of business as the current or former *occupants* of the *property* or its neighboring *property*, so that you may have specific knowledge of the chemicals and processes used by this type of business?

YES of NO



If yes, please explain.

(4) Does the purchase price being paid for this *property* reasonably reflect the fair market value of the *property*?

YES r NO

If you believe that there is a difference, have you considered whether the lower purchase price is because contamination is known or believed to be present at the property?

YES of NO

If yes, please explain.

- (5) Are you aware of commonly known or *reasonably* ascertainable information that would help the *environment professional* to identify conditions pinpointing releases or threaten releases of hazardous materials and/ or chemicals? For example, as user,
  - (a.) Do you know of any past uses of the property? YES of NO
  - (b.) Do you know of specific chemicals that are present or once were present at the property? YES of NO
  - (c.) Do you know of any chemical spills or any other chemical releases that have taken place at the *property?* YES of NO
  - (d.) Do you know of any environmental cleanups that have taken place at the *property*? YES of NO



# Citivest Commercial Investments, LLC Moreno Valley, Riverside County, California Proposal for Phase I Environmental Site Assessment

Proposal No. P-1203720-CR December 14, 2020 Page 8

(6) As the user of this Environmental Site Assessment (ESA), based on your knowledge and experience related to the *property* are there any *obvious* indicators that point to the presence or likely presence of a contamination at the *property*?

YES of NO

If yes, please explain.

Completed By Al Marshall
Print Name





1111 E. Katella Avenue, Suite 120

Orange, CA 92867 Title Officer: Clive Virata Title Phone: (714) 516-6700 Title Email: Unit66@pct.com Title Order No.: 10126057-OCT-CV

#### Issuing Policies of Commonwealth Land Title Insurance Company

ORDER NO: 10126057--

Proposed Lender:

Broadway Escrow 4340 Von Karman Avenue #285 Newport Beach, CA 92660 Attn: Chrissy Morales

Proposed Loan Amount: Loan No.:

Your Reference No.: 004402-CM

Phone: Fax:

Escrow Email: cmorales@broadwayescrow.net

PROPERTY: 00 Vacant Land, Moreno Valley, CA 92553

#### PRELIMINARY REPORT

In response to the application for a policy of title insurance referenced herein, Pacific Coast Title Company hereby reports that it is prepared to issue, or cause to be issued, as of the date hereof, a policy or policies of title insurance describing the land and the estate or interest therein hereinafter set forth, insuring against loss which may be sustained by reason of any defect, lien or encumbrance not shown or referred to as an exception herein or not excluded from coverage pursuant to the printed Schedules, Conditions and Stipulations or Conditions of said policy forms.

The printed Exceptions and Exclusions from the coverage and Limitations on Covered Risks of said policy or policies are set forth in Attachment One. The policy to be issued may contain an arbitration clause. When the Amount of Insurance is less than that set forth in the arbitration clause, all arbitrable matters shall be arbitrated at the option of either the Company or the Insured as the exclusive remedy of the parties. Limitations on Covered Risks applicable to the CLTA and ALTA Homeowner's Policies of Title Insurance which establish a Deductible Amount and a Maximum Dollar Limit of Liability for certain coverages are also set forth in Attachment One. Copies of the policy forms should be read. They are available from the office which issued this report.

This report (and any supplements or amendments hereto) is issued solely for the purpose of facilitating the issuance of a policy of title insurance and no liability is assumed hereby. If it is desired that liability be assumed prior to the issuance of a policy of title insurance, a Binder or Commitment should be requested.

The policy(s) of title insurance to be issued hereunder will be policy(s) of Commonwealth Land Title Insurance Company, a Nebraska Corporation.

Please read the exceptions shown or referred to herein and the exceptions and exclusions set forth in Attachment One of this report carefully. The exceptions and exclusions are meant to provide you with notice of matters which are not covered under the terms of the title insurance policy and should be carefully considered.

It is important to note that this preliminary report is not a written representation as to the condition of title and may not list all liens, defects and encumbrances affecting title to the land.

Pacific Coast Title Company Countersigned:

Commonwealth Land Title Insurance Company

Authorized Officer or Agent

ATTEST

Michael Gravelle



#### PRELIMINARY REPORT

EFFECTIVE DATE: September 12, 2019 at 7:30 a.m.

The form of policy or policies of title insurance contemplated by this report is:

CLTA Standard Coverage Policy CLTA Standard Coverage Policy

1. THE ESTATE OR INTEREST IN THE LAND HEREINAFTER DESCRIBED OR REFERRED TO COVERED BY THIS REPORT IS:

A FEE

2. TITLE TO SAID ESTATE OR INTEREST AT THE DATE HEREOF IS VESTED IN:

COTTONWOOD 939 LLC, A LIMITED LIABILITY COMPANY

3. THE LAND REFERRED TO IN THIS REPORT IS DESCRIBED AS FOLLOWS:

SEE EXHIBIT A ATTACHED HERETO AND MADE A PART HEREOF.

PACIFIC COAST TITLE COMPANY TITLE NO.: 10126057-OCT-CV

#### LEGAL DESCRIPTION

#### **EXHIBIT A**

THE LAND REFERRED TO HEREIN BELOW IS SITUATED IN THE CITY OF MORENO VALLEY, COUNTY OF RIVERSIDE, STATE OF CALIFORNIA, AND IS DESCRIBED AS FOLLOWS:

LOT 6, BLOCK 73, MAP NO. 1, BEAR VALLEY AND ALESSANDRO DEVELOPMENT CO., TOGETHER WITH THAT PORTION OF COTTONWOOD AVENUE WITHIN SAID BLOCK LYING BETWEEN THE SOUTHERLY PROLONGATION OF THE EAST AND WEST LINES OF SAID LOT, AS PER MAP RECORDED IN BOOK 11, PAGE(S) 10, OF MAPS, IN THE OFFICE OF THE COUNTY RECORDER OF RIVERSIDE COUNTY.

APN: 479-140-022-1

TITLE NO.: 10126057-OCT-CV

## AT THE DATE HEREOF, ITEMS TO BE CONSIDERED AND EXCEPTIONS TO COVERAGE IN ADDITION TO THE PRINTED EXCEPTIONS AND EXCLUSIONS IN SAID POLICY FORM WOULD BE AS FOLLOWS:

- 1. Property taxes, which are a lien not yet due and payable, including any assessments collected with taxes to be levied for the fiscal year 2019-2020.
- 2. Note: Property taxes for the fiscal year shown below are PAID. For proration purposes the amounts were:

Tax Identification No.: 479-140-022-1

Fiscal Year: 2018-2019 1st Installment: \$4,001.03 2nd Installment: \$4,001.03

Exemption: \$0.00 Land: \$687,255.00 Improvements: \$0.00 Personal Property: \$0.00 Code Area: 021-330

- 3. The lien of supplemental taxes, if any, assessed pursuant to the provisions of Chapter 3.5 (Commencing with Section 75) of the Revenue and Taxation Code of the State of California.
- 4. Water rights, claims or title to water, whether or not disclosed by the public records.
- 5. An easement over said land for pipelines, ditches flumes, and rights incidental thereto, as shown by Map Book 11, Page 10, records of San Bernardino County, as reserved,

To: The Bear Valley and Alessandro Development Company

6. Easement(s) for the purpose(s) shown below and rights incidental thereto, as granted in a document:

Granted to: Southern California Gas Company, a Corporation

Purpose: Pipe lines

Recording Date: July 10, 1953

Recording No.: in Book 1490, Page 177, Official Records

Affects: The land

No representation is made as to the present ownership of said easement

7. Easement(s) for the purpose(s) shown below and rights incidental thereto, as granted in a document:

Granted to: Eastern Municipal Water District

Purpose: Conduit

Recording Date: March 4, 1955

Recording No.: in Book 1702, Page 559, Official Records

Affects: Said land

No representation is made as to the present ownership of said easement

And as set out in Memo of Agreement and in Supplemental Agreement recorded March 4, 1955 <u>in Book 1702</u>, Pages 467 and <u>552</u>, respectively, Official Records, and by deed recorded November 12, 1969 Instrument No. <u>115832</u>, Official Records

8. Easement(s) for the purpose(s) shown below and rights incidental thereto, as granted in a document:

Granted to: Eastern Municipal Water District

Purpose: Sewage transmission and collection facilities

Recording Date: February 6, 1967 Recording No.: 9879, Official Records

Affects: Said land

No representation is made as to the present ownership of said easement

9. Covenants, conditions and restrictions but omitting any covenants or restrictions, if any, including but not limited to those based upon race, color, religion, sex, sexual orientation, familial status, marital status, disability, handicap, national origin, ancestry, or source of income, as set forth in applicable state or federal laws, except to the extent that said covenant or restriction is permitted by applicable law, as set forth in the document

Recording Date: September 24, 1969 Recording No: 98071, Official Records

Modification(s) of said covenants, conditions and restrictions

Recording Date: April 5, 1972

Recording No.: 44054, Official Records

10. Easement(s) for the purpose(s) shown below and rights incidental thereto, as granted in a document:

Granted to: Ronald E. Tendler and Carrie J. Tendler, Trustees of the Tendler Trust dated May 14, 1990 as

amended and restated December 29th, 1998

Purpose: Road, utility, drainage and construction purposes

Recording Date: October 1, 2004

Recording No.: 2004-0783790, Official Records

Affects: The land

No representation is made as to the present ownership of said easement

TITLE NO.: 10126057-OCT-CV

ESCROW NO.: TITLE NO.: 10126057-OCT-CV

11. A deed of trust to secure an indebtedness in the amount shown below,

Amount: \$500,000.00 Dated: July 6, 2016

Trustor/Grantor: Cottonwood 939, LLC, a California Limited Liability Company

Trustee: Worldwide Lenders, Inc., a Delaware Corporation Beneficiary: Val-Chris Investments, Inc., a California Corporation

Loan No.: 11266

Recording Date: July 19, 2016

Recording No.: 2016-0301060, Official Records

This Company will require that the original note, the original deed of trust and a properly executed request for full reconveyance together with appropriate documentation (i.e., copy of trust, partnership agreement or corporate resolution) be in this office prior to the close of this transaction if the abovementioned item is to be paid through this transaction or deleted from a policy of title insurance.

Any demands submitted to us for payoff must be signed by all beneficiaries as shown on said deed of trust, and/or any assignments thereto. In the event said demand is submitted by an agent of the beneficiary(s), we will require the written approval of the demand by the beneficiary(s). Servicing agreements do not constitute approval for the purposes of this requirement.

If no amounts remain due under the obligation a zero balance demand will be required along with the reconveyance documents.

In addition, we require the written approval of said demand by the trustor(s) on said deed of trust or the current owners if applicable.

An assignment of the beneficial interest under said deed of trust which names:

Assignee: Avalon, LP, a California Limited Partnership

Loan No.: 11266

Recording Date: July 19, 2016

Recording No.: 2016-0301061, Official Records

TITLE NO.: 10126057-OCT-CV

12. The Company will require the following documents for review prior to the issuance of any title assurance predicated upon a conveyance or encumbrance from the entity named below:

Limited Liability Company: Cottonwood 939 LLC, a Limited Liability Company

- a) A copy of its operating agreement, if any, and any and all amendments, supplements and/or modifications thereto, certified by the appropriate manager or member
- b) If a domestic Limited Liability Company, a copy of its Articles of Organization and all amendments thereto with the appropriate filing stamps
- c) If the Limited Liability Company is member-managed, a full and complete current list of members certified by the appropriate manager or member
- d) If the Limited Liability Company was formed in a foreign jurisdiction, evidence, satisfactory to the Company, that it was validly formed, is in good standing and authorized to do business in the state of origin
- e) If less than all members, or managers, as appropriate, will be executing the closing documents, furnish evidence of the authority of those signing.

The Company reserves the right to add additional items or make further requirements after review of the requested documentation.

- 13. Matters which may be disclosed by an inspection and/or by a correct ALTA/ACSM Land Title Survey of said Land that is satisfactory to the Company, and/or by inquiry of the parties in possession thereof.
- 14. An inspection of said Land has been ordered; upon its completion the Company reserves the right to except additional items and/or make additional requirements.

#### **END OF ITEMS**

TITLE NO.: 10126057-OCT-CV

- 1. Note: None of the items shown in this report will cause the Company to decline to attach CLTA Endorsement Form 100 to an Extended Coverage Loan Policy, when issued.
- 2. Note: There are NO conveyances affecting said Land recorded within 24 months of the date of this report.

**NOTES** 

- 3. Note: The policy of title insurance will include an arbitration provision. The Company or the insured may demand arbitration. Arbitrable matters may include, but are not limited to, any controversy or claim between the Company and the insured arising out of or relating to this policy, any service of the Company in connection with its issuance or the breach of a policy provision or other obligation. Please ask your escrow or title officer for a sample copy of the policy to be issued if you wish to review the arbitration provisions and any other provisions pertaining to your Title Insurance coverage.
- 4. Note: Amended Civil Code Section 2941, which becomes effective on January 1, 2002, sets the fee for the processing and recordation of the reconveyance of each Deed of Trust being paid off through this transaction at \$45.00. The reconveyance fee must be clearly set forth in the Beneficiary's Payoff Demand Statement ("Demand"). In addition, an assignment or authorized release of that fee, from the Beneficiary to the Trustee of record, must be included. An example of the required language is as follows:

"The Beneficiary identified above hereby assigns, releases or transfers to the Trustee of record, the sum of \$45.00, included herein as 'Reconveyance Fees', for the processing and recordation of the Reconveyance of the Deed of Trust securing the indebtedness covered hereby, and the escrow company or title company processing this pay-off is authorized to deduct the Reconveyance Fee from this Demand and forward said fee to the Trustee of record or the successor Trustee under the Trust Deed to be paid off in full."

In the event that the reconveyance fee and the assignment, release or transfer thereof are not included within the demand statement, then Pacific Coast Title Company may decline to process the reconveyance and will be forced to return all documentation directly to the Beneficiary for compliance with the requirements of the revised statute.

- 5. If a county recorder, title insurance company, escrow company, real estate broker, real estate agent or association provides a copy of a declaration, governing document or deed to any person, California law requires that the document provided shall include a statement regarding any unlawful restrictions. Said statement is to be in at least 14-point bold face type and may be stamped on the first page of any document provided or included as a cover page attached to the requested document. Should a party to this transaction request a copy of any document reported herein that fits this category, the statement is to be included in the manner described.
- 6. Notice: Please be aware that due to the conflict between federal and state laws concerning the cultivation, distribution, manufacture or sale of marijuana, the Company is not able to close or insure any transaction involving Land that is associated with these activities.

#### WIRE INSTRUCTIONS

TITLE NO.: 10126057-OCT-CV

When funds are wired to Pacific Coast Title Company, please use the instructions below:

Nano Banc, 7700 Irvine Center Drive, Suite 700, Irvine, CA 92618	ABA (Routing) Number: Account Number: Account Name: Credit: Reference:	122245251 6100101033 Pacific Coast Title Company Pacific Coast Title Company - OCT 10126057

The policy(s) of title insurance to be issued hereunder will be policy(s) of Commonwealth Land Title Insurance Company, a Nebraska corporation.

Funds received by this Company via wire transfer may be disbursed upon receipt. Funds received by this company via cashier's check or tellers check may be disbursed on the next business day after the day of deposit. If escrow funds (including shortage checks) are disbursed to this company other than by wire transfer, cashier's check or teller's check, disbursement and/or closing will be delayed 3 to 7 business days. Questions concerning deposit and/or disbursement of escrow and sub-escrow funds and recording should be directed to your title officer, escrow officer or loan payoff officer.

Outgoing wire transfers will not be authorized until we have confirmation of our recording and one (1) of the following:

- A We have received confirmation of the respective incoming wire.
- B. Collection of a deposited check.

#### PAYOFF INFORMATION

NOTE: This Company DOES require current beneficiary demands prior to closing. If the demand is expired and a current demand cannot be obtained, our requirements will be as follows:

If this Company accepts a verbal update on the demand, we may hold an amount equal to one monthly mortgage payment. This hold will be over and above the verbal hold the lender may have stipulated.

If this Company cannot obtain a verbal update on the demand, we will either pay off of the expired demand, or wait for the amended demand, at the discretion of the escrow.

NOTE: to avoid delays at the time of closing, if the above deed of trust is an Equity Line/Line of Credit, it will be necessary that all checks, passbooks, credit cards together with instructions to close the account be submitted to the Company prior to the close of this transaction.

In order to expedite compliance with the above, please do the following:

#### Borrower(s):

- a) Sign and return the Equity Line/Credit Line Affidavit provided with the report,
- b) Request that the account be frozen.

#### Settlement:

- a) Obtain a statement from the lender that no advances have been made after the issuance of the demand for payoff, and
- b) Upon delivery of the payoff check, a full reconveyance must be obtained.

Please be advised that the difference between the principal balance on an issued demand and the maximum principal allowed may be held for up to 10 working days if the above requirements are not met.

#### **END OF NOTES**

Clive Virata / SE

## PACIFIC COAST TITLE COMPANY PRIVACY NOTICE

Pacific Coast Title Company, ("PCT") respect and are committed to protecting your privacy. This Privacy Notice lets you know how and for what purposes your Personal Information (as defined herein) is being collected, processed and used by PCT. We pledge that we will take reasonable steps to ensure that your Personal Information will only be used in ways that are in compliance with this Privacy Notice. The provision of this Privacy Notice to you does not create any express or implied relationship, or create any express or implied duty or other obligation, between Pacific Coast Title Company and you. See also No Representations or Warranties below.

This Privacy Notice is only in effect for any generic information and Personal Information collected and/or owned by PCT, including collection through any PCT website and any online features, services and/or programs offered by PCT (collectively, the "Website"). This Privacy Notice is not applicable to any other web pages, mobile applications, social media sites, email lists, generic information or Personal Information collected and/or owned by any entity other than PCT.

#### **How Information is Collected**

The types of personal information PCT collects may include, among other things (collectively, "Personal Information"): (1) contact information (*e.g.*, name, address, phone number, email address); (2) demographic information (*e.g.*, date of birth, gender marital status); (3) Internet protocol (or IP) address or device ID/UDID; (4) social security number (SSN), student ID (SIN), driver's license, passport, and other government ID numbers; (5) financial account information; and (6) information related to offenses or criminal convictions.

In the course of our business, we may collect Personal Information about you from the following sources:

- Applications or other forms we receive from you or your authorized representative;
- Information we receive from you through the Website;
- Information about your transactions with or services performed by us, our affiliates, or others; and
- From consumer or other reporting agencies and public records maintained by governmental entities that we either obtain directly from those entities, or from our affiliates or others.

#### Additional Ways Information is Collected Through the Website

Browser Log Files. Our servers automatically log each visitor to the Website and collect and record certain information about each visitor. This information may include IP address, browser language, browser type, operating system, domain names, browsing history (including time spent at a domain, time and date of your visit), referring/exit web pages and URLs, and number of clicks. The domain name and IP address reveal nothing personal about the user other than the IP address from which the user has accessed the Website.

Cookies. From time to time, PCT or other third parties may send a "cookie" to your computer. A cookie is a small piece of data that is sent to your Internet browser from a web server and stored on your computer's hard drive and that can be re-sent to the serving website on subsequent visits. A cookie, by itself, cannot read other data from your hard disk or read other cookie files already on your computer. A cookie, by itself, does not damage your system. We, our advertisers and other third parties may use cookies to identify and keep track of, among other things, those areas of the Website and third party websites that you have visited in the past in order to enhance your next visit to the Website. You can choose whether or not to accept cookies by changing the settings of your Internet browser, but some functionality of the Website may be impaired or not function as intended. See the Third Party Opt Out section below.

Web Beacons. Some of our web pages and electronic communications may contain images, which may or may not be visible to you, known as Web Beacons (sometimes referred to as "clear gifs"). Web Beacons collect only limited information that includes a cookie number; time and date of a page view; and a description of the page on which the Web Beacon resides. We may also carry Web Beacons placed by third

party advertisers. These Web Beacons do not carry any Personal Information and are only used to track usage of the Website and activities associated with the Website. See the Third Party Opt Out section below.

Unique I dentifier. We may assign you a unique internal identifier to help keep track of your future visits. We may use this information to gather aggregate demographic information about our visitors, and we may use it to personalize the information you see on the Website and some of the electronic communications you receive from us. We keep this information for our internal use, and this information is not shared with others

Third Party Opt Out. Although we do not presently, in the future we may allow third-party companies to serve advertisements and/or collect certain anonymous information when you visit the Website. These companies may use non-personally identifiable information (e.g., click stream information, browser type, time and date, subject of advertisements clicked or scrolled over) during your visits to the Website in order to provide advertisements about products and services likely to be of greater interest to you. These companies typically use a cookie or third party Web Beacon to collect this information, as further described above. Through these technologies, the third party may have access to and use non-personalized information about your online usage activity.

You can opt-out of certain online behavioral services through any one of the ways described below. After you opt-out, you may continue to receive advertisements, but those advertisements will no longer be as relevant to you.

- You can opt-out via the Network Advertising Initiative industry opt-out at <a href="http://www.networkadvertising.org/">http://www.networkadvertising.org/</a>.
- You can opt-out via the Consumer Choice Page at www.aboutads.info.
- For those in the U.K., you can opt-out via the IAB UK's industry opt-out at <u>www.youronlinechoices.com</u>.
- You can configure your web browser (Chrome, Firefox, Internet Explorer, Safari, etc.) to delete and/or control the use of cookies.

More information can be found in the Help system of your browser. Note: If you opt-out as described above, you should not delete your cookies. If you delete your cookies, you will need to opt-out again.

#### **Use of Personal Information**

Information collected by PCT is used for three main purposes:

- To provide products and services to you or one or more third party service providers (collectively, "Third Parties") who are obtaining services on your behalf or in connection with a transaction involving you.
- To improve our products and services that we perform for you or for Third Parties.
- To communicate with you and to inform you about PCT's, PCT's affiliates and third parties' products and services.

#### When Information Is Disclosed By PCT

We may provide your Personal Information (excluding information we receive from consumer or other credit reporting agencies) to various individuals and companies, as permitted by law, without obtaining your prior authorization. Such laws do not allow consumers to restrict these disclosures. Disclosures may include, without limitation, the following:

 To agents, brokers, representatives, or others to provide you with services you have requested, and to enable us to detect or prevent criminal activity, fraud, material misrepresentation, or nondisclosure in connection with an insurance transaction;

- To third-party contractors or service providers who provide services or perform marketing services or other functions on our behalf;
- To law enforcement or other governmental authority in connection with an investigation, or civil or criminal subpoenas or court orders; and/or
- To lenders, lien holders, judgment creditors, or other parties claiming an encumbrance or an interest in title whose claim or interest must be determined, settled, paid or released prior to a title or escrow closing.

In addition to the other times when we might disclose information about you, we might also disclose information when required by law or in the good-faith belief that such disclosure is necessary to: (1) comply with a legal process or applicable laws; (2) enforce this Privacy Notice; (3) respond to claims that any materials, documents, images, graphics, logos, designs, audio, video and any other information provided by you violates the rights of third parties; or (4) protect the rights, property or personal safety of PCT, its users or the public.

We maintain reasonable safeguards to keep the Personal Information that is disclosed to us secure. We provide Personal Information and non-Personal Information to our subsidiaries, affiliated companies, and other businesses or persons for the purposes of processing such information on our behalf and promoting the services of our trusted business partners, some or all of which may store your information on servers outside of the United States. We require that these parties agree to process such information in compliance with our Privacy Notice or in a similar, industry-standard manner, and we use reasonable efforts to limit their use of such information and to use other appropriate confidentiality and security measures. The use of your information by one of our trusted business partners may be subject to that party's own Privacy Notice. We do not, however, disclose information we collect from consumer or credit reporting agencies with our affiliates or others without your consent, in conformity with applicable law, unless such disclosure is otherwise permitted by law.

We also reserve the right to disclose Personal Information and/or non-Personal Information to take precautions against liability, investigate and defend against any third-party claims or allegations, assist government enforcement agencies, protect the security or integrity of the Website, and protect the rights, property, or personal safety of PCT, our users or others.

We reserve the right to transfer your Personal Information, as well as any other information, in connection with the sale or other disposition of all or part of the PCT business and/or assets. We also cannot make any representations regarding the use or transfer of your Personal Information or other information that we may have in the event of our bankruptcy, reorganization, insolvency, receivership or an assignment for the benefit of creditors, and you expressly agree and consent to the use and/or transfer of your Personal Information or other information in connection with a sale or transfer of some or all of our assets in any of the above described proceedings. Furthermore, we cannot and will not be responsible for any breach of security by any third parties or for any actions of any third parties that receive any of the information that is disclosed to us.

#### Information From Children

We do <u>not</u> collect Personal Information from any person that we know to be under the age of thirteen (13). Specifically, the Website is not intended or designed to attract children under the age of thirteen (13). You affirm that you are either more than 18 years of age, or an emancipated minor, or possess legal parental or guardian consent, and are fully able and competent to enter into the terms, conditions, obligations, affirmations, representations, and warranties set forth in this Privacy Notice, and to abide by and comply with this Privacy Notice. In any case, you affirm that you are over the age of 13, as THE WEBSITE IS NOT INTENDED FOR CHILDREN UNDER 13 THAT ARE UNACCOMPANIED BY HIS OR HER PARENT OR LEGAL GUARDIAN.

Parents should be aware that PCT's Privacy Notice will govern our use of Personal Information, but also that information that is voluntarily given by children – or others – in email exchanges, bulletin boards or the like may be used by <a href="https://example.com/others/bc/">other parties</a> to generate unsolicited communications. PCT

encourages all parents to instruct their children in the safe and responsible use of their Personal Information while using the Internet.

#### Privacy Outside the Website

The Website may contain various links to other websites, including links to various third party service providers. PCT is not and cannot be responsible for the privacy practices or the content of any of those other websites. Other than under agreements with certain reputable organizations and companies, and except for third party service providers whose services either we use or you voluntarily elect to utilize, we do not share any of the Personal Information that you provide to us with any of the websites to which the Website links, although we may share aggregate, non-Personal Information with those other third parties. Please check with those websites in order to determine their privacy policies and your rights under them

#### **European Union Users**

If you are a citizen of the European Union, please note that we may transfer your Personal Information outside the European Union for use for any of the purposes described in this Privacy Notice. By providing PCT with your Personal Information, you consent to both our collection and such transfer of your Personal Information in accordance with this Privacy Notice.

#### Choices With Your Personal Information

Whether you submit Personal Information to PCT is entirely up to you. You may decide not to submit Personal Information, in which case PCT may not be able to provide certain services or products to you.

You may choose to prevent PCT from disclosing or using your Personal Information under certain circumstances ("opt out"). You may opt out of any disclosure or use of your Personal Information for purposes that are incompatible with the purpose(s) for which it was originally collected or for which you subsequently gave authorization by notifying us by one of the methods at the end of this Privacy Notice. Furthermore, even where your Personal Information is to be disclosed and used in accordance with the stated purposes in this Privacy Notice, you may elect to opt out of such disclosure to and use by a third party that is not acting as an agent of PCT. As described above, there are some uses from which you cannot opt-out.

Please note that opting out of the disclosure and use of your Personal Information as a prospective employee may prevent you from being hired as an employee by PCT to the extent that provision of your Personal Information is required to apply for an open position.

If PCT collects Personal Information from you, such information will not be disclosed or used by PCT for purposes that are incompatible with the purpose(s) for which it was originally collected or for which you subsequently gave authorization unless you affirmatively consent to such disclosure and use.

You may opt out of online behavioral advertising by following the instructions set forth above under the above section "Additional Ways That Information Is Collected Through the Website," subsection "Third Party Opt Out."

#### **Access and Correction**

To access your Personal Information in the possession of PCT and correct inaccuracies of that information in our records, please contact us in the manner specified at the end of this Privacy Notice. We ask individuals to identify themselves and the information requested to be accessed and amended before processing such requests, and we may decline to process requests in limited circumstances as permitted by applicable privacy legislation.

#### Your California Privacy Rights

Under California's "Shine the Light" law, California residents who provide certain personally identifiable information in connection with obtaining products or services for personal, family or household use are entitled to

request and obtain from us once a calendar year information about the customer information we shared, if any, with other businesses for their own direct marketing uses. If applicable, this information would include the categories of customer information and the names and addresses of those businesses with which we shared customer information for the immediately prior calendar year (e.g., requests made in 2015 will receive information regarding 2014 sharing activities).

To obtain this information on behalf of PCT, please send an email message to <a href="mailto:info@PCT.com">info@PCT.com</a> with "Request for California Privacy Information" in the subject line and in the body of your message. We will provide the requested information to you at your email address in response.

Please be aware that not all information sharing is covered by the "Shine the Light" requirements and only information on covered sharing will be included in our response.

Additionally, because we may collect your Personal Information from time to time, California's Online Privacy Protection Act requires us to disclose how we respond to "do not track" requests and other similar mechanisms. Currently, our policy is that we do not recognize "do not track" requests from Internet browsers and similar devices.

#### PCT Compliance with California Online Privacy Protection Act

For some websites which PCT or one of its companies owns, such as the Customer CareNet ("CCN"), PCT is acting as a third party service provider to a mortgage loan servicer. In those instances, we may collect certain information on behalf of that mortgage loan servicer for fulfilling a service to that mortgage loan servicer. For example, you may access CCN to complete a transaction with your mortgage loan servicer. During this transaction, the information which we may collect on behalf of the mortgage loan servicer is as follows:

- First and Last Name
- Property Address
- User Name
- Password
- Loan Number
- Social Security Number masked upon entry
- Email Address
- Three Security Questions and Answers
- IP Address

The information you submit is then transferred to your mortgage loan servicer by way of CCN.

The mortgage loan servicer is responsible for taking action or making changes to any consumer information submitted through this website. For example, if you believe that your payment or user information is incorrect, you must contact your mortgage loan servicer.

CCN does not share consumer information with third parties, other than those with which the mortgage loan servicer has contracted to interface with the CCN application.

All sections of the PCT Privacy Notice apply to your interaction with CCN, except for the sections titled Choices with Your Personal Information and Access and Correction. If you have questions regarding the choices you have with regard to your personal information or how to access or correct your personal information, you should contact your mortgage loan servicer.

#### No Representations or Warranties

By providing this Privacy Notice, Pacific Coast Title Company does not make any representations or warranties whatsoever concerning any products or services provided to you by its majority-owned subsidiaries. In addition, you also expressly agree that your use of the Website is at your

own risk. Any services provided to you by Pacific Coast Title Company and/or the Website are provided "as is" and "as available" for your use, without representations or warranties of any kind, either express or implied, unless such warranties are legally incapable of exclusion. Pacific Coast Title Company makes no representations or warranties that any services provided to you by it or the Website, or any services offered in connection with the Website are or will remain uninterrupted or error-free, that defects will be corrected, or that the web pages on or accessed through the Website, or the servers used in connection with the Website, are or will remain free from any viruses, worms, time bombs, drop dead devices, Trojan horses or other harmful components. Any liability of Pacific Coast Title Companyand your exclusive remedy with respect to the use of any product or service provided by Pacific Coast Title Company including on or accessed through the Website, will be the re-performance of such service found to be inadequate.

#### Your Consent To This Privacy Notice

By submitting Personal Information to PCT, you consent to the collection and use of information by us as specified above or as we otherwise see fit, in compliance with this Privacy Notice, unless you inform us otherwise by means of the procedure identified below. If we decide to change this Privacy Notice, we will make an effort to post those changes on the Website. Each time we collect information from you following any amendment of this Privacy Notice will signify your assent to and acceptance of its revised terms for all previously collected information and information collected from you in the future. We may use comments, information or feedback that you may submit in any manner that we may choose without notice or compensation to you.

If you have additional questions or comments, please let us know by sending your comments or requests to:

Pacific Coast Title Company
1111 East Katella Avenue, #120
Orange, CA 92620
Attn.: Executive Vice President
info@PCT.com

Copyright © 2015. Pacific Coast Title Company All Rights Reserved.

EFFECTIVE AS OF: MAY 1, 2015

TITLE NO.: 10126057-OCT-CV

#### Notice of Available Discounts

Pursuant to Section 2355.3 in Title 10 of the California Code of Regulations Fidelity National Financial, Inc. and its subsidiaries ("FNF") must deliver a notice of each discount available under our current rate filing along with the delivery of escrow instructions, a preliminary report or commitment. Please be aware that the provision of this notice does not constitute a waiver of the consumer's right to be charged the filed rate. As such, your transaction may not qualify for the below discounts.

You are encouraged to discuss the applicability of one or more of the below discounts with a Company representative. These discounts are generally described below; consult the rate manual for a full description of the terms, conditions and requirements for such discount. These discounts only apply to transactions involving services rendered by the FNF Family of Companies. This notice only applies to transactions involving property improved with a one-to-four family residential dwelling.

Not all discounts are offered by every FNF Company. The discount will only be applicable to the FNF Company as indicated by the named discount.

#### FNF Underwritten Title Companies

CTC - Chicago Title Company CLTC – Commonwealth Land Title Company

FNTC - Fidelity National Title Company

TICOR – Ticor Title Company of California

LTC - Lawyer's Title Company

#### Underwritten by FNF Underwriters

CTIC - Chicago Title Insurance Company

CLTIC – Commonwealth Land Title Insurance Company

FNTIC - Fidelity National Title Insurance Company

FNTCCA - Fidelity National Title Company of California FNTIC - Fidelity National Title Insurance Company

CTIC - Chicago Title Insurance Company

CLTIC - Commonwealth Land Title Insurance Company

#### **DISASTER LOANS (CTIC)**

The charge for a Lender's Policy (Standard or Extended coverage) covering the financing or refinancing by an owner of record, within twenty-four (24) months of the date of a declaration of a disaster area by the government of the United States or the State of California on any land located in said area, which was partially or totally destroyed in the disaster, will be fifty percent (50%) of the appropriate title insurance rate.

#### CHURCHES OR CHARITABLE NON-PROFITABLE ORGANIZATIONS (CTIC, FNTIC)

On properties used as a church or for charitable purposes within the scope of the normal activities of such entities, provided said charge is normally the church's obligation the charge for an owner's policy shall be fifty percent (50%) to seventy percent (70%) of the appropriate title insurance rate, depending on the type of coverage selected. The charge for a lender's policy shall be thirty-two percent (32%) to fifty percent (50%) of the appropriate title insurance rate, depending on the type of coverage selected.

#### ATTACHMENT ONE

#### CALIFORNIA LAND TITLE ASSOCIATION STANDARD COVERAGE POLICY – 1990

#### **EXCLUSIONS FROM COVERAGE**

The following matters are expressly excluded from the coverage of this policy and the Company will not pay loss or damage, costs, attorneys' fees or expenses which arise by reason of:

- Any law, ordinance or governmental regulation (including but not limited to building or zoning laws, ordinances, or regulations) restricting, regulating, prohibiting or relating (i) the occupancy, use, or enjoyment of the land; (ii) the character, dimensions or location of any improvement now or hereafter erected on the land; (iii) a separation in ownership or a change in the dimensions or area of the land or any parcel of which the land is or was a part; or (iv) environmental protection, or the effect of any violation of these laws, ordinances or governmental regulations, except to the extent that a notice of the enforcement thereof or a notice of a defect, lien, or encumbrance resulting from a violation or alleged violation affecting the land has been recorded in the public records at Date of Policy.
  - (b) Any governmental police power not excluded by (a) above, except to the extent that a notice of the exercise thereof or notice of a defect, lien or encumbrance resulting from a violation or alleged violation affecting the land has been recorded in the public records at Date of Policy.
- Rights of eminent domain unless notice of the exercise thereof has been recorded in the public records at Date of Policy, but not excluding from coverage any taking which has occurred prior to Date of Policy which would be binding on the rights of a purchaser for value without knowledge.
- Defects, liens, encumbrances, adverse claims or other matters:
  - (a) whether or not recorded in the public records at Date

- of Policy, but created, suffered, assumed or agreed to by the insured claimant;
- (b) not known to the Company, not recorded in the public records at Date of Policy, but known to the insured claimant and not disclosed in writing to the Company by the insured claimant prior to the date the insured claimant became an insured under this policy;
- (c) resulting in no loss or damage to the insured claimant;
- (d) attaching or created subsequent to Date of Policy; or
- (e) resulting in loss or damage which would not have been sustained if the insured claimant had paid value for the insured mortgage or for the estate or interest insured by this policy.
- 4. Unenforceability of the lien of the insured mortgage because of the inability or failure of the insured at Date of Policy, or the inability or failure of any subsequent owner of the indebtedness, to comply with the applicable doing business laws of the state in which the land is situated.
- Invalidity or unenforceability of the lien of the insured mortgage, or claim thereof, which arises out of the transaction evidenced by the insured mortgage and is based upon usury or any consumer credit protection or truth in lending law.
- 6. Any claim, which arises out of the transaction vesting in the insured the estate of interest insured by this policy or the transaction creating the interest of the insured lender, by reason of the operation of federal bankruptcy, state insolvency or similar creditors' rights laws.

#### EXCEPTIONS FROM COVERAGE - SCHEDULE B, PART I

This policy does not insure against loss or damage (and the Company will not pay costs, attorneys' fees or expenses) which arise by reason of:

- Taxes or assessments which are not shown as existing liens by the records of any taxing authority that levies taxes or assessments on real property or by the public records.
   Proceedings by a public agency which may result in taxes or assessments, or notices of such proceedings, whether or not shown by the records of such agency or by the public records.
- Any facts, rights, interests, or claims which are not shown by the public records but which could be ascertained by an inspection of the land or which may be asserted by persons in possession thereof.
- 3. Easements, liens or encumbrances, or claims thereof, not

- shown by the public records.
- 4. Discrepancies, conflicts in boundary lines, shortage in area, encroachments, or any other facts which a correct survey would disclose, and which are not shown by the public records
- (a) Unpatented mining claims; (b) reservations or exceptions in patents or in Acts authorizing the issuance thereof; (c) water rights, claims or title to water, whether or not the matters excepted under (a), (b) or (c) are shown by the public records.
- Any lien or right to a lien for services, labor or material not shown by the public records.

## CLTA HOMEOWNER'S POLICY OF TITLE INSURANCE (12-02-13) ALTA HOMEOWNER'S POLICY OF TITLE INSURANCE

#### **EXCLUSIONS**

In addition to the Exceptions in Schedule B, You are not insured against loss, costs, attorneys' fees, and expenses resulting from:

- 1. Governmental police power, and the existence or violation of those portions of any law or government regulation concerning:
  - a. building;
  - b. zoning;
  - c. land use;
  - d. improvements on the Land;
  - e. land division; and
  - f. environmental protection.

This Exclusion does not limit the coverage described in Covered Risk 8.a., 14, 15, 16, 18, 19, 20, 23 or 27.

- The failure of Your existing structures, or any part of them, to be constructed in accordance with applicable building codes. This Exclusion does not limit the coverage described in Covered Risk 14 or 15.
- The right to take the Land by condemning it. This Exclusion does not limit the coverage described in Covered Risk 17.
- 4. Risks:
  - that are created, allowed, or agreed to by You, whether or not they are recorded in the Public Records;
  - that are Known to You at the Policy Date, but not to Us, unless they are recorded in the Public Records at the Policy Date;

- c. that result in no loss to You; or
- that first occur after the Policy Date this does not limit the coverage described in Covered Risk 7, 8.e., 25, 26, 27 or 28
- 5. Failure to pay value for Your Title.
- 6. Lack of a right:
  - to any land outside the area specifically described and referred to in paragraph 3 of Schedule A; and
  - b. in streets, alleys, or waterways that touch the Land. This Exclusion does not limit the coverage described in Covered Risk 11 or 21.
- The transfer of the Title to You is invalid as a preferential transfer or as a fraudulent transfer or conveyance under federal bankruptcy, state insolvency, or similar creditors' rights laws.
- Contamination, explosion, fire, flooding, vibration, fracturing, earthquake, or subsidence.
- Negligence by a person or an Entity exercising a right to extract or develop minerals, water, or any other substances.

#### LIMITATIONS ON COVERED RISKS

Your insurance for the following Covered Risks is limited on the Owner's Coverage Statement as follows:

• For Covered Risk 16, 18, 19, and 21 Your Deductible Amount and Our Maximum Dollar Limit of Liability shown in Schedule A.

The deductible amounts and maximum dollar limits shown on Schedule A are as follows:

	Your Deductible Amount	Our Maximum Dollar Limit of Liability
Covered Risk 16:	1% of Policy Amount Shown in Schedule A or \$2,500.00 (whichever is less)	\$10,000.00
Covered Risk 18:	1% of Policy Amount Shown in Schedule A or \$5,000.00 (whichever is less)	\$25,000.00
Covered Risk 19:	1% of Policy Amount Shown in Schedule A or \$5,000.00 (whichever is less)	\$25,000.00
Covered Risk 21:	1% of Policy Amount Shown in Schedule A or \$2,500.00 (whichever is less)	\$5,000.00

#### 2006 ALTA LOAN POLICY (06-17-06) EXCLUSIONS FROM COVERAGE

The following matters are expressly excluded from the coverage of this policy, and the Company will not pay loss or damage, costs, attorneys' fees, or expenses that arise by reason of:

- (a) Any law, ordinance, permit, or governmental regulation (including those relating to building and zoning) restricting, regulating, prohibiting, or relating to
  - (i) the occupancy, use, or enjoyment of the Land;
  - the character, dimensions, or location of any improvement erected on the Land;
  - (iii) the subdivision of land; or
  - (iv) environmental protection;
  - or the effect of any violation of these laws, ordinances, or governmental regulations. This Exclusion 1(a) does not modify or limit the coverage provided under Covered Risk 5.
  - (b) Any governmental police power. This Exclusion 1(b) does not modify or limit the coverage provided under Covered Risk 6.
- Rights of eminent domain. This Exclusion does not modify or limit the coverage provided under Covered Risk 7 or 8.
- Defects, liens, encumbrances, adverse claims, or other matters
  - (a) created, suffered, assumed, or agreed to by the Insured Claimant;
  - (b) not Known to the Company, not recorded in the Public Records at Date of Policy, but Known to the Insured Claimant and not disclosed in writing to the Company by the Insured Claimant prior to the date the Insured Claimant became an Insured under this policy;

- (c) resulting in no loss or damage to the Insured Claimant;
- (d) attaching or created subsequent to Date of Policy (however, this does not modify or limit the coverage provided under Covered Risk 11, 13 or 14); or
- (e) resulting in loss or damage that would not have been sustained if the Insured Claimant had paid value for the Insured Mortgage.
- Unenforceability of the lien of the Insured Mortgage because of the inability or failure of an Insured to comply with applicable doing-business laws of the state where the Land is situated.
- Invalidity or unenforceability in whole or in part of the lien
  of the Insured Mortgage that arises out of the transaction
  evidenced by the Insured Mortgage and is based upon
  usury or any consumer credit protection or truth-in-lending
  law.
- Any claim, by reason of the operation of federal bankruptcy, state insolvency, or similar creditors' rights laws, that the transaction creating the lien of the Insured Mortgage, is
  - (a) a fraudulent conveyance or fraudulent transfer, or
  - (b) a preferential transfer for any reason not stated in Covered Risk 13(b) of this policy.
- Any lien on the Title for real estate taxes or assessments imposed by governmental authority and created or attaching between Date of Policy and the date of recording of the Insured Mortgage in the Public Records. This Exclusion does not modify or limit the coverage provided under Covered Risk 11(b).

The above policy form may be issued to afford either Standard Coverage or Extended Coverage. In addition to the above Exclusions from Coverage, the Exceptions from Coverage in a Standard Coverage policy will also include the following Exceptions from Coverage:

#### **EXCEPTIONS FROM COVERAGE**

Except as provided in Schedule B - Part II, this policy does not insure against loss or damage, and the Company will not pay costs, attorneys' fees or expenses, that arise by reason of:

#### PART I

The above policy form may be issued to afford either Standard Coverage or Extended Coverage. In addition to the above Exclusions from Coverage, the Exceptions from Coverage in a Standard Coverage policy will also include the following Exceptions from Coverage:

- (a) Taxes or assessments that are not shown as existing liens by the records of any taxing authority that levies taxes or assessments on real property or by the Public Records;
   (b) proceedings by a public agency that may result in taxes or assessments, or notices of such proceedings, whether or not shown by the records of such agency or by the Public Records.
- Any facts, rights, interests, or claims that are not shown by the Public Records but that could be ascertained by an inspection of the Land or that may be asserted by persons in possession of the Land.
- Easements, liens or encumbrances, or claims thereof, not shown by the Public Records.
- Any encroachment, encumbrance, violation, variation, or adverse circumstance affecting the Title that would be disclosed by an accurate and complete land survey of the Land and not shown by the Public Records.
- (a) Unpatented mining claims; (b) reservations or exceptions in patents or in Acts authorizing the issuance thereof; (c) water rights, claims or title to water, whether or not the matters excepted under (a), (b), or (c) are shown by the Public Records.
- Any lien or right to a lien for services, labor or material not shown by the Public Records.

#### 2006 ALTA OWNER'S POLICY (06-17-06)

#### **EXCLUSIONS FROM COVERAGE**

The following matters are expressly excluded from the coverage of this policy, and the Company will not pay loss or damage, costs, attorneys' fees, or expenses that arise by reason of:

- (a) Any law, ordinance, permit, or governmental regulation (including those relating to building and zoning) restricting, regulating, prohibiting, or relating to
  - (i) the occupancy, use, or enjoyment of the Land;
  - (ii) the character, dimensions, or location of any improvement erected on the Land;
  - (iii) the subdivision of land; or
  - (iv) environmental protection;
  - or the effect of any violation of these laws, ordinances, or governmental regulations. This Exclusion 1(a) does not modify or limit the coverage provided under Covered Risk 5.
  - (b) Any governmental police power. This Exclusion 1(b) does not modify or limit the coverage provided under Covered Risk 6.
- Rights of eminent domain. This Exclusion does not modify or limit the coverage provided under Covered Risk 7 or 8.
- Defects, liens, encumbrances, adverse claims, or other matters
  - (a) created, suffered, assumed, or agreed to by the Insured Claimant:
  - (b) not Known to the Company, not recorded in the Public Records at Date of Policy, but Known to the

- Insured Claimant and not disclosed in writing to the Company by the Insured Claimant prior to the date the Insured Claimant became an Insured under this policy;
- (c) resulting in no loss or damage to the Insured Claimant;
- (d) attaching or created subsequent to Date of Policy (however, this does not modify or limit the coverage provided under Covered Risk 9 and 10); or
- resulting in loss or damage that would not have been sustained if the Insured Claimant had paid value for the Title
- Any claim, by reason of the operation of federal bankruptcy, state insolvency, or similar creditors' rights laws, that the transaction vesting the Title as shown in Schedule A, is
  - (a) a fraudulent conveyance or fraudulent transfer; or
  - (b) a preferential transfer for any reason not stated in Covered Risk 9 of this policy.
- 5. Any lien on the Title for real estate taxes or assessments imposed by governmental authority and created or attaching between Date of Policy and the date of recording of the deed or other instrument of transfer in the Public Records that vests Title as shown in Schedule A.

The above policy form may be issued to afford either Standard Coverage or Extended Coverage. In addition to the above Exclusions from Coverage, the Exceptions from Coverage in a Standard Coverage policy will also include the following Exceptions from Coverage:

#### **EXCEPTIONS FROM COVERAGE**

This policy does not insure against loss or damage, and the Company will not pay costs, attorneys' fees or expenses, that arise by reason of:

The above policy form may be issued to afford either Standard Coverage or Extended Coverage. In addition to the above Exclusions from Coverage, the Exceptions from Coverage in a Standard Coverage policy will also include the following Exceptions from Coverage:

- (a) Taxes or assessments that are not shown as existing liens by the records of any taxing authority that levies taxes or assessments on real property or by the Public Records; (b) proceedings by a public agency that may result in taxes or assessments, or notices of such proceedings, whether or not shown by the records of such agency or by the Public Records.
- Any facts, rights, interests, or claims that are not shown in the Public Records but that could be ascertained by an inspection of the Land or that may be asserted by persons in possession of the Land.
- Easements, liens or encumbrances, or claims thereof, not shown by the Public Records.

- Any encroachment, encumbrance, violation, variation, or adverse circumstance affecting the Title that would be disclosed by an accurate and complete land survey of the Land and that are not shown by the Public Records.
- (a) Unpatented mining claims; (b) reservations or exceptions in patents or in Acts authorizing the issuance thereof; (c) water rights, claims or title to water, whether or not the matters excepted under (a), (b), or (c) are shown by the Public Records.
- Any lien or right to a lien for services, labor or material not shown by the Public Records.

#### ALTA EXPANDED COVERAGE RESIDENTIAL LOAN POLICY (12-02-13)

#### **EXCLUSIONS FROM COVERAGE**

The following matters are expressly excluded from the coverage of this policy and the Company will not pay loss or damage, costs, attorneys' fees or expenses which arise by reason of:

- (a) Any law, ordinance, permit, or governmental regulation (including those relating to building and zoning) restricting, regulating, prohibiting, or relating to
  - (i) the occupancy, use, or enjoyment of the Land;
  - (ii) the character, dimensions, or location of any improvement erected on the Land;
  - (iii) the subdivision of land; or
  - (iv) environmental protection;
  - or the effect of any violation of these laws, ordinances, or governmental regulations. This Exclusion 1(a) does not modify or limit the coverage provided under Covered Risk 5, 6, 13(c), 13(d), 14 or 16.
  - (b) Any governmental police power. This Exclusion 1(b) does not modify or limit the coverage provided under Covered Risk 5, 6, 13(c), 13(d), 14 or 16.
- Rights of eminent domain. This Exclusion does not modify or limit the coverage provided under Covered Risk 7 or 8.
- Defects, liens, encumbrances, adverse claims, or other matters
  - (a) created, suffered, assumed, or agreed to by the Insured Claimant:
  - (b) not Known to the Company, not recorded in the Public Records at Date of Policy, but Known to the Insured Claimant and not disclosed in writing to the Company by the Insured Claimant prior to the date the Insured Claimant became an Insured under this policy;
  - (c) resulting in no loss or damage to the Insured Claimant;
  - (d) attaching or created subsequent to Date of Policy (however, this does not modify or limit the coverage provided under Covered Risk 11, 16, 17, 18, 19, 20, 21, 22, 23, 24, 27 or 28); or
  - (e) resulting in loss or damage that would not have been sustained if the Insured Claimant had paid value for the Insured Mortgage.
- 4. Unenforceability of the lien of the Insured Mortgage because of the inability or failure of an Insured to comply with

- applicable doing-business laws of the state where the Land is situated.
- 5. Invalidity or unenforceability in whole or in part of the lien of the Insured Mortgage that arises out of the transaction evidenced by the Insured Mortgage and is based upon usury, or any consumer credit protection or truth-in-lending law. This Exclusion does not modify or limit the coverage provided in Covered Risk 26.
- 6. Any claim of invalidity, unenforceability or lack of priority of the lien of the Insured Mortgage as to Advances or modifications made after the Insured has Knowledge that the vestee shown in Schedule A is no longer the owner of the estate or interest covered by this policy. This Exclusion does not modify or limit the coverage provided in Covered Risk 11.
- Any lien on the Title for real estate taxes or assessments imposed by governmental authority and created or attaching subsequent to Date of Policy. This Exclusion does not modify or limit the coverage provided in Covered Risk 11(b) or 25.
- The failure of the residential structure, or any portion of it, to have been constructed before, on or after Date of Policy in accordance with applicable building codes. This Exclusion does not modify or limit the coverage provided in Covered Risk 5 or 6.
- Any claim, by reason of the operation of federal bankruptcy, state insolvency, or similar creditors' rights laws, that the transaction creating the lien of the Insured Mortgage, is
  - (a) a fraudulent conveyance or fraudulent transfer, or
  - (b) a preferential transfer for any reason not stated in Covered Risk 27(b) of this policy.
- 10. Contamination, explosion, fire, flooding, vibration, fracturing, earthquake, or subsidence.
- 11. Negligence by a person or an Entity exercising a right to extract or develop minerals, water, or any other substances

## STATEMENT OF INFORMATION CONFIDENTIAL INFORMATION FOR YOUR PROTECTION

Completion of this statement expedites your application for title insurance, as it assists in establishing identity, eliminating matters affecting persons with similar names and avoiding the use of fraudulent or forged documents. Complete all blanks (please print) or indicate "none" or "N/A." If more space is needed for any item(s), use the reverse side of the form. Each party (and spouse/domestic partner, if applicable) to the transaction should personally sign this form.

ORDER NO: 004402-CM TITLE NO.: 10126057-OCT-CV NAME AND PERSONAL INFORMATION

				Date of Birth:	
First Name	Middle Name (if none, indicate)	Last Name	Maiden Name		
Home Phone		Business Phone		Birthplace	
Social Security No.			Driver's	License No.	
List any other name	e you have used or bee	en known by			
State of residence			I have lived continuously in the U.	S.A. since	
Are you currently n	narried?	If yes, complete th	e followina:		
Date and place of r	marria da		g.		
Spouse:				ate of Birth:	
First Name	Middle Name (if none, indica	Last Name ite)			
Home Phone		Business Phone	-	Birthplace	
Social Security No.			Driver's	License No.	
List any other name	e you have used or bee	en known by			
State of residence				J.S.A. since	
Are you currently a Domestic Partner:	registered domestic p	artner?	_ If yes, complete the following:	ate of Birth:	
	First Name Middle (if none	Name Last Name , indicate)	Maiden Name		
Home Phone		Business Phone		Birthplace	
Social Security No.			Driver's	License No.	
List any other name	e you have used or be	en known by			
State of residence		-	I have lived continuously in the l	J.S.A. since	
			CHILDREN		
Child Name:	Date	of Birth:	0	Date of Birth:	
Child Name:		of Birth:	Child Name:	Date of Birth:	
		(If more space i	is required, use reverse side of form)		
		RESIDEN	CES (LAST 10 YEARS)		
Number & Street, City, Sta	te, Zip			From (date) to (date)	
Number & Street, City, Sta	te, Zip	(If more space i	is required, use reverse side of form)	From (date) to (date)	
		OCCUPATIONS/B	SUSINESSES (LAST 10 YEARS	)	
Firm or Business name		Address	Fro	om (date) to (date)	
Firm or Business name		Address	Fro	om (date) to (date)	

(If more space is required, use reverse side of form)

#### STATEMENT OF INFORMATION (Continued)

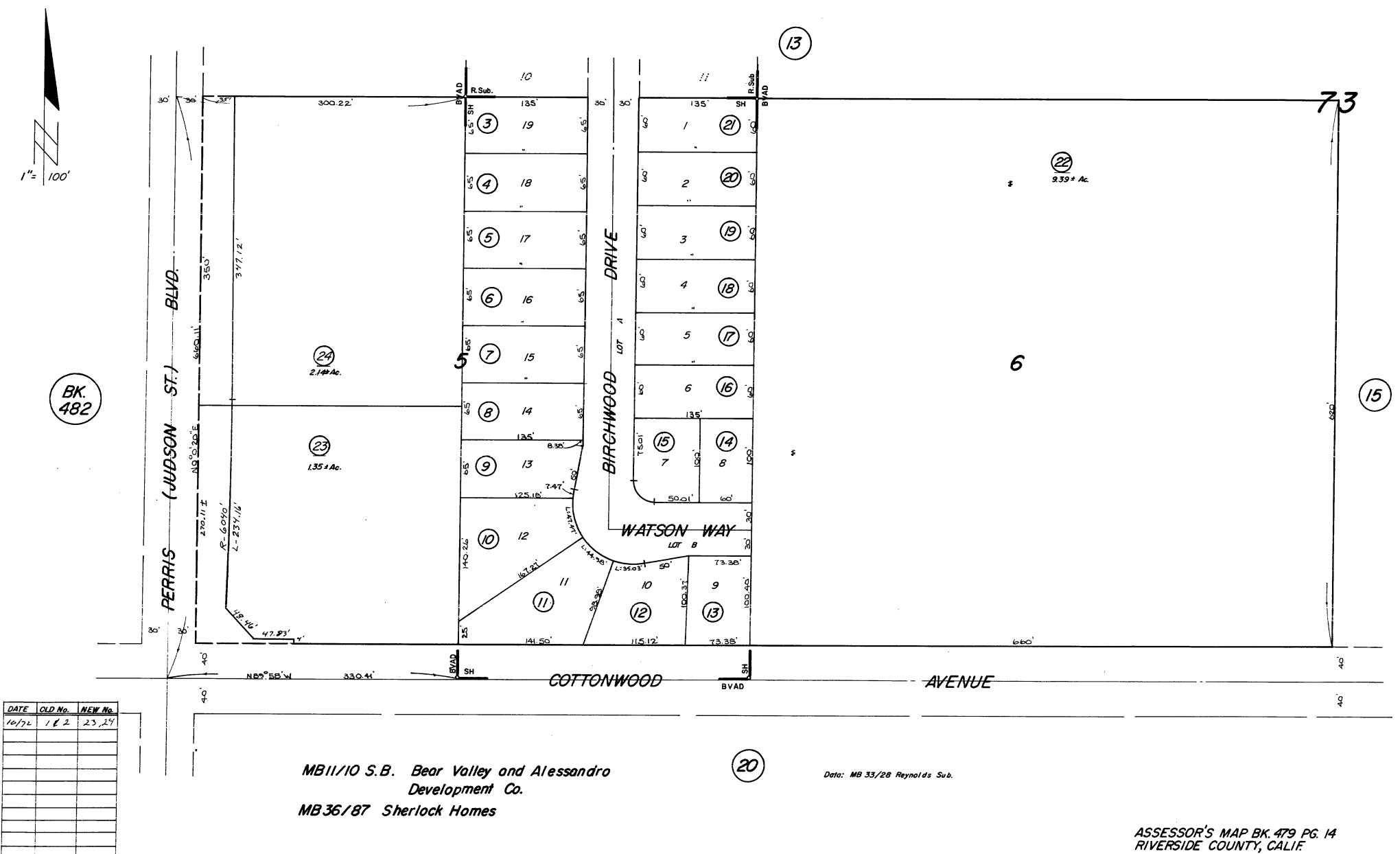
ORDER NO: 004402-CM TITLE NO.: 10126057-OCT-CV SPOUSE'S/DOMESTIC PARTNER'S OCCUPATIONS/BUSINESSES (LAST 10 YEARS)

### Firm or Business name Address From (date) to (date) Firm or Business name Address From (date) to (date) (If more space is required, use reverse side of form) PRIOR MARRIAGE(S) Any prior marriages for either spouse? \_\_\_\_\_\_ If yes, complete the following: Prior Spouse of Party A: Prior spouse's (Party A) name: Marriage ended by: Death \_\_\_\_\_ Divorce \_\_\_\_\_ Date of Death/Divorce \_\_\_\_\_ Prior spouse's (Party B) name: \_\_\_ Prior Spouse of Party B: \_\_\_\_\_ Spouse \_\_\_ Marriage ended by: Death \_\_\_\_\_\_ Divorce \_\_\_\_\_ Date of Death/Divorce \_\_\_\_ (If more space is required, use reverse side of form) PRIOR DOMESTIC PARTNERSHIP(S) Any prior domestic partnerships for either person? \_\_\_\_\_\_ If yes, complete the following: Prior Partner: \_\_\_\_\_ Partnership ended by: Death \_\_\_\_\_ Dissolution \_\_\_\_ Nullification \_\_\_\_ Termination \_\_\_\_ Date of Death/Dissolution/etc. \_\_\_\_ \_\_\_ Prior Partner: \_\_\_ Prior partner's name: Partnership ended by: Death Dissolution Nullification Termination Date of Death/Dissolution/etc. (If more space is required, use reverse side of form) INFORMATION ABOUT THE PROPERTY Buyer intends to reside on the property in this transaction: Yes No Owner to complete the following items Street Address of Property in this transaction: <u>00 Vacant Land, Moreno Valley, CA 92553</u> The land is unimproved \_\_\_\_\_; or improved with a structure of the following type: A Single or 1-4 Family \_\_\_\_ Condo Unit \_\_\_\_ Other \_\_\_ Improvements, remodeling or repairs to this property have been made within the past six months: Yes No If yes, have all costs for labor and materials arising in connection therewith been paid in full? Yes \_\_\_\_\_ No \_\_\_ Any current loans on property? \_\_\_\_\_\_ If yes, complete the following: Loan Amount Loan Account # Lender \_\_\_\_ Loan Amount \_\_\_ The undersigned declare, under penalty of perjury, that the foregoing is true and correct. Executed on \_\_\_\_\_\_, \_\_\_\_\_ at \_\_\_\_\_ Signature \_\_\_\_\_ Signature \_\_\_\_\_

(Note: If applicable, both spouses/domestic partners must sign.) THANK YOU

1 5

MAR. 1971



pcG



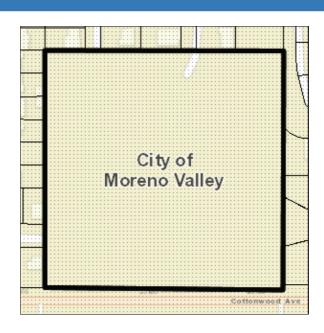
### Riverside County Parcel Report

APN(s):479140022

#### DISCLAIMER

Maps, permit information and data are to be used for reference purposes only. Map features are approximate, and are not necessarily accurate to surveying or engineering standards. The County of Riverside makes no warranty or guarantee as to the content (the source is often third party), accuracy, timeliness, or completeness of any of the data provided, and assumes no legal responsibility for the information contained on this map. Any use of this product with respect to accuracy and precision shall be the sole responsibility of the user.

#### MAPS/IMAGES



PARCEL			
APN	479-140-022-1	Supervisorial District	JEFF HEWITT, DISTRICT 5
Previous APN	479140022	Township/Range	T3SR3W SEC 8 NW
Owner Name	NOT AVAILABLE ONLINE	Elevation	1590 ft
Address		Thomas Bros. Map Page/Grid	PAGE: 717, GRID: G4
Mailing Address	479140022 2549 EASTBLUFF DRIVE 361 NEWPORT BEACH CA 92660	Indian Tribal Land	NOT IN A TRIBAL LAND
Legal Description	479140022 Recorded Book/Page: MB 11/10 Subdivision Name: BEAR VALLEY & ALESSANDRO DEVELOPMENT CO Lot/Parcel: 6 Block: 73 Tract Number:	City Boundary	MORENO VALLEY
		City Spheres of influence	NOT IN A CITY SPHERE
Lot Size	479140022 Recorded lot size is 9.39 acres	March Joint Powers Authority	NOT IN THE JURISDICTION OF THE MARCH JOINT POWERS AUTHORITY
Property Characteristcs	479140022 Year Constructed:	County Service Area	NOT IN A COUNTY SERVICE AREA
nage 1 of $4 + 12/22/2$	020-2:38:16 PM		

page 1 of 4 12/22/2020 2:38:16 PM

Baths:
Bedrooms:
Construction Type:
Garage Type:
Property Area (sq ft):
Roof Type:
Stories:
Pool: NO
Central Cool: NO
Central Heat: NO

Annexation Date 83-101-5 LAFCO Case 83-101-5

Proposals NA

PLANNING more			
Specific Plans	NOT IN A SPECIFIC PLAN	Historic Preservation Districts	NOT IN A HISTORIC PRESERVATION DISTRICT
Land Use Designations	CITY	Agricultural Preserve	NOT IN AN AGRICULTRAL PRESERVE
General Plan Policy Overlays	WA		
Area Plan (RCIP)	Reche Canyon / Badlands	Airport Influence Areas	NOT IN AN AIRPORT INFLUENCE AREA
General Plan Policy Areas	NOT IN A GENERAL PLAN POLICY AREA	Airport Compatibility Zones	NOT IN AN AIRPORT COMPATIBLITY AREA
Zoning Classifications (ORD. 348)	CHECK WITH THE CITY FOR MORE INFORMATION	Zoning Districts and Zoning Areas	NOT IN A ZONING DISTRICT/AREA
Zoning Overlays	NOT IN A ZONING OVERLAY	Community Advisory Councils	NOT IN A COMMUNITY ADVISORY COUNCIL

## Residential Permit Stats N/A

ENVIRONMENTAL more			
CVMSHCP (Coachella Valley Multi-Species Habitat Conservation Plan) Plan Area	NOT IN A COACHELLA VALLEY MSHCP FEE AREA	WRMSHCP (Western Riverside County Multi- Species Habitat Conservation Plan) Cell Group	NOT IN A CELL GROUP
CVMSHCP (Coachella Valley Multi-Species Habitat Conservation Plan) Conservation Area	NOT COACHELLA VALLEY CONSERVATION AREA	WRMSHCP Cell Number	NOT IN A CELL NUMBER
CVMSHCP Fluvial Sand Transport Special Provision Areas	NOT IN A FLUVIAL SAND TRANSPORT SPECIAL PROVISION AREA	HANS/ERP (Habitat Acquisition and Negotiation Strategy/Expedited Review Process)	NOT IN A HANS/ERP PROJECT
WRMSHCP (Western Riverside County Multi- Species Habitat Conservation Plan) Plan Area	WESTERN RIVERSIDE COUNTY	Vegetation (2005)	URBAN OR DEVELOPMENT MAPPING UNIT

# Fire

Fire Hazard Classification (Ord. 787)

NOT IN A FIRE HAZARD ZONE

Fire Responsibility Area

NOT IN A FIRE RESPONSIBILITY AREA

CVMSHCP (Coachella Valley Multi-Species Habitat NOT IN A COACHELLA RBBD (Road & Bridge Benefit NOT IN A ROAD BRIDG	DEVELOPMENT FEES		
Conservation Plan) Fee Area (Ord 875)  VALLEY MSHCP FEE AREA District)  BENEFIT DISTRICT	CVMSHCP (Coachella Valley Multi-Species Habitat Conservation Plan) Fee Area (Ord 875)	RBBD (Road & Bridge Benefit District)	NOT IN A ROAD BRIDGE BENEFIT DISTRICT

Conservation Plan) Fee Area (Ord 875)

VALLEY MSHCP FEE AREA

District)

BENEFIT DISTRICT

WRMSHCP (Western Riverside County Multi-Species
Habitat Conservation Plan) Fee Area (Ord. 810)

VALLEY MSHCP FEE AREA

District)

BENEFIT DISTRICT

WESTERN RIVERSIDE
COUNTY

Area Ord. 659)

RECHE
CANYON/BADLANDS,
AREA 4

Western TUMF (Transportatio Ord. 824)	n Uniform Mitigation Fee	itigation Fee IN OR PARTIALLY WITHIN A TUMF FEE AREA		SKR Fee Area (Stephen's Kagaroo Rat Ord. 663.10)	IN OR PARTIALLY WITHIN THE SKR FEE AREA	
Eastern TUMF (Transportation Ord. 673)	n Uniform Mitigation Fee		THE EASTERN EE AREA	DA (Development Agreements)	NOT IN A DEVELOPMENT AGREEMENT	
TRANSPORTATION more						
	RTIALLY WITHIN A CIRCUL	ATION	Road Book Page		51	
Element Ultimate ELEMENT Right-of-Way	T RIGHT-OF-WAY		Transportation Agre	eements	NOT IN A TRANS AGREEMENT	
			CETAP (Community Acceptability Proces	and Environmental Transportations) Corridors	NOT IN A CETAP CORRIDOR	
HYDROLOGY						
Flood Plan Review	OUTSIDE FLOODPLAIN, I	REVIEW NO	T REQUIRED	Watershed SA	AN JACINTO VALLEY	
Water District	EASTERN MUNICIPAL WA	TER DISTR	RICT			
Flood Control District	RIVERSIDE COUNTY FLO	OD CONTR	ROL DISTRICT			
GEOLOGIC .						
Fault Zone NOT IN A FAULT ZONE	Sensitivity OCCUR	RENCE OF	FOSSILS AT A SPECI	/ EQUIVALENT TO HIGH A, BUT IS	ACE. THE CATEGORY HIGH	
Faults NOT IN A FAULT LINE				Y TO BE ENCOUNTERED AT OR G EXCAVATION BY CONSTRUCTI		
Liquefaction LOW Potential						
Subsidence SUSCEPTIBLE						
MISCELLANEOUS						
School District	MORENO VA	LLEY UNIFI	ED			
Communities	MORENO VA	LLEY				
Lighting (Ord. 655)	ZONE: B	ZONE: B				
2010 Census Tract	425.20					
Farmland	URBAN-BUIL <sup>-</sup>	URBAN-BUILT UP LAND				
Special Notes	NO SPECIAL	NOTES				
Tax Rate Areas  page 3 of 4 12/22/2020 2:38:16 Pt	021330 - CS/ 021330 - EM/ 021330 - EM/ 021330 - EM/ 021330 - FLC 021330 - FLC 021330 - GE/ 021330 - MO	Y OF MORE A 152 WD WD IMP DIS WD IMP DIS DOD CONTE DOD CONTE NERAL NERAL PUR RENO VALL	ENO VALLEY LIBRARY  T 19 T 3 ROL ADMIN ROL ZN 4  EPOSE LEY CS LEY CS ZN A LEY CS ZN C LEY CS ZN D LEY CS ZN E LEY FIRE LEY UNIFIED SCHOOL	- - B&I		

021330 - RIVERSIDE CO OFC OF EDUCATION 021330 - SAN JACINTO BASIN RESOURCE CONS 021330 - SO. CALIF, JT(19,30,33,36,37,56)

Department of Env	viromental Health Permits			
Septic Permits				
Record Id	Application Date	Plan Check Approved Date	Final Inspection Date	Approved Date
N/A	N/A	WA	N/A	N/A
Well Water Per	rmits			
Record Id	PE	Permit Paid Date	Permit Approved Date	Well Finaled Date
N/A	N/A	N/A	N/A	N/A
PLUS PERMITS & (	CASES			
Administrative	Cases			
Case		Case Description		Status
N/A	N/A			N/A
Building and S	Safety Cases			
Case		Case Description		Status
N/A	N/A			N/A
Code Cases				
Case		Case Description		Status
N/A	N/A			N/A
Fire Cases				
Case		Case Description		Status
N/A	N/A			N/A
Planning Case	s			
Case		Case Description		Status
N/A	N/A			N/A
Survey Cases				
Case		Case Description		Status
MAP34544				ISSUED
MAP37652	TR MAP IN THE CIT	TY OF MORENO VALLEY		APPLIED
Transportation	ı Cases			
Case		Case Description		Status
N/A	N/A			N/A

state	county	city	address1 address2	date
California	9512	6 San Jose	478 Stockton Avenue	1/1/1970
California	Alameda	San Lorenzo	17283 Via Annette Dr	2/6/2004
California	Alameda	San Lorenzo	17283 Via Annette Dr	2/6/2004
California	Alameda	San Leandro	1735 138th Ave	2/18/2004
California	Alameda	San Leandro	1735 138th Ave	2/18/2004
California	Alameda	Newark	37120 Spruce St G	2/29/2004
California	Alameda	Hayward	333 Jackson St 219	3/12/2004
California	Alameda	Hayward	333 Jackson St 219	3/12/2004
California	Alameda	Hayward	1032 Central Blvd	6/9/2004
California	Alameda	Hayward	1032 Central Blvd	6/9/2004
California	Alameda	Hayward	231 Culp Ave	8/29/2004
California	Alameda	Hayward	231 Culp Ave	8/29/2004
California	Alameda	Union City	32673 Brenda Way 3	9/28/2004
California	Alameda	Union City	32673 Brenda Way 3	9/28/2004
California	Alameda	Pleasanton	6443 Alisal St	1/19/2005
California	Alameda	San Leandro	872 Donovan Dr	5/4/2005
California	Alameda	San Leandro	14446 Elm St	5/31/2005
California	Alameda	Hayward	27948 Pueblo Serena Way	1/9/2006
California	Alameda	Union City	2351 Hartford Drive	4/7/2006
California	Alameda	Union City	2351 Hartford Drive	4/7/2006
California	Alameda	Fremont	35856 Toledo Court	7/28/2006
California	Alameda	San Lorenzo	1302 Via San Juan Street	10/25/2007
California	Alameda	San Leandro	1553 Santa Maria Road	11/28/2007
California	Alameda	San Leandro	1553 Santa Maria Road	11/28/2007
California	Alameda	Hayward	698 Overhill Drive	5/16/2008
California	Alameda	Hayward	698 Overhill Drive	5/16/2008
California	Alameda	Berkeley	2240 9th Street	7/19/2008
California	Alameda	Oakland	923 39th Street	11/25/2008
California	Alameda	San Lorenzo	16150 Arriba Viaduct	4/8/2009
California	Alameda	Pleasanton	818 Angela Street	3/10/2010
California	Alameda	Pleasanton	818 Angela Street	3/10/2010
California	Alameda	Castro Valley	19127 Santa Maria Avenue	3/24/2010
California	Alameda	Castro Valley	19127 Santa Maria Avenue	3/24/2010
California	Alameda	Oakland	1950 86th Avenue	12/7/2015
California	Alameda	Oakland	1950 86th Avenue	12/7/2015
California	Butte	Oroville	1940 Helman St	2/4/2004
California	Butte	Oroville	1940 Helman St	2/4/2004
California	Butte	Oroville	110 Greenback Dr	2/5/2004
California	Butte	Oroville	110 Greenback Dr	2/5/2004
California	Butte	Oroville	2437 Oro Quincy Hwy	3/17/2004
California	Butte	Oroville	2437 Oro Quincy Hwy	3/17/2004
California	Butte	Paradise	6441 Moss Ln	3/31/2004
California	Butte	Paradise	6441 Moss Ln	3/31/2004
California	Butte	Magalia	3 Jordan Hill Rd	3/31/2004
California	Butte	Biggs	2164 Larkin	4/9/2004
California	Butte	Biggs	2164 Larkin	4/9/2004
Camorina	Dutte	იცგა	ZIOT LAINII	4/3/2004

		_		
California	Butte	Chico	939 W East Ave 4	4/19/2004
California	Butte	Chico	939 W East Ave 4	4/19/2004
California	Butte	Oroville	126 Canyon Highlands Dr	5/5/2004
California	Butte	Oroville	126 Canyon Highlands Dr	5/5/2004
California	Butte	Oroville	208 Misty View Ln	5/10/2004
California	Butte	Oroville	208 Misty View Ln	5/10/2004
California	Butte	Chico	853 E 7th St	7/14/2004
California	Butte	Oroville	2750 De Bangar Hwy	7/21/2004
California	Butte	Paradise	538 Castle	7/23/2004
California	Butte	Paradise	538 Castle	7/23/2004
California	Butte	Oroville	2720 Oro Dam Blvd 6a	8/3/2004
California	Butte	Oroville	2720 Oro Dam Blvd 6a	8/3/2004
California	Butte	Chico	453 Posada Way 12	8/4/2004
California	Butte	Chico	453 Posada Way 12	8/4/2004
California	Butte	Magalia	14723 Gold Cone Dr	9/21/2004
California	Butte	Biggs	488 G St	10/26/2004
California	Butte	Biggs	488 G St	10/26/2004
California	Butte	Oroville	1130 Tehama St	1/12/2005
California	Butte	Oroville	1130 Tehama St	1/12/2005
California	Butte	Chico	1056 E 8th St	3/18/2005
California	Butte	Chico	1056 E 8th St	3/18/2005
California	Butte	Oroville	1915 Plumas St	6/9/2005
California	Butte	Durham	9606 Fimple Rd	7/15/2005
California	Butte	Chico	696 7th E St	10/19/2005
California	Butte	Chico	1402 Pomona Ln	11/17/2005
California	Butte	Oroville	2794 Oak Knoll Way	11/30/2005
California	Butte	Chico	997 E 16th St	12/15/2005
California	Butte	Chico	997 E 16th St	12/15/2005
California	Butte	Gridley	233 Kentucky Street	2/21/2006
California	Butte	Gridley	233 Kentucky Street	2/21/2006
California	Butte	Gridley	275 Kentucky St	2/21/2006
California	Butte	Gridley	275 Kentucky St	2/21/2006
California	Butte	Paradise	5955 Hazel Way	5/25/2006
California	Butte	Oroville	91 Toyon Hills Drive	2/23/2007
California	Butte	Chico	1735 Magnolia Avenue	2/26/2007
California	Butte	Chico	1735 Magnolia Avenue	2/26/2007
California	Butte	Oroville	165 Hurles Circle	3/18/2007
California	Butte	Oroville	165 Hurles Circle	3/18/2007
California	Butte	Oroville	4210 Oro Bangor Highway	6/1/2007
California	Butte	Oroville	4210 Oro Bangor Highway	6/1/2007
California	Butte	Palermo	2398 Louis Avenue	8/27/2007
California	Butte	Palermo	2398 Louis Avenue	8/27/2007
California	Butte	Oroville	2349 Via Madero	9/11/2007
California		Oroville	1616 Oro Dam Boulevard	10/29/2007
California	Butte	Oroville	1616 Oro Dam Boulevard	10/29/2007
	Butte	Oroville		
California	Butte		1660 20th Street	1/31/2008
California	Butte	Oroville	1660 20th Street	1/31/2008

California Butte Chico 1024 Neal Dow Avenue 67/7/2008 California Butte Honcut 16 Truxton Court 9/2/2008 California Butte Honcut 16 Truxton Court 9/2/2008 California Butte Honcut 16 Truxton Court 9/2/2008 California Butte Oroville 1840 7th Street 9/17/2008 California Butte Oroville 1840 7th Street 9/17/2008 California Butte Chico 729 Nord Avenue 9/30/2008 California Butte Oroville 5075 Lower Wyandotte Avenue 4/7/2009 California Butte Oroville 1960 Rose Street 4/7/2009 California Butte Oroville 5075 Lower Wyandotte Avenue 4/7/2009 California Butte Oroville 5075 Lower Wyandotte Avenue 4/7/2009 California Butte Oroville 5075 Lower Wyandotte Avenue 4/7/2009 California Butte Gridley 124 East Gridley Road 5/14/2010 California Butte Gridley 124 East Gridley Road 5/14/2010 California Butte Gridley 124 East Gridley Road 5/14/2010 California Butte Durham 8200 Durnel Drive 5/22/2010 California Butte Durham 8200 Durnel Drive 5/22/2010 California Calaveras Mountain Ranch 5645 Doster Rd 12/20/2004 California Calaveras Mountain Ranch 5645 Doster Rd 12/20/2004 California Calaveras Mountain Ranch 5645 Doster Rd 12/20/2004 California Contra Costa Rodeo 1120 4th St 7/8/2004 California Contra Costa Rodeo 1120 4th St 7/8/2004 California Contra Costa Rodeo 120 4th St 7/8/2004 California Contra Costa Richmond 2420 Esmond Avenue 12/5/2005 California Contra Costa Richmond 712 Bradford Drive 7/29/2008 California Contra Costa Richmond 712 Bradford Drive 7/29/2008 California Contra Costa Richmond 712 Bradford Drive 7/29/2008 California Contra Costa Brentwood 638 Summerwood Drive 2/11/2010 California Contra Costa Brentwood 638 Summerwood Drive 2/11/2010 California Contra Costa Brentwood 1880 East Eden Plains Street 10/2/2014 California Contra Costa Brentwood 1880 East Eden Plains Street 10/2/2014 California Contra Costa Brentwood 1880 East Eden Plains Street 10/2/2014 California Contra Costa Bren			<b>5</b>			= /40/0000
California Butte Honcut 16 Truxton Court 9/2/2008 California Butte Honcut 16 Truxton Court 9/2/2008 California Butte Honcut 16 Truxton Court 9/2/2008 California Butte Oroville 1840 7th Street 9/17/2008 California Butte Oroville 1840 7th Street 9/17/2008 California Butte Chico 729 Nord Avenue 9/30/2008 California Butte Chico 729 Nord Avenue 9/30/2008 California Butte Oroville 5075 Lower Wyandotte Avenue 4/7/2009 California Butte Oroville 1960 Rose Street 4/7/2009 California Butte Oroville 1960 Rose Street 4/7/2009 California Butte Oroville 5075 Lower Wyandotte Avenue 4/7/2009 California Butte Oroville 5075 Lower Wyandotte Avenue 4/7/2009 California Butte Oroville 5075 Lower Wyandotte Avenue 4/7/2009 California Butte Gridley 124 East Gridley Road 5/14/2010 California Butte Durham 8200 Durnel Drive 5/22/2010 California Calaveras Mountain Ranch 5645 Doster Rd 12/20/2004 California Calaveras Mountain Ranch 5645 Doster Rd 12/20/2004 California Contra Costa Rodeo 1120 4th St 7/8/2004 California Contra Costa Rodeo 1120 4th St 7/8/2004 California Contra Costa Martinez 625 Marina Vista St 3/22/2005 California Contra Costa Martinez 625 Marina Vista St 3/22/2005 California Contra Costa Richmond 2420 Esmond Avenue 12/5/2006 California Contra Costa Richmond 712 Bradford Drive 7/29/2008 California Contra Costa Brentwood 638 Summerwood Drive 2/11/2010 California Contra Costa Brentwood 638 Summerwood Drive 2/11/2010 California Contra Costa Brentwood 1880 East Eden Plains Street 10/2/2014 California Contra Costa Brentwood 1880 East Eden Plains Street 10/2/2			Butte	Oroville	3 Alverda Drive	5/13/2008
California Butte Honcut 16 Truxton Court 9/2/2008 California Butte Honcut 16 Truxton Court 9/2/2008 California Butte Oroville 1840 7th Street 9/17/2008 California Butte Oroville 1840 7th Street 9/17/2008 California Butte Chico 729 Nord Avenue 9/30/2008 California Butte Chico 729 Nord Avenue 9/30/2008 California Butte Chico 729 Nord Avenue 9/30/2008 California Butte Oroville 5075 Lower Wyandotte Avenue 4/7/2009 California Butte Oroville 1960 Rose Street 4/7/2009 California Butte Oroville 1960 Rose Street 4/7/2009 California Butte Oroville 5075 Lower Wyandotte Avenue 4/7/2009 California Butte Oroville 5075 Lower Wyandotte Avenue 4/7/2009 California Butte Oroville 5075 Lower Wyandotte Avenue 4/7/2009 California Butte Gridley 124 East Gridley Road 5/14/2010 California Butte Gridley 124 East Gridley Road 5/14/2010 California Butte Durham 8200 Durnel Drive 5/22/2010 California Butte Durham 8200 Durnel Drive 5/22/2010 California Butte Durham 8200 Durnel Drive 5/22/2010 California Calaveras Mountain Ranch 5645 Doster Rd 12/20/2004 California Calaveras Mountain Ranch 5645 Doster Rd 12/20/2004 California Contra Costa Rodeo 1120 4th St 7/8/2004 California Contra Costa Rodeo 1120 4th St 7/8/2004 California Contra Costa Rodeo 1120 4th St 7/8/2004 California Contra Costa Antioch 1927 Birch Ave 12/12/2004 California Contra Costa Martinez 625 Marina Vista St 3/22/2005 California Contra Costa Richmond 2420 Esmond Avenue 12/5/2006 California Contra Costa Richmond 712 Bradford Drive 7/29/2008 California Contra Costa Richmond 712 Bradford Drive 7/29/2008 California Contra Costa Brentwood 638 Summerwood Drive 2/11/2010 California Contra Costa Brentwood 638 Summerwood Drive 2/11/2010 California Contra Costa Brentwood 1880 East Eden Plains Street 10/2/2014 California Contra Costa Brentwood 1880 East Eden Plains Street 10/2/2014 California Contra Costa Brentwood 1880 East Eden Plains Street 10/2/2014 California Contra Costa Brentwood 1880 East Eden Plains Street 10/2/2014 California Contra Costa Brentwood 1880 East Eden Plains Street						
CaliforniaButteHoncut16 Truxton Court9/2/2008CaliforniaButteOroville1840 7th Street9/17/2008CaliforniaButteOroville1840 7th Street9/17/2008CaliforniaButteChico729 Nord Avenue9/30/2008CaliforniaButteChico729 Nord Avenue9/30/2008CaliforniaButteOroville5075 Lower Wyandotte Avenue4/7/2009CaliforniaButteOroville1960 Rose Street4/7/2009CaliforniaButteOroville5075 Lower Wyandotte Avenue4/7/2009CaliforniaButteOroville5075 Lower Wyandotte Avenue4/7/2009CaliforniaButteGridley124 East Gridley Road5/14/2010CaliforniaButteGridley124 East Gridley Road5/14/2010CaliforniaButteDurham8200 Durnel Drive5/22/2010CaliforniaButteDurham8200 Durnel Drive5/22/2010CaliforniaCalaverasMountain Ranch 5645 Doster Rd12/20/2004CaliforniaCalaverasMountain Ranch 5645 Doster Rd12/20/2004CaliforniaContra CostaRodeo1120 4th St7/8/2004CaliforniaContra CostaRodeo1120 4th St7/8/2004CaliforniaContra CostaMartinez625 Marina Vista St3/22/2005CaliforniaContra CostaRichmond12420 Esmond Avenue12/5/2006CaliforniaContra CostaRichmond <td></td> <td></td> <td>Butte</td> <td></td> <td></td> <td></td>			Butte			
CaliforniaButteOroville1840 7th Street9/17/2008CaliforniaButteOroville1840 7th Street9/17/2008CaliforniaButteChico729 Nord Avenue9/30/2008CaliforniaButteChico729 Nord Avenue9/30/2008CaliforniaButteOroville5075 Lower Wyandotte Avenue4/7/2009CaliforniaButteOroville1960 Rose Street4/7/2009CaliforniaButteOroville5075 Lower Wyandotte Avenue4/7/2009CaliforniaButteOroville5075 Lower Wyandotte Avenue4/7/2009CaliforniaButteGridley124 East Gridley Road5/14/2010CaliforniaButteGridley124 East Gridley Road5/14/2010CaliforniaButteDurham8200 Durnel Drive5/22/2010CaliforniaButteDurham8200 Durnel Drive5/22/2010CaliforniaCalaverasMountain Ranch 5645 Doster Rd12/20/2004CaliforniaCalaverasMountain Ranch 5645 Doster Rd12/20/2004CaliforniaContra CostaRodeo1120 4th St7/8/2004CaliforniaContra CostaRodeo1120 4th St7/8/2004CaliforniaContra CostaMartinez625 Marina Vista St3/22/2005CaliforniaContra CostaMartinez625 Marina Vista St3/22/2005CaliforniaContra CostaRichmond2420 Esmond Avenue12/5/2006CaliforniaContra Costa						
CaliforniaButteOroville1840 7th Street9/17/2008CaliforniaButteChico729 Nord Avenue9/30/2008CaliforniaButteChico729 Nord Avenue9/30/2008CaliforniaButteOroville5075 Lower Wyandotte Avenue4/7/2009CaliforniaButteOroville1960 Rose Street4/7/2009CaliforniaButteOroville5075 Lower Wyandotte Avenue4/7/2009CaliforniaButteOroville5075 Lower Wyandotte Avenue4/7/2009CaliforniaButteGridley124 East Gridley Road5/14/2010CaliforniaButteGridley124 East Gridley Road5/14/2010CaliforniaButteDurham8200 Durnel Drive5/22/2010CaliforniaButteDurham8200 Durnel Drive5/22/2010CaliforniaCalaverasMountain Ranch 5645 Doster Rd12/20/2004CaliforniaContra CostaRodeo1120 4th St7/8/2004CaliforniaContra CostaRodeo1120 4th St7/8/2004CaliforniaContra CostaAntioch1927 Birch Ave12/12/2005CaliforniaContra CostaMartinez625 Marina Vista St3/22/2005CaliforniaContra CostaRichmond2420 Esmond Avenue12/5/2006CaliforniaContra CostaRichmond712 Bradford Drive7/29/2008CaliforniaContra CostaRichmond712 Bradford Drive7/29/2008CaliforniaContra C			Butte	Honcut	16 Truxton Court	9/2/2008
CaliforniaButteChico729 Nord Avenue9/30/2008CaliforniaButteChico729 Nord Avenue9/30/2008CaliforniaButteOroville5075 Lower Wyandotte Avenue4/7/2009CaliforniaButteOroville1960 Rose Street4/7/2009CaliforniaButteOroville5075 Lower Wyandotte Avenue4/7/2009CaliforniaButteOroville5075 Lower Wyandotte Avenue4/7/2009CaliforniaButteGridley124 East Gridley Road5/14/2010CaliforniaButteGridley124 East Gridley Road5/14/2010CaliforniaButteDurham8200 Durnel Drive5/22/2010CaliforniaButteDurham8200 Durnel Drive5/22/2010CaliforniaCalaverasMountain Ranch 5645 Doster Rd12/20/2004CaliforniaContra CostaRodeo1120 4th St7/8/2004CaliforniaContra CostaRodeo1120 4th St7/8/2004CaliforniaContra CostaMartinez625 Marina Vista St3/22/2005CaliforniaContra CostaMartinez625 Marina Vista St3/22/2005CaliforniaContra CostaRichmond2420 Esmond Avenue12/5/2006CaliforniaContra CostaRichmond2420 Esmond Avenue12/5/2006CaliforniaContra CostaRichmond712 Bradford Drive7/29/2008CaliforniaContra CostaRichmond712 Bradford Drive7/29/2008California </td <td>(</td> <td>California</td> <td>Butte</td> <td>Oroville</td> <td>1840 7th Street</td> <td>9/17/2008</td>	(	California	Butte	Oroville	1840 7th Street	9/17/2008
CaliforniaButteChico729 Nord Avenue9/30/2008CaliforniaButteOroville5075 Lower Wyandotte Avenue4/7/2009CaliforniaButteOroville1960 Rose Street4/7/2009CaliforniaButteOroville1960 Rose Street4/7/2009CaliforniaButteOroville5075 Lower Wyandotte Avenue4/7/2009CaliforniaButteGridley124 East Gridley Road5/14/2010CaliforniaButteGridley124 East Gridley Road5/14/2010CaliforniaButteDurham8200 Durnel Drive5/22/2010CaliforniaButteDurham8200 Durnel Drive5/22/2010CaliforniaCalaverasMountain Ranch 5645 Doster Rd12/20/2004CaliforniaContra CostaRodeo1120 4th St7/8/2004CaliforniaContra CostaRodeo1120 4th St7/8/2004CaliforniaContra CostaAntioch1927 Birch Ave12/12/2004CaliforniaContra CostaMartinez625 Marina Vista St3/22/2005CaliforniaContra CostaRichmond2420 Esmond Avenue12/2000CaliforniaContra CostaEl Sobrante2211 Rancho Road9/20/2007CaliforniaContra CostaRichmond712 Bradford Drive7/29/2008CaliforniaContra CostaRichmond712 Bradford Drive7/29/2008CaliforniaContra CostaRichmond712 Bradford Drive7/29/2000California<	(	California	Butte	Oroville	1840 7th Street	9/17/2008
CaliforniaButteOroville5075 Lower Wyandotte Avenue4/7/2009CaliforniaButteOroville1960 Rose Street4/7/2009CaliforniaButteOroville1960 Rose Street4/7/2009CaliforniaButteOroville1960 Rose Street4/7/2009CaliforniaButteOroville5075 Lower Wyandotte Avenue4/7/2009CaliforniaButteGridley124 East Gridley Road5/14/2010CaliforniaButteDurham8200 Durnel Drive5/22/2010CaliforniaButteDurham8200 Durnel Drive5/22/2010CaliforniaCalaverasMountain Ranch 5645 Doster Rd12/20/2004CaliforniaContra CostaRodeo1120 4th St7/8/2004CaliforniaContra CostaRodeo1120 4th St7/8/2004CaliforniaContra CostaAntioch1927 Birch Ave12/12/2004CaliforniaContra CostaMartinez625 Marina Vista St3/22/2005CaliforniaContra CostaRichmond2420 Esmond Avenue12/5/2006CaliforniaContra CostaEl Sobrante2211 Rancho Road9/20/2007CaliforniaContra CostaRichmond712 Bradford Drive7/29/2008CaliforniaContra CostaRichmond712 Bradford Drive7/29/2008CaliforniaContra CostaRichmond712 Bradford Drive7/29/2008CaliforniaContra CostaBrentwood638 Summerwood Drive2/11/2010Cal	(	California	Butte	Chico	729 Nord Avenue	9/30/2008
CaliforniaButteOroville1960 Rose Street4/7/2009CaliforniaButteOroville1960 Rose Street4/7/2009CaliforniaButteOroville5075 Lower Wyandotte Avenue4/7/2009CaliforniaButteGridley124 East Gridley Road5/14/2010CaliforniaButteGridley124 East Gridley Road5/14/2010CaliforniaButteDurham8200 Durnel Drive5/22/2010CaliforniaButteDurham8200 Durnel Drive5/22/2010CaliforniaCalaverasMountain Ranch 5645 Doster Rd12/20/2004CaliforniaCalaverasMountain Ranch 5645 Doster Rd12/20/2004CaliforniaContra CostaRodeo1120 4th St7/8/2004CaliforniaContra CostaRodeo1120 4th St7/8/2004CaliforniaContra CostaAntioch1927 Birch Ave12/12/2006CaliforniaContra CostaMartinez625 Marina Vista St3/22/2005CaliforniaContra CostaRichmond2420 Esmond Avenue12/5/2006CaliforniaContra CostaEl Sobrante2211 Rancho Road9/20/2007CaliforniaContra CostaEl Sobrante2211 Rancho Road9/20/2007CaliforniaContra CostaRichmond712 Bradford Drive7/29/2008CaliforniaContra CostaRichmond712 Bradford Drive7/29/2008CaliforniaContra CostaBrentwood638 Summerwood Drive2/11/2010Califo	(	California	Butte	Chico	729 Nord Avenue	9/30/2008
CaliforniaButteOroville1960 Rose Street4/7/2009CaliforniaButteOroville5075 Lower Wyandotte Avenue4/7/2009CaliforniaButteGridley124 East Gridley Road5/14/2010CaliforniaButteGridley124 East Gridley Road5/14/2010CaliforniaButteDurham8200 Durnel Drive5/22/2010CaliforniaButteDurham8200 Durnel Drive5/22/2010CaliforniaCalaverasMountain Ranch 5645 Doster Rd12/20/2004CaliforniaCalaverasMountain Ranch 5645 Doster Rd12/20/2004CaliforniaContra CostaRodeo1120 4th St7/8/2004CaliforniaContra CostaRodeo1120 4th St7/8/2004CaliforniaContra CostaAntioch1927 Birch Ave12/12/2005CaliforniaContra CostaMartinez625 Marina Vista St3/22/2005CaliforniaContra CostaMichmond2420 Esmond Avenue12/5/2006CaliforniaContra CostaEl Sobrante2211 Rancho Road9/20/2007CaliforniaContra CostaEl Sobrante2211 Rancho Road9/20/2007CaliforniaContra CostaRichmond712 Bradford Drive7/29/2008CaliforniaContra CostaRichmond712 Bradford Drive7/29/2008CaliforniaContra CostaBrentwood638 Summerwood Drive2/11/2010CaliforniaContra CostaBrentwood638 Summerwood Drive2/11/2010<	(	California	Butte	Oroville	5075 Lower Wyandotte Avenue	4/7/2009
CaliforniaButteOroville5075 Lower Wyandotte Avenue4/7/2009CaliforniaButteGridley124 East Gridley Road5/14/2010CaliforniaButteGridley124 East Gridley Road5/14/2010CaliforniaButteDurham8200 Durnel Drive5/22/2010CaliforniaButteDurham8200 Durnel Drive5/22/2010CaliforniaCalaverasMountain Ranch 5645 Doster Rd12/20/2004CaliforniaCalaverasMountain Ranch 5645 Doster Rd12/20/2004CaliforniaContra CostaRodeo1120 4th St7/8/2004CaliforniaContra CostaRodeo1120 4th St7/8/2004CaliforniaContra CostaAntioch1927 Birch Ave12/12/2004CaliforniaContra CostaMartinez625 Marina Vista St3/22/2005CaliforniaContra CostaRichmond2420 Esmond Avenue12/5/2006CaliforniaContra CostaEl Sobrante2211 Rancho Road9/20/2007CaliforniaContra CostaRichmond712 Bradford Drive7/29/2008CaliforniaContra CostaRichmond712 Bradford Drive7/29/2008CaliforniaContra CostaRichmond712 Bradford Drive7/29/2008CaliforniaContra CostaBrentwood638 Summerwood Drive2/11/2010CaliforniaContra CostaBrentwood638 Summerwood Drive2/11/2010CaliforniaContra CostaCrockett815 1st Avenue12/9/2010<	(	California	Butte	Oroville	1960 Rose Street	4/7/2009
CaliforniaButteGridley124 East Gridley Road5/14/2010CaliforniaButteGridley124 East Gridley Road5/14/2010CaliforniaButteDurham8200 Durnel Drive5/22/2010CaliforniaButteDurham8200 Durnel Drive5/22/2010CaliforniaCalaverasMountain Ranch 5645 Doster Rd12/20/2004CaliforniaCalaverasMountain Ranch 5645 Doster Rd12/20/2004CaliforniaContra CostaRodeo1120 4th St7/8/2004CaliforniaContra CostaRodeo1120 4th St7/8/2004CaliforniaContra CostaAntioch1927 Birch Ave12/12/2004CaliforniaContra CostaMartinez625 Marina Vista St3/22/2005CaliforniaContra CostaMichmond2420 Esmond Avenue12/5/2006CaliforniaContra CostaRichmond2420 Esmond Avenue12/5/2006CaliforniaContra CostaEl Sobrante2211 Rancho Road9/20/2007CaliforniaContra CostaRichmond712 Bradford Drive7/29/2008CaliforniaContra CostaRichmond712 Bradford Drive7/29/2008CaliforniaContra CostaBrentwood638 Summerwood Drive2/11/2010CaliforniaContra CostaBrentwood638 Summerwood Drive2/11/2010CaliforniaContra CostaCrockett815 1st Avenue12/9/2010CaliforniaContra CostaBay Point71 Mountain View Avenue3/22/2011<	(	California	Butte	Oroville	1960 Rose Street	4/7/2009
CaliforniaButteGridley124 East Gridley Road5/14/2010CaliforniaButteDurham8200 Durnel Drive5/22/2010CaliforniaButteDurham8200 Durnel Drive5/22/2010CaliforniaCalaverasMountain Ranch 5645 Doster Rd12/20/2004CaliforniaCalaverasMountain Ranch 5645 Doster Rd12/20/2004CaliforniaContra CostaRodeo1120 4th St7/8/2004CaliforniaContra CostaRodeo1120 4th St7/8/2004CaliforniaContra CostaAntioch1927 Birch Ave12/12/2004CaliforniaContra CostaMartinez625 Marina Vista St3/22/2005CaliforniaContra CostaRichmond2420 Esmond Avenue12/5/2006CaliforniaContra CostaRichmond2420 Esmond Avenue12/5/2006CaliforniaContra CostaEl Sobrante2211 Rancho Road9/20/2007CaliforniaContra CostaRichmond712 Bradford Drive7/29/2008CaliforniaContra CostaRichmond712 Bradford Drive7/29/2008CaliforniaContra CostaBrentwood638 Summerwood Drive2/11/2010CaliforniaContra CostaBrentwood638 Summerwood Drive2/11/2010CaliforniaContra CostaCrockett815 1st Avenue12/9/2010CaliforniaContra CostaBay Point71 Mountain View Avenue3/22/2011CaliforniaContra CostaBrentwood1880 East Eden Plains Street <td>(</td> <td>California</td> <td>Butte</td> <td>Oroville</td> <td>5075 Lower Wyandotte Avenue</td> <td>4/7/2009</td>	(	California	Butte	Oroville	5075 Lower Wyandotte Avenue	4/7/2009
CaliforniaButteDurham8200 Durnel Drive5/22/2010CaliforniaButteDurham8200 Durnel Drive5/22/2010CaliforniaCalaverasMountain Ranch 5645 Doster Rd12/20/2004CaliforniaCalaverasMountain Ranch 5645 Doster Rd12/20/2004CaliforniaContra CostaRodeo1120 4th St7/8/2004CaliforniaContra CostaRodeo1120 4th St7/8/2004CaliforniaContra CostaAntioch1927 Birch Ave12/12/2004CaliforniaContra CostaMartinez625 Marina Vista St3/22/2005CaliforniaContra CostaMartinez625 Marina Vista St3/22/2005CaliforniaContra CostaRichmond2420 Esmond Avenue12/5/2006CaliforniaContra CostaEl Sobrante2211 Rancho Road9/20/2007CaliforniaContra CostaRichmond712 Bradford Drive7/29/2008CaliforniaContra CostaRichmond712 Bradford Drive7/29/2008CaliforniaContra CostaBrentwood638 Summerwood Drive2/11/2010CaliforniaContra CostaBrentwood638 Summerwood Drive2/11/2010CaliforniaContra CostaBrentwood638 Summerwood Drive2/11/2010CaliforniaContra CostaBrentwood638 Summerwood Drive2/11/2010CaliforniaContra CostaBay Point71 Mountain View Avenue3/22/2011CaliforniaContra CostaBrentwood1880 East Eden	(	California	Butte	Gridley	124 East Gridley Road	5/14/2010
CaliforniaButteDurham8200 Durnel Drive5/22/2010CaliforniaCalaverasMountain Ranch 5645 Doster Rd12/20/2004CaliforniaCalaverasMountain Ranch 5645 Doster Rd12/20/2004CaliforniaContra CostaRodeo1120 4th St7/8/2004CaliforniaContra CostaRodeo1120 4th St7/8/2004CaliforniaContra CostaAntioch1927 Birch Ave12/12/2004CaliforniaContra CostaMartinez625 Marina Vista St3/22/2005CaliforniaContra CostaMartinez625 Marina Vista St3/22/2005CaliforniaContra CostaRichmond2420 Esmond Avenue12/5/2006CaliforniaContra CostaEl Sobrante2211 Rancho Road9/20/2007CaliforniaContra CostaEl Sobrante2211 Rancho Road9/20/2007CaliforniaContra CostaRichmond712 Bradford Drive7/29/2008CaliforniaContra CostaRichmond712 Bradford Drive7/29/2008CaliforniaContra CostaBrentwood638 Summerwood Drive2/11/2010CaliforniaContra CostaBrentwood638 Summerwood Drive2/11/2010CaliforniaContra CostaBrentwood638 Summerwood Drive2/11/2010CaliforniaContra CostaBrentwood638 Summerwood Drive2/11/2010CaliforniaContra CostaBay Point71 Mountain View Avenue3/22/2011CaliforniaContra CostaBrentwood1880	(	California	Butte	Gridley	124 East Gridley Road	5/14/2010
CaliforniaCalaverasMountain Ranch 5645 Doster Rd12/20/2004CaliforniaCalaverasMountain Ranch 5645 Doster Rd12/20/2004CaliforniaContra CostaRodeo1120 4th St7/8/2004CaliforniaContra CostaRodeo1120 4th St7/8/2004CaliforniaContra CostaAntioch1927 Birch Ave12/12/2004CaliforniaContra CostaMartinez625 Marina Vista St3/22/2005CaliforniaContra CostaMartinez625 Marina Vista St3/22/2005CaliforniaContra CostaRichmond2420 Esmond Avenue12/5/2006CaliforniaContra CostaEl Sobrante2211 Rancho Road9/20/2007CaliforniaContra CostaEl Sobrante2211 Rancho Road9/20/2007CaliforniaContra CostaRichmond712 Bradford Drive7/29/2008CaliforniaContra CostaRichmond712 Bradford Drive7/29/2008CaliforniaContra CostaBrentwood638 Summerwood Drive2/11/2010CaliforniaContra CostaBrentwood638 Summerwood Drive2/11/2010CaliforniaContra CostaCrockett815 1st Avenue12/9/2010CaliforniaContra CostaBay Point71 Mountain View Avenue3/22/2011CaliforniaContra CostaBrentwood1880 East Eden Plains Street10/2/2014CaliforniaContra CostaBrentwood1880 East Eden Plains Street10/2/2014CaliforniaContra Costa	(	California	Butte	Durham	8200 Durnel Drive	5/22/2010
CaliforniaCalaverasMountain Ranch 5645 Doster Rd12/20/2004CaliforniaContra CostaRodeo1120 4th St7/8/2004CaliforniaContra CostaRodeo1120 4th St7/8/2004CaliforniaContra CostaAntioch1927 Birch Ave12/12/2004CaliforniaContra CostaMartinez625 Marina Vista St3/22/2005CaliforniaContra CostaRichmond2420 Esmond Avenue12/5/2006CaliforniaContra CostaEl Sobrante2211 Rancho Road9/20/2007CaliforniaContra CostaEl Sobrante2211 Rancho Road9/20/2007CaliforniaContra CostaRichmond712 Bradford Drive7/29/2008CaliforniaContra CostaRichmond712 Bradford Drive7/29/2008CaliforniaContra CostaBrentwood638 Summerwood Drive2/11/2010CaliforniaContra CostaBrentwood638 Summerwood Drive2/11/2010CaliforniaContra CostaCrockett815 1st Avenue12/9/2010CaliforniaContra CostaCrockett815 1st Avenue12/9/2010CaliforniaContra CostaBay Point71 Mountain View Avenue3/22/2011CaliforniaContra CostaBrentwood1880 East Eden Plains Street10/2/2014CaliforniaContra CostaBrentwood1880 East Eden Plains Street10/2/2014CaliforniaContra CostaConcord5075 Commerical Circle5/14/2020CaliforniaDel Norte<	(	California	Butte	Durham	8200 Durnel Drive	5/22/2010
CaliforniaContra CostaRodeo1120 4th St7/8/2004CaliforniaContra CostaRodeo1120 4th St7/8/2004CaliforniaContra CostaAntioch1927 Birch Ave12/12/2004CaliforniaContra CostaMartinez625 Marina Vista St3/22/2005CaliforniaContra CostaMartinez625 Marina Vista St3/22/2005CaliforniaContra CostaRichmond2420 Esmond Avenue12/5/2006CaliforniaContra CostaEl Sobrante2211 Rancho Road9/20/2007CaliforniaContra CostaEl Sobrante2211 Rancho Road9/20/2007CaliforniaContra CostaRichmond712 Bradford Drive7/29/2008CaliforniaContra CostaRichmond712 Bradford Drive7/29/2008CaliforniaContra CostaBrentwood638 Summerwood Drive2/11/2010CaliforniaContra CostaBrentwood638 Summerwood Drive2/11/2010CaliforniaContra CostaCrockett815 1st Avenue12/9/2010CaliforniaContra CostaBay Point71 Mountain View Avenue3/22/2011CaliforniaContra CostaBrentwood1880 East Eden Plains Street10/2/2014CaliforniaContra CostaBrentwood1880 East Eden Plains Street10/2/2014CaliforniaContra CostaBrentwood1880 East Eden Plains Street10/2/2014CaliforniaContra CostaBrentwood1880 East Eden Plains Street10/2/2014Ca	(	California	Calaveras	Mountain Ranch	5645 Doster Rd	12/20/2004
CaliforniaContra CostaRodeo1120 4th St7/8/2004CaliforniaContra CostaAntioch1927 Birch Ave12/12/2004CaliforniaContra CostaMartinez625 Marina Vista St3/22/2005CaliforniaContra CostaRichmond2420 Esmond Avenue12/5/2006CaliforniaContra CostaEl Sobrante2211 Rancho Road9/20/2007CaliforniaContra CostaEl Sobrante2211 Rancho Road9/20/2007CaliforniaContra CostaRichmond712 Bradford Drive7/29/2008CaliforniaContra CostaRichmond712 Bradford Drive7/29/2008CaliforniaContra CostaBrentwood638 Summerwood Drive2/11/2010CaliforniaContra CostaBrentwood638 Summerwood Drive2/11/2010CaliforniaContra CostaBrentwood638 Summerwood Drive2/11/2010CaliforniaContra CostaCrockett815 1st Avenue12/9/2010CaliforniaContra CostaBay Point71 Mountain View Avenue3/22/2011CaliforniaContra CostaBay Point71 Mountain View Avenue3/22/2011CaliforniaContra CostaBrentwood1880 East Eden Plains Street10/2/2014CaliforniaContra CostaBrentwood1880 East Eden Plains Street10/2/2014CaliforniaContra CostaBrentwood1880 East Eden Plains Street10/2/2014CaliforniaContra CostaConcord5075 Commerical Circle5/14/2020 <td>(</td> <td>California</td> <td>Calaveras</td> <td>Mountain Ranch</td> <td>5645 Doster Rd</td> <td>12/20/2004</td>	(	California	Calaveras	Mountain Ranch	5645 Doster Rd	12/20/2004
CaliforniaContra CostaAntioch1927 Birch Ave12/12/2004CaliforniaContra CostaMartinez625 Marina Vista St3/22/2005CaliforniaContra CostaRichmond2420 Esmond Avenue12/5/2006CaliforniaContra CostaEl Sobrante2211 Rancho Road9/20/2007CaliforniaContra CostaEl Sobrante2211 Rancho Road9/20/2007CaliforniaContra CostaRichmond712 Bradford Drive7/29/2008CaliforniaContra CostaRichmond712 Bradford Drive7/29/2008CaliforniaContra CostaBrentwood638 Summerwood Drive2/11/2010CaliforniaContra CostaBrentwood638 Summerwood Drive2/11/2010CaliforniaContra CostaCrockett815 1st Avenue12/9/2010CaliforniaContra CostaCrockett815 1st Avenue12/9/2010CaliforniaContra CostaBay Point71 Mountain View Avenue3/22/2011CaliforniaContra CostaBrentwood1880 East Eden Plains Street10/2/2014CaliforniaContra CostaBrentwood1880 East Eden Plains Street10/2/2014CaliforniaContra CostaConcord5075 Commerical Circle5/14/2020CaliforniaDel NorteCrescent City1733 Wildwood Ln4/14/2004CaliforniaDel NorteCrescent City1733 Wildwood Ln4/14/2004	(	California	Contra Costa	Rodeo	1120 4th St	7/8/2004
CaliforniaContra CostaAntioch1927 Birch Ave12/12/2004CaliforniaContra CostaMartinez625 Marina Vista St3/22/2005CaliforniaContra CostaRichmond2420 Esmond Avenue12/5/2006CaliforniaContra CostaEl Sobrante2211 Rancho Road9/20/2007CaliforniaContra CostaEl Sobrante2211 Rancho Road9/20/2007CaliforniaContra CostaRichmond712 Bradford Drive7/29/2008CaliforniaContra CostaRichmond712 Bradford Drive7/29/2008CaliforniaContra CostaBrentwood638 Summerwood Drive2/11/2010CaliforniaContra CostaBrentwood638 Summerwood Drive2/11/2010CaliforniaContra CostaCrockett815 1st Avenue12/9/2010CaliforniaContra CostaCrockett815 1st Avenue12/9/2010CaliforniaContra CostaBay Point71 Mountain View Avenue3/22/2011CaliforniaContra CostaBrentwood1880 East Eden Plains Street10/2/2014CaliforniaContra CostaBrentwood1880 East Eden Plains Street10/2/2014CaliforniaContra CostaBrentwood1880 East Eden Plains Street10/2/2014CaliforniaContra CostaConcord5075 Commerical Circle5/14/2020CaliforniaDel NorteCrescent City1733 Wildwood Ln4/14/2004	(	California	Contra Costa	Rodeo	1120 4th St	7/8/2004
CaliforniaContra CostaMartinez625 Marina Vista St3/22/2005CaliforniaContra CostaMartinez625 Marina Vista St3/22/2005CaliforniaContra CostaRichmond2420 Esmond Avenue12/5/2006CaliforniaContra CostaEl Sobrante2211 Rancho Road9/20/2007CaliforniaContra CostaEl Sobrante2211 Rancho Road9/20/2007CaliforniaContra CostaRichmond712 Bradford Drive7/29/2008CaliforniaContra CostaRichmond712 Bradford Drive7/29/2008CaliforniaContra CostaBrentwood638 Summerwood Drive2/11/2010CaliforniaContra CostaBrentwood638 Summerwood Drive2/11/2010CaliforniaContra CostaCrockett815 1st Avenue12/9/2010CaliforniaContra CostaCrockett815 1st Avenue12/9/2010CaliforniaContra CostaBay Point71 Mountain View Avenue3/22/2011CaliforniaContra CostaBrentwood1880 East Eden Plains Street10/2/2014CaliforniaContra CostaBrentwood1880 East Eden Plains Street10/2/2014CaliforniaContra CostaConcord5075 Commerical Circle5/14/2020CaliforniaDel NorteCrescent City1733 Wildwood Ln4/14/2004CaliforniaDel NorteCrescent City1733 Wildwood Ln4/14/2004	(	California	Contra Costa	Antioch	1927 Birch Ave	12/12/2004
CaliforniaContra CostaMartinez625 Marina Vista St3/22/2005CaliforniaContra CostaRichmond2420 Esmond Avenue12/5/2006CaliforniaContra CostaEl Sobrante2211 Rancho Road9/20/2007CaliforniaContra CostaRichmond712 Bradford Drive7/29/2008CaliforniaContra CostaRichmond712 Bradford Drive7/29/2008CaliforniaContra CostaBrentwood638 Summerwood Drive2/11/2010CaliforniaContra CostaBrentwood638 Summerwood Drive2/11/2010CaliforniaContra CostaCrockett815 1st Avenue12/9/2010CaliforniaContra CostaCrockett815 1st Avenue12/9/2010CaliforniaContra CostaBay Point71 Mountain View Avenue3/22/2011CaliforniaContra CostaBrentwood1880 East Eden Plains Street10/2/2014CaliforniaContra CostaBrentwood1880 East Eden Plains Street10/2/2014CaliforniaContra CostaBrentwood1880 East Eden Plains Street10/2/2014CaliforniaContra CostaConcord5075 Commerical Circle5/14/2020CaliforniaDel NorteCrescent City1733 Wildwood Ln4/14/2004CaliforniaDel NorteCrescent City1733 Wildwood Ln4/14/2004	(	California	Contra Costa	Martinez	625 Marina Vista St	
CaliforniaContra CostaEl Sobrante2211 Rancho Road9/20/2007CaliforniaContra CostaEl Sobrante2211 Rancho Road9/20/2007CaliforniaContra CostaRichmond712 Bradford Drive7/29/2008CaliforniaContra CostaRichmond712 Bradford Drive7/29/2008CaliforniaContra CostaBrentwood638 Summerwood Drive2/11/2010CaliforniaContra CostaBrentwood638 Summerwood Drive2/11/2010CaliforniaContra CostaCrockett815 1st Avenue12/9/2010CaliforniaContra CostaCrockett815 1st Avenue12/9/2010CaliforniaContra CostaBay Point71 Mountain View Avenue3/22/2011CaliforniaContra CostaBrentwood1880 East Eden Plains Street10/2/2014CaliforniaContra CostaBrentwood1880 East Eden Plains Street10/2/2014CaliforniaContra CostaConcord5075 Commerical Circle5/14/2020CaliforniaDel NorteCrescent City1733 Wildwood Ln4/14/2004CaliforniaDel NorteCrescent City1733 Wildwood Ln4/14/2004	(	California	Contra Costa	Martinez	625 Marina Vista St	3/22/2005
CaliforniaContra CostaEl Sobrante2211 Rancho Road9/20/2007CaliforniaContra CostaEl Sobrante2211 Rancho Road9/20/2007CaliforniaContra CostaRichmond712 Bradford Drive7/29/2008CaliforniaContra CostaRichmond712 Bradford Drive7/29/2008CaliforniaContra CostaBrentwood638 Summerwood Drive2/11/2010CaliforniaContra CostaBrentwood638 Summerwood Drive2/11/2010CaliforniaContra CostaCrockett815 1st Avenue12/9/2010CaliforniaContra CostaCrockett815 1st Avenue12/9/2010CaliforniaContra CostaBay Point71 Mountain View Avenue3/22/2011CaliforniaContra CostaBrentwood1880 East Eden Plains Street10/2/2014CaliforniaContra CostaBrentwood1880 East Eden Plains Street10/2/2014CaliforniaContra CostaConcord5075 Commerical Circle5/14/2020CaliforniaDel NorteCrescent City1733 Wildwood Ln4/14/2004CaliforniaDel NorteCrescent City1733 Wildwood Ln4/14/2004	(	California	Contra Costa	Richmond	2420 Esmond Avenue	
CaliforniaContra CostaEl Sobrante2211 Rancho Road9/20/2007CaliforniaContra CostaRichmond712 Bradford Drive7/29/2008CaliforniaContra CostaRichmond712 Bradford Drive7/29/2008CaliforniaContra CostaBrentwood638 Summerwood Drive2/11/2010CaliforniaContra CostaBrentwood638 Summerwood Drive2/11/2010CaliforniaContra CostaCrockett815 1st Avenue12/9/2010CaliforniaContra CostaCrockett815 1st Avenue12/9/2010CaliforniaContra CostaBay Point71 Mountain View Avenue3/22/2011CaliforniaContra CostaBay Point71 Mountain View Avenue3/22/2011CaliforniaContra CostaBrentwood1880 East Eden Plains Street10/2/2014CaliforniaContra CostaBrentwood1880 East Eden Plains Street10/2/2014CaliforniaContra CostaConcord5075 Commerical Circle5/14/2020CaliforniaDel NorteCrescent City1733 Wildwood Ln4/14/2004CaliforniaDel NorteCrescent City1733 Wildwood Ln4/14/2004	(	California	Contra Costa	El Sobrante	2211 Rancho Road	
CaliforniaContra CostaRichmond712 Bradford Drive7/29/2008CaliforniaContra CostaRichmond712 Bradford Drive7/29/2008CaliforniaContra CostaBrentwood638 Summerwood Drive2/11/2010CaliforniaContra CostaBrentwood638 Summerwood Drive2/11/2010CaliforniaContra CostaCrockett815 1st Avenue12/9/2010CaliforniaContra CostaCrockett815 1st Avenue12/9/2010CaliforniaContra CostaBay Point71 Mountain View Avenue3/22/2011CaliforniaContra CostaBay Point71 Mountain View Avenue3/22/2011CaliforniaContra CostaBrentwood1880 East Eden Plains Street10/2/2014CaliforniaContra CostaBrentwood1880 East Eden Plains Street10/2/2014CaliforniaContra CostaConcord5075 Commerical Circle5/14/2020CaliforniaDel NorteCrescent City1733 Wildwood Ln4/14/2004CaliforniaDel NorteCrescent City1733 Wildwood Ln4/14/2004	(	California	Contra Costa	El Sobrante	2211 Rancho Road	
CaliforniaContra CostaRichmond712 Bradford Drive7/29/2008CaliforniaContra CostaBrentwood638 Summerwood Drive2/11/2010CaliforniaContra CostaBrentwood638 Summerwood Drive2/11/2010CaliforniaContra CostaCrockett815 1st Avenue12/9/2010CaliforniaContra CostaCrockett815 1st Avenue12/9/2010CaliforniaContra CostaBay Point71 Mountain View Avenue3/22/2011CaliforniaContra CostaBay Point71 Mountain View Avenue3/22/2011CaliforniaContra CostaBrentwood1880 East Eden Plains Street10/2/2014CaliforniaContra CostaBrentwood1880 East Eden Plains Street10/2/2014CaliforniaContra CostaConcord5075 Commerical Circle5/14/2020CaliforniaDel NorteCrescent City1733 Wildwood Ln4/14/2004CaliforniaDel NorteCrescent City1733 Wildwood Ln4/14/2004	(	California	Contra Costa	Richmond	712 Bradford Drive	
CaliforniaContra CostaBrentwood638 Summerwood Drive2/11/2010CaliforniaContra CostaBrentwood638 Summerwood Drive2/11/2010CaliforniaContra CostaCrockett815 1st Avenue12/9/2010CaliforniaContra CostaCrockett815 1st Avenue12/9/2010CaliforniaContra CostaBay Point71 Mountain View Avenue3/22/2011CaliforniaContra CostaBrentwood1880 East Eden Plains Street10/2/2014CaliforniaContra CostaBrentwood1880 East Eden Plains Street10/2/2014CaliforniaContra CostaConcord5075 Commerical Circle5/14/2020CaliforniaDel NorteCrescent City1733 Wildwood Ln4/14/2004CaliforniaDel NorteCrescent City1733 Wildwood Ln4/14/2004					712 Bradford Drive	
CaliforniaContra CostaBrentwood638 Summerwood Drive2/11/2010CaliforniaContra CostaCrockett815 1st Avenue12/9/2010CaliforniaContra CostaCrockett815 1st Avenue12/9/2010CaliforniaContra CostaBay Point71 Mountain View Avenue3/22/2011CaliforniaContra CostaBrentwood1880 East Eden Plains Street10/2/2014CaliforniaContra CostaBrentwood1880 East Eden Plains Street10/2/2014CaliforniaContra CostaConcord5075 Commerical Circle5/14/2020CaliforniaDel NorteCrescent City1733 Wildwood Ln4/14/2004CaliforniaDel NorteCrescent City1733 Wildwood Ln4/14/2004	(	California		Brentwood		
CaliforniaContra CostaCrockett815 1st Avenue12/9/2010CaliforniaContra CostaCrockett815 1st Avenue12/9/2010CaliforniaContra CostaBay Point71 Mountain View Avenue3/22/2011CaliforniaContra CostaBay Point71 Mountain View Avenue3/22/2011CaliforniaContra CostaBrentwood1880 East Eden Plains Street10/2/2014CaliforniaContra CostaBrentwood1880 East Eden Plains Street10/2/2014CaliforniaContra CostaConcord5075 Commerical Circle5/14/2020CaliforniaDel NorteCrescent City1733 Wildwood Ln4/14/2004CaliforniaDel NorteCrescent City1733 Wildwood Ln4/14/2004				_		
CaliforniaContra CostaCrockett815 1st Avenue12/9/2010CaliforniaContra CostaBay Point71 Mountain View Avenue3/22/2011CaliforniaContra CostaBay Point71 Mountain View Avenue3/22/2011CaliforniaContra CostaBrentwood1880 East Eden Plains Street10/2/2014CaliforniaContra CostaBrentwood1880 East Eden Plains Street10/2/2014CaliforniaContra CostaConcord5075 Commerical Circle5/14/2020CaliforniaDel NorteCrescent City1733 Wildwood Ln4/14/2004CaliforniaDel NorteCrescent City1733 Wildwood Ln4/14/2004	(	California	Contra Costa	Crockett	815 1st Avenue	
CaliforniaContra CostaBay Point71 Mountain View Avenue3/22/2011CaliforniaContra CostaBay Point71 Mountain View Avenue3/22/2011CaliforniaContra CostaBrentwood1880 East Eden Plains Street10/2/2014CaliforniaContra CostaBrentwood1880 East Eden Plains Street10/2/2014CaliforniaContra CostaConcord5075 Commerical Circle5/14/2020CaliforniaDel NorteCrescent City1733 Wildwood Ln4/14/2004CaliforniaDel NorteCrescent City1733 Wildwood Ln4/14/2004						
CaliforniaContra CostaBay Point71 Mountain View Avenue3/22/2011CaliforniaContra CostaBrentwood1880 East Eden Plains Street10/2/2014CaliforniaContra CostaBrentwood1880 East Eden Plains Street10/2/2014CaliforniaContra CostaConcord5075 Commerical Circle5/14/2020CaliforniaDel NorteCrescent City1733 Wildwood Ln4/14/2004CaliforniaDel NorteCrescent City1733 Wildwood Ln4/14/2004						
CaliforniaContra CostaBrentwood1880 East Eden Plains Street10/2/2014CaliforniaContra CostaBrentwood1880 East Eden Plains Street10/2/2014CaliforniaContra CostaConcord5075 Commerical Circle5/14/2020CaliforniaDel NorteCrescent City1733 Wildwood Ln4/14/2004CaliforniaDel NorteCrescent City1733 Wildwood Ln4/14/2004				•		
CaliforniaContra CostaBrentwood1880 East Eden Plains Street10/2/2014CaliforniaContra CostaConcord5075 Commerical Circle5/14/2020CaliforniaDel NorteCrescent City1733 Wildwood Ln4/14/2004CaliforniaDel NorteCrescent City1733 Wildwood Ln4/14/2004				•		
CaliforniaContra CostaConcord5075 Commerical Circle5/14/2020CaliforniaDel NorteCrescent City1733 Wildwood Ln4/14/2004CaliforniaDel NorteCrescent City1733 Wildwood Ln4/14/2004						
California Del Norte Crescent City 1733 Wildwood Ln 4/14/2004 California Del Norte Crescent City 1733 Wildwood Ln 4/14/2004						
California Del Norte Crescent City 1733 Wildwood Ln 4/14/2004						
				•		
California El Dorado El Dorado 6841 Union Mine Rd 4/29/2004				•		
California El Dorado El Dorado 6841 Union Mine Rd 4/29/2004						
California Fresno Reedley 22134 E Hogan Ave 1/15/2004						
California Fresno Reedley 22134 E Hogan Ave 1/15/2004  California Fresno Reedley 22134 E Hogan Ave 1/15/2004				•		
California Fresno Fresno 12884 S Elm Ave 7/15/2004				-	<del>-</del>	
California Fresno Fresno 12884 S Elm Ave 7/15/2004  California Fresno 12884 S Elm Ave 7/15/2004						
	(				1400# 11UU AVE	// L )//UU4
Camornia (1650) (1650) (513 F.COHEII //15/7004	,		Fresno	Fresno	1315 E Cornell	7/15/2004

California	Fresno	Fresno	1315 E Cornell	7/15/2004
California	Fresno	Fresno	7090 N Fruit Ave 140	7/13/2004
California	Fresno	Coalinga	47932 Lost Hills Rd	8/30/2004
California	Fresno	Fresno	4822 E Mono St	6/9/2005
California	Fresno	Fresno	4822 E Mono St	6/9/2005
California	Fresno	San Joaquin	2243 Eldorado S B	3/10/2006
California	Fresno	Fresno	2540 North Floyd Avenue	11/24/2006
California	Fresno	Fresno	2540 North Floyd Avenue	11/24/2006
California	Fresno	Caruthers	14594 South Elm Avenue	11/28/2006
California	Fresno	Caruthers	14594 South Elm Avenue	11/28/2006
California	Fresno	Fresno	8971 Mountain View	12/13/2006
California	Fresno	Fresno	8971 Mountain View	12/13/2006
California	Fresno	Fowler	6424 South Fowler Avenue	8/21/2007
California	Fresno	Reedley	20069 Clayton Avenue	12/8/2007
California	Fresno	Reedley	20069 Clayton Avenue	12/8/2007
California	Fresno	Fresno	4409 East Hedges Avenue A	12/16/2008
California	Fresno	Dos Palos	43186 Merrill Avenue	4/15/2010
California	Fresno	Dos Palos	43186 Merrill Avenue	4/15/2010
California	Fresno	Clovis	287 West Barstow Avenue 125k	10/26/2012
California	Fresno	Fresno	3001 West Swift Ave Avenue 10	8/6/2013
California	Fresno	Fresno	3001 West Swift Ave Avenue 10	8/6/2013
California	Fresno	Squaw Valley	46992 Creekside Road	11/18/2013
California	Fresno	Fresno	4851 North N Cedar Ave Avenu	1/6/2014
California	Fresno	Fresno	3852 East E Olive Ave Avenue 2	1/14/2014
California	Fresno	Fresno	3852 East E Olive Ave Avenue 2	1/14/2014
California	Fresno	Fresno	3025 East E Gettysburg Ave Ave	1/21/2014
California	Fresno	Fresno	3025 East E Gettysburg Ave Ave	1/21/2014
California	Fresno	Fresno	7675 N First Street Box 203	9/6/2015
California	Fresno	Fresno	4102 E North Avenue	12/24/2015
California	Fresno	Fresno	2715 N Millbrook Avenue	2/3/2016
California	Fresno	Fresno	2715 N Millbrook Avenue	2/3/2016
California	Glenn	Willows	5627 County Road 69	5/12/2004
California	Glenn	Willows	5627 County Road 69	5/12/2004
California	Humboldt	Fortuna	1788 Penn Ave	3/2/2004
California	Humboldt	Fortuna	1788 Penn Ave	3/2/2004
California	Humboldt	Mckinleyville	2331 Central Ave 4	3/25/2004
California	Humboldt	Eureka	1984 Gage Ln	4/27/2004
California	Humboldt	Blue Lake	113 Raymar Ave	5/9/2005
California	Humboldt	Eureka	1034 14th St	6/6/2005
California	Humboldt	Eureka	1034 14th St	6/6/2005
California	Humboldt	Eureka	1323 Summer Street	6/15/2006
California	Humboldt	Arcata	258 Lupin Avenue	8/30/2006
California	Humboldt	Arcata	258 Lupin Avenue	8/30/2006
California	Imperial	Holtville	819 1/2 Fern St	1/28/2004
California	Imperial	Holtville	819 1/2 Fern St	1/28/2004
California	Imperial	Holtville	2300 Slayton Rd	2/5/2004
California	Imperial	Seeley	2205 Haskell Rd	7/20/2004
34011114		555.51		,, 23, 2004

Galifornia         Imperial         Holtville         819 1/2 Fern Ave         3/20/2006           California         Kern         Shafter         18478 S Shafter Ave         1/23/2004           California         Kern         Shafter         18478 S Shafter Ave         1/23/2004           California         Kern         Delano         1305 20th Ave         2/4/2004           California         Kern         Delano         1305 20th Ave         2/4/2004           California         Kern         Bakersfield         2600 Norman Ave         5/26/2004           California         Kern         Taft         412 Kern St         8/26/2004           California         Kern         Lake Isabella         3105 Wenyor         9/21/2004           California         Kern         Regerest         709 W Atkins Ave         12/9/2004           California         Kern         Bakersfield         2714 Allen Rd         3/22/2005 <td< th=""><th>California</th><th>Imporial</th><th>Haltvilla.</th><th>910 1/2 Form Avo</th><th>2/20/2006</th></td<>	California	Imporial	Haltvilla.	910 1/2 Form Avo	2/20/2006
California         Kern         Shafter         18478 S Shafter Ave         1/23/2004           California         Kern         Shafter         18478 S Shafter Ave         1/23/2004           California         Kern         Delano         1305 20th Ave         2/4/2004           California         Kern         Bakersfield         8614 Fuller         2/22/2004           California         Kern         Bakersfield         2600 Norman Ave         5/26/2004           California         Kern         Bakersfield         2600 Norman Ave         5/26/2004           California         Kern         Shafter         3139 Burbank Ave         6/12/2004           California         Kern         Taft         412 Kern St         8/26/2004           California         Kern         Taft         412 Kern St         8/26/2004           California         Kern         Lake Isabella         3105 Wenyor         9/21/2004           California         Kern         Ridgecrest         709 W Atkins Ave         12/9/2004           California         Kern         Bakersfield         2714 Allen Rd         3/22/2005           California         Kern         Bakersfield         2714 Allen Rd         3/22/2005           California </td <td></td> <td>•</td> <td></td> <td>•</td> <td></td>		•		•	
California         Kern         Delano         1305 20th Ave         2/4/2004           California         Kern         Delano         1305 20th Ave         2/4/2004           California         Kern         Delano         1305 20th Ave         2/4/2004           California         Kern         Bakersfield         2600 Norman Ave         5/26/2004           California         Kern         Bakersfield         2600 Norman Ave         5/26/2004           California         Kern         Shafter         31396 Burbank Ave         6/12/2004           California         Kern         Lake Isabella         3105 Wenyor         9/21/2004           California         Kern         Lake Isabella         3105 Wenyor         9/21/2004           California         Kern         Rern         Bakersfield         3210 Sakalae Dr         3/15/2005           California         Kern         Bakersfield         321 Oakdale Dr         3/15/2005           California         Kern         Bakersfield         2714 Allen Rd         3/22/2005           California         Kern         Bakersfield         2714 Allen Rd         3/22/2005           California         Kern         Bakersfield         200 Miraflores         2/28/2006		•		•	
California         Kern         Delano         1305 20th Ave         2/4/2004           California         Kern         Delano         1305 20th Ave         2/4/2004           California         Kern         Bakersfield         8614 Fuller         2/22/2004           California         Kern         Bakersfield         2600 Norman Ave         5/26/2004           California         Kern         Shafter         31396 Burbank Ave         6/12/2004           California         Kern         Taft         412 Kern St         8/26/2004           California         Kern         Lake Isabella         3105 Wenyor         9/21/2004           California         Kern         Lake Isabella         3105 Wenyor         9/21/2004           California         Kern         Lake Isabella         3105 Wenyor         9/21/2004           California         Kern         Bakersfield         321 Oakdale Dr         3/15/2005           California         Kern         Bakersfield         2714 Allen Rd         3/22/2005           California         Kern         Bakersfield         2714 Allen Rd         3/22/2005           California         Kern         Bakersfield         2314 Center St         10/19/2005           California <td></td> <td></td> <td></td> <td></td> <td></td>					
California         Kern         Delano         1305 20th Ave         2/4/2004           California         Kern         Bakersfield         8614 Fuller         2/22/2004           California         Kern         Bakersfield         2600 Norman Ave         5/26/2004           California         Kern         Shafter         31396 Burbank Ave         6/12/2004           California         Kern         Taft         412 Kern St         8/26/2004           California         Kern         Lake Isabella         3105 Wenyor         9/21/2004           California         Kern         Lake Isabella         3105 Wenyor         9/21/2004           California         Kern         Ridgecrest         709 W Atkins Ave         12/9/2004           California         Kern         Bakersfield         321 Oakdale Dr         3/15/2005           California         Kern         Bakersfield         2714 Allen Rd         3/22/2005           California         Kern         Bakersfield         2714 Allen Rd         3/22/2005           California         Kern         Bakersfield         2014 Center St         10/19/2005           California         Kern         Bakersfield         200 Miraflores         2/28/2006           Cali					
California         Kern         Bakersfield         8614 Fuller         2/22/2004           California         Kern         Bakersfield         2600 Norman Ave         5/26/2004           California         Kern         Bakersfield         2600 Norman Ave         5/26/2004           California         Kern         Shafter         31396 Burbank Ave         6/12/2004           California         Kern         Lake Isabella         3105 Wenyor         9/21/2004           California         Kern         Lake Isabella         3105 Wenyor         9/21/2004           California         Kern         Ridgecrest         709 W Atkins Ave         12/9/2005           California         Kern         Bakersfield         321 Oakdale Dr         3/15/2005           California         Kern         Bakersfield         2714 Allen Rd         3/22/2005           California         Kern         Bakersfield         2714 Allen Rd         3/22/2005           California         Kern         Bakersfield         2314 Center St         10/19/2005           California         Kern         Bakersfield         200 Miraflores         2/28/2006           California         Kern         Bakersfield         200 Miraflores         2/28/2006 <tr< td=""><td></td><td></td><td></td><td></td><td></td></tr<>					
California Kern Bakersfield 2600 Norman Ave 5/26/2004 California Kern Bakersfield 2600 Norman Ave 5/26/2004 California Kern Shafter 31396 Burbank Ave 6/12/2004 California Kern Taft 412 Kern St 8/26/2004 California Kern Lake Isabella 3105 Wenyor 9/21/2004 California Kern Lake Isabella 3105 Wenyor 9/21/2004 California Kern Bakersfield 3105 Wenyor 9/21/2004 California Kern Ridgecrest 709 W Atkins Ave 12/9/2004 California Kern Bakersfield 321 Oakdale Dr 3/15/2005 California Kern Bakersfield 2714 Allen Rd 3/22/2005 California Kern Bakersfield 2714 Allen Rd 3/22/2005 California Kern Bakersfield 2714 Allen Rd 3/22/2005 California Kern Bakersfield 211 Center St 10/19/2005 California Kern Bakersfield 200 Miraflores 2/28/2006 California Kern Bakersfield 200 Miraflores 2/28/2006 California Kern Bakersfield 101 Agarnsey Ln 3/20/2006 California Kern Bakersfield 101 Agarnsey Ln 3/20/2006 California Kern Bakersfield 101 Agarnsey Ln 3/20/2006 California Kern Bakersfield 109 Clyde Street 4/26/2006 California Kern Bakersfield 109 Clyde Street 4/26/2006 California Kern Bakersfield 200 Miraflores Avenue 3/18/2007 California Kern Bakersfield 200 Miraflores Avenue 3/18/2007 California Kern Bakersfield 200 Miraflores Avenue 3/18/2007 California Kern Bakersfield 200 Miraflores Avenue 6/4/2007 California Kern Bakersfield 200 Miraflores Avenue 3/18/2007 California Kern Bakersfield 200 Miraflores Avenue 6/4/2007 California Kern Bakersfield 200 Miraflores Avenue 6/4/2007 California Kern Bakersfield 345 West Moyer Avenue 6/4/2007 California Kern Lamont 10224 San Emidio Street 7/11/2007 California Kern Lamont 10224 San Emidio Street 7/11/2007 California Kern Lamont 8008 Middleton Lane 5/19/2008 California Kern Bakersfield 3801 Newcombe Court 3/3/2011 California Kern Bakersfield 218 El Tejon Avenue 7/8/2011 California Kern Bakersfield 7601 Redbank 12/13/2001 California Kern					
California Kern Shafter 31396 Burbank Ave 6/12/2004 California Kern Shafter 31396 Burbank Ave 6/12/2004 California Kern Lake Isabella 3105 Wenyor 9/21/2004 California Kern Lake Isabella 3105 Wenyor 9/21/2004 California Kern Lake Isabella 3105 Wenyor 9/21/2004 California Kern Ridgecrest 709 W Atkins Ave 12/9/2004 California Kern Bakersfield 321 Oakdale Dr 3/15/2005 California Kern Bakersfield 2714 Allen Rd 3/22/2005 California Kern Bakersfield 200 Miraflores 2/28/2006 California Kern Bakersfield 101 Agarnsey Ln 3/20/2006 California Kern Bakersfield 109 Clyde Street 4/26/2006 California Kern Bakersfield 109 Clyde Street 4/26/2006 California Kern Bakersfield 109 Clyde Street 4/26/2006 California Kern Bakersfield 200 Miraflores Avenue 3/18/2007 California Kern Bakersfield 200 Miraflores Avenue 3/18/2007 California Kern Bakersfield 200 Miraflores Avenue 6/4/2007 California Kern Bakersfield 200 Miraflores Avenue 6/4/2007 California Kern Bakersfield 345 West Moyer Avenue 6/4/2007 California Kern Lamont 10224 San Emidio Street 7/11/2007 California Kern Lamont 8008 Middleton Lane 5/19/2008 California Kern Lamont 8008 Middleton Lane 5/19/2008 California Kern Bakersfield 3801 Newcombe Court 3/3/2011 California Kern Bakersfield 218 El Tejon Avenue 7/8/2011 California Kern Bakersfield 2804 La Tonia Court 3/3/2011 California Kern Bakersfield 218 El Tejon Avenue 7/8/2011 California Kern Bakersfield 7601 Redbank 12/13/2011 California Kern Bake					
California Kern Taft 412 Kern St 8/26/2004 California Kern Lake Isabella 3105 Wenyor 9/21/2004 California Kern Lake Isabella 3105 Wenyor 9/21/2004 California Kern Lake Isabella 3105 Wenyor 9/21/2004 California Kern Ridgecrest 709 W Atkins Ave 12/9/2004 California Kern Bakersfield 321 Oakdale Dr 3/15/2005 California Kern Bakersfield 2714 Allen Rd 3/22/2005 California Kern Bakersfield 2314 Center St 10/19/2005 California Kern Bakersfield 200 Miraflores 2/28/2006 California Kern Bakersfield 200 Miraflores 2/28/2006 California Kern Bakersfield 101 Agarnsey Ln 3/20/2006 California Kern Bakersfield 101 Agarnsey Ln 3/20/2006 California Kern Bakersfield 109 Clyde Street 4/26/2006 California Kern Bakersfield 109 Clyde Street 4/26/2006 California Kern Bakersfield 109 Clyde Street 4/26/2006 California Kern Bakersfield 200 Miraflores Avenue 3/18/2007 California Kern Bakersfield 200 Miraflores Avenue 3/18/2007 California Kern Bakersfield 200 Miraflores Avenue 3/18/2007 California Kern Bakersfield 200 Miraflores Avenue 6/4/2007 California Kern Lamont 10224 San Emidio Street 7/11/2007 California Kern Lamont 10224 San Emidio Street 7/11/2007 California Kern Lamont 8008 Middleton Lane 5/19/2008 California Kern Lamont 8008 Middleton Lane 5/19/2008 California Kern Bakersfield 8th Street 6/22/2009 California Kern Bakersfield 3801 Newcombe Court 3/3/2011 California Kern Bakersfield 3801 Newcombe Court 3/3/2011 California Kern Bakersfield 3801 Newcombe Court 3/3/2011 California Kern Bakersfield 3804 La Tonia Court 3/3/2011 California Kern Bakersfield 3804 La Tonia Court 3/3/2011 California Kern Bakersfield 218 El Tejon Avenue 7/8/2011 California Kern Bakersfield 218 El Tejon Avenue 7/8/2011 California Kern		Kern		2600 Norman Ave	
California Kern Lake Isabella 3105 Wenyor 9/21/2004 California Kern Lake Isabella 3105 Wenyor 9/21/2004 California Kern Ridgecrest 709 W Atkins Ave 12/9/2004 California Kern Bakersfield 321 Oakdale Dr 3/15/2005 California Kern Bakersfield 2714 Allen Rd 3/22/2005 California Kern Bakersfield 2714 Allen Rd 3/22/2005 California Kern Bakersfield 2714 Allen Rd 3/22/2005 California Kern Bakersfield 2714 Fr Lierly St 6/20/2005 California Kern Bakersfield 2714 Center St 10/19/2005 California Kern Bakersfield 200 Miraflores 2/28/2006 California Kern Bakersfield 200 Miraflores 2/28/2006 California Kern Bakersfield 200 Miraflores 2/28/2006 California Kern Bakersfield 101 Agarnsey Ln 3/20/2006 California Kern Bakersfield 101 Agarnsey Ln 3/20/2006 California Kern Bakersfield 109 Clyde Street 4/26/2006 California Kern Bakersfield 109 Clyde Street 4/26/2006 California Kern Bakersfield 200 Miraflores Avenue 3/18/2007 California Kern Bakersfield 200 Miraflores Avenue 3/18/2007 California Kern Bakersfield 200 Miraflores Avenue 3/18/2007 California Kern Bakersfield 200 Miraflores Avenue 6/4/2007 California Kern Bakersfield 345 West Moyer Avenue 6/4/2007 California Kern Lamont 10224 San Emidio Street 7/11/2007 California Kern Lamont 8008 Middleton Lane 5/19/2008 California Kern Lamont 8008 Middleton Lane 5/19/2008 California Kern Lamont 8008 Middleton Lane 5/19/2008 California Kern Bakersfield 3801 Newcombe Court 3/3/2011 California Kern Bakersfield 3801 Newcombe Court 3/3/2011 California Kern Bakersfield 3801 Newcombe Court 3/3/2011 California Kern Bakersfield 3804 La Tonia Court 3/3/2011 California Kern Bakersfield 7601 Redbank 12/1	California	Kern	Bakersfield	2600 Norman Ave	5/26/2004
CaliforniaKernLake Isabella3105 Wenyor9/21/2004CaliforniaKernLake Isabella3105 Wenyor9/21/2004CaliforniaKernRidgecrest709 W Atkins Ave12/9/2004CaliforniaKernBakersfield321 Oakdale Dr3/15/2005CaliforniaKernBakersfield2714 Allen Rd3/22/2005CaliforniaKernTaft217 Lierly St6/20/2005CaliforniaKernBakersfield2314 Center St10/19/2005CaliforniaKernBakersfield200 Miraflores2/28/2006CaliforniaKernBakersfield200 Miraflores2/28/2006CaliforniaKernBakersfield101 Agarnsey Ln3/20/2006CaliforniaKernBakersfield101 Agarnsey Ln3/20/2006CaliforniaKernBakersfield109 Clyde Street4/26/2006CaliforniaKernBakersfield109 Clyde Street4/26/2006CaliforniaKernBakersfield200 Miraflores Avenue3/18/2007CaliforniaKernBakersfield200 Miraflores Avenue3/18/2007CaliforniaKernRidgecrest345 West Moyer Avenue6/4/2007CaliforniaKernLamont10224 San Emidio Street7/11/2007CaliforniaKernLamont8008 Middleton Lane5/19/2008CaliforniaKernLamont8008 Middleton Lane5/19/2008CaliforniaKernJohannesburg405 Broadway Avenue	California	Kern	Shafter	31396 Burbank Ave	6/12/2004
CaliforniaKernLake Isabella3105 Wenyor9/21/2004CaliforniaKernRidgecrest709 W Atkins Ave12/9/2004CaliforniaKernBakersfield321 Oakdale Dr3/15/2005CaliforniaKernBakersfield2714 Allen Rd3/22/2005CaliforniaKernBakersfield2714 Allen Rd3/22/2005CaliforniaKernTaft217 Lierly St6/20/2005CaliforniaKernBakersfield2314 Center St10/19/2005CaliforniaKernBakersfield200 Miraflores2/28/2006CaliforniaKernBakersfield200 Miraflores2/28/2006CaliforniaKernBakersfield101 Agarnsey Ln3/20/2006CaliforniaKernBakersfield102 Clyde Street4/26/2006CaliforniaKernBakersfield109 Clyde Street4/26/2006CaliforniaKernBakersfield200 Miraflores Avenue3/18/2007CaliforniaKernBakersfield200 Miraflores Avenue3/18/2007CaliforniaKernRidgecrest345 West Moyer Avenue6/4/2007CaliforniaKernRidgecrest345 West Moyer Avenue6/4/2007CaliforniaKernLamont10224 San Emidio Street7/11/2007CaliforniaKernLamont8008 Middleton Lane5/19/2008CaliforniaKernLamont8008 Middleton Lane5/19/2008CaliforniaKernBakersfield3801 Newcombe Co	California	Kern	Taft	412 Kern St	8/26/2004
California Kern Bakersfield 321 Oakdale Dr 3/15/2005 California Kern Bakersfield 321 Oakdale Dr 3/15/2005 California Kern Bakersfield 2714 Allen Rd 3/22/2005 California Kern Bakersfield 2714 Allen Rd 3/22/2005 California Kern Taft 217 Lierly St 6/20/2005 California Kern Bakersfield 2314 Center St 10/19/2005 California Kern Bakersfield 200 Miraflores 2/28/2006 California Kern Bakersfield 200 Miraflores 2/28/2006 California Kern Bakersfield 200 Miraflores 2/28/2006 California Kern Bakersfield 101 Agarnsey Ln 3/20/2006 California Kern Bakersfield 101 Agarnsey Ln 3/20/2006 California Kern Bakersfield 109 Clyde Street 4/26/2006 California Kern Bakersfield 109 Clyde Street 4/26/2006 California Kern Bakersfield 200 Miraflores Avenue 3/18/2007 California Kern Bakersfield 200 Miraflores Avenue 6/4/2007 California Kern Bakersfield 200 Miraflores Avenue 6/4/2007 California Kern Ridgecrest 345 West Moyer Avenue 6/4/2007 California Kern Lamont 10224 San Emidio Street 7/11/2007 California Kern Lamont 10224 San Emidio Street 7/11/2007 California Kern Lamont 8008 Middleton Lane 5/19/2008 California Kern Lamont 8008 Middleton Lane 5/19/2008 California Kern Johannesburg 405 Broadway Avenue 10/9/2008 California Kern Bakersfield 8th Street 6/22/2009 California Kern Bakersfield 3801 Newcombe Court 3/3/2011 California Kern Bakersfield 3801 Newcombe Court 3/3/2011 California Kern Bakersfield 3804 La Tonia Court 3/3/2011 California Kern Bakersfield 218 El Tejon Avenue 7/8/2011 California Kern Bakersfield 218 El Tejon Avenue 7/8/2011 California Kern Bakersfield 218 El Tejon Avenue 7/8/2011 California Kern Bakersfield 2660 Barstow Ave 5/21/2004	California	Kern	Lake Isabella	3105 Wenyor	9/21/2004
California Kern Bakersfield 321 Oakdale Dr 3/15/2005 California Kern Bakersfield 2714 Allen Rd 3/22/2005 California Kern Bakersfield 2714 Allen Rd 3/22/2005 California Kern Taft 217 Lierly St 6/20/2005 California Kern Bakersfield 2314 Center St 10/19/2005 California Kern Bakersfield 200 Miraflores 2/28/2006 California Kern Bakersfield 200 Miraflores 2/28/2006 California Kern Bakersfield 101 Agarnsey Ln 3/20/2006 California Kern Bakersfield 101 Agarnsey Ln 3/20/2006 California Kern Bakersfield 109 Clyde Street 4/26/2006 California Kern Bakersfield 109 Clyde Street 4/26/2006 California Kern Bakersfield 109 Clyde Street 4/26/2006 California Kern Bakersfield 200 Miraflores Avenue 3/18/2007 California Kern Bakersfield 200 Miraflores Avenue 3/18/2007 California Kern Bakersfield 200 Miraflores Avenue 6/4/2007 California Kern Bidgecrest 345 West Moyer Avenue 6/4/2007 California Kern Ridgecrest 345 West Moyer Avenue 6/4/2007 California Kern Lamont 10224 San Emidio Street 7/11/2007 California Kern Lamont 10224 San Emidio Street 7/11/2007 California Kern Lamont 8008 Middleton Lane 5/19/2008 California Kern Lamont 8008 Middleton Lane 5/19/2008 California Kern Lamont 8008 Middleton Lane 5/19/2008 California Kern Bakersfield 8th Street 6/22/2009 California Kern Bakersfield 3801 Newcombe Court 3/3/2011 California Kern Bakersfield 3801 Redbank 12/13/2011 California Kern Bakersfield 7601 Redbank 12/13/2011 California Kern Bakersfield 7601 Redbank 12/13/2011	California	Kern	Lake Isabella	3105 Wenyor	9/21/2004
CaliforniaKernBakersfield2714 Allen Rd3/22/2005CaliforniaKernBakersfield2714 Allen Rd3/22/2005CaliforniaKernTaft217 Lierly St6/20/2005CaliforniaKernBakersfield2314 Center St10/19/2005CaliforniaKernBakersfield200 Miraflores2/28/2006CaliforniaKernBakersfield200 Miraflores2/28/2006CaliforniaKernBakersfield101 Agarnsey Ln3/20/2006CaliforniaKernBakersfield109 Clyde Street4/26/2006CaliforniaKernBakersfield109 Clyde Street4/26/2006CaliforniaKernBakersfield200 Miraflores Avenue3/18/2007CaliforniaKernBakersfield200 Miraflores Avenue3/18/2007CaliforniaKernRidgecrest345 West Moyer Avenue6/4/2007CaliforniaKernRidgecrest345 West Moyer Avenue6/4/2007CaliforniaKernLamont10224 San Emidio Street7/11/2007CaliforniaKernLamont10224 San Emidio Street7/11/2007CaliforniaKernLamont8008 Middleton Lane5/19/2008CaliforniaKernLamont8008 Middleton Lane5/19/2008CaliforniaKernJohannesburg405 Broadway Avenue10/9/2008CaliforniaKernBakersfield3801 Newcombe Court3/3/2011CaliforniaKernBakersfield38	California	Kern	Ridgecrest	709 W Atkins Ave	12/9/2004
CaliforniaKernBakersfield2714 Allen Rd3/22/2005CaliforniaKernTaft217 Lierly St6/20/2005CaliforniaKernBakersfield2314 Center St10/19/2005CaliforniaKernBakersfield200 Miraflores2/28/2006CaliforniaKernBakersfield200 Miraflores2/28/2006CaliforniaKernBakersfield101 Agarnsey Ln3/20/2006CaliforniaKernBakersfield109 Clyde Street4/26/2006CaliforniaKernBakersfield109 Clyde Street4/26/2006CaliforniaKernBakersfield200 Miraflores Avenue3/18/2007CaliforniaKernBakersfield200 Miraflores Avenue3/18/2007CaliforniaKernBakersfield200 Miraflores Avenue6/4/2007CaliforniaKernRidgecrest345 West Moyer Avenue6/4/2007CaliforniaKernLamont10224 San Emidio Street7/11/2007CaliforniaKernLamont10224 San Emidio Street7/11/2007CaliforniaKernLamont8008 Middleton Lane5/19/2008CaliforniaKernLamont8008 Middleton Lane5/19/2008CaliforniaKernJohannesburg405 Broadway Avenue10/9/2008CaliforniaKernBakersfield3801 Newcombe Court3/3/2011CaliforniaKernBakersfield3801 Newcombe Court3/3/2011CaliforniaKernBakersfield	California	Kern	Bakersfield	321 Oakdale Dr	3/15/2005
California Kern Bakersfield 200 Miraflores 2/28/2006 California Kern Bakersfield 101 Agarnsey Ln 3/20/2006 California Kern Bakersfield 101 Agarnsey Ln 3/20/2006 California Kern Bakersfield 109 Clyde Street 4/26/2006 California Kern Bakersfield 109 Clyde Street 4/26/2006 California Kern Bakersfield 109 Clyde Street 4/26/2006 California Kern Bakersfield 200 Miraflores Avenue 3/18/2007 California Kern Bakersfield 200 Miraflores Avenue 3/18/2007 California Kern Bakersfield 200 Miraflores Avenue 3/18/2007 California Kern Ridgecrest 345 West Moyer Avenue 6/4/2007 California Kern Ridgecrest 345 West Moyer Avenue 6/4/2007 California Kern Lamont 10224 San Emidio Street 7/11/2007 California Kern Lamont 10224 San Emidio Street 7/11/2007 California Kern Lamont 10224 San Emidio Street 7/11/2007 California Kern Lamont 8008 Middleton Lane 5/19/2008 California Kern Lamont 8008 Middleton Lane 5/19/2008 California Kern Lamont 8008 Middleton Lane 5/19/2008 California Kern Johannesburg 405 Broadway Avenue 10/9/2008 California Kern Bakersfield 8th Street 6/22/2009 California Kern Bakersfield 3801 Newcombe Court 3/3/2011 California Kern Bakersfield 3801 Newcombe Court 3/3/2011 California Kern Bakersfield 3801 Newcombe Court 3/3/2011 California Kern Bakersfield 218 El Tejon Avenue 7/8/2011 California Kern Bakersfield 218 El Tejon Avenue 7/8/2011 California Kern Bakersfield 218 El Tejon Avenue 7/8/2011 California Kern Bakersfield 7601 Redbank 12/13/2011	California	Kern	Bakersfield	2714 Allen Rd	3/22/2005
CaliforniaKernBakersfield2314 Center St10/19/2005CaliforniaKernBakersfield200 Miraflores2/28/2006CaliforniaKernBakersfield200 Miraflores2/28/2006CaliforniaKernBakersfield101 Agarnsey Ln3/20/2006CaliforniaKernBakersfield101 Agarnsey Ln3/20/2006CaliforniaKernBakersfield109 Clyde Street4/26/2006CaliforniaKernBakersfield200 Miraflores Avenue3/18/2007CaliforniaKernBakersfield200 Miraflores Avenue3/18/2007CaliforniaKernBakersfield200 Miraflores Avenue6/4/2007CaliforniaKernRidgecrest345 West Moyer Avenue6/4/2007CaliforniaKernLamont10224 San Emidio Street7/11/2007CaliforniaKernLamont10224 San Emidio Street7/11/2007CaliforniaKernLamont8008 Middleton Lane5/19/2008CaliforniaKernLamont8008 Middleton Lane5/19/2008CaliforniaKernJohannesburg405 Broadway Avenue10/9/2008CaliforniaKernJohannesburg405 Broadway Avenue10/9/2008CaliforniaKernBakersfield3801 Newcombe Court3/3/2011CaliforniaKernBakersfield3801 Newcombe Court3/3/2011CaliforniaKernBakersfield3804 La Tonia Court3/3/2011CaliforniaKern <t< td=""><td>California</td><td>Kern</td><td>Bakersfield</td><td>2714 Allen Rd</td><td>3/22/2005</td></t<>	California	Kern	Bakersfield	2714 Allen Rd	3/22/2005
CaliforniaKernBakersfield200 Miraflores2/28/2006CaliforniaKernBakersfield200 Miraflores2/28/2006CaliforniaKernBakersfield101 Agarnsey Ln3/20/2006CaliforniaKernBakersfield109 Clyde Street4/26/2006CaliforniaKernBakersfield109 Clyde Street4/26/2006CaliforniaKernBakersfield200 Miraflores Avenue3/18/2007CaliforniaKernBakersfield200 Miraflores Avenue3/18/2007CaliforniaKernBakersfield200 Miraflores Avenue6/4/2007CaliforniaKernRidgecrest345 West Moyer Avenue6/4/2007CaliforniaKernRidgecrest345 West Moyer Avenue6/4/2007CaliforniaKernLamont10224 San Emidio Street7/11/2007CaliforniaKernLamont10224 San Emidio Street7/11/2007CaliforniaKernLamont8008 Middleton Lane5/19/2008CaliforniaKernLamont8008 Middleton Lane5/19/2008CaliforniaKernJohannesburg405 Broadway Avenue10/9/2008CaliforniaKernJohannesburg405 Broadway Avenue10/9/2008CaliforniaKernBakersfield3801 Newcombe Court3/3/2011CaliforniaKernBakersfield3801 Newcombe Court3/3/2011CaliforniaKernBakersfield3804 La Tonia Court3/3/2011CaliforniaKern </td <td>California</td> <td>Kern</td> <td>Taft</td> <td>217 Lierly St</td> <td>6/20/2005</td>	California	Kern	Taft	217 Lierly St	6/20/2005
CaliforniaKernBakersfield200 Miraflores2/28/2006CaliforniaKernBakersfield200 Miraflores2/28/2006CaliforniaKernBakersfield101 Agarnsey Ln3/20/2006CaliforniaKernBakersfield109 Clyde Street4/26/2006CaliforniaKernBakersfield109 Clyde Street4/26/2006CaliforniaKernBakersfield200 Miraflores Avenue3/18/2007CaliforniaKernBakersfield200 Miraflores Avenue3/18/2007CaliforniaKernBakersfield200 Miraflores Avenue6/4/2007CaliforniaKernRidgecrest345 West Moyer Avenue6/4/2007CaliforniaKernRidgecrest345 West Moyer Avenue6/4/2007CaliforniaKernLamont10224 San Emidio Street7/11/2007CaliforniaKernLamont10224 San Emidio Street7/11/2007CaliforniaKernLamont8008 Middleton Lane5/19/2008CaliforniaKernLamont8008 Middleton Lane5/19/2008CaliforniaKernJohannesburg405 Broadway Avenue10/9/2008CaliforniaKernJohannesburg405 Broadway Avenue10/9/2008CaliforniaKernBakersfield3801 Newcombe Court3/3/2011CaliforniaKernBakersfield3801 Newcombe Court3/3/2011CaliforniaKernBakersfield3804 La Tonia Court3/3/2011CaliforniaKern </td <td>California</td> <td>Kern</td> <td>Bakersfield</td> <td>2314 Center St</td> <td></td>	California	Kern	Bakersfield	2314 Center St	
CaliforniaKernBakersfield200 Miraflores2/28/2006CaliforniaKernBakersfield101 Agarnsey Ln3/20/2006CaliforniaKernBakersfield109 Clyde Street4/26/2006CaliforniaKernBakersfield109 Clyde Street4/26/2006CaliforniaKernBakersfield200 Miraflores Avenue3/18/2007CaliforniaKernBakersfield200 Miraflores Avenue3/18/2007CaliforniaKernRidgecrest345 West Moyer Avenue6/4/2007CaliforniaKernRidgecrest345 West Moyer Avenue6/4/2007CaliforniaKernLamont10224 San Emidio Street7/11/2007CaliforniaKernLamont10224 San Emidio Street7/11/2007CaliforniaKernLamont8008 Middleton Lane5/19/2008CaliforniaKernLamont8008 Middleton Lane5/19/2008CaliforniaKernJohannesburg405 Broadway Avenue10/9/2008CaliforniaKernJohannesburg405 Broadway Avenue10/9/2008CaliforniaKernBakersfield8th Street6/22/2009CaliforniaKernBakersfield3801 Newcombe Court3/3/2011CaliforniaKernBakersfield3804 La Tonia Court3/3/2011CaliforniaKernBakersfield218 El Tejon Avenue7/8/2011CaliforniaKernBakersfield218 El Tejon Avenue7/8/2011CaliforniaKern <td< td=""><td>California</td><td>Kern</td><td>Bakersfield</td><td>200 Miraflores</td><td></td></td<>	California	Kern	Bakersfield	200 Miraflores	
CaliforniaKernBakersfield101 Agarnsey Ln3/20/2006CaliforniaKernBakersfield101 Agarnsey Ln3/20/2006CaliforniaKernBakersfield109 Clyde Street4/26/2006CaliforniaKernBakersfield109 Clyde Street4/26/2006CaliforniaKernBakersfield200 Miraflores Avenue3/18/2007CaliforniaKernBakersfield200 Miraflores Avenue3/18/2007CaliforniaKernRidgecrest345 West Moyer Avenue6/4/2007CaliforniaKernRidgecrest345 West Moyer Avenue6/4/2007CaliforniaKernLamont10224 San Emidio Street7/11/2007CaliforniaKernLamont10224 San Emidio Street7/11/2007CaliforniaKernLamont8008 Middleton Lane5/19/2008CaliforniaKernLamont8008 Middleton Lane5/19/2008CaliforniaKernJohannesburg405 Broadway Avenue10/9/2008CaliforniaKernJohannesburg405 Broadway Avenue10/9/2008CaliforniaKernBakersfield3801 Newcombe Court3/3/2011CaliforniaKernBakersfield3801 Newcombe Court3/3/2011CaliforniaKernBakersfield3804 La Tonia Court3/3/2011CaliforniaKernBakersfield3804 La Tonia Court3/3/2011CaliforniaKernBakersfield218 El Tejon Avenue7/8/2011CaliforniaKer	California	Kern	Bakersfield	200 Miraflores	· · ·
California Kern Bakersfield 101 Agarnsey Ln 3/20/2006 California Kern Bakersfield 109 Clyde Street 4/26/2006 California Kern Bakersfield 109 Clyde Street 4/26/2006 California Kern Bakersfield 200 Miraflores Avenue 3/18/2007 California Kern Bakersfield 200 Miraflores Avenue 3/18/2007 California Kern Ridgecrest 345 West Moyer Avenue 6/4/2007 California Kern Ridgecrest 345 West Moyer Avenue 6/4/2007 California Kern Ridgecrest 345 West Moyer Avenue 6/4/2007 California Kern Lamont 10224 San Emidio Street 7/11/2007 California Kern Lamont 10224 San Emidio Street 7/11/2007 California Kern Lamont 8008 Middleton Lane 5/19/2008 California Kern Lamont 8008 Middleton Lane 5/19/2008 California Kern Johannesburg 405 Broadway Avenue 10/9/2008 California Kern Johannesburg 405 Broadway Avenue 10/9/2008 California Kern Bakersfield 8th Street 6/22/2009 California Kern Bakersfield 3801 Newcombe Court 3/3/2011 California Kern Bakersfield 3801 Newcombe Court 3/3/2011 California Kern Bakersfield 3804 La Tonia Court 3/3/2011 California Kern Bakersfield 3804 La Tonia Court 3/3/2011 California Kern Bakersfield 218 El Tejon Avenue 7/8/2011 California Kern Bakersfield 7601 Redbank 12/13/2011 California Kings Unincorporated 6260 Barstow Ave 5/21/2004		Kern			
California Kern Bakersfield 109 Clyde Street 4/26/2006 California Kern Bakersfield 109 Clyde Street 4/26/2006 California Kern Bakersfield 200 Miraflores Avenue 3/18/2007 California Kern Bakersfield 200 Miraflores Avenue 3/18/2007 California Kern Bakersfield 200 Miraflores Avenue 3/18/2007 California Kern Ridgecrest 345 West Moyer Avenue 6/4/2007 California Kern Ridgecrest 345 West Moyer Avenue 6/4/2007 California Kern Lamont 10224 San Emidio Street 7/11/2007 California Kern Lamont 10224 San Emidio Street 7/11/2007 California Kern Lamont 8008 Middleton Lane 5/19/2008 California Kern Lamont 8008 Middleton Lane 5/19/2008 California Kern Lamont 8008 Middleton Lane 5/19/2008 California Kern Johannesburg 405 Broadway Avenue 10/9/2008 California Kern Johannesburg 405 Broadway Avenue 10/9/2008 California Kern Bakersfield 8th Street 6/22/2009 California Kern Bakersfield 3801 Newcombe Court 3/3/2011 California Kern Bakersfield 3801 Newcombe Court 3/3/2011 California Kern Bakersfield 3804 La Tonia Court 3/3/2011 California Kern Bakersfield 3804 La Tonia Court 3/3/2011 California Kern Bakersfield 3804 La Tonia Court 3/3/2011 California Kern Bakersfield 218 El Tejon Avenue 7/8/2011 California Kern Bakersfield 218 El Tejon Avenue 7/8/2011 California Kern Bakersfield 7601 Redbank 12/13/2011 California Kern Bakersfield 7601 Redbank 12/13/2011 California Kern Bakersfield 7601 Redbank 12/13/2011 California Kings Unincorporated 6260 Barstow Ave 5/21/2004 California Kings Unincorporated 6260 Barstow Ave 5/21/2004				• •	
California Kern Bakersfield 109 Clyde Street 4/26/2006 California Kern Bakersfield 200 Miraflores Avenue 3/18/2007 California Kern Bakersfield 200 Miraflores Avenue 3/18/2007 California Kern Ridgecrest 345 West Moyer Avenue 6/4/2007 California Kern Ridgecrest 345 West Moyer Avenue 6/4/2007 California Kern Ridgecrest 345 West Moyer Avenue 6/4/2007 California Kern Lamont 10224 San Emidio Street 7/11/2007 California Kern Lamont 10224 San Emidio Street 7/11/2007 California Kern Lamont 8008 Middleton Lane 5/19/2008 California Kern Lamont 8008 Middleton Lane 5/19/2008 California Kern Lamont 8008 Middleton Lane 5/19/2008 California Kern Johannesburg 405 Broadway Avenue 10/9/2008 California Kern Johannesburg 405 Broadway Avenue 10/9/2008 California Kern Bakersfield 8th Street 6/22/2009 California Kern Bakersfield 3801 Newcombe Court 3/3/2011 California Kern Bakersfield 3801 Newcombe Court 3/3/2011 California Kern Bakersfield 3804 La Tonia Court 3/3/2011 California Kern Bakersfield 218 El Tejon Avenue 7/8/2011 California Kern Bakersfield 218 El Tejon Avenue 7/8/2011 California Kern Bakersfield 7601 Redbank 12/13/2011 California Kings Unincorporated 6260 Barstow Ave 5/21/2004 California Kings Unincorporated 6260 Barstow Ave 5/21/2004				• •	
CaliforniaKernBakersfield200 Miraflores Avenue3/18/2007CaliforniaKernBakersfield200 Miraflores Avenue3/18/2007CaliforniaKernRidgecrest345 West Moyer Avenue6/4/2007CaliforniaKernRidgecrest345 West Moyer Avenue6/4/2007CaliforniaKernLamont10224 San Emidio Street7/11/2007CaliforniaKernLamont10224 San Emidio Street7/11/2007CaliforniaKernLamont8008 Middleton Lane5/19/2008CaliforniaKernLamont8008 Middleton Lane5/19/2008CaliforniaKernJohannesburg405 Broadway Avenue10/9/2008CaliforniaKernJohannesburg405 Broadway Avenue10/9/2008CaliforniaKernBakersfield8th Street6/22/2009CaliforniaKernBakersfield3801 Newcombe Court3/3/2011CaliforniaKernBakersfield3801 Newcombe Court3/3/2011CaliforniaKernBakersfield3804 La Tonia Court3/3/2011CaliforniaKernBakersfield3804 La Tonia Court3/3/2011CaliforniaKernBakersfield218 El Tejon Avenue7/8/2011CaliforniaKernBakersfield7601 Redbank12/13/2011CaliforniaKernBakersfield7601 Redbank12/13/2004CaliforniaKingsUnincorporated6260 Barstow Ave5/21/2004				•	
CaliforniaKernBakersfield200 Miraflores Avenue3/18/2007CaliforniaKernRidgecrest345 West Moyer Avenue6/4/2007CaliforniaKernRidgecrest345 West Moyer Avenue6/4/2007CaliforniaKernLamont10224 San Emidio Street7/11/2007CaliforniaKernLamont10224 San Emidio Street7/11/2007CaliforniaKernLamont8008 Middleton Lane5/19/2008CaliforniaKernLamont8008 Middleton Lane5/19/2008CaliforniaKernJohannesburg405 Broadway Avenue10/9/2008CaliforniaKernJohannesburg405 Broadway Avenue10/9/2008CaliforniaKernBakersfield8th Street6/22/2009CaliforniaKernBakersfield3801 Newcombe Court3/3/2011CaliforniaKernBakersfield3801 Newcombe Court3/3/2011CaliforniaKernBakersfield3804 La Tonia Court3/3/2011CaliforniaKernBakersfield3804 La Tonia Court3/3/2011CaliforniaKernBakersfield218 El Tejon Avenue7/8/2011CaliforniaKernBakersfield7601 Redbank12/13/2011CaliforniaKernBakersfield7601 Redbank12/13/2011CaliforniaKingsUnincorporated6260 Barstow Ave5/21/2004CaliforniaKingsUnincorporated6260 Barstow Ave5/21/2004					
CaliforniaKernRidgecrest345 West Moyer Avenue6/4/2007CaliforniaKernRidgecrest345 West Moyer Avenue6/4/2007CaliforniaKernLamont10224 San Emidio Street7/11/2007CaliforniaKernLamont10224 San Emidio Street7/11/2007CaliforniaKernLamont8008 Middleton Lane5/19/2008CaliforniaKernLamont8008 Middleton Lane5/19/2008CaliforniaKernJohannesburg405 Broadway Avenue10/9/2008CaliforniaKernJohannesburg405 Broadway Avenue10/9/2008CaliforniaKernBakersfield8th Street6/22/2009CaliforniaKernBakersfield3801 Newcombe Court3/3/2011CaliforniaKernBakersfield3801 Newcombe Court3/3/2011CaliforniaKernBakersfield3804 La Tonia Court3/3/2011CaliforniaKernBakersfield3804 La Tonia Court3/3/2011CaliforniaKernBakersfield218 El Tejon Avenue7/8/2011CaliforniaKernBakersfield7601 Redbank12/13/2011CaliforniaKernBakersfield7601 Redbank12/13/2011CaliforniaKingsUnincorporated6260 Barstow Ave5/21/2004CaliforniaKingsUnincorporated6260 Barstow Ave5/21/2004					
CaliforniaKernRidgecrest345 West Moyer Avenue6/4/2007CaliforniaKernLamont10224 San Emidio Street7/11/2007CaliforniaKernLamont10224 San Emidio Street7/11/2007CaliforniaKernLamont8008 Middleton Lane5/19/2008CaliforniaKernLamont8008 Middleton Lane5/19/2008CaliforniaKernJohannesburg405 Broadway Avenue10/9/2008CaliforniaKernJohannesburg405 Broadway Avenue10/9/2008CaliforniaKernBakersfield8th Street6/22/2009CaliforniaKernBakersfield3801 Newcombe Court3/3/2011CaliforniaKernBakersfield3804 La Tonia Court3/3/2011CaliforniaKernBakersfield3804 La Tonia Court3/3/2011CaliforniaKernBakersfield218 El Tejon Avenue7/8/2011CaliforniaKernBakersfield218 El Tejon Avenue7/8/2011CaliforniaKernBakersfield7601 Redbank12/13/2011CaliforniaKernBakersfield7601 Redbank12/13/2011CaliforniaKingsUnincorporated6260 Barstow Ave5/21/2004CaliforniaKingsUnincorporated6260 Barstow Ave5/21/2004					· · ·
CaliforniaKernLamont10224 San Emidio Street7/11/2007CaliforniaKernLamont10224 San Emidio Street7/11/2007CaliforniaKernLamont8008 Middleton Lane5/19/2008CaliforniaKernLamont8008 Middleton Lane5/19/2008CaliforniaKernJohannesburg405 Broadway Avenue10/9/2008CaliforniaKernJohannesburg405 Broadway Avenue10/9/2008CaliforniaKernBakersfield8th Street6/22/2009CaliforniaKernBakersfield3801 Newcombe Court3/3/2011CaliforniaKernBakersfield3801 Newcombe Court3/3/2011CaliforniaKernBakersfield3804 La Tonia Court3/3/2011CaliforniaKernBakersfield3804 La Tonia Court3/3/2011CaliforniaKernBakersfield218 El Tejon Avenue7/8/2011CaliforniaKernBakersfield7601 Redbank12/13/2011CaliforniaKernBakersfield7601 Redbank12/13/2011CaliforniaKingsUnincorporated6260 Barstow Ave5/21/2004CaliforniaKingsUnincorporated6260 Barstow Ave5/21/2004			_	•	
CaliforniaKernLamont10224 San Emidio Street7/11/2007CaliforniaKernLamont8008 Middleton Lane5/19/2008CaliforniaKernLamont8008 Middleton Lane5/19/2008CaliforniaKernJohannesburg405 Broadway Avenue10/9/2008CaliforniaKernJohannesburg405 Broadway Avenue10/9/2008CaliforniaKernBakersfield8th Street6/22/2009CaliforniaKernBakersfield3801 Newcombe Court3/3/2011CaliforniaKernBakersfield3801 Newcombe Court3/3/2011CaliforniaKernBakersfield3804 La Tonia Court3/3/2011CaliforniaKernBakersfield3804 La Tonia Court3/3/2011CaliforniaKernBakersfield218 El Tejon Avenue7/8/2011CaliforniaKernBakersfield7601 Redbank12/13/2011CaliforniaKernBakersfield7601 Redbank12/13/2011CaliforniaKingsUnincorporated6260 Barstow Ave5/21/2004CaliforniaKingsUnincorporated6260 Barstow Ave5/21/2004			-	·	
CaliforniaKernLamont8008 Middleton Lane5/19/2008CaliforniaKernLamont8008 Middleton Lane5/19/2008CaliforniaKernJohannesburg405 Broadway Avenue10/9/2008CaliforniaKernJohannesburg405 Broadway Avenue10/9/2008CaliforniaKernBakersfield8th Street6/22/2009CaliforniaKernBakersfield3801 Newcombe Court3/3/2011CaliforniaKernBakersfield3801 Newcombe Court3/3/2011CaliforniaKernBakersfield3804 La Tonia Court3/3/2011CaliforniaKernBakersfield3804 La Tonia Court3/3/2011CaliforniaKernBakersfield218 El Tejon Avenue7/8/2011CaliforniaKernBakersfield218 El Tejon Avenue7/8/2011CaliforniaKernBakersfield7601 Redbank12/13/2011CaliforniaKernBakersfield7601 Redbank12/13/2011CaliforniaKingsUnincorporated6260 Barstow Ave5/21/2004CaliforniaKingsUnincorporated6260 Barstow Ave5/21/2004					
CaliforniaKernLamont8008 Middleton Lane5/19/2008CaliforniaKernJohannesburg405 Broadway Avenue10/9/2008CaliforniaKernJohannesburg405 Broadway Avenue10/9/2008CaliforniaKernBakersfield8th Street6/22/2009CaliforniaKernBakersfield3801 Newcombe Court3/3/2011CaliforniaKernBakersfield3801 Newcombe Court3/3/2011CaliforniaKernBakersfield3804 La Tonia Court3/3/2011CaliforniaKernBakersfield3804 La Tonia Court3/3/2011CaliforniaKernBakersfield218 El Tejon Avenue7/8/2011CaliforniaKernBakersfield218 El Tejon Avenue7/8/2011CaliforniaKernBakersfield7601 Redbank12/13/2011CaliforniaKernBakersfield7601 Redbank12/13/2011CaliforniaKingsUnincorporated6260 Barstow Ave5/21/2004CaliforniaKingsUnincorporated6260 Barstow Ave5/21/2004					
CaliforniaKernJohannesburg405 Broadway Avenue10/9/2008CaliforniaKernJohannesburg405 Broadway Avenue10/9/2008CaliforniaKernBakersfield8th Street6/22/2009CaliforniaKernBakersfield3801 Newcombe Court3/3/2011CaliforniaKernBakersfield3801 Newcombe Court3/3/2011CaliforniaKernBakersfield3804 La Tonia Court3/3/2011CaliforniaKernBakersfield3804 La Tonia Court3/3/2011CaliforniaKernBakersfield218 El Tejon Avenue7/8/2011CaliforniaKernBakersfield218 El Tejon Avenue7/8/2011CaliforniaKernBakersfield7601 Redbank12/13/2011CaliforniaKernBakersfield7601 Redbank12/13/2011CaliforniaKingsUnincorporated6260 Barstow Ave5/21/2004CaliforniaKingsUnincorporated6260 Barstow Ave5/21/2004					
CaliforniaKernJohannesburg405 Broadway Avenue10/9/2008CaliforniaKernBakersfield8th Street6/22/2009CaliforniaKernBakersfield3801 Newcombe Court3/3/2011CaliforniaKernBakersfield3801 Newcombe Court3/3/2011CaliforniaKernBakersfield3804 La Tonia Court3/3/2011CaliforniaKernBakersfield3804 La Tonia Court3/3/2011CaliforniaKernBakersfield218 El Tejon Avenue7/8/2011CaliforniaKernBakersfield218 El Tejon Avenue7/8/2011CaliforniaKernBakersfield7601 Redbank12/13/2011CaliforniaKernBakersfield7601 Redbank12/13/2011CaliforniaKingsUnincorporated6260 Barstow Ave5/21/2004CaliforniaKingsUnincorporated6260 Barstow Ave5/21/2004					
CaliforniaKernBakersfield8th Street6/22/2009CaliforniaKernBakersfield3801 Newcombe Court3/3/2011CaliforniaKernBakersfield3801 Newcombe Court3/3/2011CaliforniaKernBakersfield3804 La Tonia Court3/3/2011CaliforniaKernBakersfield3804 La Tonia Court3/3/2011CaliforniaKernBakersfield218 El Tejon Avenue7/8/2011CaliforniaKernBakersfield218 El Tejon Avenue7/8/2011CaliforniaKernBakersfield7601 Redbank12/13/2011CaliforniaKernBakersfield7601 Redbank12/13/2011CaliforniaKingsUnincorporated6260 Barstow Ave5/21/2004CaliforniaKingsUnincorporated6260 Barstow Ave5/21/2004			_	•	
CaliforniaKernBakersfield3801 Newcombe Court3/3/2011CaliforniaKernBakersfield3801 Newcombe Court3/3/2011CaliforniaKernBakersfield3804 La Tonia Court3/3/2011CaliforniaKernBakersfield3804 La Tonia Court3/3/2011CaliforniaKernBakersfield218 El Tejon Avenue7/8/2011CaliforniaKernBakersfield218 El Tejon Avenue7/8/2011CaliforniaKernBakersfield7601 Redbank12/13/2011CaliforniaKernBakersfield7601 Redbank12/13/2011CaliforniaKingsUnincorporated6260 Barstow Ave5/21/2004CaliforniaKingsUnincorporated6260 Barstow Ave5/21/2004			J	•	
CaliforniaKernBakersfield3801 Newcombe Court3/3/2011CaliforniaKernBakersfield3804 La Tonia Court3/3/2011CaliforniaKernBakersfield3804 La Tonia Court3/3/2011CaliforniaKernBakersfield218 El Tejon Avenue7/8/2011CaliforniaKernBakersfield218 El Tejon Avenue7/8/2011CaliforniaKernBakersfield7601 Redbank12/13/2011CaliforniaKernBakersfield7601 Redbank12/13/2011CaliforniaKingsUnincorporated6260 Barstow Ave5/21/2004CaliforniaKingsUnincorporated6260 Barstow Ave5/21/2004					
CaliforniaKernBakersfield3804 La Tonia Court3/3/2011CaliforniaKernBakersfield3804 La Tonia Court3/3/2011CaliforniaKernBakersfield218 El Tejon Avenue7/8/2011CaliforniaKernBakersfield218 El Tejon Avenue7/8/2011CaliforniaKernBakersfield7601 Redbank12/13/2011CaliforniaKernBakersfield7601 Redbank12/13/2011CaliforniaKingsUnincorporated6260 Barstow Ave5/21/2004CaliforniaKingsUnincorporated6260 Barstow Ave5/21/2004					
CaliforniaKernBakersfield3804 La Tonia Court3/3/2011CaliforniaKernBakersfield218 El Tejon Avenue7/8/2011CaliforniaKernBakersfield218 El Tejon Avenue7/8/2011CaliforniaKernBakersfield7601 Redbank12/13/2011CaliforniaKernBakersfield7601 Redbank12/13/2011CaliforniaKingsUnincorporated 6260 Barstow Ave5/21/2004CaliforniaKingsUnincorporated 6260 Barstow Ave5/21/2004					
CaliforniaKernBakersfield218 El Tejon Avenue7/8/2011CaliforniaKernBakersfield218 El Tejon Avenue7/8/2011CaliforniaKernBakersfield7601 Redbank12/13/2011CaliforniaKernBakersfield7601 Redbank12/13/2011CaliforniaKingsUnincorporated6260 Barstow Ave5/21/2004CaliforniaKingsUnincorporated6260 Barstow Ave5/21/2004					
CaliforniaKernBakersfield218 El Tejon Avenue7/8/2011CaliforniaKernBakersfield7601 Redbank12/13/2011CaliforniaKernBakersfield7601 Redbank12/13/2011CaliforniaKingsUnincorporated 6260 Barstow Ave5/21/2004CaliforniaKingsUnincorporated 6260 Barstow Ave5/21/2004					
CaliforniaKernBakersfield7601 Redbank12/13/2011CaliforniaKernBakersfield7601 Redbank12/13/2011CaliforniaKingsUnincorporated 6260 Barstow Ave5/21/2004CaliforniaKingsUnincorporated 6260 Barstow Ave5/21/2004				•	
CaliforniaKernBakersfield7601 Redbank12/13/2011CaliforniaKingsUnincorporated 6260 Barstow Ave5/21/2004CaliforniaKingsUnincorporated 6260 Barstow Ave5/21/2004				•	
California Kings Unincorporated 6260 Barstow Ave 5/21/2004 California Kings Unincorporated 6260 Barstow Ave 5/21/2004					
California Kings Unincorporated 6260 Barstow Ave 5/21/2004					
•		_	•		
California Kings Hanford 11111 9 3/4 Avenue 4/16/2007		_	•		
	California	Kings	Hanford	11111 9 3/4 Avenue	4/16/2007

0.115				. / /
California	Kings	Hanford	11111 9 3/4 Avenue	4/16/2007
California	Lake	Lakeport	525 Esplanade St	1/27/2004
California	Lake	Clearlake	13660 East Lake Dr	4/19/2004
California	Lake	Clearlake	13660 East Lake Dr	4/19/2004
California	Lake	Clearlake	15888 19th St	4/28/2004
California	Lake	Clearlake	15888 19th St	4/28/2004
California	Lake	Finley	3424 Stone Dr	9/15/2004
California	Lake	Finley	3424 Stone Dr	9/15/2004
California	Lake	Lower Lake	10243 Siegler Canyon Rd	11/17/2004
California	Lake	Lower Lake	10243 Siegler Canyon Rd	11/17/2004
California	Lake	Clearlake	16537 35th Ave	6/18/2005
California	Lake	Nice	6643 Collier	2/15/2006
California	Lake	Clearlake	13820 Manakee Drive	1/20/2010
California	Lake	Clearlake	13820 Manakee Drive	1/20/2010
California	Los Angeles	Redondo Beach	208 B Ave	1/4/2004
California	Los Angeles	Los Angeles	2742 Lanfranco St 7	1/7/2004
California	Los Angeles	Covina	444 Citrus N Ave	1/13/2004
California	Los Angeles		11462 Telegraph Rd	1/14/2004
California	Los Angeles	Littlerock	8632 Avenue U E	1/21/2004
California	Los Angeles	Long Beach	2520 Pacific Coast E Hwy 221	1/27/2004
California	Los Angeles	Lancaster	3995 Avenue H W	3/3/2004
California	Los Angeles	East Los Angeles		3/5/2004
California	Los Angeles	Compton	1016 Poinsettia S Ave	3/10/2004
California	Los Angeles	Llano	25757 V E Ave	3/24/2004
California	Los Angeles	Palmdale	38233 Hendon Dr	4/3/2004
California	Los Angeles	Torrance	4111 Pacific Coast Highway 308	4/11/2004
California	Los Angeles	Norwalk	11026 Imperial E Hwy 10	4/21/2004
California	Los Angeles	Los Angeles	560 Keenan Ave	5/12/2004
California	Los Angeles	_	5016 Angeles Crest Hwy	5/25/2004
California	Los Angeles	Los Angeles	5320 1/2 Ithaca Ave	6/22/2004
California	•	Whittier	•	6/24/2004
California	Los Angeles		8171 Washington Ave 1401 11 E St	
	Los Angeles	Long Beach		7/1/2004
California California	Los Angeles	Signal Hill	2210 Gaviota N Ave C 19104 Manua Loa	7/6/2004
	Los Angeles	Glendora		7/21/2004
California	Los Angeles	Los Angeles	21150 Hobart	8/18/2004
California	Los Angeles	La Puente	410 Evanwood Ave	9/22/2004
California	Los Angeles	Baldwin Park	3109 Robinette Ave	9/28/2004
California	Los Angeles	San Dimas	1717 Monte Vista Dr	10/7/2004
California	Los Angeles	Pomona	320 Jefferson W Ave	10/19/2004
California	Los Angeles	Lynwood	10868 Drury Ln	10/29/2004
California	Los Angeles	El Monte	11828 Emery St	11/18/2004
California	Los Angeles	El Monte	4350 Ranger Ave	11/29/2004
California	Los Angeles	La Puente	18631 Altario St	1/13/2005
California	Los Angeles	Lancaster	42705 6th E St	2/3/2005
California	Los Angeles	Downey	9322 Stamps Ave	2/18/2005
California	Los Angeles	City Of Commerc		4/14/2005
California	Los Angeles	San Pedro	975 5th W St	8/3/2005

California	Los Angeles	M/inmobles	0474 Overta Ave	0/20/2005
California	Los Angeles	Winnetka	8474 Quartz Ave	9/28/2005
California	Los Angeles	Van Nuys	15149 Domino St	11/8/2005
California	Los Angeles	Whittier	6133 Mcnees Ave	1/14/2006
California	Los Angeles	Panorama City	8154 Allott	1/19/2006
California	Los Angeles	Wilmington	1724 Fries Ave	2/17/2006
California	Los Angeles	Gardena	14903 Chadron Ave 1	3/1/2006
California	Los Angeles	Los Angeles	1406 Gordon Street	3/26/2006
California	Los Angeles	Long Beach	2124 Mc Kenzie Avenue	4/25/2006
California	Los Angeles	Lancaster	44634 Date Avenue	6/2/2006
California	Los Angeles	Shadow Hills	10339 Johanna Avenue	6/22/2006
California	Los Angeles	Los Angeles	123 S Lake Street	7/14/2006
California	Los Angeles	Sylmar	12600 Bradley Street	7/19/2006
California	Los Angeles	Diamond Bar	2620 Castlerock Road	8/1/2006
California	Los Angeles	Covina	19850 Arrow Highway	8/6/2006
California	Los Angeles	Los Angeles	3015 Sunnynook Drive	8/11/2006
California	Los Angeles	Palmdale	38566 East 35th Street	10/3/2006
California	Los Angeles	Los Angeles	244 47th Place	10/12/2006
California	Los Angeles	Los Angeles	244 West 47th Place	10/12/2006
California	Los Angeles	Pomona	1347 Cambrin Road	12/7/2006
California	Los Angeles	Los Angeles	11630 West 207th Street	12/7/2006
California	Los Angeles	Cerritos	12513 Sandy Creek Lane	3/9/2007
California	Los Angeles	Long Beach	1624 Junipero Avenue	4/4/2007
California	Los Angeles	Whittier	10816 Townley Drive	5/11/2007
California	Los Angeles	Huntington Park	2505 Olive Street	5/15/2007
California	Los Angeles	South Gate	2634 Palm Place	5/29/2007
California	Los Angeles	Pomona	260 La Verne Avenue	7/12/2007
California	Los Angeles	Lancaster	45448 Elm	7/14/2007
California	Los Angeles	Wilmington	1630 Sandison Street	7/20/2007
California	Los Angeles	Los Angeles	321 Westminster Avenue	8/9/2007
California	Los Angeles	Los Angeles	1216 Hanover Avenue	8/12/2007
California	Los Angeles	Huntington Park		9/18/2007
California	Los Angeles	Los Angeles	359 71st Street	10/10/2007
California	Los Angeles	Diamond Bar	749 Featherwood Drive	11/1/2007
California	Los Angeles	Long Beach	3613 La Jara Street	11/14/2007
California	Los Angeles	Los Angeles	3744 59th Street	12/20/2007
California	Los Angeles	Van Nuys	7400 Sepulveda Boulevard	2/12/2008
California	Los Angeles	Los Angeles	218 1/2 54th Street	3/14/2008
California	Los Angeles	Los Angeles	4154 Compton Avenue	4/17/2008
California	Los Angeles	Downey	10350 Haledon Avenue	5/21/2008
California	Los Angeles	Baldwin Park	4442 Edra Avenue	6/16/2008
California	Los Angeles	Encino	17448 Ventura Boulevard	8/11/2008
California	Los Angeles	Bellflower	17122 Downey Avenue	11/2/2008
California	Los Angeles		2409 Olive Street	11/18/2008
California	Los Angeles	Long Beach	1875 Lime Avenue	12/22/2008
California	Los Angeles	Los Angeles	6118 Hooper Street	4/24/2009
California	-	Bell	3717 Bell Avenue	6/6/2009
	Los Angeles			
California	Los Angeles	Los Angeles	5170 South Normandie Avenue	1/3/2010

California	Los Angeles	Los Angeles	2109 Estrella Avenue	2/2/2010
California	Los Angeles	Long Beach	2345 East Harding Street	2/4/2010
California	Los Angeles	Long Beach	2454 Easy Avenue	2/10/2010
California	Los Angeles	Santa Fe Springs	13310 Telegraph Road	4/14/2010
California	Los Angeles	Bell Gardens	7534 Purdy Street	5/1/2010
California	Los Angeles	Inglewood	8815 South Van Ness Avenue	5/4/2010
California	Los Angeles	Los Angeles	6516 South Main Street	6/2/2010
California	Los Angeles	Norwalk	12618 Studebaker Road	6/14/2010
California	Los Angeles	Hawthorne	12600 Prairie Avenue	7/19/2010
California	Los Angeles	Hawthorne	2851 West 120th Street	7/22/2010
California	Los Angeles	Los Angeles	213 1/2 West 66 Street	9/21/2010
California	Los Angeles	Hawthorne	13611 Doty Avenue	2/3/2011
California	Los Angeles	Los Angeles	1564 East 117th Street	4/4/2013
California	Los Angeles	Artesia	11635 Artesia Boulevard	5/1/2013
California	Los Angeles	Beverly Hills	712 North Rexford Drive	6/1/2013
California	Los Angeles	Covina	771 Rancho Simi Drive	6/1/2016
California	Los Angeles	Compton	14502 S Keene Ave	8/14/2016
California	Los Angeles	Gardena	1218 W 134th St	9/25/2016
California	Los Angeles			• •
	_	North Hollywood	42835 San Francisco Av	12/10/2017
California California	Los Angeles	Lancaster Chowchilla		12/10/2017
	Madera		18899 Road 16	4/28/2004
California	Madera	Chowchilla	1304 Colusa Ave A	1/25/2005
California	Madera	Madera	21442 Avenue 19 Ave	2/10/2005
California	Madera	Madera	815 East Clinton Avenue	8/29/2006
California	Madera	Madera	18697 Avenue Pass	8/21/2007
California	Madera	Madera	512 Fein Street	8/25/2007
California	Madera	Madera	35626 14 1/2 Avenue	2/1/2008
California	Madera	Madera	13577 20th Avenue	9/4/2008
California	Madera	Madera	19184 Ave 18	5/15/2014
California	Madera	Madera	25816 Avenue 18 1/2	6/14/2016
California	Madera	Madera	11265 Iowa Av	12/27/2017
California	Mendocino	Fort Bragg	16900 Franklin Road	5/9/2006
California	Mendocino	Willits	65000 Sherwood Ridge Road	2/20/2008
California	Mendocino	Redwood Valley	9800 West Road	4/9/2009
California	Mendocino	Philo	3500 Little Mill Creek Road	5/6/2010
California	Mendocino	Fort Bragg	621 West St	9/16/2016
California	Mendocino	Hopland	14410 Mountain House Rd	9/21/2016
California	Merced	Merced	2536 Lobo	2/4/2004
California	Merced	Stevinson	18910 W 6th St	2/10/2004
California	Merced	Merced	3613 N Garner Rd	2/27/2004
California	Merced	Livingston	5679 Arena Way	4/6/2004
California	Merced	Hilmar	20295 August Rd	4/15/2004
California	Merced	Cressey	9835 Cressey	6/3/2004
California	Merced	Delhi	16235 Redbud Ct	6/29/2004
California	Merced	South Dos Palos		7/23/2004
California	Merced	Winton	9605 Eucalyptus Ave	8/8/2004
California	Merced	Winton	6280 Central Ave	8/8/2004
·	= = <del>=</del>		· <del></del>	-, -,

California	Merced	Hilmar	19511 Williams Ave	10/13/2004
California	Merced	Merced	321 S 59 S Hwy	1/3/2005
California	Merced	Gustine	8450 Highway 33 S Hwy	3/2/2005
California	Merced	Atwater	9000 Moran Ave	5/11/2005
California	Merced	Atwater	1236 Hull Rd	9/23/2005
California	Merced	Stevinson	23875 Second Avenue	3/27/2006
California	Merced	Los Banos	313 J Street	8/11/2006
California	Merced	Atwater	1001 Sandpiper Way	11/15/2006
California	Merced	Delhi	8620 Hinton	11/15/2006
California	Merced	Merced	824 S Freya	1/25/2007
California	Merced	Winton	7409 Amanda Drive	3/13/2007
California	Merced	Merced	2499 East Gerard Avenue	3/21/2007
California	Merced	Merced	14717 East 272nd	9/6/2007
California	Merced	Hilmar	250 N Union	10/12/2007
California	Merced	Merced	5 West 25th Street 2	1/16/2008
California	Merced	Stevinson	2917 Cemetery Road	2/20/2008
California	Merced	Stevinson	2991 Cemetery	2/20/2008
California	Merced	Winton	6814 Arlene Way	3/12/2008
California	Merced	Atwater	4146 South Elliott Road	8/11/2008
California	Merced	Delhi	15575 August Avenue	9/8/2008
California	Merced	Ballico	11368 North Santa Fe Avenue	1/10/2010
California	Merced	Hilmar	19542 East First Street	4/1/2010
California	Merced	Winton	7125 North Vine Avenue	4/21/2010
California	Merced	Stevinson	2228 Nelander Avenue	4/27/2010
California	Merced	Livingston	15290 Sunset Drive	5/22/2010
California	Merced	Delhi	9640 Sands Road	6/6/2010
California	Merced	Winton	7040 Myrtle Avenue	2/8/2016
California	Merced	Atwater	2521 Boulder Dr	9/21/2016
California	Monterey	Salinas	1769 Yosemite Cir	5/21/2004
California	Monterey	Pacific Grove	316 Prescott Ln	7/16/2004
California	Monterey	Salinas	1233 East Polk Street	6/20/2007
California	Monterey	Salinas	18840 Northeast Eisenhowere (	6/20/2007
California	Monterey	Greenfield	424 7th Avenue	9/19/2010
California	Nevada	Grass Valley	439 Neal St 1	7/30/2004
California	Orange	Laguna Beach	985 Pacific Coast N Hwy	2/1/2004
California	Orange	Buena Park	7555 Beach Blvd 128	2/10/2004
California	Orange	Irvine	173 Topeka	2/11/2004
California	Orange	Tustin	13624 Estero Cir	4/24/2004
California	Orange	Santa Ana	1137 Mcfadden W	7/7/2004
California	Orange	Westminster	7681 Baylor Dr	7/15/2004
California	Orange	La Habra	2320 Story Ave	7/16/2004
California	Orange	Garden Grove	8062 Garden Grove Blvd 241	9/21/2004
California	Orange	Orange	2135 Almond W St	10/15/2004
California California	Orange Orange	Santa Ana	1233 Genoa S Dr	11/30/2004
California	Orange Orange	Cypress Westminster	4812 Grace Avenue 9851 Bolsa Avenue	4/10/2006 5/5/2006
California	Orange Orange	Westminster	5051 Princeton Avenue	5/17/2006
CalliUlilld	Orange	vvestiiiiister	2021 Filliceton Avenue	3/1//2000

California	Orange	La Palma	4761 Sharon Drive A	7/17/2006
California	Orange	Stanton	10698 Court Street	9/15/2006
California	Orange	Stanton	7701 Westbrook Way	4/19/2007
California	Orange	Yorba Linda	5471 Jefferson Street	11/13/2007
California	Orange	Fullerton	641 Commonwealth Avenue	12/7/2007
California	Orange	Anaheim	131 Magnolia Avenue	3/21/2008
California	Orange	Anaheim	3554 West Cornelia Circle	3/24/2008
California	Orange	Anaheim	1819 Cris	3/27/2008
California	Orange	Anaheim	1261 Placentia Street	3/29/2008
California	Orange	Anaheim	2500 East Terrace Street	4/8/2008
California	Orange	Santa Ana	1314 Harbor Boulevard	4/9/2008
California	Orange	Garden Grove	9755 Bixby Avenue	4/11/2008
California	Orange	Costa Mesa	929 Joann Street	5/13/2008
California	Orange	Santa Ana	3012 Halladay	5/19/2008
California	Orange	Santa Ana	412 Baker Street	5/21/2008
California	Orange	Orange	207 Esplande Street	5/30/2008
California	Orange	Santa Ana	702 Santa Ana Boulevard	7/14/2008
California	Orange	Anaheim	622 Velare Avenue	9/16/2008
California	Orange	Westminster	13100 Goldenwest Street	4/28/2009
California	Orange	Santa Ana	1450 Auto Drive	5/11/2009
California	Orange	Garden Grove	10042 Lampson Avenue	5/13/2009
California	Orange	Westminster	6942 Garden Grove Boulevard	5/21/2009
California	Orange	Buena Park	7111 Beach Boulevard	2/10/2010
California	Orange	Garden Grove	13691 Barnett Way	2/13/2010
California	Orange	Anaheim	1303 West Marlboro Avenue	2/22/2010
California	Orange	Placentia	745 Dunn	3/16/2010
California	Orange	Irvine	87 Pinestone	3/23/2010
California	Orange	Orange	2300 North Tustin Avenue	3/29/2010
California	Orange	Huntington Bea	c 8230 Talbert	4/7/2010
California	Orange	Santa Ana	4417 Morningside	4/28/2010
California	Orange	Brea	2595 Imperial Highway	5/20/2010
California	Orange	Santa Ana	800 South Sullivan Street D3	12/23/2011
California	Orange	Anaheim	10141 Gravier St	12/8/2017
California	Plumas	Portola	5630 Casey Jones Road	4/14/2006
California	Plumas	Chester	460 Melissa Avenue	10/11/2007
California	Plumas	Quincy Junction	1426 Butterfly Valley Road	2/17/2010
California	Plumas	Portola	324 Bella Vista	3/9/2010
California	Riverside	Desert Hot Sprin	n 66366 6th St	1/20/2004
California	Riverside	Riverside	344 N State 148	1/28/2004
California	Riverside	Hemet	531 Cedar Ln 2	2/7/2004
California	Riverside	Perris	332 W 11th St	2/8/2004
California	Riverside	Hemet	1675 Cobble Ln	2/11/2004
California	Riverside	Cathedral City	68557 C Street	2/16/2004
California	Riverside	Hemet	1097 N State St 2	2/18/2004
California	Riverside	Glen Avon Heigl	h 4080 Conning	2/29/2004
California	Riverside	Corona	734 Viewtop Ln	3/12/2004
California	Riverside	El Cerrito	19078 Rising Sun Rd	3/12/2004

California	Diverside	Novas	2574 Didge areat	2/16/2004
California	Riverside	Norco	2574 Ridgecrest	3/16/2004
California	Riverside	Hemet	772 N State	3/24/2004
California	Riverside	Hemet	225 S Elk St 36	3/30/2004
California	Riverside	Riverside	5861 Mitchell	3/31/2004
California	Riverside	Corona	995 Pomona Rd 17	4/2/2004
California	Riverside	Beaumont	34250 San Timiteo Canyon Rd	4/15/2004
California	Riverside	Beaumont	1016 Palm Ave	4/19/2004
California	Riverside	Lake Elsinore	17911 Thoreson	4/29/2004
California	Riverside	Hemet	43939 Florida Ave	5/4/2004
California	Riverside	Hemet	585 S Santa Fe	5/15/2004
California	Riverside	Winchester	33091 Willard	5/20/2004
California	Riverside	Hemet	2688 E Florida Ave 18	6/4/2004
California	Riverside	Indio	46540 Padua Cir	6/9/2004
California	Riverside	Anza	57310 Valley Vista	6/11/2004
California	Riverside	Perris	143 Perou St	6/27/2004
California	Riverside	Victorville	20197 Nandina Ave	7/9/2004
California	Riverside	Corona	1330 W 8th St 18	7/21/2004
California	Riverside	Perris	618 Bond Dr	7/29/2004
California	Riverside	San Jacinto	437 Mead	8/2/2004
California	Riverside	Moreno Valley	25204 Bridle Trail	8/29/2004
California	Riverside	Indio	47800 Madison St 169	9/21/2004
California	Riverside	Lake Matthews		9/28/2004
California	Riverside	Banning	1007 Linda Vista Rd	10/26/2004
California	Riverside	Victorville	22875 Rios	11/16/2004
California	Riverside	Menifee	26814 Madera Ct	12/6/2004
California	Riverside	Hemet	4400 Florida W Ave 117	12/8/2004
California	Riverside	Hemet	41251 Rope Rd	1/29/2005
California	Riverside	Perris	4715 Wade Ave	3/3/2005
California	Riverside	San Jacinto	344 N State St Sp 196	6/15/2005
California	Riverside	Perris	19881 Gustin Rd	12/12/2005
California	Riverside	Hemet	525 Gilbert N 49	1/20/2006
California	Riverside	Lake Elsinore	34323 Sunrise Drive	1/27/2006
California	Riverside	Corona	446 Francis E St	2/2/2006
California	Riverside	San Jacinto	610 Washington E Ave	2/22/2006
California	Riverside	Hemet	25873 Riverview Lane	3/15/2006
California	Riverside	•	n 13255 Mexquite Avenue	3/23/2006
California	Riverside	San Jacinto	182 De Anza	4/20/2006
California	Riverside	Nuevo	22788 Via Santana	4/21/2006
California	Riverside	Calimesa	9453 Sharondale Road	6/8/2006
California	Riverside	Riverside	11235 Cypress	6/27/2006
California	Riverside	Mountain Cente	e 63137 Jeraboa Road	4/12/2007
California	Riverside	Corona	379 East Rancho Road	1/2/2008
California	Riverside	Norco	3117 Shadow Canyon Circle	1/31/2008
California	Riverside	Hemet	32809 Red Mountain Road	2/18/2008
California	Riverside	Palm Springs	383 Vereda Norte	6/20/2008
California	Riverside	Perris	21747 Webster Avenue	8/7/2008
California	Riverside	Perris	21881 Oleander Avenue	8/29/2008

California	Riverside	Mira Loma	10351 Oak Bark Lane	11/12/2008
California	Riverside		12155 Ocotillo Road	4/29/2009
California		•		
	Riverside	Hemet	871 San Mateo Circle	5/21/2009
California	Riverside	Temecula	29774 Calle Pantano	2/2/2010
California	Riverside	Riverside	4080 Pedley Road	2/5/2010
California	Riverside	Banning	514 East Victory Avenue	3/21/2010
California	Riverside	Riverside	11744 Hazeldell Drive	4/2/2010
California	Riverside	Riverside	12172 Severn Way	4/2/2010
California	Riverside	Perris	644 Primrose Place	4/8/2011
California	Riverside	Perris	2520 Spectacular Bid Street	7/29/2014
California	Riverside	Moreno Valley	16329 Saddleback Lane	2/3/2015
California	Riverside	Moreno Valley	25399 Todd Drive	8/15/2015
California	Riverside	Moreno Valley	16329 Saddlebrook Lane	2/9/2016
California	Riverside	Hemet	1610 Bluejay Way	3/2/2016
California	Riverside	Indio	43430 Monroe St	9/3/2016
California	Riverside	Coachella	731 Orchard St	10/4/2016
California	Riverside	Mira Loma	12332 Kern River Dr	12/6/2017
California	Riverside	Temecula	30984 Lolita Rd	12/7/2017
California	Sacramento	Sacramento	4405 23rd St	2/4/2004
California	Sacramento	Sacramento	4719 Hayford Way	2/24/2004
California	Sacramento	Sacramento	7624 Birdie Ct	3/23/2004
California	Sacramento	Sacramento	1536 Strader Ave	3/26/2004
California	Sacramento	Sacramento	5867 Auburn Blvd 30	3/30/2004
California	Sacramento	Sacramento	2530 Street S 8	4/1/2004
California	Sacramento	Rancho Cordova	10892 Walnutwood Way	4/4/2004
California	Sacramento	Elverta	2495 Rhine Way	8/5/2004
California	Sacramento	Sacramento	3534 Summer Park Dr 354	10/8/2004
California	Sacramento	Elk Grove	5354 Jade Creek	2/23/2005
California	Sacramento	Elverta	2110 Quail Ranch Court	2/28/2006
California	Sacramento	Sacramento	4144 Cabinet Circle	3/6/2006
California	Sacramento		5140 W Sherman Island Road	5/13/2006
California	Sacramento	Sacramento	7662 Country Park Drive	6/6/2006
California	Sacramento	Sacramento	5230 Palm	1/30/2007
California	Sacramento	Sacramento	2681 Fairfield Street	2/13/2007
California	Sacramento	Citrus Heights	7401 Lovato	6/23/2007
California	Sacramento	Sacramento	6316 Welty Way	12/3/2008
California	Sacramento	Galt	132 4th	4/20/2010
California	San Bernardino	Fontana	14430 Santa Ana	1/15/2004
California	San Bernardino	Ontario	844 Wysteria E Ct	1/21/2004
California	San Bernardino	Redlands	1034 Alta St	1/28/2004
California	San Bernardino	Victorville	16717 C St	1/30/2004
California	San Bernardino	Chino	11838 Central Ave 93	2/11/2004
California	San Bernardino	Rialto	349 N Lilac	2/11/2004
California	San Bernardino	Apple Valley	21845 Arapahoe St 1	2/17/2004
California	San Bernardino	Victorville	16868 Stoddard Wells Rd	2/17/2004
California	San Bernardino	Twentynine Paln		2/13/2004
California	San Bernardino	Hesperia	14926 Fir St	2/25/2004
Camulilla	סמוז שכווומו עוווט	ιτενμετια	1 <del>4</del> 720111 3t	2/23/2004

- 1.6	"			- 1- 1
California	San Bernardino		1443 Cedar 23	3/9/2004
California	San Bernardino	Victorville	15330 Condor Rd	3/9/2004
California	San Bernardino	Newberry Spring	g 52875 Bedford Rd	3/25/2004
California	San Bernardino	Fontana	13519 Arrow Rt	3/30/2004
California	San Bernardino	Twentynine Palr	r 7580 Mac Rd	3/31/2004
California	San Bernardino	San Bernardino	1443 Cedar St 1	4/9/2004
California	San Bernardino	Twentynine Palr	า 5665 Aeronia	4/15/2004
California	San Bernardino	Baker	71759 Baker Blvd	4/16/2004
California	San Bernardino	Highland	7409 Los Feliz Dr	4/23/2004
California	San Bernardino	San Bernardino	3160 N State St	4/23/2004
California	San Bernardino	Phelan	8135 Joshua St	4/27/2004
California	San Bernardino	Chino	12018 Central Ave	5/13/2004
California	San Bernardino	Highland	25715 Lime St	5/18/2004
California	San Bernardino	Apple Valley	10620 Matilija	5/21/2004
California	San Bernardino	Highland	28457 Merrion Ave	5/21/2004
California	San Bernardino	San Bernardino	2176 Amanda St	5/21/2004
California	San Bernardino	Joshua Tree	62475 Cove Ln	5/27/2004
California	San Bernardino	Apple Valley	10808 Mills Rd	6/2/2004
California	San Bernardino	Barstow	24966 Camino Del Sol St	6/7/2004
California California	San Bernardino	Hesperia	15356 Pendleton	6/16/2004
	San Bernardino	•	r 68077 Indian Trail	6/16/2004
California	San Bernardino	Muscoy	2544 3rd St	6/23/2004
California	San Bernardino		g 47962 Horner Rd	6/24/2004
California	San Bernardino	Hesperia	11976 Mariposa Rd	7/3/2004
California	San Bernardino	Ontario	1506 E Highland Ct	7/26/2004
California	San Bernardino	Fontana	7642 Kempster Ave	9/7/2004
California	San Bernardino	Phelan	6721 Nielson Rd	9/17/2004
California	San Bernardino	Barstow	2577 Community Blvd	9/18/2004
California	San Bernardino	Joshua Tree	3255 Sunset Rd	9/26/2004
California	San Bernardino	Rancho Cucamo	r 7651 Effen	10/1/2004
California	San Bernardino	Hesperia	7892 Alston	10/1/2004
California	San Bernardino	Newberry Spring	g 35377 Newberry Rd	10/11/2004
California	San Bernardino	Phelan	11480 Macron	10/19/2004
California	San Bernardino	Victorville	17053 B St	10/19/2004
California	San Bernardino	Victorville	16688 Hughes	10/21/2004
California	San Bernardino	Redlands	28565 San Timoteo Canyon	10/25/2004
California	San Bernardino	San Bernardino	1162 E 2nd	11/16/2004
California	San Bernardino	Bloomington	16742 14th St	11/17/2004
California	San Bernardino	Barstow	29779 N 1st	11/18/2004
California	San Bernardino	Chino Hills	15553 Esther St	12/13/2004
California	San Bernardino	San Bernardino	2547 3rd Ave	12/28/2004
California	San Bernardino	Trona	13860 Fremont St 2	12/30/2004
California	San Bernardino	Barstow	434 S Second St 1	1/1/2005
California	San Bernardino	Upland	359 Seventh St	1/5/2005
California	San Bernardino	San Bernardino	123 E 11th St	1/19/2005
California	San Bernardino	San Bernardino	1318 E Gould St	1/22/2005
California	San Bernardino	Redlands	2155 Citrus Ave 112	2/14/2005
Cambina	Jan Demaranio	riculatius	2133 Citi us AVE 112	2/ 14/ 2003

Califamaia	Cara Dannandina	V	12470 4544 64	E /2E /200E
California	San Bernardino	Yucaipa	12470 15th St	5/25/2005
California	San Bernardino	Hesperia	10721 Maple St	7/29/2005
California	San Bernardino	Victorville	16262 Yucca Ave	8/1/2005
California	San Bernardino	San Bernardino	11571 5th St	8/29/2005
California	San Bernardino	Victorville	11550 White Rd	10/17/2005
California	San Bernardino	Hesperia	9553 Los Banos Ave	1/12/2006
California	San Bernardino	Victorville	13126 Mesa	2/7/2006
California	San Bernardino	Ontario	956 Princeton W St	2/10/2006
California	San Bernardino	Victorville	16755 Union St B	2/24/2006
California	San Bernardino	Victorville	15618 Topango Road	3/2/2006
California	San Bernardino	San Bernardino	2131 Genevieve Street	3/10/2006
California	San Bernardino	Victorville	13602 Nassau Drive	3/15/2006
California	San Bernardino	San Bernardino	756 W 19 St	3/16/2006
California	San Bernardino	Fontana	17265 Lurelane Street	3/20/2006
California	San Bernardino	Redlands	828 6th Street	3/23/2006
California	San Bernardino	Hesperia	11516 Hawthorne	3/25/2006
California	San Bernardino	Newberry Spring	g 42378 Silver Valley Road	4/21/2006
California	San Bernardino	Hesperia	9393 Hickory	6/8/2006
California	San Bernardino	Hesperia	10983 4th Avenue	6/9/2006
California	San Bernardino	Oro Grande	21451 National Trails Highway	6/13/2006
California	San Bernardino	Fontana	13449 lvy	6/15/2006
California	San Bernardino	Loma Linda	26232 Newport Avenue	8/1/2006
California	San Bernardino	Yermo	37933 Grandview Avenue	8/10/2006
California	San Bernardino	Yucca Valley	58620 San Marino Drive	9/6/2006
California	San Bernardino	San Bernardino	19829 Kendall Drive	9/12/2006
California	San Bernardino	San Bernardino	2292 Portola Street	10/13/2006
California	San Bernardino	Apple Valley	12618 Pocono Road	10/15/2006
California	San Bernardino	Fontana	14349 Figwood Drive	12/13/2006
California	San Bernardino	Victorville	14349 Hesperia Road	12/13/2006
California	San Bernardino	Apple Valley	20024 Happy Trails Highway	1/4/2007
			13010 Prairie Trail	
California	San Bernardino	Hesperia		2/22/2007
California	San Bernardino	Pinon Hills	11475 Prado Road	3/27/2007
California	San Bernardino	Victorville	13852 Burning Tree Lane	5/3/2007
California	San Bernardino	Redlands	511 Redlands Boulevard	5/16/2007
California	San Bernardino	Colton	1822 Admiralty Street	6/15/2007
California	San Bernardino	San Bernardino	243 Meridian Avenue	7/18/2007
California	San Bernardino	Victorville	16753 Zenda Street	8/6/2007
California	San Bernardino	Ontario	740 Camalot	9/10/2007
California	San Bernardino	San Bernardino	223 49th	11/7/2007
California	San Bernardino	San Bernardino	1431 7th Street	11/26/2007
California	San Bernardino	Adelanto	17526 Keats Road	11/29/2007
California	San Bernardino	Rialto	624 Etiwanda Avenue	12/22/2007
California	San Bernardino	Joshua Tree	8997 Tortuga Road	1/14/2008
California	San Bernardino	San Bernardino	6317 Bonnie Street	4/3/2008
California	San Bernardino	Fontana	16411 Athol Street	4/17/2008
California	San Bernardino	San Bernardino	7234 Dwight Way	7/1/2008
California	San Bernardino	Landers	57646 Linn Road	10/14/2008

California	San Bernardino	Hesperia	9519 Maple Avenue	10/18/2008
California	San Bernardino	Hinkley	23572 State Highway 58	4/5/2009
California	San Bernardino	Apple Valley	9611 Navajo Road	5/5/2009
California	San Bernardino	Victorville	13143 Sleepy Ridge Lane	3/5/2010
California	San Bernardino	San Bernardino	205 West Benedict Road	4/2/2010
California	San Diego	Boulevard	2605 Paseo Alta Ct	1/7/2004
California	San Diego	San Ysidro	905 Hwy Caliente Rd	1/16/2004
California	San Diego	San Diego	875 Hotel S Cir	1/30/2004
California	San Diego	Santee	8593 Magnolia Ave	1/30/2004
California	San Diego	Escondido	1306 Ronda Ave	3/23/2004
California	San Diego	Fallbrook	422 Catalpa Ln	5/19/2004
California	San Diego	San Diego	6173 Fauna Drive	5/21/2004
California	San Diego	Lakeside	11441 El Nopal	8/12/2004
California	San Diego	Escondido	431 4th E Ave 1b	8/31/2004
California	San Diego	San Diego	4242 34th St D	9/16/2004
California	San Diego	Vista	1280 Hacienda Dr G6	11/24/2004
California	San Diego	Escondido	16975 Guejito Rd	3/3/2005
California	San Diego	Escondido	1825 East Valley Way	6/6/2006
California	•		1710 Avocado Drive	• •
	San Diego	Vista Oceanside		9/14/2006
California	San Diego		3965 Brown Street	9/20/2006
California	San Diego	Vista	663 Eucalyptus	4/3/2007
California	San Diego	La Puente	1254 Bannon	5/10/2007
California	San Diego	San Diego	3835 Midway #203 Drive	6/20/2007
California	San Diego	Vista	526 Mar Vista Drive	11/29/2007
California	San Diego	Vista	1610 N Santa Fe	4/9/2008
California	San Diego	Valley Center	30118 Miller Road	11/7/2008
California	San Diego	San Diego	9777 De La Amistad Viaduct	6/12/2009
California	San Diego	Escondido Junct		1/20/2010
California	San Diego	Carlsbad	847 Laguna	8/8/2010
California	San Diego	Carlsbad	382 Acacia	8/8/2010
California	San Diego	Alpine	404 Summerhill Terrace	12/2/2013
California	San Francisco	San Francisco	35 Belvedere St 5	3/29/2006
California	San Joaquin	Stockton	7790 N Ashley Ln	1/20/2004
California	San Joaquin	Stockton	9800 E Eight Mile Rd	4/16/2004
California	San Joaquin	Stockton	5708 N Highway 99	4/18/2004
California	San Joaquin	Stockton	1560 Silver Creek	4/22/2004
California	San Joaquin	Stockton	10285 Hildreth Ln	6/30/2004
California	San Joaquin	Stockton	2717 W March Ln	7/31/2004
California	San Joaquin	Stockton	2654 W March Ln 304	8/4/2004
California	San Joaquin	Stockton	3416 Farmington E Rd 2	8/26/2004
California	San Joaquin	Stockton	2274 E Fremont	9/25/2004
California	San Joaquin	Stockton	2071 La Jolla Dr	4/25/2005
California	San Joaquin	Stockton	2553 Michaelangelo Drive	6/1/2006
California	San Joaquin	Tracy	14703 Finck Road	8/3/2006
California	San Joaquin	Stockton	301 Morada	4/19/2007
California	San Joaquin	Manteca	481 South Union Road	4/20/2007
California	San Joaquin	Lathrop	15523 Sixth Street	10/11/2007

- 115		_		- / /
California	San Joaquin	Tracy	11422 West Larch Road	3/14/2008
California	San Luis Obispo	Atascadero	1400 San Ramon	1/5/2004
California	San Luis Obispo	Atascadero	4080 Dolores Avenue	3/14/2006
California	San Luis Obispo	Grover Beach	448 North 9th Street	3/30/2006
California	San Luis Obispo	Morro Bay	525 Atascadero Road	7/12/2006
California	San Luis Obispo	San Luis Obispo	3500 Bullock	8/29/2006
California	San Luis Obispo	Paso Robles	749 Orchard	9/5/2006
California	San Luis Obispo	Templeton	30 Danelion Road	1/15/2007
California	San Luis Obispo	Nipomo	155 East Price Street	4/29/2008
California	San Luis Obispo	San Luis Obispo	1771 Cordova	12/7/2011
California	San Mateo	East Palo Alto	1894 Bay Road	6/4/2006
California	San Mateo	Belmont	926 South Road	6/21/2006
California	San Mateo	Daly City	439 Bonnie Street	1/14/2010
California	Santa Clara	San Jose	3570 Columbine Dr	1/15/2004
California	Santa Clara	San Jose	110 Roundtable Dr 1	2/8/2004
California	Santa Clara	Gilroy	7860 Driftwood Ter A	4/3/2004
California	Santa Clara	San Jose	1374 Randol Ave	5/5/2004
California	Santa Clara	Santa Clara	1232 Warburton Ave	6/8/2004
California	Santa Clara	San Jose	90 Saddlebrook Dr	6/22/2004
California	Santa Clara	San Jose	935 Foxchase Dr 413	9/21/2004
California	Santa Clara	Morgan Hill	6760 Croy Rd	9/29/2004
California	Santa Clara	Los Altos	25562 Fernhill Dr	10/26/2004
California	Santa Clara	San Jose	2251 Lansford Ave	
				11/15/2004
California	Santa Clara	San Jose	1425 Stahl St	10/16/2005
California	Santa Clara	San Jose	1560 Darlene Ave	1/24/2006
California	Santa Clara	San Jose	1919 Fruitdale Avenue	5/11/2006
California	Santa Clara	San Jose	4075 Hobart Avenue	4/27/2007
California	Santa Clara	Campbell	768 Nevins Street	7/11/2007
California	Santa Clara	San Jose	2475 Glen Angus Way	2/21/2008
California	Santa Clara	Santa Clara	2597 Borax Drive	2/22/2008
California	Santa Clara	San Jose	843 Spindrift Way	3/18/2008
California	Santa Clara	San Jose	1480 Douglas Street	3/20/2008
California	Santa Clara	San Jose	71 Avenida Espana	5/29/2008
California	Santa Clara	San Jose	973 Idlewood Drive	8/31/2008
California	Santa Clara	San Jose	800 Saratoga Avenue A308	6/10/2010
California	Santa Clara	Gilroy	2250 Roop Rd Road	8/19/2010
California	Santa Clara	San Jose	5674 San Felipe Road	8/26/2010
California	Santa Clara	Santa Clara	2147 Newhall Street	3/9/2011
California	Santa Clara	San Jose	315 N 21st Street	9/18/2015
California	Santa Clara	Santa Clara	930 El Camino Real	5/19/2016
California	Santa Cruz	Soquel	2600 41st St	8/12/2004
California	Santa Cruz	Santa Cruz	911 Soquel Ave	3/18/2005
California	Santa Cruz	Santa Cruz	231 Felix Street	5/2/2006
California	Santa Cruz	Santa Cruz	870 17th Avenue	9/29/2006
California	Santa Cruz	Watsonville	216 Silverleaf Drive	10/17/2007
California	Santa Cruz	Santa Cruz	15769 Comstock Mill Road	3/13/2008
California	Santa Cruz	Capitola	1066 41st Avenue	9/12/2010
- <del>-</del>				, ,====

C-1:f:-	Classas	D a al altina	1420 Avinova Church	2/2/2004
California	Shasta	Redding	1420 Arizona Street	2/2/2004
California	Shasta	Redding	781 S Street	3/21/2004
California	Shasta	Redding	12691 Williamson Rd	3/30/2004
California	Shasta	Anderson	6465 Saddle Trail Rd	7/29/2004
California	Shasta	Redding	80 Churn Creek Rd	7/18/2005
California	Shasta	Igo	14463 Windwalker Ln	3/27/2006
California	Shasta	Shingletown	7498 Hilda Rd	4/13/2006
California	Shasta	Redding	3115 Stratford Avenue	9/19/2006
California	Shasta	Redding	1571 College View Drive	8/29/2007
California	Shasta	Redding	13922a Sundust Road	3/11/2010
California	Siskiyou	Weed	208 Jackson St	2/21/2004
California	Siskiyou	Dorris	2100 Sheepy Island Rd 437	3/3/2004
California	Solano	Vallejo	1130 Monterey St	2/12/2004
California	Solano	Dixon	805 N Adams St 110	3/23/2004
California	Solano	Vallejo	1163 Lewis Ave	3/30/2004
California	Solano	Vallejo	618 Main St	4/20/2004
California	Solano	Vallejo	136 Hogan St	5/14/2004
California	Solano	Suisun City	515 Crested Dr	3/9/2005
California	Solano	Vacaville	7234 Shelton Ln	9/29/2005
California	Solano	Dixon	9155 Olmo Rd	3/3/2006
California	Solano	Vallejo	318 Taper Avenue	1/31/2008
California	Solano	Vacaville	148 Lomita Avenue	3/5/2008
California	Solano	Vallejo	264 Flyingcloud Court	4/30/2010
California	Stanislaus	Ceres	4837 Faith Home Rd 119	1/1/2004
California	Stanislaus	Oakdale	143 N 6th St	1/5/2004
California	Stanislaus	Modesto	3356 Maze W Blvd	1/17/2004
California	Stanislaus	Hickman	948 Hickman Rd	1/20/2004
California	Stanislaus	Modesto	1520 Prospect Ln	1/24/2004
California	Stanislaus	Stanislaus	13660 Carpenter Rd	2/7/2004
California	Stanislaus	Waterford	575 E St	3/5/2004
California	Stanislaus	Turlock	6407 Mitchell Rd	4/12/2004
California	Stanislaus	Turlock	1625 Larkspur St	6/29/2004
California	Stanislaus	Ceres	4022 Esmail Keyes	7/2/2004
California	Stanislaus	Modesto	1312 Mchenry 111	7/13/2004
California	Stanislaus	Modesto	2009 Monticello Ave	7/13/2004
California	Stanislaus	Modesto	1516 Bollinger Ct	9/1/2004
California	Stanislaus	Modesto	1240 N 9th St 10	9/5/2004
California	Stanislaus	Denair	5319 Berkeley Ave	9/19/2004
California	Stanislaus	Modesto	8100 Yosemite Blvd	10/3/2004
California	Stanislaus	Oakdale	13537 Orange Blossom Rd	10/22/2004
California	Stanislaus	Oakdale	410 Arboles Way	10/26/2004
California	Stanislaus	Turlock	265 Ironwood	10/30/2004
California	Stanislaus	Turlock	357 E Olive Ave	11/4/2004
California	Stanislaus	Oakdale	755 River Ave	11/29/2004
California	Stanislaus	Oakdale	445 N Fifth	12/6/2004
California	Stanislaus	Modesto	3708 Almeria Dr	12/0/2004
California	Stanislaus	Ceres	2033 Hackett Rd	1/18/2005
Cambina	Jamaaa	CCICS	2000 HUCKELL NU	1/10/2003

California	Stanislaus	Denair	4540 Arnold Rd	2/2/2005
California	Stanislaus	Modesto	400 Algen Ave	2/2/2005
California	Stanislaus	Modesto	1022 Calder Ct	3/26/2005
California	Stanislaus	Grayson	1705 Hito Dr	4/7/2005
California	Stanislaus	Modesto	205 Glacier Ave	1/18/2006
California	Stanislaus	Riverbank	3939 Minniear Ave	1/31/2006
California	Stanislaus	Modesto	3500 Plain View Road	3/7/2006
California	Stanislaus	Ceres	527 Mitchell Rd	3/22/2006
California	Stanislaus	Ceres	3707 Monte Vista E Ave	3/24/2006
California	Stanislaus	Modesto	1411 Scenic Drive	4/24/2006
California	Stanislaus	Modesto	110 Wisenor	5/18/2006
California	Stanislaus	Modesto	2008 Stracker Way	6/8/2006
California	Stanislaus	Modesto	620 Paradise Road	9/13/2006
California	Stanislaus	Modesto	306 Locust Street	9/14/2006
California	Stanislaus	Ceres	1743 Central	10/20/2006
California	Stanislaus	Modesto	665 7th Street	12/4/2006
California	Stanislaus	Modesto	1331 Paradise Road	6/3/2007
California	Stanislaus	Turlock	201 G Street	6/26/2007
California	Stanislaus	Turlock	1105 Berea	9/15/2007
California	Stanislaus	Turlock	1090 Denair Avenue	1/6/2008
California	Stanislaus	Newman	531 Lady Slipper	1/15/2008
California	Stanislaus	Turlock	1125 South Tegner Road A	2/16/2008
California	Stanislaus	Turlock	3800 Crowell Road	4/18/2008
California	Stanislaus	Modesto	1016 East Marlow	6/19/2008
California	Stanislaus	Hickman	861 Meier Road	6/19/2008
California	Stanislaus	Modesto	1016 Marlow	6/19/2008
California	Stanislaus	Turlock	590 Minaret Avenue	8/5/2008
California	Stanislaus	Ceres	112 Taylor Road	8/25/2008
California	Stanislaus	Ceres	1948 Evans Road	11/16/2008
California	Stanislaus	Ceres	1528 Evans Road	11/18/2008
California	Stanislaus	Turlock	677 North Soderquist Road	12/15/2008
California	Stanislaus	Denair	18000 Keyes Road	4/14/2009
California	Stanislaus	Turlock	4519 Moffett Road	4/22/2009
California	Stanislaus	Patterson	1830 Orange Avenue	5/3/2009
California	Stanislaus	Ceres	3107 East Taylor Road	5/19/2009
California	Stanislaus	Turlock	6107 Mountain View Road	5/19/2009
California	Stanislaus	Ceres	3107 Taylor Road	5/19/2009
California	Stanislaus	Modesto	1898 Skylane Way	5/21/2009
California	Stanislaus	Oakdale	20601 Warnerville Road	5/28/2009
California	Stanislaus	Turlock	460 Moffet Road	5/29/2009
California	Stanislaus	Riverbank	2924 Stanislaus Street	6/18/2009
California	Stanislaus	Oakdale	10742 Pioneer Avenue	6/30/2009
California	Stanislaus	Ceres	2329 6th Street	2/5/2010
California	Stanislaus	Turlock	1180 West Linwood Avenue	2/9/2010
California	Stanislaus	Riverbank	3238 Pocket Avenue	5/22/2010
California	Stanislaus	Newman	1200 Main Street	7/26/2010
California	Stanislaus	Modesto	1600 French	8/11/2011

California	Stanislaus	Hughson	1828 White Birtch Drive	8/28/2011
California	Stanislaus	Modesto	1749 Poland	2/9/2012
California	Sutter	Yuba City	2898 Mckenly Rd	1/11/2004
California	Sutter	Yuba City	1400 Lytle Rd	2/17/2004
California	Sutter	Yuba City	1718 Elmer Rd	3/10/2004
		· ·		
California	Sutter	Yuba City	1292 Harter Rd	5/11/2004
California	Sutter	Sutter	2235 Madrone St	5/17/2004
California	Sutter	Yuba City	1619 Franklin Rd K	6/7/2004
California	Sutter	Yuba City	1081 Northridge Dr	9/1/2004
California	Sutter	Yuba City	400 Walton N Ave 3	9/2/2004
California	Sutter	Yuba City	761 Chestnut St	10/18/2004
California	Sutter	Yuba City	413 Pine St	10/30/2004
California	Sutter	Yuba City	1368 Hutchinson A	11/5/2004
California	Sutter	Live Oak	2691 Stafford Dr	11/10/2004
California	Sutter	Yuba City	24 Central Ave	12/11/2004
California	Sutter	Yuba City	132 S Walton Ave A	12/22/2004
California	Sutter	Yuba City	1587 Gray Ave	2/15/2005
California	Sutter	Live Oak	9755 O St	4/7/2005
California	Sutter	Yuba City	1341 Dustin Dr 39	9/1/2005
California	Sutter	Yuba City	4098 Marlette Rd	1/23/2006
California	Sutter	Yuba City	1115 Marcia Avenue	2/18/2006
California	Sutter	Yuba City	1250 Kenny Drive	5/19/2006
California	Sutter	Yuba City	617 Forbes Avenue	1/2/2007
California	Tehama	Corning	6330 Piedmont Rd	9/27/2004
California	Tehama	Corning	323 Rio Del Rey Court	7/31/2006
California	Tehama	Red Bluff	19932 Sawtooth Drive	8/1/2006
California	Tehama	Los Molinos	24881 68th	4/28/2010
California	Trinity	Trinity Center	360 Maude Avenue	3/11/2007
California	Tulare	Woodville	16477 Hudson Ave	1/29/2004
California	Tulare	Porterville	27003 Avenue 120	2/7/2004
California	Tulare	Lindsay	1445 E Honolulu	3/24/2004
California	Tulare	Dinuba	39780 Road 56	3/31/2004
California	Tulare	Tulare	26442 99 Hwy 210	5/26/2004
California	Tulare	Porterville	670 E Poplar	1/7/2006
California	Tulare	Porterville	•	
			1611 E Success Drive	1/7/2006
California	Tulare	Cutler	39500 Road 136	4/28/2006
California	Tulare	Tipton	14144 Road 152	8/9/2006
California	Tulare	Dinuba	38929 Road 84	8/17/2006
California	Ventura	N/a	5892 Santa Clara Rd	2/22/2006
California	Ventura	Ventura	1300 Saratoga Street	5/4/2006
California	Ventura	Fillmore	2989 West W Telegraph Road H	6/14/2006
California	Ventura	Oxnard	765 Kohala Street	11/9/2006
California	Ventura		982 East Janas Road	3/20/2007
California	Yolo	West Sacrament		1/13/2004
California	Yolo	Woodland	1730 Donner Way	3/10/2004
California	Yolo	West Sacrament	1900 Evergreen Avenue	3/30/2007
California	Yuba	Marysville	1118   St	4/6/2004

California	Yuba	Marysville	1205 E 22nd St	4/12/2004
California	Yuba	Marysville	222 H St	4/14/2004
California	Yuba	Marysville	1804 Hile Ave C	5/12/2004
California	Yuba	Marysville	1505 Ramirez Rd	5/20/2004
California	Yuba	Arboga	13814 Charlies Ln	5/27/2004
California	Yuba	Marysville	5956 Park Ave O	7/18/2004
California	Yuba	Marysville	5818 Park Ave	8/3/2004
California	Yuba	Marysville	5931 Redburn Ave	8/8/2004
California	Yuba	Marysville	1735 N Beale Rd	9/10/2004
California	Yuba	Olivehurst	3735 Arboga Rd	9/27/2004
California	Yuba	Olivehurst	4456 College	9/28/2004
California	Yuba	Marysville	2209 Boulton Way	10/18/2004
California	Yuba	Marysville	976 Kay St	10/25/2004
California	Yuba	Olivehurst	1941 14th St	11/3/2004
California	Yuba	Olivehurst	4461 College Way	11/17/2004
California	Yuba	Marysville	5395 Feather River Blvd	12/21/2004
California	Yuba	Olivehurst	1696 10th Ave	1/27/2005
California	Yuba	Marysville	5528 Alicia Ave	2/22/2005
California	Yuba	Marysville	5696 Arboga Rd	3/9/2005
California	Yuba	Marysville	1100 E 17th St 36	5/18/2005
California	Yuba	Marysville	885 Grand Ave	5/24/2005
California	Yuba	Marysville	209 E St	12/13/2005
California	Yuba	Marysville	1097 Vine Ave	1/12/2006
California	Yuba	Olivehurst	1440 Broadway Rd	1/17/2006
California	Yuba	Loma Rica	5124 Wolf Trail	1/25/2006
California	Yuba	Olivehurst	3948 Shimer Rd	1/31/2006
California	Yuba	Olivehurst	4605 Summers Ln	1/31/2006
California	Yuba	Marysville	647 Ramirez Rd B	2/16/2006
California	Yuba	Marysville	714 Boyer Road	3/30/2006
California	Yuba	Marysville	5514 Feather River Boulevard	7/13/2006
California	Yuba	Marysville	8369 Hwy 70	10/3/2006
California	Yuba	Marysville	7340 Doc Adams Road	10/9/2006
California	Yuba	Marysville	1164 Redwood Avenue	6/11/2007
California	Yuba	Marysville	4499 East Erle Road	7/7/2007

### **APPENDIX C**

**PHOTOGRAPHS** 













west portion of property.











7. View water runoff from existing street on northwest portion of property.



8. View water runoff from existing street on northwest portion of property.















































### **APPENDIX D**

#### **VAPOR ENCROACHMENT SCREEN**



APN 479-140-022

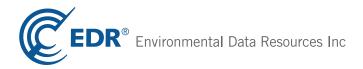
Corttonwood Avenue/Perris Boulevard Moreno Valley, CA 92553

Inquiry Number: 6305822.2s

December 22, 2020

### **EDR Vapor Encroachment Screen**

**Prepared using EDR's Vapor Encroachment Worksheet** 



#### **TABLE OF CONTENTS**

SECTION	PAGE
Executive Summary	ES1
Primary Map	2
Secondary Map	3
Map Findings	4
Record Sources and Currency	GR-1

### **Thank you for your business.** Please contact EDR at 1-800-352-0050 with any questions or comments.

#### **Disclaimer - Copyright and Trademark Notice**

The EDR Vapor Encroachment Worksheet enables EDR's customers to make certain online modifications that effects maps, text and calculations contained in this Report. As a result, maps, text and calculations contained in this Report may have been so modified. EDR has not taken any action to verify any such modifications, and this report and the findings set forth herein must be read in light of this fact. Environmental Data Resources shall not be responsible for any customer's decision to include or not include in any final report any records determined to be within the relevant minimum search distances.

This report contains information obtained from a variety of public and other sources reasonably available to Environmental Data Resources, Inc. It cannot be concluded from this Report that coverage information for the target and surrounding properties does not exist from other sources. NO WARRANTY EXPRESSED OR IMPLIED, IS MADE WHATSOEVER IN CONNECTION WITH THIS REPORT. ENVIRONMENTAL DATA RESOURCES, INC. SPECIFICALLY DISCLAIMS THE MAKING OF ANYSUCH WARRANTIES, INCLUDING WITHOUT LIMITATION, MERCHANTABILITY OR FITNESS FOR A PARTICULAR USE OR PURPOSE. ALL RISK IS ASSUMED BY THE USER. IN NO EVENT SHALL ENVIRONMENTAL DATA RESOURCES, INC. BE LIABLE TO ANYONE, WHETHER ARISING OUT OF ERRORS OR OMISSIONS, NEGLIGENCE, ACCIDENT OR ANY OTHER CAUSE, FOR ANY LOSS OR DAMAGE, INCLUDING, WITHOUT LIMITATION, SPECIAL, INCIDENTAL, CONSEQUENTIAL, OR EXEMPLARY DAMAGES.ANY LIABILITY ON THE PART OF ENVIRONMENTAL DATA RESOURCES, INC. IS STRICTLY LIMITED TO A REFUND OF THE AMOUNT PAID FOR THIS REPORT. Purchaser accepts this report "AS IS". Any analyses, estimates, ratings, or risk codes provided in this report are provided for illustrative purposes only, and are not intended to provide, nor should they be interpreted as providing any facts regarding, or rediction or forecast of, any environmental risk for any property. Only a Phase I Environmental Site Assessment performed by an environmental professional can produce information regarding the environmental risk for any property. Additionally, the

Copyright 2020 by Environmental Data Resources, Inc. All rights reserved. Reproduction in any media or format, in whole or in part, of any report or map of Environmental Data Resources, Inc., or its affiliates, is prohibited without prior written permission.

information provided in this Report is not to be construed as legal advice.

EDR and its logos (including Sanborn and Sanborn Map) are trademarks of Environmental Data Resources, Inc. or its affiliates. All other trademarks used herein are the property of their respective owners.

A search of available environmental records was conducted by EDR. The report was designed to assist parties seeking to meet the search requirements of the ASTM Standard Practice for Assessment of Vapor Encroachment into Structures on Property Involved in Real Estate Transactions (E 2600).

STANDARD ENVIRONMENTAL RECORDS	Default Area of Concern (Miles)*	property	1/10	> 1/10
Federal NPL site list	1.0	0	0	0
Federal Delisted NPL site list	1.0	0	0	0
Federal CERCLIS list	0.5	0	0	0
Federal CERCLIS NFRAP site list	0.5	0	0	0
Federal RCRA CORRACTS facilities list	1.0	0	0	0
Federal RCRA non-CORRACTS TSD facilities list	0.5	0	0	0
Federal RCRA generators list	0.25	0	0	0
Federal institutional controls / engineering controls registries	0.5	0	0	0
Federal ERNS list	0.001	0	0	-
State- and tribal - equivalent NPL	1.0	0	0	0
State- and tribal - equivalent CERCLIS	1.0	0	0	0
State and tribal landfill and/or solid waste disposal site lists	0.5	0	0	0
State and tribal leaking storage tank lists	0.5	0	0	2
State and tribal registered storage tank lists	0.25	0	0	0
State and tribal institutional control / engineering control registries	not searched	-	-	-
State and tribal voluntary cleanup sites	0.5	0	0	0
State and tribal Brownfields sites	0.5	0	0	0

#### ADDITIONAL ENVIRONMENTAL RECORDS

Local Brownfield lists	0.5	0	0	0	٦
Local Lists of Landfill / Solid Waste Disposal Sites	0.5	0	0	0	
Local Lists of Hazardous waste / Contaminated Sites	1.0	0	0	2	
Local Lists of Registered Storage Tanks	0.25	0	0	1	
Local Land Records	0.5	0	0	0	
Records of Emergency Release Reports	0.5	0	0	0	
Other Ascertainable Records	1.0	0	0	3	

#### **EDR HIGH RISK HISTORICAL RECORDS**

EDR Exclusive Records	1.0	0	0	0
Exclusive Recovered Govt. Archives	0.001	0	0	-

#### **EDR RECOVERED GOVERNMENT ARCHIVES**

EDR Exclusive Records	1.0	0	0	0	
Exclusive Recovered Govt. Archives	0.001	0	0	-	

<sup>\*</sup>The Default Area of Concern may be adjusted by the environmental professional using experience and professional judgement. Each category may include several databases, and each database may have a different distance. A list of individual databases is provided at the back of this report.

#### TARGET PROPERTY INFORMATION

#### **ADDRESS**

APN 479-140-022 CORTTONWOOD AVENUE/PERRIS BOULEVARD MORENO VALLEY, CA 92553

#### **COORDINATES**

Latitude (North): 33.925507 - 33° 55′ 31.82373″ Longitude (West): 117.223156 - 117° 13′ 23.375244″

Elevation: 1590 ft. above sea level

#### SEARCH RESULTS

Unmappable (orphan) sites are not considered in the foregoing analysis.

#### STANDARD ENVIRONMENTAL RECORDS

<u>Name</u>	Address	Dist/Dir	Map ID	Page	
CIRCLE K #0872 LUST: LUST	13261 PERRIS BLVD.	1/10 - 1/3 NW	▲ C1	8	
CIRCLE K #0872  CERS: CERS  LUST: LUST  Cortese: CORTESE	13261 PERRIS BLVD.	1/10 - 1/3 NW	▲ C3	8	

#### ADDITIONAL ENVIRONMENTAL RECORDS

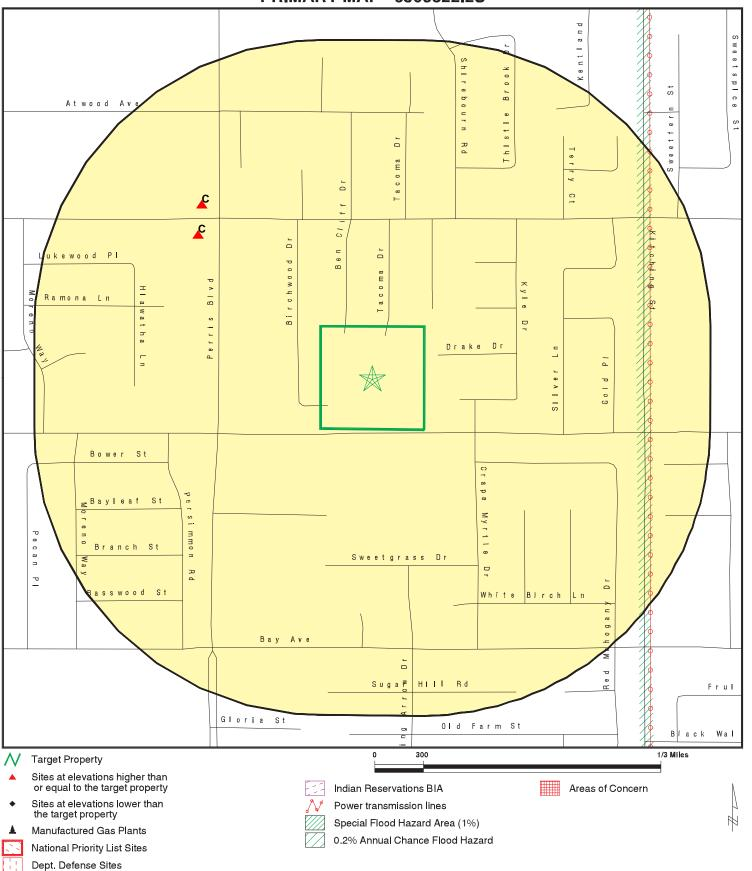
Name	Address	Dist/Dir	Map ID	Page
CIRCLE K #872  CERS TANKS: CERS TANKS CERS: CERS SWEEPS UST: SWEEPS UST CA FID UST: CA FID UST CERS HAZ WASTE: CERS HAZ WASTE	13261 PERRIS BLVD	1/10 - 1/3 NW	▲ C2	8
CIRCLE K #0872  CERS: CERS LUST: LUST Cortese: CORTESE	13261 PERRIS BLVD.	1/10 - 1/3 NW	<b>▲</b> C3	8
JUST TIRES #4835  CERS: CERS CERS HAZ WASTE: CERS HAZ WASTE HAZNET: HAZNET HWTS: HWTS	13231 PERRIS BLVD	1/10 - 1/3 NW	▲ C4	8

#### EDR HIGH RISK HISTORICAL RECORDS

Name	Address	Dist/Dir	Map ID	Page
Not Reported				
EDR RECOVERED GOVERNMENT ARCHIVES				
Name	Address	Dist/Dir	Map ID	Page

Not Reported

#### **PRIMARY MAP - 6305822.2S**



This report includes Interactive Map Layers to display and/or hide map information. The legend includes only those icons for the default map view.

SITE NAME: APN 479-140-022

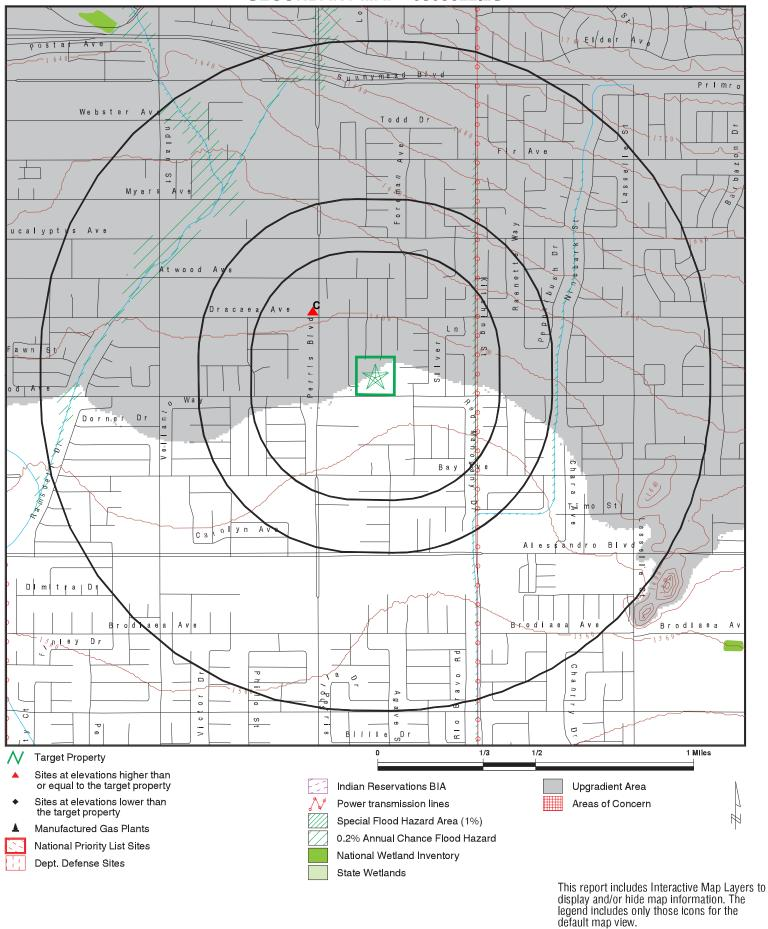
ADDRESS: Corttonwood Avenue/Perris Boulevard

Moreno Valley CA 92553 LAT/LONG: 33.925507 / 117.223156 CLIENT: Geotek CONTACT: Anna M. Scott INQUIRY #: 6305822.2s

DATE: December 17, 2020 2:45 pm

Copyright © 2020 EDR, Inc. © 2015 TomTom Rel. 2015.

#### **SECONDARY MAP - 6305822.2S**



SITE NAME: APN 479-140-022 ADDRESS: Corttonwood Aven

Corttonwood Avenue/Perris Boulevard

Moreno Valley CA 92553 LAT/LONG: 33.925507 / 117.223156 CLIENT: Geotek
CONTACT: Anna M. Scott
INQUIRY #: 6305822.2s

DATE: December 17, 2020 2:45 pm

#### MAP FINDINGS

#### **LEGEND**

FACILITY NAME FACILITY ADDRESS, CITY, ST, ZIP  EDR SITE ID NUMBER							
◆ MAP ID#       Direction Distance Range (Distance feet / miles)         Relative Elevation       Feet Above Sea Level		ASTM 2600 Record Sources found in this report. Each database searched has been assigned to one or more categories. For detailed information about categorization, see the section of the report Records Searched and Currency.					
Worksheet:  Comments:							
Comments may be a	dded on the online Vapor Encro	pachment Worksheet.					

DATABASE ACRONYM: Applicable categories (A hoverbox with database description).

CIRCLE K #0872 13261 PERRIS BLVD., MORENO VALLEY, CA, 92553			S106567753
▲ C1	NW 1/10 - 1/3	(937 ft. / 0.178 mi.)	State and tribal leaking storage tank lists
	10 ft. Higher Elevation	1600 ft. Above Sea Level	

#### Worksheet:

CIRCLE K #872 13261 PERRIS BLV	VD, MORENO VALLEY,	S101619424	
. 00	NW 1/10 - 1/3	(937 ft. / 0.178 mi.)	Local Lists of Hazardous waste / Contaminated Sites Local Lists of Registered Storage Tanks
▲ C2	10 ft. Higher Elevation	1600 ft. Above Sea Level	Other Ascertainable Records

#### Worksheet:

CIRCLE K #0872 13261 PERRIS BLVD., MORENO VALLEY, CA, 92553			S108201615
. 62	NW 1/10 - 1/3	(937 ft. / 0.178 mi.)	State and tribal leaking storage tank lists  Other Ascertainable Records
▲ C3	10 ft. Higher Elevation	1600 ft. Above Sea Level	- Curior Accordantable Records

#### Worksheet:

JUST TIRES #4835 13231 PERRIS BL	5 VD, MORENO VALLEY, (	S113124758	
. 64	NW 1/10 - 1/3	(1042 ft. / 0.197 mi.)	Local Lists of Hazardous waste / Contaminated Sites Other Ascertainable Records
▲ C4	12 ft. Higher Elevation	1602 ft. Above Sea Level	- Onler Addertainable Records

#### Worksheet:

#### MAP FINDINGS

St Acronym	Full Name	Government Agency	Gov Date	Arvl. Date	Active Date
ENVIRONMENTAL RECORDS					
Federal NPL site list US NPL US Proposed NPL US NPL LIENS	National Priority List Proposed National Priority List Sites Federal Superfund Liens	EPA EPA EPA	10/28/2020 10/28/2020 10/15/1991	11/05/2020 11/05/2020 02/02/1994	11/25/2020 11/25/2020 03/30/1994
Federal CERCLIS list US SEMS	Superfund Enterprise Management System	EPA	10/28/2020	11/05/2020	11/25/2020
Federal RCRA CORRACTS facilities In US CORRACTS	ist Corrective Action Report	EPA	06/15/2020	06/22/2020	09/17/2020
Federal RCRA TSD facilities list US RCRA-TSDF	RCRA - Treatment, Storage and Disposal	Environmental Protection Agency	06/15/2020	06/22/2020	09/18/2020
Federal RCRA generators list US RCRA-LQG US RCRA-SQG US RCRA-VSQG	RCRA - Large Quantity Generators RCRA - Small Quantity Generators RCRA - Very Small Quantity Generators (Formerly Conditionall	Environmental Protection Agency Environmental Protection Agency Environmental Protection Agency	06/15/2020 06/15/2020 06/15/2020	06/22/2020 06/22/2020 06/22/2020	09/18/2020 09/18/2020 09/18/2020
Federal institutional controls / engine US LUCIS US US ENG CONTROLS US US INST CONTROLS	Land Use Control Information System Engineering Controls Sites List Institutional Controls Sites List	Department of the Navy Environmental Protection Agency Environmental Protection Agency	08/06/2020 10/28/2020 10/28/2020	08/21/2020 11/05/2020 11/05/2020	11/11/2020 11/18/2020 11/18/2020
Federal ERNS list US ERNS	Emergency Response Notification System	National Response Center, United States Coast	06/15/2020	06/22/2020	09/17/2020
State and tribal - equivalent NPL CA RESPONSE	State Response Sites	Department of Toxic Substances Control	07/27/2020	07/27/2020	10/08/2020
State and tribal - equivalent CERCLIS CA ENVIROSTOR	EnviroStor Database	Department of Toxic Substances Control	07/27/2020	07/27/2020	10/08/2020
State and tribal landfill / solid waste of CA SWF/LF (SWIS)	lisposal Solid Waste Information System	Department of Resources Recycling and Recover	05/11/2020	05/12/2020	07/27/2020
State and tribal leaking storage tank II CA LUST REG 5 CA LUST REG 7 CA LUST REG 2 CA LUST REG 6V CA LUST REG 1 CA LUST REG 9 CA LUST	Leaking Underground Storage Tank Database Leaking Underground Storage Tank Case Listing Fuel Leak List Leaking Underground Storage Tank Case Listing Active Toxic Site Investigation Leaking Underground Storage Tank Report Leaking Underground Fuel Tank Report (GEOTRACKER)	California Regional Water Quality Control Boa California Regional Water Quality Control Boa State Water Resources Control Board	07/01/2008 02/26/2004 09/30/2004 06/07/2005 02/01/2001 03/01/2001 09/08/2020	07/22/2008 02/26/2004 10/20/2004 06/07/2005 02/28/2001 04/23/2001 09/08/2020	07/31/2008 03/24/2004 11/19/2004 06/29/2005 03/29/2001 05/21/2001 11/30/2020

C+	Acronym	Full Name	Government Agency	Gov Date	Arvl. Date	Active Date
CA	LUST REG 8	Leaking Underground Storage Tanks	California Regional Water Quality Control Boa	02/14/2005	02/15/2005	03/28/2005
CA	LUST REG 4	Underground Storage Tank Leak List	California Regional Water Quality Control Boa	09/07/2004	09/07/2004	10/12/2004
CA	LUST REG 3	Leaking Underground Storage Tank Database	California Regional Water Quality Control Boa	05/19/2003	05/07/2004	06/02/2003
CA	LUST REG 6L	Leaking Underground Storage Tank Case Listing	California Regional Water Quality Control Boa	09/09/2003	09/10/2003	10/07/2003
US	INDIAN LUST R10	Leaking Underground Storage Tank oase Listing  Leaking Underground Storage Tanks on Indian Land	EPA Region 10	04/14/2020	05/20/2020	08/12/2020
US	INDIAN LUST R1	Leaking Underground Storage Tanks on Indian Land	EPA Region 1	04/29/2020	05/20/2020	08/12/2020
US	INDIAN LUST R6	Leaking Underground Storage Tanks on Indian Land	EPA Region 6	04/08/2020	05/20/2020	08/12/2020
US	INDIAN LUST R4	Leaking Underground Storage Tanks on Indian Land	EPA Region 4	04/14/2020	05/26/2020	08/12/2020
US	INDIAN LUST R5	Leaking Underground Storage Tanks on Indian Land	EPA, Region 5	04/14/2020	05/20/2020	08/12/2020
US	INDIAN LUST R7	Leaking Underground Storage Tanks on Indian Land  Leaking Underground Storage Tanks on Indian Land	EPA Region 7	04/15/2020	05/20/2020	08/12/2020
US	INDIAN LUST R8	Leaking Underground Storage Tanks on Indian Land	EPA Region 8	04/14/2020	05/20/2020	08/12/2020
US	INDIAN LUST R9	Leaking Underground Storage Tanks on Indian Land  Leaking Underground Storage Tanks on Indian Land	Environmental Protection Agency	04/08/2020	05/20/2020	08/12/2020
CA	CPS-SLIC	Statewide SLIC Cases (GEOTRACKER)	State Water Resources Control Board	09/08/2020	09/08/2020	11/30/2020
CA	SLIC REG 1	Active Toxic Site Investigations	California Regional Water Quality Control Boa	04/03/2003	04/07/2003	04/25/2003
CA	SLIC REG 2	Spills, Leaks, Investigation & Cleanup Cost Recovery Listing	Regional Water Quality Control Board San Fran	09/30/2004	10/20/2004	11/19/2004
CA	SLIC REG 3	Spills, Leaks, Investigation & Cleanup Cost Recovery Listing	California Regional Water Quality Control Boa	05/18/2004	05/18/2006	06/15/2006
CA	SLIC REG 4	Spills, Leaks, Investigation & Cleanup Cost Recovery Listing	Region Water Quality Control Board Los Angele	11/17/2004	11/18/2004	01/04/2005
CA	SLIC REG 5	Spills, Leaks, Investigation & Cleanup Cost Recovery Listing	Regional Water Quality Control Board Central	04/01/2005	04/05/2005	04/21/2005
CA	SLIC REG 6V	Spills, Leaks, Investigation & Cleanup Cost Recovery Listing	Regional Water Quality Control Board, Victory	05/24/2005	05/25/2005	06/16/2005
CA	SLIC REG 6L	SLIC Sites	California Regional Water Quality Control Boa	09/07/2004	09/07/2004	10/12/2004
CA	SLIC REG 7	SLIC Sites	California Regional Quality Control Board, Co	11/24/2004	11/29/2004	01/04/2005
CA	SLIC REG 8	Spills, Leaks, Investigation & Cleanup Cost Recovery Listing	California Region Water Quality Control Board	04/03/2008	04/03/2008	04/14/2008
CA	SLIC REG 9	Spills, Leaks, Investigation & Cleanup Cost Recovery Listing	California Regional Water Quality Control Boa	09/10/2007	09/11/2007	09/28/2007
OA	OLIO NEO 3	Opins, Leaks, investigation a oleanup cost recovery Listing	Camornia regional water Quanty Control Doa	03/10/2007	03/11/2001	03/20/2007
Sta	e and tribal registered storage tan	k lists				
CA	UST	Active UST Facilities	SWRCB	09/08/2020	09/08/2020	11/30/2020
CA	UST CLOSURE	Proposed Closure of Underground Storage Tank (UST) Cases	State Water Resources Control Board	09/03/2020	09/08/2020	12/03/2020
CA	MILITARY UST SITES	Military UST Sites (GEOTRACKER)	State Water Resources Control Board	09/08/2020	09/08/2020	11/30/2020
CA	UST MENDOCINO	Mendocino County UST Database	Department of Public Health	05/20/2020	05/20/2020	08/06/2020
CA	AST	Aboveground Petroleum Storage Tank Facilities	California Environmental Protection Agency	07/06/2016	07/12/2016	09/19/2016
US	INDIAN UST R4	Underground Storage Tanks on Indian Land	EPA Region 4	04/14/2020	05/26/2020	08/12/2020
US	INDIAN UST R5	Underground Storage Tanks on Indian Land	EPA Region 5	04/14/2020	05/20/2020	08/12/2020
US	INDIAN UST R10	Underground Storage Tanks on Indian Land	EPA Region 10	04/14/2020	05/20/2020	08/12/2020
US	INDIAN UST R9	Underground Storage Tanks on Indian Land	EPA Region 9	04/08/2020	05/20/2020	08/12/2020
US	INDIAN UST R6	Underground Storage Tanks on Indian Land	EPA Region 6	04/08/2020	05/20/2020	08/12/2020
US	INDIAN UST R7	Underground Storage Tanks on Indian Land	EPA Region 7	04/03/2020	05/20/2020	08/12/2020
US	INDIAN UST R1	Underground Storage Tanks on Indian Land	EPA, Region 1	04/29/2020	05/20/2020	08/12/2020
US	INDIAN UST R8	Underground Storage Tanks on Indian Land	EPA Region 8	04/14/2020	05/20/2020	08/13/2020
US	FEMA UST	Underground Storage Tank Listing	FEMA	07/21/2020	09/03/2020	11/25/2020

St	Acronym	Full Name	Government Agency	Gov Date	Arvl. Date	Active Date
Sta	te and tribal voluntary cleanup site	es				
US	INDIAN VCP R7	Voluntary Cleanup Priority Lisitng	EPA, Region 7	03/20/2008	04/22/2008	05/19/2008
US	INDIAN VCP R1	Voluntary Cleanup Priority Listing	EPA, Region 1	07/27/2015	09/29/2015	02/18/2016
CA	VCP	Voluntary Cleanup Program Properties	Department of Toxic Substances Control	07/27/2020	07/27/2020	10/08/2020
		, , , , , , , , , , , , , , , , , , , ,	•			
Sta	te and tribal Brownfields sites					
CA	BROWNFIELDS	Considered Brownfieds Sites Listing	State Water Resources Control Board	09/21/2020	09/22/2020	12/11/2020
Oth	er Records					
US	CONSENT	Superfund (CERCLA) Consent Decrees	Department of Justice, Consent Decree Library	06/30/2020	07/15/2020	07/21/2020
US	ROD	Records Of Decision	EPA	10/28/2020	11/05/2020	11/25/2020
US	LIENS 2	CERCLA Lien Information	Environmental Protection Agency	10/28/2020	11/05/2020	11/25/2020
CA	HIST CAL-SITES	Calsites Database	Department of Toxic Substance Control	08/08/2005	08/03/2006	08/24/2006
US	DEBRIS REGION 9	Torres Martinez Reservation Illegal Dump Site Locations	EPA, Region 9	01/12/2009	05/07/2009	09/21/2009
CA	SWRCY	Recycler Database	Department of Conservation	09/08/2020	09/08/2020	11/30/2020
CA	CA FID UST	Facility Inventory Database	California Environmental Protection Agency	10/31/1994	09/05/1995	09/29/1995
CA	HIST UST	Hazardous Substance Storage Container Database	State Water Resources Control Board	10/15/1990	01/25/1991	02/12/1991
CA	SAN FRANCISCO AST	Aboveground Storage Tank Site Listing	San Francisco County Department of Public Hea	08/03/2020	08/05/2020	10/22/2020
CA	SWEEPS UST	SWEEPS UST Listing	State Water Resources Control Board	06/01/1994	07/07/2005	08/11/2005
US	COAL ASH DOE	Steam-Electric Plant Operation Data	Department of Energy	12/31/2018	12/04/2019	01/15/2020
US	2020 COR ACTION	2020 Corrective Action Program List	Environmental Protection Agency	09/30/2017	05/08/2018	07/20/2018
US	LEAD SMELTER 2	Lead Smelter Sites	American Journal of Public Health	04/05/2001	10/27/2010	12/02/2010
US	LEAD SMELTER 1	Lead Smelter Sites	Environmental Protection Agency	10/28/2020	11/05/2020	11/25/2020
US	PCB TRANSFORMER	PCB Transformer Registration Database	Environmental Protection Agency	09/13/2019	11/06/2019	02/10/2020
US	COAL ASH EPA	Coal Combustion Residues Surface Impoundments List	Environmental Protection Agency	01/12/2017	03/05/2019	11/11/2019
US	US FIN ASSUR	Financial Assurance Information	Environmental Protection Agency	09/21/2020	09/22/2020	12/14/2020
US	SCRD DRYCLEANERS	State Coalition for Remediation of Drycleaners Listing	Environmental Protection Agency	01/01/2017	02/03/2017	04/07/2017
US	US AIRS (AFS)	Aerometric Information Retrieval System Facility Subsystem (	EPA	10/12/2016	10/26/2016	02/03/2017
US	US AIRS MINOR	Air Facility System Data	EPA	10/12/2016	10/26/2016	02/03/2017
US	EPA WATCH LIST	EPA WATCH LIST	Environmental Protection Agency	08/30/2013	03/21/2014	06/17/2014
US	FUSRAP	Formerly Utilized Sites Remedial Action Program	Department of Energy	08/08/2017	09/11/2018	09/14/2018
US	US HIST CDL	National Clandestine Laboratory Register	Drug Enforcement Administration	03/18/2020	03/19/2020	06/09/2020
US	Delisted NPL	National Priority List Deletions	EPA	10/28/2020	11/05/2020	11/25/2020
US	SEMS-ARCHIVE	Superfund Enterprise Management System Archive	EPA	10/28/2020	11/05/2020	11/25/2020
US	RCRA NonGen / NLR	RCRA - Non Generators / No Longer Regulated	Environmental Protection Agency	06/15/2020	06/22/2020	09/18/2020
US	HMIRS	Hazardous Materials Information Reporting System	U.S. Department of Transportation	09/20/2020	09/22/2020	12/14/2020
US	DOT OPS	Incident and Accident Data	Department of Transporation, Office of Pipeli	01/02/2020	01/28/2020	04/17/2020
US	US CDL	Clandestine Drug Labs	Drug Enforcement Administration	03/18/2020	03/19/2020	06/09/2020
US	US BROWNFIELDS	A Listing of Brownfields Sites	Environmental Protection Agency	09/14/2020	09/15/2020	12/10/2020
US	DOD	Department of Defense Sites	USGS	12/31/2005	11/10/2006	01/11/2007
US	FEDLAND	Federal and Indian Lands	U.S. Geological Survey	04/02/2018	04/11/2018	11/06/2019
US	FUDS	Formerly Used Defense Sites	U.S. Army Corps of Engineers	08/05/2020	08/13/2020	10/21/2020
US	UMTRA	Uranium Mill Tailings Sites	Department of Energy	08/30/2019	11/15/2019	01/28/2020
US	ODI	Open Dump Inventory	Environmental Protection Agency	06/30/1985	08/09/2004	09/17/2004
US	MINES VIOLATIONS	MSHA Violation Assessment Data	DOL, Mine Safety & Health Admi	09/10/2020	09/15/2020	11/20/2020
	US MINES	Mines Master Index File	Department of Labor, Mine Safety and Health A	08/04/2020		11/18/2020
55	OO MINITED	THIT OF THAT OF THAT A THE	Dopartment of Eabor, Millio Dalety and Floatill A	00/0-1/2020	30/20/2020	11/10/2020

US NIMINES 2	St	Acronym	Full Name	Government Agency	Gov Date	Arvl. Date	Active Date
SPRP	US	US MINES 2	Ferrous and Nonferrous Metal Mines Database Listing	USGS	05/06/2020	05/27/2020	08/13/2020
US   TRIS	US	US MINES 3	Active Mines & Mineral Plants Database Listing	USGS	04/14/2011	06/08/2011	09/13/2011
US   TRIS	US	PRP	Potentially Responsible Parties	EPA	04/27/2020	05/06/2020	06/09/2020
US   FISCA   Toxic Substances Control Act   EPA   EPA/Office of Prevention, Pesticides and Toxi   EPA/Office of Prevention	US	TRIS		EPA	12/31/2018	08/14/2020	11/04/2020
SFTTS NSP	US	TSCA		EPA			
SFTS INSP				EPA/Office of Prevention, Pesticides and Toxi			
US         HIST FTTS         FIFRATSCA Tracking System Administrative Case Listing         Environmental Protection Agency         10/19/2000         30/10/2007         4/10/2007           US         SRTS         Section 7 Tracking Systems         Emiropated Compliance Information System         EPA         10/19/2000         40/10/2007         11/18/2016         20/10/2017         11/18/2016         20/10/2017         11/18/2016         10/18/2010<		FTTS INSP		•			
ISS   ISS   FIFRATSCA Tracking System inspection & Enforcement Case Lis   Environmental Protection Agency   10/19/2006   00/10/2007   00/10/2007   US   SCIS   Integrated Compliance Information System   Environmental Protection Agency   11/18/2016   1				Environmental Protection Agency			
US         SSTS         Section 7 Tracking Systems         EPA         07/20/2020         07/21/2020         07/21/2020         07/21/2020         07/21/2020         08/20/2020         15/20/2020         08/20/2020 </td <td>US</td> <td>HIST FTTS INSP</td> <td></td> <td></td> <td></td> <td></td> <td></td>	US	HIST FTTS INSP					
IS   CICS							
SPADS   PCB Activity Database System   EPA   10/09/2019   0/11/2019   0/2012/02020   10/09/202							
US RADINFO   Radiation Information Database   Environmental Protection Agency   07/10/2019   07/10/2019   07/20/2019   0				<b>5</b> ,			
US   FINDS   Facility Index System*/Facility Registry System   Find		_					
US RAATS   RCRA Administrative Action Tracking System   EPA	US	RADINFO		· ,		07/01/2019	
US RAPE							
US   RMP							
US   PWS							
US   NDIAN RESERV			S .	<b>5</b> ,			
USGS							
INDIAN ODI		_	•				
US         HS OPEN DUMPS         Open Dumps on Indian Land         Department of Health & Human Serivces, Indian         04/01/2014         08/08/2014         01/29/2015           US         ABADDONED MINES         Abandoned Mines         Department of Interior         09/16/202         09/17/2020         02/10/2020           CA         CA BOND EXP, PLAN         Bond Expenditure Plan         Department of Interior         01/01/1989         07/27/1994         08/02/1994           CA         CDL         Clandestine Drug Labs         Department of Toxic Substances Control         06/30/2019         05/28/2020         08/12/2020           CA         CHMIRS         California Hazardous Waste & Substances Sites List         CFC (CIPE LEASANTON CUPA Facility Listing         CAL EPA/Office of Emergency Information         06/22/2020         06/22/2020         09/04/2020           CA         CUPA LIVERMORE-PLEASANTON CUPA Facility Listing         Deed Restriction Listing         DTSC and SWRCB         08/31/2002         08/31/2002         09/04/2020           CA         DEPD         Deed Restriction Listing         DTSC and SWRCB         08/31/2002         08/31/2002         08/31/2002         09/04/2002           CA         DEPAL IVERMORE-PLEASANTON COVERS         South Coast Air Quality Management District Drycleaner Listing         South Coast Air Quality Management District Drycleaner Listing		_					
US   BANDONED MINES   Abandoned Mines   Department of Interior   09/16/2020   09/17/2020   12/10/2020   CA   BOND EXP. PLAN   Bond Expenditure Plan   Department of Toxic Substances Control   06/30/2019   05/28/2020   08/12/2							
CA         CA BOND EXP. PLAN         Bond Expenditure Plan         Department of Health Services         01/01/1989         07/27/1994         08/02/1994           CA         CDL         Clandestine Drug Labs         Department of Toxic Substances Control         06/30/200         08/12/2020         08/12/2020         08/12/2020         08/12/2020         07/21/2020         06/30/2020         07/21/2020         10/07/2020         10/07/2020         06/30/2020         07/21/2020         06/30/2020         07/21/2020         10/07/2020         06/30/2020         07/21/2020         06/30/2020         07/21/2020         06/30/2020         07/21/2020         06/30/2020         07/21/2020         06/30/2020         07/21/2020         09/04/2020         08/21/2020         09/04/2020         08/21/2020         09/04/2020         08/31/2020         09/04/2020         09/04/2020         08/31/2020         09/31/2020	US		·				
CA         CDL         Clandestine Drug Labs         Department of Toxic Substances Control         06/30/2019         05/28/2020         08/12/2020           CA         CHMIRS         California Hazardous Material Incident Report System         Office of Emergency Services         06/30/2020         06/22/2020         06/22/2020         06/22/2020         06/42/2020         06/30/2020         06/22/2020         06/30/2020         06/30/2020         06/30/2020         06/30/2020         06/30/2020         06/30/2020         06/30/2020         06/30/2020         06/30/2020         06/30/2020         06/30/2020         06/30/2020         06/30/2020         06/30/2020         06/30/2020         06/21/2020         06/40/2020         06/21/2020         06/40/2020         06/21/2020         06/40/2020         06/21/2020				·			
CA         CHMIRS         California Hazardous Material Incident Report System         Office of Emergency Services         06/30/2020         07/21/2020         10/07/2020           CA         CORTESE         "Cortese" Hazardous Waste & Substances Sites List         CAL EPA/Office of Emergency Information         06/22/2020         06/22/2020         09/04/2020           CA         CUPA LIVERMORE-PLEASANTON CUPA Facility Listing         Livermore-Pleasanton Fire Department         05/01/2019         07/17/2019           CA         DEED         Deed Restriction Listing         DTSC and SWRCB         08/31/2020         08/31/2020         08/31/2020         08/31/2020         09/04/2020           CA         DRYCLEAN SOUTH COAST         South Coast Air Quality Management District Drycleaner List         South Coast Air Quality Management District         08/06/2020         08/31/2020         09/04/2020           CA         DRYCLEAN SOUTH COAST         Cleaner Facilities         South Coast Air Quality Management District         08/06/2020         08/28/2020         09/04/2020           CA         DRYCLEAN AVAQMD         Antelope Valley Air Quality Management District Drycleaner L         Antelope Valley Air Quality Management District Drycleaner L <td< td=""><td></td><td></td><td>•</td><td></td><td></td><td></td><td></td></td<>			•				
CA CORTESE "Cortese" Hazardous Waste & Substance's Site's List CAL EPA/Office of Émergency Information 06/22/2020 06/22/2020 09/04/2020 CA CUPA LIVERMORE-PLEASANTON CUPA Facility Listing DTSC and SWRCB 08/31/2020 08/31/2		CHMIRS	· · · · · · · · · · · · · · · · · · ·	·			
CA CUPA LIVERMORE-PLEASANTON CUPA Facility Listing  A DEED  Deed Restriction Listing  DTSC and SWRCB  OR/SULEAN SOUTH COAST  DEVCLEAN SOUTH COAST  South Coast Air Quality Management District  Department of Toxic Substance Control  OR/SURCE  Antelope Valley Air Quality Management District  CA ENF  Enfissions Inventory Data  CA ENF  Enforcement Action Listing  CA Financial Assurance 1  Financial Assurance 1  Financial Assurance 2  Financial Assurance 2  Financial Assurance 1  Financial Assurance Information Listing  CA HAULERS  CHAZNET  CA HAZNET  Facility and Manifest Data  CA HAZNET  Facility and Manifest Data  CA HWP  EnviroStor Permitted Facilities Listing  CA HWT  Registered Hazardous Waste Transporter Database  CA HWT  Registered Hazardous Waste Transporter Database  CA LIENS  Livermore-Pleasanton Fire Department  DTSC and SWRCB  OR/SURCE  South Coast Air Quality Management District  OR/SURCE  OR/OR/SURCE			· · ·				
CA DEED Deed Restriction Listing DTSC and SWRCB 08/31/2020 08/31/2		CUPA LIVERMORE-PLEASANTON					
CA DRYCLEAN SOUTH COAST Cleaner Facilities CA DRYCLEAN AVAQMD Antelope Valley Air Quality Management District Drycleaner L Emissions Inventory Data CA EMI California Air Resources Board California Air Resources Board California Air Resources Board California Air Resources Board CA Financial Assurance 1 Financial Assurance Information Listing CA Financial Assurance 2 CA Financial Assurance 2 CA HAULERS CA Registered Waste Tier Haulers Listing California Integrated Waste Management Board CA HAZNET Facility and Manifest Data CA HWT Registered Hazardous Waste & Substance Site List CA HWT Registered Hazardous Waste Transporter Database CA HWT Registered Hazardous Waste Transporter Database CA LIENS CA LIENS CA LIENS CA MICS Military Cleanup Sites Listing (GEOTRACKER) Mines Site Location Listing Department of Conservation O9/08/2020 09/08/2020 08/21/2020 08/21/2020 09/08/2020			· ·	·			
CA DRYCLEAN AVAQMD Antelope Valley Air Quality Management District Drycleaner L Antelope Valley Air Quality Management District Drycleaner L Antelope Valley Air Quality Management Distri Antelope Valley Air Quality Management Distri  Brissions Inventory Data California Air Resources Board California Air Resources Control California Air Resources Control California Air Resources Control California Air Resources Control California Integrated Waste Management Board California Integrated Waste Management California California Integrated Waste Management Distr	CA	DRYCLEAN SOUTH COAST	· · · · · · · · · · · · · · · · · · ·				
CA DRYCLEAN AVAQMD Antelope Valley Air Quality Management District Drycleaner L Emissions Inventory Data California Air Resources Board California Air Resources Control Board CA ENF Enforcement Action Listing CA Financial Assurance 1 Financial Assurance Information Listing CA Financial Assurance 2 CA Financial Assurance 2 CA Financial Assurance 2 CA HAULERS CA HAURER CA HAULERS CA HAURER CA HAULERS CA HAURER CA	CA	DRYCLEANERS	· · · · · · · · · · · · · · · · · · ·		08/06/2020	08/28/2020	11/17/2020
CA EMI Emissions Inventory Data California Air Resources Board 12/31/2018 06/16/2020 08/28/2020 CA ENF Enforcement Action Listing State Water Resoruces Control Board 07/20/2020 07/21/2020 10/07/2020 CA Financial Assurance 1 Financial Assurance Information Listing Department of Toxic Substances Control 07/13/2020 07/16/2020 09/29/2020 CA Financial Assurance 2 Financial Assurance Information Listing California Integrated Waste Management Board 08/05/2020 08/05/2020 08/29/2020 CA HAULERS Registered Waste Tire Haulers Listing Integrated Waste Management Board 05/28/2020 05/29/2020 07/02/2020 CA HAZNET Facility and Manifest Data California Environmental Protection Agency 12/31/2019 04/15/2020 07/02/2020 CA HIST CORTESE Hazardous Waste & Substance Site List Department of Toxic Substances Control 04/01/2001 01/22/2009 04/08/2009 CA HWP EnviroStor Permitted Facilities Listing Department of Toxic Substances Control 08/17/2020 08/17/2020 08/17/2020 CA HUT Registered Hazardous Waste Transporter Database Department of Toxic Substances Control 08/17/2020 08/17/2020 09/17/2020 CA LDS Land Disposal Sites Listing (GEOTRACKER) State Water Quality Control Board 09/08/2020 09/08/2020 11/30/2020 CA MINES Mines Site Location Listing Department of Conservation 09/08/2020 09/08/2020 11/30/2020 CA MINES Mines Site Location Listing Department of Conservation 09/08/2020 09/08/2020 11/30/2020 CA MINES Mines Site Location Listing Department of Conservation 09/08/2020 09/08/2020 11/30/2020 CA MINES Mines Site Location Listing Department of Conservation 09/08/2020 09/08/2020 11/30/2020 CA MINES	CA	DRYCLEAN AVAQMD	Antelope Valley Air Quality Management District Drycleaner L		08/25/2020	08/26/2020	11/13/2020
CA ENF Enforcement Action Listing State Water Resoruces Control Board 07/20/2020 07/21/2020 10/07/2020 09/29/2020 CA Financial Assurance 1 Financial Assurance Information Listing Department of Toxic Substances Control 07/13/2020 07/16/2020 09/29/2020 CA Financial Assurance 2 Financial Assurance Information Listing California Integrated Waste Management Board 08/05/2020 08/05/2020 08/05/2020 CA HAULERS Registered Waste Tire Haulers Listing Integrated Waste Management Board 05/28/2020 05/29/2020 08/12/2020 CA HAZNET Facility and Manifest Data California Environmental Protection Agency 12/31/2019 04/15/2020 08/12/2020 CA HIST CORTESE Hazardous Waste & Substance Site List Department of Toxic Substances Control 04/01/2001 01/22/2009 04/08/2009 CA HWP EnviroStor Permitted Facilities Listing Department of Toxic Substances Control 08/17/2020 08/17/2020 CA HWT Registered Hazardous Waste Transporter Database Department of Toxic Substances Control 08/17/2020 08/17/2020 CA ICE ICE Department of Toxic Substances Control 08/17/2020 08/17/2020 CA LIENS Land Disposal Sites Listing (GEOTRACKER) State Water Quality Control Board 09/08/2020 09/08/2020 11/30/2020 CA MINES Mines Site Location Listing Department of Conservation 09/08/2020 09/08/2020 11/30/2020 CA MINES Mines Site Location Listing Department of Conservation 09/08/2020 09/08/2020 11/30/2020 CA MINES Mines Site Location Listing Department of Conservation 09/08/2020 09/08/2020 11/30/2020 CA MINES							
CA Financial Assurance 2 Financial Assurance Information Listing California Integrated Waste Management Board 05/2020 08/05/2020 05/29/2020 05/	CA	ENF	•		07/20/2020	07/21/2020	10/07/2020
CA HAULERS Registered Waste Tire Haulers Listing Integrated Waste Management Board 05/28/2020 05/29/2020 08/12/2020 CA HAZNET Facility and Manifest Data California Environmental Protection Agency 12/31/2019 04/15/2020 07/02/2020 CA HIST CORTESE Hazardous Waste & Substance Site List Department of Toxic Substances Control 04/01/2001 01/22/2009 04/08/2009 CA HWP EnviroStor Permitted Facilities Listing Department of Toxic Substances Control 08/17/2020 08/17/2020 08/17/2020 08/17/2020 08/17/2020 08/17/2020 08/17/2020 08/17/2020 08/17/2020 08/17/2020 08/17/2020 09/17/2020	CA	Financial Assurance 1	•	Department of Toxic Substances Control	07/13/2020	07/16/2020	09/29/2020
CA HAULERS Registered Waste Tire Haulers Listing Integrated Waste Management Board 05/28/2020 05/29/2020 08/12/2020 CA HAZNET Facility and Manifest Data California Environmental Protection Agency 12/31/2019 04/15/2020 07/02/2020 CA HIST CORTESE Hazardous Waste & Substance Site List Department of Toxic Substances Control 04/01/2001 01/22/2009 04/08/2009 CA HWP EnviroStor Permitted Facilities Listing Department of Toxic Substances Control 08/17/2020 08/17/2020 08/17/2020 08/17/2020 08/17/2020 08/17/2020 08/17/2020 08/17/2020 08/17/2020 08/17/2020 08/17/2020 09/17/2020	CA	Financial Assurance 2	Financial Assurance Information Listing	California Integrated Waste Management Board	08/05/2020	08/05/2020	10/23/2020
CA HAZNET Facility and Manifest Data California Environmental Protection Agency 12/31/2019 04/15/2020 07/02/2020 CA HIST CORTESE Hazardous Waste & Substance Site List Department of Toxic Substances Control 04/01/2001 01/22/2009 04/08/2009 CA HWP EnviroStor Permitted Facilities Listing Department of Toxic Substances Control 08/17/2020 08/17/2020 08/17/2020 08/17/2020 08/17/2020 08/17/2020 08/17/2020 09/17	CA	HAULERS	Registered Waste Tire Haulers Listing		05/28/2020	05/29/2020	08/12/2020
CA         HIST CORTESE         Hazardous Waste & Substance Site List         Department of Toxic Substances Control         04/01/2001         01/22/2009         04/08/2009           CA         HWP         EnviroStor Permitted Facilities Listing         Department of Toxic Substances Control         08/17/2020         08/17/2020         01/05/2020         01/05/2020         01/05/2020         01/05/2020         01/05/2020         01/05/2020         01/05/2020         09/07/2020         09/07/2020         09/17/202	CA	HAZNET	•				
CA         HWP         EnviroStor Permitted Facilities Listing         Department of Toxic Substances Control         08/17/2020         08/17/2020         08/17/2020         11/05/2020           CA         HWT         Registered Hazardous Waste Transporter Database         Department of Toxic Substances Control         07/06/2020         07/07/2020         09/17/2020           CA         ICE         ICE         Department of Toxic Substances Control         08/17/2020         08/17/2020         11/05/2020           CA         LDS         Land Disposal Sites Listing (GEOTRACKER)         State Water Qualility Control Board         09/08/2020         09/08/2020         11/30/2020           CA         LIENS         Environmental Liens Listing         Department of Toxic Substances Control         08/26/2020         08/28/2020         11/17/2020           CA         MCS         Military Cleanup Sites Listing (GEOTRACKER)         State Water Resources Control Board         09/08/2020         09/08/2020         11/30/2020           CA         MINES         Mines Site Location Listing         Department of Conservation         09/08/2020         09/08/2020         11/30/2020	CA	HIST CORTESE	•		04/01/2001	01/22/2009	04/08/2009
CA         ICE         Department of Toxic Subsances Control         08/17/2020         08/17/2020         11/05/2020           CA         LDS         Land Disposal Sites Listing (GEOTRACKER)         State Water Quality Control Board         09/08/2020         09/08/2020         11/30/2020           CA         LIENS         Environmental Liens Listing         Department of Toxic Substances Control         08/26/2020         08/28/2020         11/17/2020           CA         MCS         Military Cleanup Sites Listing (GEOTRACKER)         State Water Resources Control Board         09/08/2020         09/08/2020         11/30/2020           CA         MINES         Mines Site Location Listing         Department of Conservation         09/08/2020         09/08/2020         11/30/2020	CA	HWP		·	08/17/2020		
CA         ICE         Department of Toxic Subsances Control         08/17/2020         08/17/2020         11/05/2020           CA         LDS         Land Disposal Sites Listing (GEOTRACKER)         State Water Quality Control Board         09/08/2020         09/08/2020         11/30/2020           CA         LIENS         Environmental Liens Listing         Department of Toxic Substances Control         08/26/2020         08/28/2020         11/17/2020           CA         MCS         Military Cleanup Sites Listing (GEOTRACKER)         State Water Resources Control Board         09/08/2020         09/08/2020         11/30/2020           CA         MINES         Mines Site Location Listing         Department of Conservation         09/08/2020         09/08/2020         11/30/2020	CA	HWT	<u> </u>	•			
CA         LDS         Land Disposal Sites Listing (GEOTRACKER)         State Water Quality Control Board         09/08/2020         09/08/2020         11/30/2020           CA         LIENS         Environmental Liens Listing         Department of Toxic Substances Control         08/26/2020         08/28/2020         11/17/2020           CA         MCS         Military Cleanup Sites Listing (GEOTRACKER)         State Water Resources Control Board         09/08/2020         09/08/2020         11/30/2020           CA         MINES         Mines Site Location Listing         Department of Conservation         09/08/2020         09/08/2020         11/30/2020	CA	ICE	·	·	08/17/2020	08/17/2020	11/05/2020
CA         LIENS         Environmental Liens Listing         Department of Toxic Substances Control         08/26/2020         08/28/2020         11/17/2020           CA         MCS         Military Cleanup Sites Listing (GEOTRACKER)         State Water Resources Control Board         09/08/2020         09/08/2020         11/30/2020           CA         MINES         Mines Site Location Listing         Department of Conservation         09/08/2020         09/08/2020         11/30/2020	CA	LDS	Land Disposal Sites Listing (GEOTRACKER)				
CA MCS Military Cleanup Sites Listing (GEOTRACKER) State Water Resources Control Board 09/08/2020 09/08/2020 11/30/2020 CA MINES Mines Site Location Listing Department of Conservation 09/08/2020 09/08/2020 11/30/2020							
CA MINES Mines Site Location Listing Department of Conservation 09/08/2020 09/08/2020 11/30/2020				·			
			• • • • • • • • • • • • • • • • • • • •				
CA MWMP Medical Waste Management Program Listing Department of Public Health 08/31/2020 08/31/2020 11/20/2020	CA	MWMP		·	08/31/2020		11/20/2020

St	Acronym	Full Name	Government Agency	Gov Date	Arvl. Date	Active Date
CA	NPDES	NPDES Permits Listing	State Water Resources Control Board	08/10/2020	08/10/2020	10/29/2020
CA	PEST LIC	Pesticide Regulation Licenses Listing	Department of Pesticide Regulation	08/31/2020	08/31/2020	11/20/2020
CA	PROC	Certified Processors Database	Department of Conservation	09/08/2020	09/08/2020	12/01/2020
CA	NOTIFY 65	Proposition 65 Records	State Water Resources Control Board	12/07/2020	12/09/2020	12/10/2020
CA	SCH	School Property Evaluation Program	Department of Toxic Substances Control	07/27/2020	07/27/2020	10/08/2020
CA	SPILLS 90	SPILLS90 data from FirstSearch	FirstSearch	06/06/2012	01/03/2013	02/22/2013
CA	TOXIC PITS	Toxic Pits Cleanup Act Sites	State Water Resources Control Board	07/01/1995	08/30/1995	09/26/1995
CA	UIC	UIC Listing	Deaprtment of Conservation	09/08/2020	09/08/2020	12/01/2020
CA	WASTEWATER PITS	Oil Wastewater Pits Listing	RWQCB, Central Valley Region	11/19/2019	01/07/2020	03/09/2020
CA	WDS	Waste Discharge System	State Water Resources Control Board	06/19/2007	06/20/2007	06/29/2007
CA	WIP	Well Investigation Program Case List	Los Angeles Water Quality Control Board	07/03/2009	07/21/2009	08/03/2009
CA	WMUDS/SWAT	Waste Management Unit Database	State Water Resources Control Board	04/01/2000	04/10/2000	05/10/2000
CA	CERS	CalEPA Regulated Site Portal Data	California Environmental Protection Agency	07/20/2020	07/21/2020	10/07/2020
US	DOCKET HWC	Hazardous Waste Compliance Docket Listing	Environmental Protection Agency	05/31/2018	07/26/2018	10/05/2018
CA	HWTS	Hazardous Waste Tracking System	Department of Toxic Substances Control	10/13/2020	10/14/2020	11/03/2020
CA	PROJECT	Project Sites (GEOTRACKER)	State Water Resources Control Board	09/08/2020	09/08/2020	11/30/2020
CA	SAMPLING POINT	Sampling Point ? Public Sites (GEOTRACKER)	State Water Resources Control Board	09/08/2020	09/08/2020	11/30/2020
CA	MILITARY PRIV SITES	Military Privatized Sites (GEOTRACKER)	State Water Resources Control Board	09/08/2020	09/08/2020	11/30/2020
CA	NON-CASE INFO	Non-Case Information Sites (GEOTRACKER)	State Water Resources Control Board	09/08/2020	09/08/2020	11/30/2020
CA	OTHER OIL GAS	Other Oil & Gas Projects Sites (GEOTRACKER)	State Water Resources Control Board	09/08/2020	09/08/2020	11/30/2020
CA	PROD WATER PONDS	Produced Water Ponds Sites (GEOTRACKER)	State Water Resources Control Board	09/08/2020	09/08/2020	11/30/2020
CA	UIC GEO	Underground Injection Control Sites (GEOTRACKER)	State Water Resource Control Board	09/08/2020	09/08/2020	11/30/2020
CA	WELL STIM PROJ	Well Stimulation Project (GEOTRACKER)	State Water Resources Control Board	09/08/2020	09/08/2020	11/30/2020
US	ECHO	Enforcement & Compliance History Information	Environmental Protection Agency	06/27/2020	07/02/2020	09/28/2020
CA	PFAS	PFAS Contamination Site Location Listing	State Water Resources Control Board	09/08/2020	09/08/2020	12/01/2020
US	FUELS PROGRAM	EPA Fuels Program Registered Listing	EPA	08/17/2020	08/17/2020	10/21/2020
CA	CERS HAZ WASTE	CERS HAZ WASTE	CalEPA	07/20/2020	07/21/2020	10/07/2020
CA	CIWQS	California Integrated Water Quality System	State Water Resources Control Board	08/31/2020	08/31/2020	11/20/2020
CA	CERS TANKS	California Environmental Reporting System (CERS) Tanks	California Environmental Protection Agency	07/20/2020	07/21/2020	10/07/2020
CA	WDR	Waste Discharge Requirements Listing	State Water Resources Control Board	09/08/2020	09/08/2020	12/01/2020
US	UXO	Unexploded Ordnance Sites	Department of Defense	12/31/2018	07/02/2020	09/17/2020
US	MINES MRDS	Mineral Resources Data System	USGS	04/06/2018	10/21/2019	10/24/2019
	TORICAL USE RECORDS		500 4			
US	EDR MGP	EDR Proprietary Manufactured Gas Plants	EDR, Inc.			
US	EDR Hist Auto	EDR Exclusive Historical Auto Stations	EDR, Inc.			
US	EDR Hist Cleaner	EDR Exclusive Historical Cleaners	EDR, Inc.		0=101100:-	
CA	RGA LF	Recovered Government Archive Solid Waste Facilities List	Department of Resources Recycling and Recover		07/01/2013	01/13/2014
CA	RGA LUST	Recovered Government Archive Leaking Underground Storage Tan	State Water Resources Control Board		07/01/2013	12/30/2013

St	Acronym	Full Name	Government Agency	Gov Date	Arvl. Date	Active Date
COL	JNTY RECORDS					
	CS ALAMEDA	Contaminated Sites	Alameda County Environmental Health Services	01/09/2019	01/11/2019	03/05/2019
CA	UST ALAMEDA	Underground Tanks	Alameda County Environmental Health Services	06/30/2020	07/01/2020	07/17/2020
CA	CUPA AMADOR	CUPA Facility List	Amador County Environmental Health	05/18/2020	05/19/2020	06/01/2020
CA	CUPA BUTTE	CUPA Facility Listing	Public Health Department	04/21/2017	04/25/2017	08/09/2017
CA	CUPA CALVERAS	CUPA Facility Listing	Calveras County Environmental Health	06/17/2020	06/18/2020	09/02/2020
CA	CUPA COLUSA	CUPA Facility List	Health & Human Services	04/06/2020	04/23/2020	07/10/2020
CA	SL CONTRA COSTA	Site List	Contra Costa Health Services Department	07/16/2020	07/22/2020	10/08/2020
CA	CUPA DEL NORTE	CUPA Facility List	Del Norte County Environmental Health Divisio	06/08/2020	08/13/2020	10/22/2020
CA	CUPA EL DORADO	CUPA Facility List	El Dorado County Environmental Management Dep	08/13/2020	08/13/2020	10/22/2020
CA	CUPA FRESNO	CUPA Resources List	Dept. of Community Health	06/30/2020	07/01/2020	09/17/2020
CA	CUPA GLENN	CUPA Facility List	Glenn County Air Pollution Control District	01/22/2018	01/24/2018	03/14/2018
CA	CUPA HUMBOLDT	CUPA Facility List	Humboldt County Environmental Health	08/13/2020	08/17/2020	11/05/2020
CA	CUPA IMPERIAL	CUPA Facility List	San Diego Border Field Office	07/14/2020	07/16/2020	09/29/2020
-	CUPA INYO	CUPA Facility List	Inyo County Environmental Health Services	04/02/2018	04/03/2018	06/14/2018
CA	CUPA KERN	CUPA Facility List	Kern County Public Health	07/28/2020	07/30/2020	10/13/2020
-		Underground Storage Tank Sites & Tank Listing	Kern County Environment Health Services Depar	07/28/2020	07/30/2020	10/14/2020
CA	CUPA KINGS	CUPA Facility List	Kings County Department of Public Health	05/11/2020	05/12/2020	07/27/2020
	CUPA LAKE	CUPA Facility List	Lake County Environmental Health	08/13/2020	08/13/2020	10/23/2020
CA	CUPA LASSEN	CUPA Facility List	Lassen County Environmental Health	07/31/2020	08/21/2020	11/09/2020
CA	AOCONCERN	Key Areas of Concerns in Los Angeles County	Labour South, Environmental Floatin	03/30/2009	03/31/2009	10/23/2009
CA	HMS LOS ANGELES	HMS: Street Number List	Department of Public Works	07/06/2020	07/10/2020	09/28/2020
-	LF LOS ANGELES	List of Solid Waste Facilities	La County Department of Public Works	07/13/2020	07/13/2020	09/29/2020
CA	LF LOS ANGELES CITY	City of Los Angeles Landfills	Engineering & Construction Division	12/31/2019	08/17/2020	11/05/2020
CA	LOS ANGELES AST	Active & Inactive AST Inventory	Los Angeles Fire Department	06/01/2019	06/25/2019	08/22/2019
CA	LOS ANGELES CO LF METHANE	•	Los Angeles County Department of Public Works	04/30/2012	04/17/2019	05/29/2019
CA	LOS ANGELES HM	Active & Inactive Hazardous Materials Inventory	Los Angeles Fire Department	06/01/2019	06/25/2019	08/22/2019
CA	LOS ANGELES UST	Active & Inactive UST Inventory	Los Angeles Fire Department	06/01/2019	06/25/2019	08/22/2019
CA	SITE MIT LOS ANGELES	Site Mitigation List	Community Health Services	03/25/2020	04/14/2020	07/01/2020
CA	UST EL SEGUNDO	City of El Segundo Underground Storage Tank	City of El Segundo Fire Department	01/21/2017	04/19/2017	05/10/2017
CA	UST LONG BEACH	City of Long Beach Underground Storage Tank	City of Long Beach Fire Department	04/22/2019	04/23/2019	06/27/2019
CA	UST TORRANCE	City of Torrance Underground Storage Tank	City of Torrance Fire Department	06/27/2019	07/30/2019	10/02/2019
CA	CUPA MADERA	CUPA Facility List	Madera County Environmental Health	08/10/2020	08/12/2020	10/23/2020
CA	UST MARIN	Underground Storage Tank Sites	Public Works Department Waste Management	09/26/2018	10/04/2018	11/02/2018
CA	CUPA MERCED	CUPA Facility List	Merced County Environmental Health	07/28/2020	07/30/2020	07/31/2020
CA	CUPA MONO	CUPA Facility List	Mono County Health Department	08/20/2020	08/24/2020	11/09/2020
CA	CUPA MONTEREY	CUPA Facility Listing	Monterey County Health Department	07/13/2020	07/15/2020	07/31/2020
CA	LUST NAPA	Sites With Reported Contamination	Napa County Department of Environmental Manag	01/09/2017	01/11/2017	03/02/2017
CA	UST NAPA	Closed and Operating Underground Storage Tank Sites	Napa County Department of Environmental Manag	09/05/2019	09/09/2019	10/31/2019
CA	CUPA NEVADA	CUPA Facility List	Community Development Agency	07/29/2020	07/30/2020	10/13/2020
CA	IND_SITE ORANGE	List of Industrial Site Cleanups	Health Care Agency	06/10/2020	08/03/2020	10/19/2020
-	LUST ORANGE	List of Underground Storage Tank Cleanups	Health Care Agency	07/02/2020	08/05/2020	10/23/2020
CA	UST ORANGE	List of Underground Storage Tank Facilities	Health Care Agency	07/01/2020	08/03/2020	10/19/2020
CA	MS PLACER	Master List of Facilities	Placer County Health and Human Services	11/24/2020	11/24/2020	11/25/2020
CA	CUPA PLUMAS	CUPA Facility List	Plumas County Environmental Health	03/31/2019	04/23/2019	06/26/2019
CA	LUST RIVERSIDE	Listing of Underground Tank Cleanup Sites	Department of Environmental Health	10/06/2020	10/07/2020	11/03/2020
		· ·				

St	Acronym	Full Name	Government Agency	Gov Date	Arvl. Date	Active Date
CA	UST RIVERSIDE	Underground Storage Tank Tank List	Department of Environmental Health	10/06/2020	10/07/2020	11/03/2020
CA	CS SACRAMENTO	Toxic Site Clean-Up List	Sacramento County Environmental Management	02/18/2020	03/31/2020	06/15/2020
CA	ML SACRAMENTO	Master Hazardous Materials Facility List	Sacramento County Environmental Management	02/24/2020	03/31/2020	06/17/2020
CA	CUPA SAN BENITO	CUPA Facility List	San Benito County Environmental Health	08/04/2020	08/05/2020	10/22/2020
CA	PERMITS SAN BERNARDINO	Hazardous Material Permits	San Bernardino County Fire Department Hazardo	08/04/2020	08/05/2020	10/26/2020
CA	HMMD SAN DIEGO	Hazardous Materials Management Division Database	Hazardous Materials Management Division	08/31/2020	08/31/2020	11/23/2020
CA	LF SAN DIEGO	Solid Waste Facilities	Department of Health Services	04/18/2018	04/24/2018	06/19/2018
CA	SAN DIEGO CO LOP	Local Oversight Program Listing	Department of Environmental Health	07/14/2020	07/16/2020	09/29/2020
CA	SAN DIEGO CO SAM	Environmental Case Listing	San Diego County Department of Environmental	03/23/2010	06/15/2010	07/09/2010
CA	CUPA SAN FRANCISCO CO	CUPA Facility Listing	San Francisco County Department of Environmen	08/03/2020	08/05/2020	10/22/2020
CA	LUST SAN FRANCISCO	Local Oversite Facilities	Department Of Public Health San Francisco Cou	09/19/2008	09/19/2008	09/29/2008
CA	UST SAN FRANCISCO	Underground Storage Tank Information	Department of Public Health	08/03/2020	08/05/2020	10/26/2020
CA	UST SAN JOAQUIN	San Joaquin Co. UST	Environmental Health Department	06/22/2018	06/26/2018	07/11/2018
CA	CUPA SAN LUIS OBISPO	CUPA Facility List	San Luis Obispo County Public Health Departme	07/27/2020	08/12/2020	10/26/2020
CA	BI SAN MATEO	Business Inventory	San Mateo County Environmental Health Service	02/20/2020	02/20/2020	04/24/2020
CA	LUST SAN MATEO	Fuel Leak List	San Mateo County Environmental Health Service	03/29/2019	03/29/2019	05/29/2019
CA	CUPA SANTA BARBARA	CUPA Facility Listing	Santa Barbara County Public Health Department	09/08/2011	09/09/2011	10/07/2011
CA	CUPA SANTA CLARA	Cupa Facility List	Department of Environmental Health	08/20/2020	08/20/2020	11/09/2020
CA	HIST LUST SANTA CLARA	HIST LUST - Fuel Leak Site Activity Report	Santa Clara Valley Water District	03/29/2005	03/30/2005	04/21/2005
CA	LUST SANTA CLARA	LOP Listing	Department of Environmental Health	03/03/2014	03/05/2014	03/18/2014
CA	SAN JOSE HAZMAT	Hazardous Material Facilities	City of San Jose Fire Department	07/30/2020	07/31/2020	10/16/2020
CA	CUPA SANTA CRUZ	CUPA Facility List	Santa Cruz County Environmental Health	01/21/2017	02/22/2017	05/23/2017
CA	CUPA SHASTA	CUPA Facility List	Shasta County Department of Resource Manageme	06/15/2017	06/19/2017	08/09/2017
CA	LUST SOLANO	Leaking Underground Storage Tanks	Solano County Department of Environmental Man	06/04/2019	06/06/2019	08/13/2019
CA	UST SOLANO	Underground Storage Tanks	Solano County Department of Environmental Man	08/25/2020	08/26/2020	09/16/2020
CA	CUPA SONOMA	Cupa Facility List	County of Sonoma Fire & Emergency Services De	07/07/2020	07/08/2020	09/25/2020
CA	LUST SONOMA	Leaking Underground Storage Tank Sites	Department of Health Services	09/18/2020	09/22/2020	12/14/2020
CA	CUPA STANISLAUS	CUPA Facility List	Stanislaus County Department of Ennvironmenta	02/04/2020	02/05/2020	04/15/2020
CA	UST SUTTER	Underground Storage Tanks	Sutter County Environmental Health Services	08/25/2020	08/26/2020	11/17/2020
CA	CUPA TEHAMA	CUPA Facility List	Tehama County Department of Environmental Hea	08/11/2020	08/12/2020	10/26/2020
CA	CUPA TRINITY	CUPA Facility List	Department of Toxic Substances Control	07/14/2020	07/16/2020	09/29/2020
CA	CUPA TULARE	CUPA Facility List	Tulare County Environmental Health Services D	08/06/2020	08/06/2020	10/26/2020
CA	CUPA TUOLUMNE	CUPA Facility List	Divison of Environmental Health	04/23/2018	04/25/2018	06/25/2018
CA	BWT VENTURA	Business Plan, Hazardous Waste Producers, and Operating Unde	Ventura County Environmental Health Division	07/10/2020	07/22/2020	10/08/2020
	LF VENTURA	Inventory of Illegal Abandoned and Inactive Sites	Environmental Health Division	12/01/2011	12/01/2011	01/19/2012
CA	LUST VENTURA	Listing of Underground Tank Cleanup Sites	Environmental Health Division	05/29/2008	06/24/2008	07/31/2008
CA	MED WASTE VENTURA	Medical Waste Program List	Ventura County Resource Management Agency	07/10/2020	07/22/2020	10/07/2020
CA	UST VENTURA	Underground Tank Closed Sites List	Environmental Health Division	08/26/2020	09/08/2020	12/01/2020
CA	UST YOLO	Underground Storage Tank Comprehensive Facility Report	Yolo County Department of Health	06/23/2020	06/29/2020	09/15/2020
CA	CUPA YUBA	CUPA Facility List	Yuba County Environmental Health Department	08/06/2020	08/07/2020	10/26/2020

St Acronym Full Name Government Agency Gov Date Arvl. Date Active Date

#### STREET AND ADDRESS INFORMATION

© 2015 TomTom North America, Inc. All rights reserved. This material is proprietary and the subject of copyright protection and other intellectual property rights owned by or licensed to Tele Atlas North America, Inc. The use of this material is subject to the terms of a license agreement. You will be held liable for any unauthorized copying or disclosure of this material.

### **APPENDIX E**

#### **ENVIRONMENTAL DATABASE REPORT**



### APN 479-140-022

Corttonwood Avenue/Perris Boulevard Moreno Valley, CA 92553

Inquiry Number: 6305822.2s

December 17, 2020

# The EDR Radius Map™ Report with GeoCheck®



6 Armstrong Road, 4th floor Shelton, CT 06484 Toll Free: 800.352.0050 www.edrnet.com

### **TABLE OF CONTENTS**

SECTION	PAGE
Executive Summary	ES1
Overview Map.	<b>2</b>
Detail Map.	3
Map Findings Summary.	4
Map Findings.	9
Orphan Summary.	117
Government Records Searched/Data Currency Tracking.	GR-1
GEOCHECK ADDENDUM	
Physical Setting Source Addendum	<b>A-1</b>
Physical Setting Source Summary	A-2
Physical Setting SSURGO Soil Map.	A-5
Physical Setting Source Map.	A-15
Physical Setting Source Map Findings	A-17
Physical Setting Source Records Searched	PSGR-1

**Thank you for your business.**Please contact EDR at 1-800-352-0050 with any questions or comments.

### **Disclaimer - Copyright and Trademark Notice**

This Report contains certain information obtained from a variety of public and other sources reasonably available to Environmental Data Resources, Inc. It cannot be concluded from this Report that coverage information for the target and surrounding properties does not exist from other sources. NO WARRANTY EXPRESSED OR IMPLIED, IS MADE WHATSOEVER IN CONNECTION WITH THIS REPORT. ENVIRONMENTAL DATA RESOURCES, INC. SPECIFICALLY DISCLAIMS THE MAKING OF ANY SUCH WARRANTIES, INCLUDING WITHOUT LIMITATION, MERCHANTABILITY OR FITNESS FOR A PARTICULAR USE OR PURPOSE. ALL RISK IS ASSUMED BY THE USER. IN NO EVENT SHALL ENVIRONMENTAL DATA RESOURCES, INC. BE LIABLE TO ANYONE, WHETHER ARISING OUT OF ERRORS OR OMISSIONS, NEGLIGENCE, ACCIDENT OR ANY OTHER CAUSE, FOR ANY LOSS OF DAMAGE, INCLUDING, WITHOUT LIMITATION, SPECIAL, INCIDENTAL, CONSEQUENTIAL, OR EXEMPLARY DAMAGES. ANY LIABILITY ON THE PART OF ENVIRONMENTAL DATA RESOURCES, INC. IS STRICTLY LIMITED TO A REFUND OF THE AMOUNT PAID FOR THIS REPORT. Purchaser accepts this Report "AS IS". Any analyses, estimates, ratings, environmental risk levels or risk codes provided in this Report are provided for illustrative purposes only, and are not intended to provide, nor should they be interpreted as providing any facts regarding, or prediction or forecast of, any environmental risk for any property. Only a Phase I Environmental Site Assessment performed by an environmental professional can provide information regarding the environmental risk for any property. Additionally, the information provided in this Report is not to be construed as legal advice.

Copyright 2020 by Environmental Data Resources, Inc. All rights reserved. Reproduction in any media or format, in whole or in part, of any report or map of Environmental Data Resources, Inc., or its affiliates, is prohibited without prior written permission.

EDR and its logos (including Sanborn and Sanborn Map) are trademarks of Environmental Data Resources, Inc. or its affiliates. All other trademarks used herein are the property of their respective owners.

A search of available environmental records was conducted by Environmental Data Resources, Inc (EDR). The report was designed to assist parties seeking to meet the search requirements of EPA's Standards and Practices for All Appropriate Inquiries (40 CFR Part 312), the ASTM Standard Practice for Environmental Site Assessments (E 1527-13), the ASTM Standard Practice for Environmental Site Assessments for Forestland or Rural Property (E 2247-16), the ASTM Standard Practice for Limited Environmental Due Diligence: Transaction Screen Process (E 1528-14) or custom requirements developed for the evaluation of environmental risk associated with a parcel of real estate.

### TARGET PROPERTY INFORMATION

#### **ADDRESS**

CORTTONWOOD AVENUE/PERRIS BOULEVARD MORENO VALLEY, CA 92553

### **COORDINATES**

Latitude (North): 33.9255070 - 33° 55' 31.82" Longitude (West): 117.2231560 - 117° 13' 23.36"

Universal Tranverse Mercator: Zone 11 UTM X (Meters): 479373.6 UTM Y (Meters): 3753724.5

Elevation: 1590 ft. above sea level

#### USGS TOPOGRAPHIC MAP ASSOCIATED WITH TARGET PROPERTY

Target Property Map: 5641326 SUNNYMEAD, CA

Version Date: 2012

#### **AERIAL PHOTOGRAPHY IN THIS REPORT**

Portions of Photo from: 20140603 Source: USDA

### MAPPED SITES SUMMARY

Target Property Address: CORTTONWOOD AVENUE/PERRIS BOULEVARD MORENO VALLEY, CA 92553

Click on Map ID to see full detail.

MAP ID	SITE NAME	ADDRESS		RELATIVE ELEVATION	DIST (ft. & mi.) DIRECTION
A1	SUNNYMEAD DISTRICT M	25241 COTTONWOOD AVE	LUST, Cortese	Lower	111, 0.021, SE
A2	COUNTY OF RIVERSIDE	25241 COTTONWOOD AVE	UST	Lower	111, 0.021, SE
A3	COUNTY OF RIVERSIDE	25241 COTTONWOOD AVE	AST	Lower	111, 0.021, SE
A4	SUNNYMEAD DISTRICT M	25241 COTTONWOOD	LUST, HIST CORTESE, CERS	Lower	111, 0.021, SE
A5	RIVERSIDE COUNTY DEP	25241 COTTONWOOD AVE	RCRA NonGen / NLR	Lower	111, 0.021, SE
A6	COUNTY OF RIVERSIDE	25241 COTTONWOOD AVE	RCRA NonGen / NLR	Lower	111, 0.021, SE
A7	SUNNYMEAD ROAD YARD	25241 COTTONWOOD AVE	HIST UST	Lower	111, 0.021, SE
A8	RIVERSIDE COUNTY WAS	25241 COTTONWOOD AVE	CERS HAZ WASTE, CERS TANKS, HAZNET, CERS, HWT	S Lower	111, 0.021, SE
9	DRYCLEAN WEST INC	13373 PERRIS BLVD #	DRYCLEANERS	Higher	692, 0.131, WNW
B10	MORENO II BOOSTER	24999 COTTONWOOD AVE	RCRA NonGen / NLR	Higher	743, 0.141, WSW
B11	EMWD MORENO #2 PUMPI	24999 COTTONWOOD AVE	CERS HAZ WASTE, SWEEPS UST, CA FID UST, EMI, CE	RS Higher	743, 0.141, WSW
B12	MORENO 2 PUMP PLANT	24999 COTTONWOOD	RCRA NonGen / NLR	Higher	743, 0.141, WSW
13	DOLLAR GENERAL #1373	13473 PERRIS BLVD	RCRA NonGen / NLR	Higher	829, 0.157, West
C14	CIRCLE K #0872	13261 PERRIS BLVD.	LUST	Higher	937, 0.177, NW
C15	CIRCLE K #872	13261 PERRIS BLVD	CERS HAZ WASTE, SWEEPS UST, CERS TANKS, CA FIL	D Higher	937, 0.177, NW
C16	CIRCLE K STORES INC	13261 PERRIS BLVD	RCRA NonGen / NLR	Higher	937, 0.177, NW
C17	CIRCLE K #2700872	13261 PERRIS BLVD	UST	Higher	937, 0.177, NW
C18	CIRCLE K STORES INC	13261 PERRIS BLVD	RCRA-SQG, FINDS, ECHO	Higher	937, 0.177, NW
C19	CIRCLE K #0872	13261 PERRIS BLVD.	LUST, Cortese, CERS	Higher	937, 0.177, NW
C20	J'S FAMILY AUTO CENT	13231 PERRIS BLVD	RCRA NonGen / NLR	Higher	1042, 0.197, NW
C21	JUST TIRES #4835	13231 PERRIS BLVD	CERS HAZ WASTE, HAZNET, CERS, HWTS	Higher	1042, 0.197, NW
22	MORENO VALLEY REGION	NEC PERRIS BOULEVARD	ENVIROSTOR, SCH	Lower	1270, 0.241, SSW
23	BAY AVENUE ELEMENTAR	24801 BAY AVENUE	ENVIROSTOR, SCH, CERS	Lower	2169, 0.411, SW
D24	TOSCO/ 76 STATION #6	25020	LUST, HIST CORTESE	Lower	2574, 0.488, SSW
D25	TOSCO / 76 STATION #	25020 ALESSANDRO BLV	LUST, Cortese, CERS	Lower	2574, 0.488, SSW
26	PROPOSED ALESSANDRO	ALESSANDRO BOULEVARD	ENVIROSTOR, SCH	Lower	3645, 0.690, SE

### TARGET PROPERTY SEARCH RESULTS

The target property was not listed in any of the databases searched by EDR.

#### **DATABASES WITH NO MAPPED SITES**

No mapped sites were found in EDR's search of available ("reasonably ascertainable ") government records either on the target property or within the search radius around the target property for the following databases:

### STANDARD ENVIRONMENTAL RECORDS

Federal NPL s	ite li	st
---------------	--------	----

NPL	National Priority List
Proposed NPL	Proposed National Priority List Sites

NPL LIENS..... Federal Superfund Liens

#### Federal Delisted NPL site list

Delisted NPL...... National Priority List Deletions

#### Federal CERCLIS list

FEDERAL FACILITY	Federal Facility Site Information listing
SEMS	Superfund Enterprise Management System

#### Federal CERCLIS NFRAP site list

SEMS-ARCHIVE...... Superfund Enterprise Management System Archive

### Federal RCRA CORRACTS facilities list

CORRACTS..... Corrective Action Report

### Federal RCRA non-CORRACTS TSD facilities list

RCRA-TSDF..... RCRA - Treatment, Storage and Disposal

#### Federal RCRA generators list

RCRA-LQG	RCRA -	Large	Quantity	Generators

Generators)

### Federal institutional controls / engineering controls registries

LUCIS	Land Use Control Information System
US ENG CONTROLS	Engineering Controls Sites List

US INST CONTROLS...... Institutional Controls Sites List

Federal ERNS list

ERNS..... Emergency Response Notification System

State- and tribal - equivalent NPL

RESPONSE...... State Response Sites

State and tribal landfill and/or solid waste disposal site lists

SWF/LF..... Solid Waste Information System

State and tribal leaking storage tank lists

INDIAN LUST..... Leaking Underground Storage Tanks on Indian Land

CPS-SLIC Statewide SLIC Cases

State and tribal registered storage tank lists

FEMA UST..... Underground Storage Tank Listing

INDIAN UST...... Underground Storage Tanks on Indian Land

State and tribal voluntary cleanup sites

INDIAN VCP..... Voluntary Cleanup Priority Listing VCP......Voluntary Cleanup Program Properties

State and tribal Brownfields sites

BROWNFIELDS..... Considered Brownfieds Sites Listing

ADDITIONAL ENVIRONMENTAL RECORDS

Local Brownfield lists

US BROWNFIELDS..... A Listing of Brownfields Sites

Local Lists of Landfill / Solid Waste Disposal Sites

WMUDS/SWAT...... Waste Management Unit Database

SWRCY..... Recycler Database

HAULERS...... Registered Waste Tire Haulers Listing

INDIAN ODI...... Report on the Status of Open Dumps on Indian Lands

..... Open Dump Inventory

DEBRIS REGION 9..... Torres Martinez Reservation Illegal Dump Site Locations

IHS OPEN DUMPS..... Open Dumps on Indian Land

Local Lists of Hazardous waste / Contaminated Sites

US HIST CDL..... Delisted National Clandestine Laboratory Register

HIST Cal-Sites Database

Toxic Pits...... Toxic Pits Cleanup Act Sites

#### Local Land Records

LIENS...... Environmental Liens Listing
LIENS 2...... CERCLA Lien Information
DEED....... Deed Restriction Listing

#### Records of Emergency Release Reports

HMIRS..... Hazardous Materials Information Reporting System CHMIRS..... California Hazardous Material Incident Report System

LDS.......Land Disposal Sites Listing
MCS......Military Cleanup Sites Listing
SPILLS 90.....SPILLS 90 data from FirstSearch

#### Other Ascertainable Records

FUDS Formerly Used Defense Sites DOD Department of Defense Sites

SCRD DRYCLEANERS...... State Coalition for Remediation of Drycleaners Listing

US FIN ASSUR\_\_\_\_\_ Financial Assurance Information

EPA WATCH LIST..... EPA WATCH LIST

TSCA...... Toxic Substances Control Act
TRIS....... Toxic Chemical Release Inventory System

RAATS......RCRA Administrative Action Tracking System

ICIS......Integrated Compliance Information System

FTTS\_\_\_\_\_\_FIFRA/ TSCA Tracking System - FIFRA (Federal Insecticide, Fungicide, & Rodenticide

Act)/TSCA (Toxic Substances Control Act)

MLTS...... Material Licensing Tracking System COAL ASH DOE..... Steam-Electric Plant Operation Data

COAL ASH EPA..... Coal Combustion Residues Surface Impoundments List

PCB TRANSFORMER...... PCB Transformer Registration Database

RADINFO...... Radiation Information Database

HIST FTTS..... FIFRA/TSCA Tracking System Administrative Case Listing

DOT OPS..... Incident and Accident Data

CONSENT..... Superfund (CERCLA) Consent Decrees

INDIAN RESERV..... Indian Reservations

FUSRAP..... Formerly Utilized Sites Remedial Action Program

UMTRA..... Uranium Mill Tailings Sites

LEAD SMELTERS.....Lead Smelter Sites

US AIRS...... Aerometric Information Retrieval System Facility Subsystem

US MINES...... Mines Master Index File ABANDONED MINES..... Abandoned Mines

..... Unexploded Ordnance Sites

FUELS PROGRAM..... EPA Fuels Program Registered Listing

CA BOND EXP. PLAN..... Bond Expenditure Plan CUPA Listings...... CUPA Resources List EMI..... Emissions Inventory Data ENF..... Enforcement Action Listing

Financial Assurance Information Listing

HAZNET..... Facility and Manifest Data

ICE.....ICE

HWP..... EnviroStor Permitted Facilities Listing

HWT...... Registered Hazardous Waste Transporter Database

MINES..... Mines Site Location Listing

MWMP..... Medical Waste Management Program Listing

NPDES Permits Listing

PEST LIC..... Pesticide Regulation Licenses Listing

PROC..... Certified Processors Database

Notify 65..... Proposition 65 Records

UIC\_\_\_\_\_UIC Listing
UIC GEO\_\_\_\_\_UIC GEO (GEOTRACKER) WASTEWATER PITS..... Oil Wastewater Pits Listing WDS...... Waste Discharge System

WIP..... Well Investigation Program Case List MILITARY PRIV SITES..... MILITARY PRIV SITES (GEOTRACKER)

PROJECT......PROJECT (GEOTRACKER)

WDR...... Waste Discharge Requirements Listing CIWQS...... California Integrated Water Quality System

CERS..... CERS

NON-CASE INFO...... NON-CASE INFO (GEOTRACKER) OTHER OIL GAS..... OTHER OIL & GAS (GEOTRACKER) PROD WATER PONDS...... PROD WATER PONDS (GEOTRACKER) SAMPLING POINT..... SAMPLING POINT (GEOTRACKER) WELL STIM PROJ...... Well Stimulation Project (GEOTRACKER)

MINES MRDS..... Mineral Resources Data System HWTS..... Hazardous Waste Tracking System

### **EDR HIGH RISK HISTORICAL RECORDS**

#### **EDR Exclusive Records**

EDR MGP..... EDR Proprietary Manufactured Gas Plants EDR Hist Auto\_\_\_\_\_ EDR Exclusive Historical Auto Stations EDR Hist Cleaner..... EDR Exclusive Historical Cleaners

### **EDR RECOVERED GOVERNMENT ARCHIVES**

#### Exclusive Recovered Govt. Archives

RGA LF...... Recovered Government Archive Solid Waste Facilities List RGA LUST...... Recovered Government Archive Leaking Underground Storage Tank

### **SURROUNDING SITES: SEARCH RESULTS**

Surrounding sites were identified in the following databases.

Elevations have been determined from the USGS Digital Elevation Model and should be evaluated on a relative (not an absolute) basis. Relative elevation information between sites of close proximity should be field verified. Sites with an elevation equal to or higher than the target property have been differentiated below from sites with an elevation lower than the target property. Page numbers and map identification numbers refer to the EDR Radius Map report where detailed data on individual sites can be reviewed.

Sites listed in **bold italics** are in multiple databases.

Unmappable (orphan) sites are not considered in the foregoing analysis.

### STANDARD ENVIRONMENTAL RECORDS

### Federal RCRA generators list

RCRA-SQG: RCRAInfo is EPA's comprehensive information system, providing access to data supporting the Resource Conservation and Recovery Act (RCRA) of 1976 and the Hazardous and Solid Waste Amendments (HSWA) of 1984. The database includes selective information on sites which generate, transport, store, treat and/or dispose of hazardous waste as defined by the Resource Conservation and Recovery Act (RCRA). Small quantity generators (SQGs) generate between 100 kg and 1,000 kg of hazardous waste per month.

A review of the RCRA-SQG list, as provided by EDR, and dated 06/15/2020 has revealed that there is 1 RCRA-SQG site within approximately 0.25 miles of the target property.

Equal/Higher Elevation	Address	Direction / Distance	Map ID	Page
CIRCLE K STORES INC	13261 PERRIS BLVD	NW 1/8 - 1/4 (0.177 mi.)	C18	70
EPA ID:: CAD981680028				

### State- and tribal - equivalent CERCLIS

ENVIROSTOR: The Department of Toxic Substances Control's (DTSC's) Site Mitigation and Brownfields Reuse Program's (SMBRP's) EnviroStor database identifies sites that have known contamination or sites for which there may be reasons to investigate further. The database includes the following site types: Federal Superfund sites (National Priorities List (NPL)); State Response, including Military Facilities and State Superfund; Voluntary Cleanup; and School sites. EnviroStor provides similar information to the information that was available in CalSites, and provides additional site information, including, but not limited to, identification of formerly-contaminated properties that have been released for reuse, properties where environmental deed restrictions have been recorded to prevent inappropriate land uses, and risk characterization information that is used to assess potential impacts to public health and the environment at contaminated sites.

A review of the ENVIROSTOR list, as provided by EDR, and dated 07/27/2020 has revealed that there are 3 ENVIROSTOR sites within approximately 1 mile of the target property.

Lower Elevation	Address	Direction / Distance	Map ID	Page
MORENO VALLEY REGION Facility Id: 60000502 Status: No Further Action	NEC PERRIS BOULEVARD	SSW 1/8 - 1/4 (0.241 mi.)	22	96
BAY AVENUE ELEMENTAR Facility Id: 33820010 Status: No Further Action	24801 BAY AVENUE	SW 1/4 - 1/2 (0.411 mi.)	23	98
PROPOSED ALESSANDRO	ALESSANDRO BOULEVARD	SE 1/2 - 1 (0.690 mi.)	26	113

Facility Id: 60000944 Status: No Further Action

### State and tribal leaking storage tank lists

LUST: Leaking Underground Storage Tank (LUST) Sites included in GeoTracker. GeoTracker is the Water Boards data management system for sites that impact, or have the potential to impact, water quality in California, with emphasis on groundwater.

A review of the LUST list, as provided by EDR, has revealed that there are 6 LUST sites within approximately 0.5 miles of the target property.

Equal/Higher Elevation	Address	Direction / Distance	Map ID	Page
CIRCLE K #0872 Database: LUST REG 8, Date of Go Facility Status: Leak being confirme Global ID: T0606547819		NW 1/8 - 1/4 (0.177 mi.)	C14	52
CIRCLE K #0872  Database: LUST, Date of Governme Database: RIVERSIDE CO. LUST, Status: Completed - Case Closed Facility Id: 200420809		<b>NW 1/8 - 1/4 (0.177 mi.)</b> /2020	C19	73

Facility Id: 200420809 Global Id: T0606547819 Facility Status: 9

Lower Elevation	Address	Direction / Distance	Map ID	Page
SUNNYMEAD DISTRICT M  Database: LUST REG 8, Date of Go Facility Status: Case Closed Global ID: T0606500098	25241 COTTONWOOD AVE evernment Version: 02/14/2005	SE 0 - 1/8 (0.021 mi.)	A1	9
SUNNYMEAD DISTRICT M  Database: LUST, Date of Governme Status: Completed - Case Closed Global Id: T0606500098	<b>25241 COTTONWOOD</b> ent Version: 09/08/2020	SE 0 - 1/8 (0.021 mi.)	A4	11
TOSCO/ 76 STATION #6  Database: LUST REG 8, Date of Go Facility Status: Preliminary site asse Global ID: T0606500535		SSW 1/4 - 1/2 (0.488 mi.)	D24	102
TOSCO / 76 STATION #	25020 ALESSANDRO BLV	SSW 1/4 - 1/2 (0.488 mi.)	D25	103

Database: LUST, Date of Government Version: 09/08/2020

Database: RIVERSIDE CO. LUST, Date of Government Version: 10/06/2020

Status: Completed - Case Closed

Facility Id: 980609 Facility Id: 200622573 Global Id: T0606500535 Global Id: T0606504503 Facility Status: 9

### State and tribal registered storage tank lists

UST: The Underground Storage Tank database contains registered USTs. USTs are regulated under Subtitle I of the Resource Conservation and Recovery Act (RCRA). The data come from the State Water Resources Control Board's Hazardous Substance Storage Container Database.

A review of the UST list, as provided by EDR, has revealed that there are 2 UST sites within approximately 0.25 miles of the target property.

Equal/Higher Elevation	Address	Direction / Distance	Map ID	Page
CIRCLE K #2700872	13261 PERRIS BLVD	NW 1/8 - 1/4 (0.177 mi.)	C17	69
Database: RIVERSIDE CO. UST, Dat	e of Government Version: 10/06/2	2020		

Database: UST, Date of Government Version: 09/08/2020

Facility Id: 205 Facility Id: FA0014111

Lower Elevation	Address	Direction / Distance	Map ID	Page
COUNTY OF RIVERSIDE	25241 COTTONWOOD AVE	SE 0 - 1/8 (0.021 mi.)	A2	10
Database: UST. Date of Government V	ersion: 09/08/2020			

Facility Id: 270

AST: A listing of aboveground storage tank petroleum storage tank locations.

A review of the AST list, as provided by EDR, has revealed that there is 1 AST site within approximately 0.25 miles of the target property.

Lower Elevation	Address	Direction / Distance	Map ID	Page
COUNTY OF RIVERSIDE	25241 COTTONWOOD AVE	SE 0 - 1/8 (0.021 mi.)	A3	11
Database: AST, Date of Government Ver	rsion: 07/06/2016			

#### ADDITIONAL ENVIRONMENTAL RECORDS

### Local Lists of Hazardous waste / Contaminated Sites

SCH: This category contains proposed and existing school sites that are being evaluated by DTSC for possible hazardous materials contamination. In some cases, these properties may be listed in the CalSites category. depending on the level of threat to public health and safety or the. environment they pose.

A review of the SCH list, as provided by EDR, and dated 07/27/2020 has revealed that there is 1 SCH site within approximately 0.25 miles of the target property.

Lower Elevation	Address	Direction / Distance	Map ID	Page
MORENO VALLEY REGION	NEC PERRIS BOULEVARD	SSW 1/8 - 1/4 (0.241 mi.)	22	96
Facility Id: 60000502				
Status: No Further Action				

CERS HAZ WASTE: List of sites in the California Environmental Protection Agency (CalEPA) Regulated Site Portal which fall under the Hazardous Chemical Management, Hazardous Waste Onsite Treatment, Household Hazardous Waste Collection, Hazardous Waste Generator, and RCRA LQ HW Generator programs.

A review of the CERS HAZ WASTE list, as provided by EDR, and dated 07/20/2020 has revealed that there are 4 CERS HAZ WASTE sites within approximately 0.25 miles of the target property.

Equal/Higher Elevation	Address	Direction / Distance	Map ID	Page
EMWD MORENO #2 PUMPI	24999 COTTONWOOD AVE	WSW 1/8 - 1/4 (0.141 mi.)	B11	40
CIRCLE K #872	13261 PERRIS BLVD	NW 1/8 - 1/4 (0.177 mi.)	C15	53
JUST TIRES #4835	13231 PERRIS BLVD	NW 1/8 - 1/4 (0.197 mi.)	C21	84
Lower Elevation	Address	Direction / Distance	Map ID	Page
RIVERSIDE COUNTY WAS	25241 COTTONWOOD AVE	SE 0 - 1/8 (0.021 mi.)	A8	19

### Local Lists of Registered Storage Tanks

SWEEPS UST: Statewide Environmental Evaluation and Planning System. This underground storage tank listing was updated and maintained by a company contacted by the SWRCB in the early 1990's. The listing is no longer updated or maintained. The local agency is the contact for more information on a site on the SWEEPS list.

A review of the SWEEPS UST list, as provided by EDR, and dated 06/01/1994 has revealed that there are 2 SWEEPS UST sites within approximately 0.25 miles of the target property.

Equal/Higher Elevation	Address	Direction / Distance	Map ID	Page
EMWD MORENO #2 PUMPI Status: A Tank Status: A Comp Number: 30920	24999 COTTONWOOD AVE	WSW 1/8 - 1/4 (0.141 mi.)	B11	40
CIRCLE K #872 Status: A Tank Status: A Comp Number: 13636	13261 PERRIS BLVD	NW 1/8 - 1/4 (0.177 mi.)	C15	53

HIST UST: Historical UST Registered Database.

A review of the HIST UST list, as provided by EDR, and dated 10/15/1990 has revealed that there is 1 HIST UST site within approximately 0.25 miles of the target property.

Lower Elevation	Address	Direction / Distance	Map ID	Page
SUNNYMEAD ROAD YARD Facility Id: 00000065439	25241 COTTONWOOD AVE	SE 0 - 1/8 (0.021 mi.)	A7	18

CA FID UST: The Facility Inventory Database contains active and inactive underground storage tank locations. The source is the State Water Resource Control Board.

A review of the CA FID UST list, as provided by EDR, and dated 10/31/1994 has revealed that there are 2 CA FID UST sites within approximately 0.25 miles of the target property.

<b>Equal/Higher Elevation</b>	Address	<b>Direction / Distance</b>	Map ID	Page
EMWD MORENO #2 PUMPI Facility Id: 33002020 Status: A	24999 COTTONWOOD AVE	WSW 1/8 - 1/4 (0.141 mi.)	B11	40
CIRCLE K #872 Facility Id: 33002559 Status: A	13261 PERRIS BLVD	NW 1/8 - 1/4 (0.177 mi.)	C15	53

CERS TANKS: List of sites in the California Environmental Protection Agency (CalEPA) Regulated Site Portal which fall under the Aboveground Petroleum Storage and Underground Storage Tank regulatory programs.

A review of the CERS TANKS list, as provided by EDR, and dated 07/20/2020 has revealed that there are 2 CERS TANKS sites within approximately 0.25 miles of the target property.

Equal/Higher Elevation	Address	Direction / Distance	Map ID	Page
CIRCLE K #872	13261 PERRIS BLVD	NW 1/8 - 1/4 (0.177 mi.)	C15	53
Lower Elevation	Address	Direction / Distance	Map ID	Page
RIVERSIDE COUNTY WAS	25241 COTTONWOOD AVE	SE 0 - 1/8 (0.021 mi.)	A8	19

#### Other Ascertainable Records

RCRA NonGen / NLR: RCRAInfo is EPA's comprehensive information system, providing access to data supporting the Resource Conservation and Recovery Act (RCRA) of 1976 and the Hazardous and Solid Waste Amendments (HSWA) of 1984. The database includes selective information on sites which generate, transport, store, treat and/or dispose of hazardous waste as defined by the Resource Conservation and Recovery Act (RCRA). Non-Generators do not presently generate hazardous waste.

A review of the RCRA NonGen / NLR list, as provided by EDR, and dated 06/15/2020 has revealed that there are 7 RCRA NonGen / NLR sites within approximately 0.25 miles of the target property.

Equal/Higher Elevation	Address	<b>Direction / Distance</b>	Map ID	Page
MORENO II BOOSTER EPA ID:: CAC002996963	24999 COTTONWOOD AVE	WSW 1/8 - 1/4 (0.141 mi.)	B10	38
MORENO 2 PUMP PLANT EPA ID:: CAL000325503	24999 COTTONWOOD	WSW 1/8 - 1/4 (0.141 mi.)	B12	47
DOLLAR GENERAL #1373 EPA ID:: CAL000373073	13473 PERRIS BLVD	W 1/8 - 1/4 (0.157 mi.)	13	49
CIRCLE K STORES INC EPA ID:: CAL000278317	13261 PERRIS BLVD	NW 1/8 - 1/4 (0.177 mi.)	C16	67
J'S FAMILY AUTO CENT EPA ID:: CAL000401572	13231 PERRIS BLVD	NW 1/8 - 1/4 (0.197 mi.)	C20	82
Lower Elevation	Address	Direction / Distance	Map ID	Page
RIVERSIDE COUNTY DEP	25241 COTTONWOOD AVE	SE 0 - 1/8 (0.021 mi.)	A5	13

EPA ID:: CAL000381515

COUNTY OF RIVERSIDE 25241 COTTONWOOD AVE SE 0 - 1/8 (0.021 mi.) A6 16 EPA ID:: CAL000262150

Cortese: The sites for the list are designated by the State Water Resource Control Board (LUST), the Integrated Waste Board (SWF/LS), and the Department of Toxic Substances Control (Cal-Sites).

A review of the Cortese list, as provided by EDR, and dated 06/22/2020 has revealed that there are 3 Cortese sites within approximately 0.5 miles of the target property.

Equal/Higher Elevation	Address	<b>Direction / Distance</b>	Map ID	Page
CIRCLE K #0872 Cleanup Status: COMPLETED - C	<b>13261 PERRIS BLVD.</b> ASE CLOSED	NW 1/8 - 1/4 (0.177 mi.)	C19	73
Lower Elevation	Address	Direction / Distance	Map ID	Page
SUNNYMEAD DISTRICT M Cleanup Status: COMPLETED - C	25241 COTTONWOOD AVE ASE CLOSED	SE 0 - 1/8 (0.021 mi.)	A1	9
TOSCO / 76 STATION # Cleanup Status: COMPLETED - C	25020 ALESSANDRO BLV ASE CLOSED	SSW 1/4 - 1/2 (0.488 mi.)	D25	103

DRYCLEANERS: A list of drycleaner related facilities that have EPA ID numbers. These are facilities with certain SIC codes: power laundries, family and commercial; garment pressing and cleaners' agents; linen supply; coin-operated laundries and cleaning; drycleaning plants except rugs; carpet and upholster cleaning; industrial launderers; laundry and garment services.

A review of the DRYCLEANERS list, as provided by EDR, has revealed that there is 1 DRYCLEANERS site within approximately 0.25 miles of the target property.

Equal/Higher Elevation	Address	Direction / Distance	Map ID	Page
DRYCLEAN WEST INC	13373 PERRIS BLVD #	WNW 1/8 - 1/4 (0.131 mi.)	9	37
Database: DRYCLEAN SOUTH COAST,	Date of Government Version: 08/	/19/2020		

HIST CORTESE: The sites for the list are designated by the State Water Resource Control Board [LUST], the Integrated Waste Board [SWF/LS], and the Department of Toxic Substances Control [CALSITES]. This listing is no longer updated by the state agency.

A review of the HIST CORTESE list, as provided by EDR, and dated 04/01/2001 has revealed that there are 2 HIST CORTESE sites within approximately 0.5 miles of the target property.

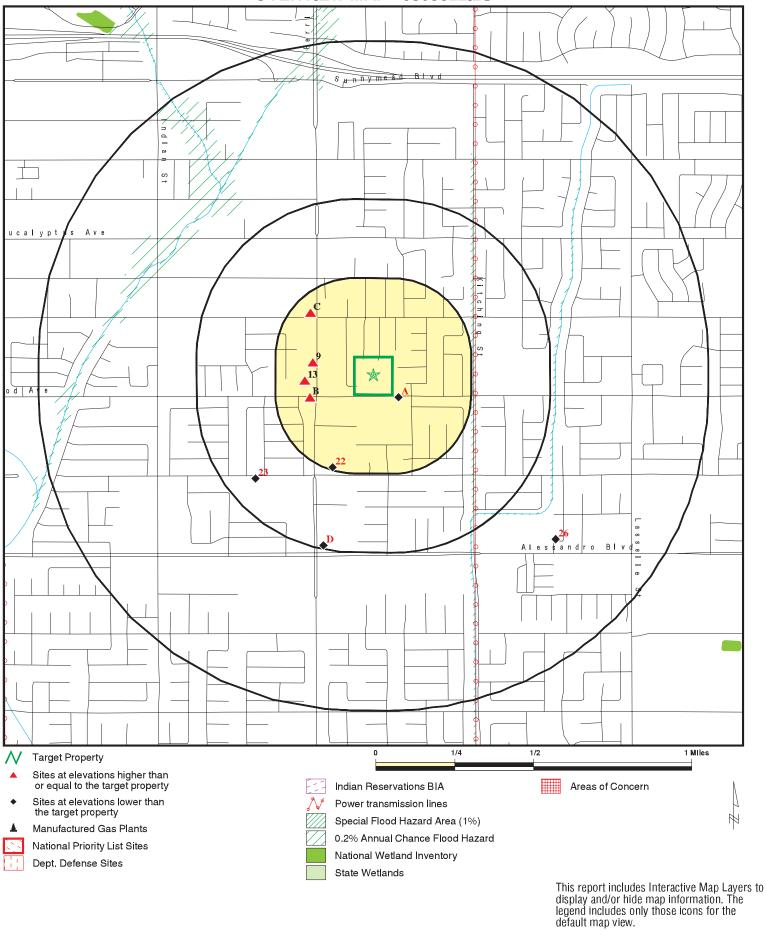
Lower Elevation	Address	Direction / Distance	Map ID	Page
SUNNYMEAD DISTRICT M Reg ld: 083300979T	25241 COTTONWOOD	SE 0 - 1/8 (0.021 mi.)	A4	11
TOSCO/ 76 STATION #6 Reg ld: 083303232T	25020	SSW 1/4 - 1/2 (0.488 mi.)	D24	102

Due to poor or inadequate address information	n, the following sites were not mapped. Count: 1 records.
---	---

Site Name Database(s)

ALESSANDRO PROPERTIES ENVIROSTOR, VCP

## **OVERVIEW MAP - 6305822.2S**



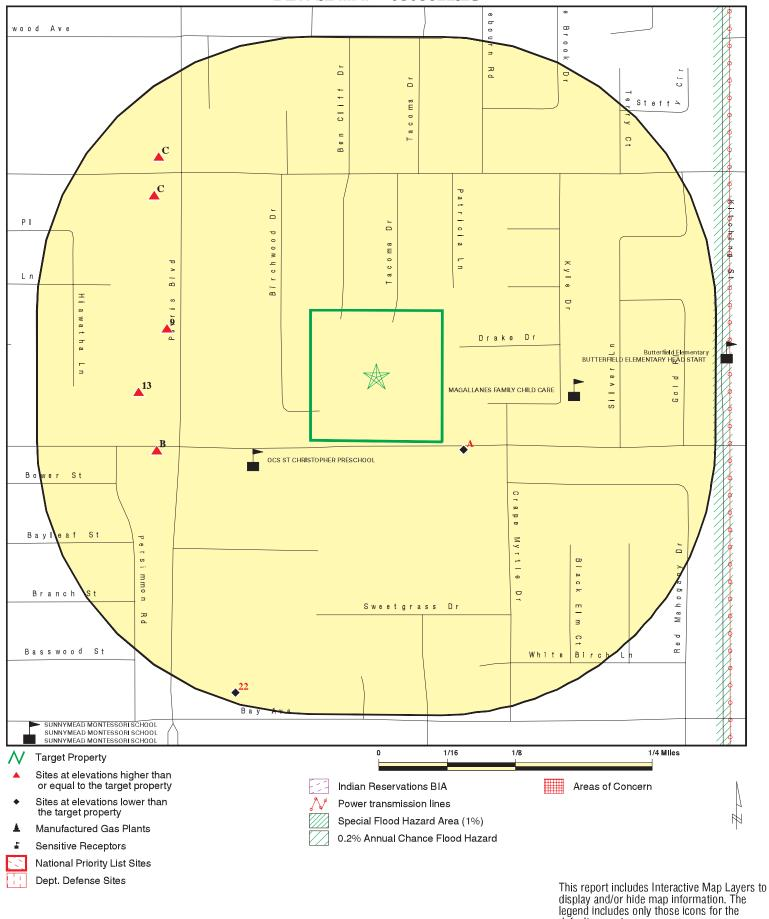
SITE NAME: APN 479-140-022

ADDRESS: Corttonwood Avenue/Perris Boulevard

Moreno Valley CA 92553 LAT/LONG: 33.925507 / 117.223156 CLIENT: Geotek CONTACT: Anna M. Scott INQUIRY #: 6305822.2s

DATE: December 17, 2020 2:45 pm

### **DETAIL MAP - 6305822.2S**



SITE NAME: APN 479-140-022

ADDRESS: Corttonwood Avenue/Perris Boulevard Moreno Valley CA 92553

LAT/LONG: 33.925507 / 117.223156

CLIENT: Geotek CONTACT: Anna M. Scott INQUIRY #: 6305822.2s
DATE: December 17, 2020 2:46 pm

default map view.

Database	Search Distance (Miles)	Target Property	< 1/8	1/8 - 1/4	1/4 - 1/2	1/2 - 1	>1	Total Plotted	
STANDARD ENVIRONMENT	TAL RECORDS								
Federal NPL site list									
NPL Proposed NPL NPL LIENS	1.000 1.000 1.000		0 0 0	0 0 0	0 0 0	0 0 0	NR NR NR	0 0 0	
Federal Delisted NPL sit	e list								
Delisted NPL	1.000		0	0	0	0	NR	0	
Federal CERCLIS list									
FEDERAL FACILITY SEMS	0.500 0.500		0 0	0 0	0 0	NR NR	NR NR	0 0	
Federal CERCLIS NFRA	P site list								
SEMS-ARCHIVE	0.500		0	0	0	NR	NR	0	
Federal RCRA CORRACTS facilities list									
CORRACTS	1.000		0	0	0	0	NR	0	
Federal RCRA non-COR	RACTS TSD f	facilities list							
RCRA-TSDF	0.500		0	0	0	NR	NR	0	
Federal RCRA generator	rs list								
RCRA-LQG RCRA-SQG RCRA-VSQG	0.250 0.250 0.250		0 0 0	0 1 0	NR NR NR	NR NR NR	NR NR NR	0 1 0	
Federal institutional controls / engineering controls registries									
LUCIS	0.500		0	0	0	NR	NR	0	
US ENG CONTROLS US INST CONTROLS	0.500 0.500		0 0	0 0	0 0	NR NR	NR NR	0 0	
Federal ERNS list									
ERNS	0.001		0	NR	NR	NR	NR	0	
State- and tribal - equiva	alent NPL								
RESPONSE	1.000		0	0	0	0	NR	0	
State- and tribal - equiva	alent CERCLIS	S							
ENVIROSTOR	1.000		0	1	1	1	NR	3	
State and tribal landfill and/or solid waste disposal site lists									
SWF/LF	0.500		0	0	0	NR	NR	0	
State and tribal leaking	storage tank l	lists							
LUST	0.500		2	2	2	NR	NR	6	

Database	Search Distance (Miles)	Target Property	< 1/8	1/8 - 1/4	1/4 - 1/2	1/2 - 1	> 1	Total Plotted	
INDIAN LUST CPS-SLIC	0.500 0.500		0 0	0	0	NR NR	NR NR	0 0	
State and tribal registere	d storage tar	nk lists							
FEMA UST UST AST INDIAN UST	0.250 0.250 0.250 0.250		0 1 1 0	0 1 0 0	NR NR NR NR	NR NR NR NR	NR NR NR NR	0 2 1 0	
State and tribal voluntary	cleanup site	es							
INDIAN VCP VCP	0.500 0.500		0 0	0 0	0 0	NR NR	NR NR	0 0	
State and tribal Brownfie	lds sites								
BROWNFIELDS	0.500		0	0	0	NR	NR	0	
ADDITIONAL ENVIRONMENTAL RECORDS									
Local Brownfield lists									
US BROWNFIELDS	0.500		0	0	0	NR	NR	0	
Local Lists of Landfill / S Waste Disposal Sites	olid								
WMUDS/SWAT SWRCY HAULERS INDIAN ODI ODI DEBRIS REGION 9 IHS OPEN DUMPS	0.500 0.500 0.001 0.500 0.500 0.500 0.500		0 0 0 0 0 0	0 0 NR 0 0 0	0 0 NR 0 0 0	NR NR NR NR NR NR	NR NR NR NR NR NR	0 0 0 0 0 0	
Local Lists of Hazardous Contaminated Sites	waste /								
US HIST CDL HIST Cal-Sites SCH CDL Toxic Pits CERS HAZ WASTE US CDL PFAS	0.001 1.000 0.250 0.001 1.000 0.250 0.001 0.500		0 0 0 0 0 1 0	NR 0 1 NR 0 3 NR 0	NR 0 NR NR 0 NR NR	NR 0 NR NR 0 NR NR NR	NR NR NR NR NR NR NR	0 0 1 0 0 4 0	
Local Lists of Registered	l Storage Tar	nks							
SWEEPS UST HIST UST CA FID UST CERS TANKS	0.250 0.250 0.250 0.250		0 1 0 1	2 0 2 1	NR NR NR NR	NR NR NR NR	NR NR NR NR	2 1 2 2	
Local Land Records									
LIENS	0.001		0	NR	NR	NR	NR	0	

Database	Search Distance (Miles)	Target Property	< 1/8	1/8 - 1/4	1/4 - 1/2	<u>1/2 - 1</u>	> 1	Total Plotted
LIENS 2 DEED	0.001 0.500		0	NR 0	NR 0	NR NR	NR NR	0 0
Records of Emergency I	Release Repo	rts						
HMIRS CHMIRS LDS MCS SPILLS 90	0.001 0.001 0.001 0.001 0.001		0 0 0 0	NR NR NR NR NR	NR NR NR NR NR	NR NR NR NR NR	NR NR NR NR NR	0 0 0 0
Other Ascertainable Rec	ords							
RCRA NonGen / NLR FUDS DOD SCRD DRYCLEANERS US FIN ASSUR EPA WATCH LIST 2020 COR ACTION TSCA TRIS SSTS ROD RMP RAATS PRP PADS ICIS FTTS MLTS COAL ASH DOE COAL ASH EPA PCB TRANSFORMER RADINFO HIST FTTS DOT OPS CONSENT INDIAN RESERV FUSRAP UMTRA LEAD SMELTERS US AIRS US MINES ABANDONED MINES	0.250 1.000 1.000 0.500 0.001 0.001 0.001 0.001 0.001 0.001 0.001 0.001 0.001 0.001 0.001 0.001 0.001 0.001 0.001 0.500 0.001 0.001 1.000 1.000 1.000 1.000 1.000 1.000 1.000 1.000 1.000 1.000 1.000 0.500 0.001 0.500 0.001 0.500 0.500 0.500 0.500 0.500 0.500 0.500 0.500 0.500 0.500 0.500 0.500 0.500 0.500 0.500 0.500 0.500 0.500 0.500 0.550		2 0 0 0 0 0 0 0 0 0 0 0 0 0 0 0 0 0 0 0	5 0 0 0 RR 0 RR R 0 RR RR RR RR R O RR RR O O O O	NOOORRARA ORRARARA ORRANDOOOORRARA	NR O O NR NR R R R O R R R R R R R R R R	NR N	7 0 0 0 0 0 0 0 0 0 0 0 0 0 0 0 0 0 0 0
FINDS ECHO DOCKET HWC UXO FUELS PROGRAM CA BOND EXP. PLAN Cortese CUPA Listings	0.250 0.001 0.001 1.000 0.250 1.000 0.500 0.250		0 0 0 0 0 0 0	NR NR NR 0 0 1	NR NR NR O NR O 1	NR NR NR 0 NR 0 NR	NR NR NR NR NR NR NR	0 0 0 0 0 0 0 0 3

Database	Search Distance (Miles)	Target Property	< 1/8	1/8 - 1/4	1/4 - 1/2	1/2 - 1	> 1	Total Plotted
DRYCLEANERS EMI ENF Financial Assurance HAZNET ICE HIST CORTESE HWP HWT MINES MWMP NPDES PEST LIC PROC Notify 65 UIC UIC GEO WASTEWATER PITS WDS WIP MILITARY PRIV SITES PROJECT WDR CIWQS CERS NON-CASE INFO OTHER OIL GAS PROD WATER PONDS SAMPLING POINT WELL STIM PROJ MINES MRDS HWTS	0.250 0.001 0.001 0.001 0.001 0.500 1.000 0.250 0.250 0.250 0.001 0.500 1.000 0.001 0.500 0.001 0.500 0.001 0.001 0.001 0.001 0.001 0.001 0.001 0.001 0.001 0.001 0.001 0.001		0 0 0 0 0 0 0 0 0 0 0 0 0 0 0 0 0 0 0	1 RR NR NR O O O O O RR O O RR O R O R NR R R R	NR R R R 1 0 R R R R R O O R R O R R R R R R R R R	NR NR NR NR O R R R R R R NR NR NR R R R		1 0 0 0 0 0 0 0 0 0 0 0 0 0 0 0 0 0 0 0
EDR HIGH RISK HISTORICAL RECORDS								
EDR Exclusive Records  EDR MGP  EDR Hist Auto  EDR Hist Cleaner  EDR RECOVERED GOVERN	1.000 0.125 0.125 MENT ARCHIV	<u>ES</u>	0 0 0	0 NR NR	0 NR NR	0 NR NR	NR NR NR	0 0 0
Exclusive Recovered Gov								
RGA LF RGA LUST	0.001 0.001		0	NR NR	NR NR	NR NR	NR NR	0
- Totals		0	11	21	5	1	0	38

Search

Distance (Miles)

Target Property

< 1/8 1/8 - 1/4

1/4 - 1/2

1/2 - 1

> 1

Total Plotted

NOTES:

Database

TP = Target Property

NR = Not Requested at this Search Distance

Sites may be listed in more than one database

Direction Distance

Elevation Site Database(s) **EPA ID Number** 

Α1 SUNNYMEAD DISTRICT MAINT. YARD LUST S104160749 SE 25241 COTTONWOOD AVE Cortese N/A

< 1/8 **MORENO VALLEY, CA 92388** 

0.021 mi.

111 ft. Site 1 of 8 in cluster A

LUST REG 8: Relative:

Lower SUNNYMEAD DISTRICT MAINT. YARD Name: 25241 COTTONWOOD AVE

Address: Actual: MORENO VALLEY City:

1584 ft. Region:

County: Riverside

Regional Board: Santa Ana Region Facility Status: Case Closed Case Number: 083300979T Local Case Num: Not reported Case Type: Soil only Substance: Diesel Qty Leaked: Not reported Abate Method: Not reported Cross Street: **PERRIS** Enf Type: Not reported Funding: Not reported How Discovered: Tank Closure How Stopped: Not reported Leak Cause: Overfill UNK Leak Source:

Global ID: T0606500098 How Stopped Date: Not reported Enter Date: 8/1/1988 Not reported Date Confirmation of Leak Began: Date Preliminary Assessment Began: Not reported Discover Date: 6/9/1988 **Enforcement Date:** Not reported Close Date: 11/14/1991 Date Prelim Assessment Workplan Submitted: Not reported Date Pollution Characterization Began: 8/15/1988 Date Remediation Plan Submitted: Not reported Date Remedial Action Underway: Not reported Date Post Remedial Action Monitoring: Not reported Enter Date: 8/1/1988 **GW Qualifies:** Not reported Soil Qualifies: Not reported Operator: Not reported Facility Contact: Not reported Interim: Not reported

LUST Oversite Program: 33.9244172 Latitude: Longitude: -117.2196525 MTBE Date: Not reported Max MTBE GW: Not reported 0

MTBE Concentration:

Max MTBE Soil: Not reported

MTBE Fuel:

MTBE Tested: Not Required to be Tested.

MTBE Class: Staff: PAH Staff Initials: UNK

Lead Agency: Local Agency **EDR ID Number** 

Direction Distance

**EDR ID Number** Elevation Site Database(s) **EPA ID Number** 

### SUNNYMEAD DISTRICT MAINT. YARD (Continued)

S104160749

Local Agency: 33000L

Hydr Basin #: SAN JACINTO (8-5) Beneficial: Not reported Priority: Not reported Cleanup Fund Id: Not reported Work Suspended: Not reported

Summary: Not reported

CORTESE:

Name: SUNNYMEAD DISTRICT MAINT. YARD

25241 COTTONWOOD AVE Address: City,State,Zip: MORENO VALLEY, CA 92388

Region: **CORTESE** Envirostor Id: Not reported Global ID: T0606500098

Site/Facility Type: LUST CLEANUP SITE

Cleanup Status: **COMPLETED - CASE CLOSED** 

Status Date: Not reported Site Code: Not reported Latitude: Not reported Longitude: Not reported Owner: Not reported Enf Type: Not reported Swat R: Not reported Flag: active Order No: Not reported Not reported Waste Discharge System No: Effective Date: Not reported Region 2: Not reported WID Id: Not reported Solid Waste Id No: Not reported Waste Management Uit Name: Not reported Active Open File Name:

**COUNTY OF RIVERSIDE WASTE RESOURCES MANAGEMENT DIS** UST U003739295

**A2** SE 25241 COTTONWOOD AVE < 1/8 **MORENO VALLEY, CA 92553** 

0.021 mi.

Site 2 of 8 in cluster A 111 ft.

UST: Relative:

Lower COUNTY OF RIVERSIDE WASTE RESOURCES MANAGEMENT DIS Name:

Address: 25241 COTTONWOOD AVE Actual: City,State,Zip: MORENO VALLEY, CA 92553 1584 ft.

Facility ID:

RIVERSIDE COUNTY Permitting Agency:

Latitude: 33.92453 Longitude: -117.22028 N/A

Direction Distance

Elevation Site Database(s) EPA ID Number

A3 COUNTY OF RIVERSIDE FLEET SERVICES AST A100419062
SE 25241 COTTONWOOD AVE N/A

25241 COTTONWOOD AVE MORENO VALLEY, CA 92553

0.021 mi.

< 1/8

111 ft. Site 3 of 8 in cluster A

Relative: AST:

Lower Name: COUNTY OF RIVERSIDE FLEET SERVICES

 Actual:
 Address:
 25241 COTTONWOOD AVE

 1584 ft.
 City/Zip:
 MORENO VALLEY,92553

Certified Unified Program Agencies: Not reported

Owner: County of Riverside Fleet Svcs

Total Gallons: Not reported CERSID: 10316008 Facility ID: Not reported

Business Name: County Of Riverside Fleet Services

Phone: 9514854601
Fax: Not reported
Mailing Address: 5293 Mission Blvd

Mailing Address City: Riverside
Mailing Address State: CA
Mailing Address Zip Code: 92509

Operator Name: County of Riverside Fleet Svcs

 Operator Phone:
 9519554650

 Owner Phone:
 9519554650

 Owner Mail Address:
 4293 Orange St

Owner State: CA Owner Zip Code: 92501 Owner Country: **United States** Property Owner Name: Not reported Property Owner Phone: Not reported Property Owner Mailing Address: Not reported Property Owner City: Not reported Property Owner Stat: Not reported Property Owner Zip Code: Not reported Property Owner Country: Not reported CAL000262150 EPAID:

A4 SUNNYMEAD DISTRICT MAINT. LUST \$103646618
SE 25241 COTTONWOOD HIST CORTESE N/A

< 1/8 MORENO, CA 92388

0.021 mi.

111 ft. Site 4 of 8 in cluster A

Relative: LUST: Lower Nam

ower Name: SUNNYMEAD DISTRICT MAINT. YARD

Actual: Address: 25241 COTTONWOOD AVE
1584 ft. City,State,Zip: MORENO VALLEY, CA 92388
Lead Agency: SANTA ANA RWQCB (REGION 8)

Case Type: LUST Cleanup Site

Geo Track: http://geotracker.waterboards.ca.gov/profile\_report.asp?global\_id=T0606500098

Global Id: T0606500098
Latitude: 33.9245703
Longitude: -117.2181226

Status: Completed - Case Closed

Status Date: 11/14/1991
Case Worker: Not reported
RB Case Number: 083300979T

Local Agency: RIVERSIDE COUNTY LOP

File Location: Not reported

**CERS** 

**EDR ID Number** 

Direction Distance

Elevation Site Database(s) **EPA ID Number** 

### **SUNNYMEAD DISTRICT MAINT. (Continued)**

S103646618

**EDR ID Number** 

Local Case Number: Not reported Potential Media Affect: Soil Potential Contaminants of Concern: Diesel Site History: Not reported

LUST:

T0606500098 Global Id:

Contact Type: Local Agency Caseworker Contact Name: Riverside County LOP Organization Name: RIVERSIDE COUNTY LOP Address: 3880 LEMON ST SUITE 200

City: **RIVERSIDE** Not reported Email: Phone Number: 9519558980

LUST:

T0606500098 Global Id: Action Type: Other Date: 06/17/1988 Leak Reported Action:

Global Id: T0606500098 Action Type: **ENFORCEMENT** Date: 11/14/1991

Action: Closure/No Further Action Letter

Global Id: T0606500098 Action Type: Other 06/09/1988 Date: Action: Leak Discovery

Global Id: T0606500098 Action Type: **ENFORCEMENT** Date: 11/13/1991

Other Report - #UST Sample Analytical Report Action:

LUST:

Global Id: T0606500098

Open - Case Begin Date Status:

06/09/1988 Status Date:

Global Id: T0606500098

Status: Open - Site Assessment

08/15/1988 Status Date:

Global Id: T0606500098

Completed - Case Closed Status:

11/14/1991 Status Date:

HIST CORTESE:

SUNNYMEAD DISTRICT MAINT. edr\_fname:

edr\_fadd1: 25241 COTTONWOOD City,State,Zip: MORENO, CA 92388

Region: CORTESE 33

Facility County Code:

Direction Distance

**EDR ID Number** Elevation Site Database(s) **EPA ID Number** 

**SUNNYMEAD DISTRICT MAINT. (Continued)** 

S103646618

Reg By: **LTNKA** 083300979T Reg Id:

CERS:

Name: SUNNYMEAD DISTRICT MAINT. YARD

Address: 25241 COTTONWOOD AVE City,State,Zip: MORENO VALLEY, CA 92388

Site ID: 254004 CERS ID: T0606500098

**CERS** Description: Leaking Underground Storage Tank Cleanup Site

Affiliation:

Local Agency Caseworker Affiliation Type Desc:

**Entity Name:** Riverside County LOP - RIVERSIDE COUNTY LOP

**Entity Title:** Not reported

Affiliation Address: 3880 LEMON ST SUITE 200

Affiliation City: **RIVERSIDE** 

Affiliation State: CA

Affiliation Country: Not reported Affiliation Zip: Not reported Affiliation Phone: 9519558980

RIVERSIDE COUNTY DEPT OF ENVIRONMENTAL HEALTH HAZA RCRA NonGen / NLR 1024836944 Α5 SE 25241 COTTONWOOD AVE CAL000381515

< 1/8 **MORENO VALLEY, CA 92553** 

0.021 mi.

111 ft. Site 5 of 8 in cluster A

Relative: RCRA NonGen / NLR:

Date Form Received by Agency: Lower 2013-01-10 00:00:00.0 RIVERSIDE COUNTY DEPT OF ENVIRONMENTAL HEALTH HAZARDOUS MATERIALS BRAN Handler Name:

Actual: 25241 COTTONWOOD AVE 1584 ft. Handler Address:

Handler City, State, Zip: MORENO VALLEY, CA 92553

EPA ID: CAL000381515 LISA MITCHELL Contact Name:

800 S. SANDERSON AVE #102 Contact Address:

Contact City, State, Zip: **HEMET, CA 92545** Contact Telephone: 951-766-6524 Contact Fax: 951-791-1778

Contact Email: LJMITCHE@RIVCO.ORG

Contact Title: Not reported 09

EPA Region:

Land Type: Not reported

Federal Waste Generator Description: Not a generator, verified

Non-Notifier: Not reported Biennial Report Cycle: Not reported Accessibility: Not reported Active Site Indicator: Handler Activities State District Owner: Not reported State District: Not reported Mailing Address: PO BOX 7909

Mailing City, State, Zip: RIVERSIDE, CA 92513-7909

Owner Name: COUNTY OF RIVERSIDE DEPT ENV HEALTH

Owner Type: Other

Operator Name: LISA MITCHELL

Operator Type: Other Short-Term Generator Activity: No

Distance
Elevation Site Database(s)

RIVERSIDE COUNTY DEPT OF ENVIRONMENTAL HEALTH HAZARDOUS MATE (Continued) 1024836944

Importer Activity: No Mixed Waste Generator: No Transporter Activity: No Transfer Facility Activity: No Recycler Activity with Storage: No Small Quantity On-Site Burner Exemption: No Smelting Melting and Refining Furnace Exemption: No **Underground Injection Control:** Nο Off-Site Waste Receipt: No Universal Waste Indicator: Yes Universal Waste Destination Facility: Yes Federal Universal Waste: No

Active Site Fed-Reg Treatment Storage and Disposal Facility:
Active Site Converter Treatment storage and Disposal Facility:
Active Site State-Reg Treatment Storage and Disposal Facility:
Not reported
Not reported

Active Site State-Reg Handler: ---

Federal Facility Indicator: Not reported

Hazardous Secondary Material Indicator: N

Sub-Part K Indicator: Not reported

Commercial TSD Indicator: No

Treatment Storage and Disposal Type:

Not reported

Possible Seprence Storage and Disposal Type:

Not on the Baseline

2018 GPRA Renewals Baseline:

Permit Renewals Workload Universe:

Permit Workload Universe:

Permit Progress Universe:

Post-Closure Workload Universe:

Closure Workload Universe:

Not reported

Not reported

Not reported

Not reported

202 GPRA Corrective Action Baseline:

Corrective Action Workload Universe:

Subject to Corrective Action Universe:

No
Non-TSDFs Where RCRA CA has Been Imposed Universe:

TSDFs Potentially Subject to CA Under 3004 (u)/(v) Universe:

No
TSDFs Only Subject to CA under Discretionary Auth Universe:

No

Corrective Action Priority Ranking: No NCAPS ranking

Environmental Control Indicator:

Institutional Control Indicator:

Human Exposure Controls Indicator:

No
Groundwater Controls Indicator:

N/A
Operating TSDE Universe:

Not report

Operating TSDF Universe:

Full Enforcement Universe:

Not reported
Not reported

Significant Non-Complier Universe: No Unaddressed Significant Non-Complier Universe: No Addressed Significant Non-Complier Universe: No Significant Non-Complier With a Compliance Schedule Universe: No

Financial Assurance Required: Not reported

Handler Date of Last Change: 2018-09-06 17:01:47.0

Recognized Trader-Importer:

Recognized Trader-Exporter:

Importer of Spent Lead Acid Batteries:

Exporter of Spent Lead Acid Batteries:

No Recycler Activity Without Storage:

Manifest Broker:

Sub-Part P Indicator:

No

**EDR ID Number** 

**EPA ID Number** 

Direction Distance

**EDR ID Number** Elevation Site Database(s) **EPA ID Number** 

#### RIVERSIDE COUNTY DEPT OF ENVIRONMENTAL HEALTH HAZARDOUS MATE (Continued)

1024836944

Handler - Owner Operator:

Owner/Operator Indicator: Operator Owner/Operator Name: LISA MITCHELL

Legal Status: Other Date Became Current: Not reported Date Ended Current: Not reported

800 S. SANDERSON AVE #102 Owner/Operator Address:

Owner/Operator City, State, Zip: **HEMET, CA 92545** Owner/Operator Telephone: 951-766-6524 Owner/Operator Telephone Ext: Not reported Owner/Operator Fax: Not reported Owner/Operator Email: Not reported

Owner/Operator Indicator: Owner

Owner/Operator Name: COUNTY OF RIVERSIDE DEPT ENV HEALTH

Legal Status: Other Date Became Current: Not reported **Date Ended Current:** Not reported

4065 COUNTY CIRCLE DR Owner/Operator Address: Owner/Operator City, State, Zip: RIVERSIDE, CA 92503-3410

Owner/Operator Telephone: 951-358-5055 Owner/Operator Telephone Ext: Not reported Owner/Operator Fax: Not reported Owner/Operator Email: Not reported

Historic Generators:

Receive Date: 2013-01-10 00:00:00.0

RIVERSIDE COUNTY DEPT OF ENVIRONMENTAL HEALTH HAZARDOUS MATERIALS BRAN Handler Name:

Federal Waste Generator Description: Not a generator, verified

State District Owner: Not reported

Large Quantity Handler of Universal Waste: No Recognized Trader Importer: No Recognized Trader Exporter: No Spent Lead Acid Battery Importer: No Spent Lead Acid Battery Exporter: Nο Current Record: Yes Non Storage Recycler Activity: Not reported Electronic Manifest Broker: Not reported

List of NAICS Codes and Descriptions:

NAICS Code:

NAICS Description: ADMINISTRATION OF PUBLIC HEALTH PROGRAMS

Facility Has Received Notices of Violations:

Violations: No Violations Found

**Evaluation Action Summary:** 

Evaluations: No Evaluations Found

Direction Distance

Distance Elevation Site EDR ID Number

EDR ID Number

EPA ID Number

A6 COUNTY OF RIVERSIDE FLEET SERVICES RCRA NonGen / NLR 1024805166
SE 25241 COTTONWOOD AVE CAL000262150

SE 25241 COTTONWOOD AVE < 1/8 MORENO VALLEY, CA 92553

0.021 mi.

111 ft. Site 6 of 8 in cluster A

Relative: RCRA NonGen / NLR:

Lower Date Form Received by Agency: 2002-11-13 00:00:00.0

Actual: Handler Name: COUNTY OF RIVERSIDE FLEET SERVICES

1584 ft. Handler Address: 25241 COTTONWOOD AVE Handler City, State, Zip: MORENO VALLEY, CA 92553

 EPA ID:
 CAL000262150

 Contact Name:
 HERB MILLER

 Contact Address:
 5293 MISSION BLVD.

Contact Address:5293 MISSION BLVD.Contact City, State, Zip:RIVERSIDE, CA 92509Contact Telephone:951-955-4658

Contact Fax: 951-955-4653

Contact Email: HMILLER@RIVCO.ORG

Contact Title: Not reported EPA Region: 09

Land Type: Not reported

Federal Waste Generator Description: Not a generator, verified

Non-Notifier:

Biennial Report Cycle:
Accessibility:
Active Site Indicator:
State District Owner:
State District:
Not reported
Handler Activities
Not reported
Not reported
Not reported
Not reported

Mailing Address: 5293 MISSION BLVD
Mailing City, State, Zip: RIVERSIDE, CA 92509-0000

Owner Name: COUNTY OF RIVERSIDE/FLEET SERVICE

Owner Type: Other

Operator Name: HERB MILLER

Operator Type: Other Short-Term Generator Activity: No Importer Activity: No Mixed Waste Generator: No Transporter Activity: No Transfer Facility Activity: No Recycler Activity with Storage: No Small Quantity On-Site Burner Exemption: No Smelting Melting and Refining Furnace Exemption: No **Underground Injection Control:** No Off-Site Waste Receipt: No Universal Waste Indicator: Yes Universal Waste Destination Facility: Yes Federal Universal Waste: No

Active Site Fed-Reg Treatment Storage and Disposal Facility:
Active Site Converter Treatment storage and Disposal Facility:
Active Site State-Reg Treatment Storage and Disposal Facility:
Not reported
Not reported

Active Site State-Reg Handler:

Federal Facility Indicator: Not reported

Hazardous Secondary Material Indicator: N

Sub-Part K Indicator: Not reported

Commercial TSD Indicator: No

Treatment Storage and Disposal Type:

2018 GPRA Permit Baseline:

2018 GPRA Renewals Baseline:

Permit Renewals Workload Universe:

Not reported

Not on the Baseline

Not on the Baseline

Distance Elevation Site

Database(s) EPA ID Number

#### **COUNTY OF RIVERSIDE FLEET SERVICES (Continued)**

1024805166

**EDR ID Number** 

Permit Workload Universe:

Permit Progress Universe:

Post-Closure Workload Universe:

Closure Workload Universe:

Not reported
Not reported
Not reported

202 GPRA Corrective Action Baseline:

Corrective Action Workload Universe:

No Subject to Corrective Action Universe:

No Non-TSDFs Where RCRA CA has Been Imposed Universe:

No TSDFs Potentially Subject to CA Under 3004 (u)/(v) Universe:

No TSDFs Only Subject to CA under Discretionary Auth Universe:

No

Corrective Action Priority Ranking: No NCAPS ranking

Environmental Control Indicator:

Institutional Control Indicator:

Human Exposure Controls Indicator:

N/A

Groundwater Controls Indicator:

N/A

Operating TSDE Universe:

Operating TSDF Universe:

Full Enforcement Universe:

Significant Non-Complier Universe:

No

No

Significant Non-Complier Universe: No Unaddressed Significant Non-Complier Universe: No Addressed Significant Non-Complier Universe: No Significant Non-Complier With a Compliance Schedule Universe: No

Financial Assurance Required: Not reported

Handler Date of Last Change: 2018-09-05 20:24:29.0

Recognized Trader-Importer:

Recognized Trader-Exporter:

No
Importer of Spent Lead Acid Batteries:

No
Exporter of Spent Lead Acid Batteries:

No
Recycler Activity Without Storage:

No
Manifest Broker:

No
Sub-Part P Indicator:

No

Handler - Owner Operator:

Owner/Operator Indicator: Owner

Owner/Operator Name: COUNTY OF RIVERSIDE/FLEET SERVICE

Legal Status: Other
Date Became Current: Not reported
Date Ended Current: Not reported

Owner/Operator Address: 5293 MISSION BLVD
Owner/Operator City,State,Zip: RIVERSIDE, CA 92509-0000

Owner/Operator Telephone: 909-955-4650
Owner/Operator Telephone Ext: Not reported
Owner/Operator Fax: Not reported
Owner/Operator Email: Not reported

Owner/Operator Indicator:
Owner/Operator Name:
Legal Status:
Date Became Current:
Date Ended Current:

Operator
HERB MILLER
Other
Not reported
Not reported

Owner/Operator Address: 5293 MISSION BLVD.
Owner/Operator City, State, Zip: RIVERSIDE, CA 92509

Owner/Operator Telephone: 951-955-4658
Owner/Operator Telephone Ext: Not reported
Owner/Operator Fax: Not reported
Owner/Operator Email: Not reported

Direction Distance

Elevation Site Database(s) EPA ID Number

### COUNTY OF RIVERSIDE FLEET SERVICES (Continued)

1024805166

**EDR ID Number** 

Historic Generators:

Receive Date: 2002-11-13 00:00:00.0

Handler Name: COUNTY OF RIVERSIDE FLEET SERVICES

Federal Waste Generator Description: Not a generator, verified

State District Owner: Not reported

Large Quantity Handler of Universal Waste: No Recognized Trader Importer: No Recognized Trader Exporter: No Spent Lead Acid Battery Importer: No Spent Lead Acid Battery Exporter: No Current Record: Yes

Non Storage Recycler Activity: Not reported Electronic Manifest Broker: Not reported

List of NAICS Codes and Descriptions:

NAICS Code: 811111

NAICS Description: GENERAL AUTOMOTIVE REPAIR

NAICS Code: 92119

NAICS Description: OTHER GENERAL GOVERNMENT SUPPORT

Facility Has Received Notices of Violations:

Violations: No Violations Found

**Evaluation Action Summary:** 

Evaluations: No Evaluations Found

SUNNYMEAD ROAD YARD

25241 COTTONWOOD AVE

HIST UST U001575690
N/A

SE 25241 COTTONWOOD AVE < 1/8 MORENO VALLEY, CA 92388

0.021 mi.

Α7

111 ft. Site 7 of 8 in cluster A

Relative: HIST UST: Lower Name:

 Lower
 Name:
 SUNNYMEAD ROAD YARD

 Actual:
 Address:
 25241 COTTONWOOD AVE

 1584 ft.
 City,State,Zip:
 MORENO VALLEY, CA 92388

File Number:
URL:
Not reported
Region:
STATE
Facility ID:
0000065439
Facility Type:
Other

Other Type: VEHICLE REPAIR
Contact Name: ROBERT MOSS
Telephone: 7142423426

Owner Name: COUNTY OF RIVERSIDE ROAD DEPAR

Owner Address: 4080 LEMON STREET
Owner City, St, Zip: RIVERSIDE, CA 92501

Total Tanks: 0002

 Tank Num:
 001

 Container Num:
 1

 Year Installed:
 1957

 Tank Capacity:
 00001000

 Tank Used for:
 PRODUCT

Direction Distance

**EDR ID Number** Elevation Site Database(s) **EPA ID Number** 

SUNNYMEAD ROAD YARD (Continued)

U001575690

Type of Fuel: DIESEL Container Construction Thickness: Not reported Leak Detection: Stock Inventor

Tank Num: 002 Container Num: 2 1957 Year Installed: Tank Capacity: 00000500 Tank Used for: **PRODUCT** UNLEADED Type of Fuel: Container Construction Thickness: Not reported Leak Detection: Stock Inventor

RIVERSIDE COUNTY WASTE MANAGEMENT DEPT CERS HAZ WASTE \$113087926 **A8** SE 25241 COTTONWOOD AVE **CERS TANKS** 

**MORENO VALLEY, CA 92553** < 1/8

**HAZNET** 

N/A

0.021 mi.

**CERS** 

**HWTS** 

Site 8 of 8 in cluster A 111 ft.

CERS HAZ WASTE: Relative: Lower COUNTY OF RIVERSIDE FLEET SERVICES Name:

Address: 25241 COTTONWOOD AVE Actual: MORENO VALLEY, CA 92553 City,State,Zip: 1584 ft.

> Site ID: 22092 CERS ID: 10316008

**CERS** Description: Hazardous Waste Generator

Name: RIVERSIDE COUNTY DEH HAZARDOUS MATERIALS BRANCH MORENO VALLEY CONNEX

25241 COTTONWOOD AVE Address: City,State,Zip: MORENO VALLEY, CA 92553

Site ID: 148354 CERS ID: 10423831

CERS Description: Hazardous Waste Generator

**CERS TANKS:** 

Name: COUNTY OF RIVERSIDE FLEET SERVICES

25241 COTTONWOOD AVE Address: City,State,Zip: MORENO VALLEY, CA 92553

Site ID: 22092 CERS ID: 10316008

**CERS** Description: Aboveground Petroleum Storage

HAZNET:

RIVERSIDE COUNTY WASTE MANAGEMENT DEPT Name:

Address: 25241 COTTONWOOD AVE

Address 2: Not reported

MORENO VALLEY, CA 925530000 City,State,Zip: M HICKMAN/PROGRAM COORDINATOR Contact:

Telephone: 9098463308 Mailing Name: Not reported Mailing Address: 14310 FREDRICK ST

Year: 2003

Gepaid: CAL000167676 TSD EPA ID: CAT000613927

CA Waste Code: 134 - Aqueous solution with total organic residues less than 10

percent

Direction Distance

**EDR ID Number** Elevation Site Database(s) **EPA ID Number** 

### RIVERSIDE COUNTY WASTE MANAGEMENT DEPT (Continued)

S113087926

Disposal Method: H01 - Transfer Station

0.0798 Tons: Year: 2002

Gepaid: CAL000167676 TSD EPA ID: CAT000613927

CA Waste Code: 134 - Aqueous solution with total organic residues less than 10

percent

Disposal Method: H01 - Transfer Station

Tons: 0.3066

2002 Year:

CAL000167676 Gepaid: TSD EPA ID: CAD982444481

CA Waste Code: 352 - Other organic solids Disposal Method: H01 - Transfer Station

Tons: 0.7

Year: 2002

CAL000167676 Gepaid: TSD EPA ID: CAD982444481

CA Waste Code: 512 - Other empty containers 30 gallons or more

Disposal Method: H01 - Transfer Station

Tons: 0.3

Year: 2001

Gepaid: CAL000167676 TSD EPA ID: CAD008252405

CA Waste Code: 221 - Waste oil and mixed oil

Disposal Method: R01 - Recycler

Tons: 1.083

Year: 2000

Gepaid: CAL000167676 TSD EPA ID: CAT080013352

CA Waste Code: 221 - Waste oil and mixed oil

Disposal Method: R01 - Recycler

Tons: 1.14

Year: 1999

CAL000167676 Gepaid: TSD EPA ID: CAD028409019

CA Waste Code: 241 - Tank bottom waste Disposal Method: T01 - Treatment, Tank

Tons: 0.7297

Year: 1998

Gepaid: CAL000167676 TSD EPA ID: CAT000613893

CA Waste Code: 134 - Aqueous solution with total organic residues less than 10

percent

Disposal Method: H01 - Transfer Station

0.042 Tons: Year: 1998

Gepaid: CAL000167676 TSD EPA ID: CAD093459485

Direction Distance

**EDR ID Number** Elevation Site Database(s) **EPA ID Number** 

### RIVERSIDE COUNTY WASTE MANAGEMENT DEPT (Continued)

S113087926

CA Waste Code: 342 - Organic liquids with metals (Alkaline solution (pH >= 12.5) with

metals)

Disposal Method: H01 - Transfer Station

Tons: 0.1

Year: 1998

CAL000167676 Gepaid: TSD EPA ID: CAT000613893

CA Waste Code: 134 - Aqueous solution with total organic residues less than 10

Disposal Method: T01 - Treatment, Tank

Tons: 0.1638

> Click this hyperlink while viewing on your computer to access 4 additional CA HAZNET: record(s) in the EDR Site Report.

Additional Info:

TSDF Alt Name:

Year: 1997

Gen EPA ID: CAL000167676

Shipment Date: 19970729

Creation Date: 12/11/1997 0:00:00

Receipt Date: 19970806 Manifest ID: 96739265 Trans EPA ID: CAL000126258 Trans Name: Not reported Trans 2 EPA ID: Not reported Trans 2 Name: Not reported TSDF EPA ID: CAD008252405 Trans Name: Not reported TSDF Alt EPA ID: Not reported TSDF Alt Name: Not reported

352 - Other organic solids Waste Code Description:

Not reported RCRA Code: Meth Code: R01 - Recycler

Quantity Tons: 0.075 Waste Quantity: 150 Quantity Unit:

Additional Code 1: Not reported Additional Code 2: Not reported Additional Code 3: Not reported Additional Code 4: Not reported Additional Code 5: Not reported

19970515 Shipment Date: Creation Date: 12/4/1997 0:00:00 Receipt Date: 19970521 Manifest ID: 96407958 Trans EPA ID: CAL000126258 Trans Name: Not reported Trans 2 EPA ID: Not reported Not reported Trans 2 Name: TSDF EPA ID: Not reported Trans Name: Not reported TSDF Alt EPA ID: Not reported

Not reported

Direction Distance

**EDR ID Number** Elevation Site Database(s) **EPA ID Number** 

### RIVERSIDE COUNTY WASTE MANAGEMENT DEPT (Continued)

S113087926

Waste Code Description: 352 - Other organic solids

Not reported RCRA Code: Meth Code: R01 - Recycler

**Quantity Tons:** 0.1 Waste Quantity: 200 Quantity Unit:

Additional Code 1: Not reported Additional Code 2: Not reported Additional Code 3: Not reported Additional Code 4: Not reported Additional Code 5: Not reported

Additional Info:

2000 Year:

Gen EPA ID: CAL000167676

Shipment Date: 20000623

Creation Date: 9/11/2000 0:00:00 Receipt Date: 20000623 Manifest ID: 20221810 Trans EPA ID: CAD982403198 Trans Name: Not reported Trans 2 EPA ID: Not reported Not reported Trans 2 Name: CAT080013352 TSDF EPA ID: Trans Name: Not reported TSDF Alt EPA ID: CAT080013352

Waste Code Description: 221 - Waste oil and mixed oil

Not reported

RCRA Code: Not reported Meth Code: R01 - Recycler

**Quantity Tons:** 1.14 300 Waste Quantity: Quantity Unit: G

Additional Code 1: Not reported Additional Code 2: Not reported Additional Code 3: Not reported Additional Code 4: Not reported Additional Code 5: Not reported

Additional Info:

TSDF Alt Name:

Year: 1998

Gen EPA ID: CAL000167676

Shipment Date: 19980902

Creation Date: 11/2/1998 0:00:00 19980908 Receipt Date:

Manifest ID: 98279439 Trans EPA ID: ILD984908202 Not reported Trans Name: Trans 2 EPA ID: Not reported Not reported Trans 2 Name: CAT000613893 TSDF EPA ID: Trans Name: Not reported TSDF Alt EPA ID: Not reported TSDF Alt Name: Not reported

Direction Distance

**EDR ID Number** Elevation Site Database(s) **EPA ID Number** 

## RIVERSIDE COUNTY WASTE MANAGEMENT DEPT (Continued)

S113087926

Waste Code Description: 134 - Aqueous solution with <10% total organic residues

D006 RCRA Code:

H01 - Transfer Station Meth Code:

**Quantity Tons:** 0.042 Waste Quantity: 10 Quantity Unit: G

Additional Code 1: Not reported Additional Code 2: Not reported Additional Code 3: Not reported Additional Code 4: Not reported Additional Code 5: Not reported

Shipment Date: 19980716 Creation Date: 9/15/1998 0:00:00

Receipt Date: 19980724 Manifest ID: 98238595 Trans EPA ID: ILD984908202 Trans Name: Not reported Trans 2 EPA ID: Not reported Trans 2 Name: Not reported TSDF EPA ID: CAT000613893 Trans Name: Not reported TSDF Alt EPA ID: Not reported

Not reported 134 - Aqueous solution with <10% total organic residues Waste Code Description:

RCRA Code: D006

TSDF Alt Name:

Meth Code: T01 - Treatment, Tank

**Quantity Tons:** 0.1092 Waste Quantity: 26 Quantity Unit: G

Additional Code 1: Not reported Additional Code 2: Not reported Additional Code 3: Not reported Additional Code 4: Not reported Additional Code 5: Not reported

Shipment Date: 19980710 Creation Date: 9/15/1998 0:00:00 Receipt Date: 19980716 Manifest ID: 98181186

Trans EPA ID: ILD984908202 Trans Name: Not reported Trans 2 EPA ID: Not reported Trans 2 Name: Not reported TSDF EPA ID: CAT000613893 Trans Name: Not reported TSDF Alt EPA ID: CAT000613893 TSDF Alt Name: Not reported

Waste Code Description: 134 - Aqueous solution with <10% total organic residues

RCRA Code: D006

Meth Code: T01 - Treatment, Tank

Quantity Tons: 0.0546 Waste Quantity: 13 Quantity Unit: G

Not reported Additional Code 1: Additional Code 2: Not reported Additional Code 3: Not reported

Direction Distance Elevation

tance EDR ID Number vation Site Database(s) EPA ID Number

## RIVERSIDE COUNTY WASTE MANAGEMENT DEPT (Continued)

S113087926

Additional Code 4: Not reported Additional Code 5: Not reported

Shipment Date: 19980515 Creation Date: 7/15/1998 0:00:00 Receipt Date: 19980526 Manifest ID: 97364276 ILD984908202 Trans EPA ID: Trans Name: Not reported Trans 2 EPA ID: Not reported Trans 2 Name: Not reported TSDF EPA ID: CAD093459485 Trans Name: Not reported TSDF Alt EPA ID: CAD093459485 TSDF Alt Name: Not reported

Waste Code Description: 342 - Organic liquids with metals (see 121

RCRA Code: D006

Meth Code: H01 - Transfer Station

Quantity Tons:0.0417Waste Quantity:10Quantity Unit:G

Additional Code 1: Not reported Additional Code 2: Not reported Additional Code 3: Not reported Additional Code 4: Not reported Additional Code 5: Not reported

Shipment Date: 19980316 Creation Date: 5/26/1998 0:00:00 19980325 Receipt Date: Manifest ID: 97386489 Trans EPA ID: ILD984908202 Trans Name: Not reported Trans 2 EPA ID: Not reported Not reported Trans 2 Name: TSDF EPA ID: CAD093459485 Trans Name: Not reported TSDF Alt EPA ID: Not reported TSDF Alt Name: Not reported

Waste Code Description: 342 - Organic liquids with metals (see 121

RCRA Code: D006

Meth Code: H01 - Transfer Station

Quantity Tons:0.0583Waste Quantity:14Quantity Unit:G

Additional Code 1: Not reported Additional Code 2: Not reported Additional Code 3: Not reported Additional Code 4: Not reported Additional Code 5: Not reported

Additional Info:

Year: 1999

Gen EPA ID: CAL000167676

Shipment Date: 19991014

Creation Date: 11/22/1999 0:00:00

Direction Distance

Elevation Site Database(s) EPA ID Number

## RIVERSIDE COUNTY WASTE MANAGEMENT DEPT (Continued)

S113087926

**EDR ID Number** 

Receipt Date: 19991018 Manifest ID: 98114637 Trans EPA ID: CAT080012800 Trans Name: Not reported Trans 2 EPA ID: Not reported Not reported Trans 2 Name: TSDF EPA ID: CAD028409019 Trans Name: Not reported TSDF Alt EPA ID: Not reported TSDF Alt Name: Not reported

Waste Code Description: 241 - Tank bottom waste 251 Still bottoms with halogenated organics

RCRA Code: Not reported

Meth Code: T01 - Treatment, Tank

Quantity Tons: 0.7297
Waste Quantity: 175
Quantity Unit: G

Additional Code 1: Not reported Additional Code 2: Not reported Additional Code 3: Not reported Additional Code 4: Not reported Additional Code 5: Not reported

Additional Info:

Year: 2003

Gen EPA ID: CAL000167676

Shipment Date: 20030224

Creation Date: 5/18/2003 14:34:25

Receipt Date: 20030224 Manifest ID: 22433269 Trans EPA ID: TXR000050930 Trans Name: Not reported Trans 2 EPA ID: Not reported Trans 2 Name: Not reported TSDF EPA ID: CAT000613927 Not reported Trans Name: TSDF Alt EPA ID: CAT000613927 TSDF Alt Name: Not reported

Waste Code Description: 134 - Aqueous solution with <10% total organic residues

RCRA Code: Not reported

Meth Code: H01 - Transfer Station

Quantity Tons:0.063Waste Quantity:15Quantity Unit:G

Additional Code 1: Not reported
Additional Code 2: Not reported
Additional Code 3: Not reported
Additional Code 4: Not reported
Additional Code 5: Not reported

Shipment Date: 20030224

Creation Date: 5/18/2003 14:34:25

Direction Distance

**EDR ID Number** Elevation Site Database(s) **EPA ID Number** 

#### RIVERSIDE COUNTY WASTE MANAGEMENT DEPT (Continued)

S113087926

Trans 2 Name: Not reported TSDF EPA ID: CAT000613927 Trans Name: Not reported TSDF Alt EPA ID: CAT000613927 TSDF Alt Name: Not reported

Waste Code Description: 134 - Aqueous solution with <10% total organic residues

RCRA Code: D039

Meth Code: H01 - Transfer Station

**Quantity Tons:** 0.0168 Waste Quantity: **Quantity Unit:** G

Additional Code 1: Not reported Additional Code 2: Not reported Additional Code 3: Not reported Additional Code 4: Not reported Additional Code 5: Not reported

Additional Info:

Year: 2002

Gen EPA ID: CAL000167676

Shipment Date: 20021230 Creation Date: 4/1/2003 18:31:07 Receipt Date: 20021230 22201599 Manifest ID: Trans EPA ID: SCR000075150 Trans Name: Not reported Trans 2 EPA ID: Not reported Trans 2 Name: Not reported TSDF EPA ID: CAT000613927 Trans Name: Not reported TSDF Alt EPA ID: Not reported TSDF Alt Name: Not reported

Waste Code Description: 134 - Aqueous solution with <10% total organic residues

Not reported RCRA Code:

Meth Code: H01 - Transfer Station

Quantity Tons: 0.084 Waste Quantity: 20 Quantity Unit: G

Additional Code 1: Not reported Additional Code 2: Not reported Additional Code 3: Not reported Additional Code 4: Not reported Additional Code 5: Not reported

20021230 Shipment Date: Creation Date: 4/1/2003 18:31:07 Receipt Date: 20021230 Manifest ID: 22201599 Trans EPA ID: SCR000075150 Trans Name: Not reported Trans 2 EPA ID: Not reported Not reported Trans 2 Name: TSDF EPA ID: CAT000613927 Trans Name: Not reported TSDF Alt EPA ID: Not reported TSDF Alt Name: Not reported

Direction Distance

**EDR ID Number** Elevation Site Database(s) **EPA ID Number** 

## RIVERSIDE COUNTY WASTE MANAGEMENT DEPT (Continued)

S113087926

Waste Code Description: 134 - Aqueous solution with <10% total organic residues

D039 RCRA Code:

H01 - Transfer Station Meth Code:

**Quantity Tons:** 0.0168 Waste Quantity: Quantity Unit: G

Additional Code 1: Not reported Additional Code 2: Not reported Additional Code 3: Not reported Additional Code 4: Not reported Additional Code 5: Not reported

Shipment Date: 20021106 Creation Date: 2/7/2003 18:31:45 Receipt Date: 20021106 Manifest ID: 21939136 Trans EPA ID: SCR000075150 Trans Name: Not reported Trans 2 EPA ID: Not reported Trans 2 Name: Not reported TSDF EPA ID: CAT000613927 Trans Name: Not reported TSDF Alt EPA ID: Not reported TSDF Alt Name: Not reported

134 - Aqueous solution with <10% total organic residues Waste Code Description:

RCRA Code: D039

Meth Code: H01 - Transfer Station

Quantity Tons: 0.0168 Waste Quantity: Quantity Unit: G

Additional Code 1: Not reported Additional Code 2: Not reported Additional Code 3: Not reported Additional Code 4: Not reported Additional Code 5: Not reported

Shipment Date: 20021106 Creation Date: 2/7/2003 18:31:45 Receipt Date: 20021106 Manifest ID: 21939136 Trans EPA ID: SCR000075150 Trans Name: Not reported Trans 2 EPA ID: Not reported Trans 2 Name: Not reported TSDF EPA ID: CAT000613927 Trans Name: Not reported TSDF Alt EPA ID: Not reported TSDF Alt Name: Not reported

Waste Code Description: 134 - Aqueous solution with <10% total organic residues

RCRA Code: Not reported

Meth Code: H01 - Transfer Station

Quantity Tons: 0.084 Waste Quantity: 20 Quantity Unit: G

Not reported Additional Code 1: Additional Code 2: Not reported Additional Code 3: Not reported

Direction Distance Elevation

levation Site Database(s) EPA ID Number

# RIVERSIDE COUNTY WASTE MANAGEMENT DEPT (Continued)

S113087926

**EDR ID Number** 

Additional Code 4: Not reported Additional Code 5: Not reported

Shipment Date: 20021009

Creation Date: 2/18/2003 18:31:24

Receipt Date: 20021009 Manifest ID: 21705193 Trans EPA ID: CAD982444481 Trans Name: Not reported Trans 2 EPA ID: Not reported Trans 2 Name: Not reported TSDF EPA ID: CAD982444481 Trans Name: Not reported TSDF Alt EPA ID: Not reported TSDF Alt Name: Not reported

Waste Code Description: 512 - Other empty containers 30 gallons or more

RCRA Code: Not reported

Meth Code: H01 - Transfer Station

Quantity Tons:0.3Waste Quantity:600Quantity Unit:P

Additional Code 1: Not reported Additional Code 2: Not reported Additional Code 3: Not reported Additional Code 4: Not reported Additional Code 5: Not reported

Shipment Date: 20020930

Creation Date: 2/18/2003 18:31:24

Receipt Date: 20020930 Manifest ID: 21705405 Trans EPA ID: CAD982444481 Trans Name: Not reported Trans 2 EPA ID: Not reported Not reported Trans 2 Name: TSDF EPA ID: CAD982444481 Trans Name: Not reported TSDF Alt EPA ID: Not reported TSDF Alt Name: Not reported

Waste Code Description: 352 - Other organic solids

RCRA Code: Not reported

Meth Code: H01 - Transfer Station

Quantity Tons:0.7Waste Quantity:1400Quantity Unit:P

Additional Code 1:

Additional Code 2:

Additional Code 3:

Additional Code 4:

Additional Code 4:

Additional Code 5:

Not reported

Not reported

Not reported

Shipment Date: 20020410

Creation Date: 7/29/2002 18:38:23

 Receipt Date:
 20020410

 Manifest ID:
 21583095

 Trans EPA ID:
 SCR000075150

 Trans Name:
 Not reported

Direction Distance

**EDR ID Number** Elevation Site Database(s) **EPA ID Number** 

#### RIVERSIDE COUNTY WASTE MANAGEMENT DEPT (Continued)

S113087926

Trans 2 EPA ID: Not reported Not reported Trans 2 Name: TSDF EPA ID: CAT000613927 Trans Name: Not reported TSDF Alt EPA ID: Not reported Not reported TSDF Alt Name:

134 - Aqueous solution with <10% total organic residues Waste Code Description:

RCRA Code: Not reported

Meth Code: H01 - Transfer Station

Quantity Tons: 0.105 Waste Quantity: 25 Quantity Unit: G

Additional Code 1: Not reported Additional Code 2: Not reported Additional Code 3: Not reported Additional Code 4: Not reported Additional Code 5: Not reported

Additional Info:

2001 Year:

Gen EPA ID: CAL000167676

Shipment Date: 20010718 10/3/2001 0:00:00 Creation Date: Receipt Date: 20010718 Manifest ID: 21173892 Trans EPA ID: CAL000159893

Trans Name: Not reported Trans 2 EPA ID: Not reported Not reported Trans 2 Name: TSDF EPA ID: CAD008252405 Trans Name: Not reported CAD008252405 TSDF Alt EPA ID: Not reported TSDF Alt Name:

221 - Waste oil and mixed oil Waste Code Description:

RCRA Code: F002

Meth Code: R01 - Recycler **Quantity Tons:** 1.083 285 Waste Quantity: Quantity Unit: G

Additional Code 1: Not reported Additional Code 2: Not reported Additional Code 3: Not reported Additional Code 4: Not reported Additional Code 5: Not reported

Additional Info:

Year: 1996

Gen EPA ID: CAL000167676

Shipment Date: 19961219 5/30/1997 0:00:00 Creation Date: Receipt Date: 19961227 Manifest ID: 96408321 Trans EPA ID: CAL000159635 Trans Name: Not reported

Direction Distance

Elevation Site Database(s) EPA ID Number

# RIVERSIDE COUNTY WASTE MANAGEMENT DEPT (Continued)

S113087926

**EDR ID Number** 

Trans 2 EPA ID:

CAD982403198
Trans 2 Name:

Not reported

CAD008252405
Trans Name:

Not reported

TSDF Alt EPA ID:

TSDF Alt Name:

Not reported

Not reported

Not reported

Waste Code Description: 352 - Other organic solids

RCRA Code: Not reported
Meth Code: R01 - Recycler

Quantity Tons:0.2Waste Quantity:400Quantity Unit:P

Additional Code 1: Not reported Additional Code 2: Not reported Additional Code 3: Not reported Additional Code 4: Not reported Additional Code 5: Not reported Not reported

Shipment Date: 19960905

Creation Date: 5/30/1997 0:00:00

Receipt Date: 19960905 Manifest ID: 96035673 Trans EPA ID: CAD981376213 Trans Name: Not reported Trans 2 EPA ID: Not reported Trans 2 Name: Not reported TSDF EPA ID: CAT080025711 Trans Name: Not reported TSDF Alt EPA ID: Not reported TSDF Alt Name: Not reported

Waste Code Description: 221 - Waste oil and mixed oil

RCRA Code: Not reported
Meth Code: R01 - Recycler

Quantity Tons:0.76Waste Quantity:200Quantity Unit:G

Additional Code 1: Not reported Additional Code 2: Not reported Additional Code 3: Not reported Additional Code 4: Not reported Additional Code 5: Not reported Not reported

CERS:

Name: RIVERSIDE COUNTY DEH HAZARDOUS MATERIALS BRANCH MORENO VALLEY CONNEX

Address: 25241 COTTONWOOD AVE City, State, Zip: MORENO VALLEY, CA 92553

Site ID: 148354 CERS ID: 10423831

CERS Description: Chemical Storage Facilities

Evaluation:

Eval General Type: Compliance Evaluation Inspection

Eval Date: 09-27-2016

Violations Found: No

Eval Type: Routine done by local agency

Eval Notes: Not reported

Eval Division: Riverside County Department of Env Health

Direction Distance

Elevation Site Database(s) EPA ID Number

### RIVERSIDE COUNTY WASTE MANAGEMENT DEPT (Continued)

S113087926

**EDR ID Number** 

Eval Program: HW
Eval Source: CERS

Eval General Type: Compliance Evaluation Inspection

Eval Date: 09-27-2016

Violations Found: No

Eval Type: Routine done by local agency

Eval Notes: Not reported

Eval Division: Riverside County Department of Env Health

Eval Program: HMRRP Eval Source: CERS

Coordinates:

Site ID: 148354

Facility Name: Riverside County DEH Hazardous Materials Branch Moreno Valley Connex

Env Int Type Code: HWG
Program ID: 10423831
Coord Name: Not reported

Ref Point Type Desc: Center of a facility or station.

Latitude: 33.924510 Longitude: -117.220320

Affiliation:

Affiliation Type Desc: Identification Signer Entity Name: Lisa Mitchell Entity Title: Supervising EHS Affiliation Address: Not reported Affiliation City: Not reported Affiliation State: Not reported Affiliation Country: Not reported Affiliation Zip: Not reported Affiliation Phone: Not reported

Affiliation Type Desc: Operator

Entity Name: Riverside County DEH Hazardous Materials Mgmt. Branch

Entity Title: Not reported
Affiliation Address: Not reported
Affiliation City: Not reported
Affiliation State: Not reported
Affiliation Country: Not reported
Affiliation Zip: Not reported
Affiliation Phone: (951) 766-6524

Affiliation Type Desc: Environmental Contact

Entity Name: Lisa Mitchell Entity Title: Not reported

Affiliation Address: 800 S. Sanderson Ave., #102

Affiliation City: Hemet
Affiliation State: CA

Affiliation Country: Not reported
Affiliation Zip: 92545
Affiliation Phone: Not reported

Affiliation Type Desc: Facility Mailing Address
Entity Name: Mailing Address
Entity Title: Not reported

Direction Distance

**EDR ID Number** Elevation Site Database(s) **EPA ID Number** 

#### RIVERSIDE COUNTY WASTE MANAGEMENT DEPT (Continued)

S113087926

Affiliation Address: 800 South Sanderson Ave., #102

Affiliation City: Hemet Affiliation State: CA Affiliation Country: Not reported Affiliation Zip: 92545 Affiliation Phone: Not reported

Affiliation Type Desc: Legal Owner

Entity Name: County of Riverside DEH

**Entity Title:** Not reported

Affiliation Address: 4065 County Circle Dr.

Affiliation City: Riverside Affiliation State: CA

Affiliation Country: **United States** Affiliation Zip: 92503

Affiliation Phone: (951) 358-5055

**CUPA District** Affiliation Type Desc:

Entity Name: Riverside Cnty Env Health

Entity Title: Not reported

Affiliation Address: 4065 County Circle Drive, Room 104

Affiliation City: Riverside Affiliation State: CA Affiliation Country: Not reported Affiliation Zip: 92503 (951) 358-5055 Affiliation Phone:

Affiliation Type Desc: **Document Preparer** 

**Entity Name:** Kacey Gill Entity Title: Not reported Affiliation Address: Not reported Affiliation City: Not reported Affiliation State: Not reported Affiliation Country: Not reported Not reported Affiliation Zip: Affiliation Phone: Not reported

Affiliation Type Desc: Parent Corporation

Riverside County DEH Hazardous Materials Branch **Entity Name:** 

Entity Title: Not reported Not reported Affiliation Address: Affiliation City: Not reported Affiliation State: Not reported Affiliation Country: Not reported Not reported Affiliation Zip: Affiliation Phone: Not reported

COUNTY OF RIVERSIDE FLEET SERVICES Name:

Address: 25241 COTTONWOOD AVE City,State,Zip: MORENO VALLEY, CA 92553

Site ID: CERS ID: 10316008

**CERS** Description: Chemical Storage Facilities

Violations:

Site ID:

Site Name: County Of Riverside Fleet Services

Distance

Elevation Site Database(s) EPA ID Number

# RIVERSIDE COUNTY WASTE MANAGEMENT DEPT (Continued)

S113087926

**EDR ID Number** 

Violation Date: 1/3/2018

Citation: HSC 6.67 25270.4.5(a) - California Health and Safety Code, Chapter

6.67, Section(s) 25270.4.5(a)

Violation Description: Failure to regularly inspect aboveground valves, piping, and

appurtenances.

Violation Notes: Returned to compliance on 01/09/2018.
Violation Division: Riverside County Department of Env Health

Violation Program: APSA Violation Source: CERS

Site ID: 22092

Site Name: County Of Riverside Fleet Services

Violation Date: 1/3/2018

Citation: HSC 6.5 25250.22 - California Health and Safety Code, Chapter 6.5,

Section(s) 25250.22

Violation Description: Failure to properly manage used oil and/or fuel filters in accordance

with the requirements.

Violation Notes: Returned to compliance on 01/09/2018.
Violation Division: Riverside County Department of Env Health

Violation Program: HW
Violation Source: CERS

Site ID: 22092

Site Name: County Of Riverside Fleet Services

Violation Date: 1/3/2018

Citation: HSC 6.67 25270.4.5(a) - California Health and Safety Code, Chapter

6.67, Section(s) 25270.4.5(a)

Violation Description: Failure to comply with one or more of the following requirements: 1.

Have record of inspections and integrity tests signed by the appropriate supervisor or inspector. 2. Keep written procedures and records of inspections and integrity tests for at least three years.

3. Keep comparison records.

Violation Notes: Returned to compliance on 01/09/2018.
Violation Division: Riverside County Department of Env Health

Violation Program: APSA Violation Source: CERS

Evaluation:

Eval General Type: Compliance Evaluation Inspection

Eval Date: 01-03-2018

Violations Found: No

Eval Type: Routine done by local agency

Eval Notes: Not reported

Eval Division: Riverside County Department of Env Health

Eval Program: HMRRP Eval Source: CERS

Eval General Type: Compliance Evaluation Inspection

Eval Date: 01-03-2018 Violations Found: Yes

Eval Type: Routine done by local agency

Eval Notes: Not reported

Eval Division: Riverside County Department of Env Health

Eval Program: APSA Eval Source: CERS

Eval General Type: Other/Unknown

Direction Distance

Elevation Site Database(s) EPA ID Number

# RIVERSIDE COUNTY WASTE MANAGEMENT DEPT (Continued)

S113087926

**EDR ID Number** 

Eval Date: 01-09-2018

Violations Found: No

Eval Type: Other, not routine, done by local agency

Eval Notes: Not reported

Eval Division: Riverside County Department of Env Health

Eval Program: APSA Eval Source: CERS

Eval General Type: Compliance Evaluation Inspection

Eval Date: 08-08-2013

Violations Found: No

Eval Type: Routine done by local agency

Eval Notes: Not reported

Eval Division: Riverside County Department of Env Health

Eval Program: APSA Eval Source: CERS

Eval General Type: Compliance Evaluation Inspection

Eval Date: 09-11-2014

Violations Found: No

Eval Type: Routine done by local agency

Eval Notes: Not reported

Eval Division: Riverside County Department of Env Health

Eval Program: HMRRP Eval Source: CERS

Eval General Type: Compliance Evaluation Inspection

Eval Date: 01-03-2018 Violations Found: Yes

Eval Type: Routine done by local agency

Eval Notes: Not reported

Eval Division: Riverside County Department of Env Health

Eval Program: HW
Eval Source: CERS

Eval General Type: Other/Unknown Eval Date: 01-09-2018

Violations Found: No

Eval Type: Other, not routine, done by local agency

Eval Notes: Not reported

Eval Division: Riverside County Department of Env Health

Eval Program: HW Eval Source: CERS

Eval General Type: Compliance Evaluation Inspection

Eval Date: 09-11-2014

Violations Found: No

Eval Type: Routine done by local agency

Eval Notes: Not reported

Eval Division: Riverside County Department of Env Health

Eval Program: HW
Eval Source: CERS

Coordinates:

Site ID: 22092

Facility Name: County Of Riverside Fleet Services

Env Int Type Code: HWG

Direction Distance

Elevation Site Database(s) EPA ID Number

### RIVERSIDE COUNTY WASTE MANAGEMENT DEPT (Continued)

S113087926

**EDR ID Number** 

Program ID: 10316008 Coord Name: Not reported

Ref Point Type Desc: Center of a facility or station.

Latitude: 33.924510 Longitude: -117.220320

Affiliation:

Affiliation Type Desc: **Document Preparer** Entity Name: Alex Boyajian **Entity Title:** Not reported Affiliation Address: Not reported Affiliation City: Not reported Affiliation State: Not reported Affiliation Country: Not reported Not reported Affiliation Zip: Affiliation Phone: Not reported

Affiliation Type Desc:

Entity Name:

County of Riverside
Entity Title:

Not reported
Affiliation Address:

4293 Orange St.
Affiliation City:

Riverside

Affiliation State: CA

Affiliation Country: United States
Affiliation Zip: 92501

Affiliation Phone: (951) 955-4650

Affiliation Type Desc: Parent Corporation

Entity Name: County of Riverside Fleet Services

Entity Title: Not reported
Affiliation Address: Not reported
Affiliation City: Not reported
Affiliation State: Not reported
Affiliation Country: Not reported
Affiliation Zip: Not reported
Affiliation Phone: Not reported

Affiliation Type Desc: Environmental Contact

Entity Name: Alex Boyajian
Entity Title: Not reported
Affiliation Address: 4293 Orange St.
Affiliation City: Riverside

Affiliation State: CA
Affiliation Country: Not reported

Affiliation Zip: 92501
Affiliation Phone: Not reported

Affiliation Type Desc: Operator Entity Name: Jason Lawson Entity Title: Not reported Not reported Affiliation Address: Affiliation City: Not reported Affiliation State: Not reported Affiliation Country: Not reported Affiliation Zip: Not reported Affiliation Phone: (951) 413-2782

Direction Distance

**EDR ID Number** Elevation Site Database(s) **EPA ID Number** 

#### RIVERSIDE COUNTY WASTE MANAGEMENT DEPT (Continued)

S113087926

Affiliation Type Desc: **CUPA District** 

Riverside Cnty Env Health **Entity Name:** 

Entity Title: Not reported

Affiliation Address: 4065 County Circle Drive, Room 104

Affiliation City: Riverside Affiliation State: CA Affiliation Country: Not reported

Affiliation Zip: 92503

Affiliation Phone: (951) 358-5055

Affiliation Type Desc: **Facility Mailing Address** 

Entity Name: Mailing Address Entity Title: Not reported Affiliation Address: 4293 Orange St. Affiliation City: Riverside Affiliation State: CA

Affiliation Country: Not reported Affiliation Zip: 925p1 Affiliation Phone: Not reported

Affiliation Type Desc: Identification Signer Entity Name: Alex Boyajian

Entity Title: Fleet Operations Manager

Affiliation Address: Not reported Not reported Affiliation City: Affiliation State: Not reported Affiliation Country: Not reported Affiliation Zip: Not reported Affiliation Phone: Not reported

Affiliation Type Desc: Property Owner Entity Name: County of Riverside Entity Title: Not reported Affiliation Address: 4293 Orange St. riverside Affiliation City:

Affiliation State:

Affiliation Country: **United States** Affiliation Zip: 92501 (951) 955-4650 Affiliation Phone:

### HWTS:

Name: RIVERSIDE COUNTY WASTE MANAGEMENT DEPT

Address: 25241 COTTONWOOD AVE

Address 2: Not reported

MORENO VALLEY, CA 925530000 City, State, Zip:

EPA ID: CAL000167676 11/18/2002 Inactive Date: Create Date: 06/21/1995 Last Act Date: 10/22/2003

Mailing Name: MICHAEL HARRISON Mailing Address: 14310 FREDRICK ST

Mailing Address 2: Not reported

Mailing City, State, Zip: MORENO VALLEY, CA 92553

Owner Name: RIVERSIDE COUNTY WASTE MGMT

Owner Address: 14310 FREDERICK Owner Address 2: Not reported

Direction Distance

**EDR ID Number** Elevation Site Database(s) **EPA ID Number** 

## RIVERSIDE COUNTY WASTE MANAGEMENT DEPT (Continued)

S113087926

Owner City, State, Zip: MORENO VALLEY, CA 925530000 M HICKMAN/PROGRAM COORDINATOR Contact Name:

Contact Address: 14310 FREDERICK Contact Address 2: Not reported

City, State, Zip: MORENO VALLEY, CA 925530000

NAICS:

EPA ID: CAL000167676

Create Date: 2002-03-14 16:36:28.000

NAICS Code: 5622

NAICS Description: Waste Treatment and Disposal

Issued EPA ID Date: 1995-06-21 00:00:00 Inactive Date: 2002-11-18 00:00:00

Facility Name: RIVERSIDE COUNTY WASTE MANAGEMENT DEPT

Facility Address: 25241 COTTONWOOD AVE

Facility Address 2: Not reported Facility City: MORENO VALLEY Facility County: Not reported

Facility State: CA

Facility Zip: 925530000

EPA ID: CAL000167676

Create Date: 2003-10-23 15:27:19.000

NAICS Code:

NAICS Description: Other General Government Support

Issued EPA ID Date: 1995-06-21 00:00:00 Inactive Date: 2002-11-18 00:00:00

Facility Name: RIVERSIDE COUNTY WASTE MANAGEMENT DEPT

Facility Address: 25241 COTTONWOOD AVE

Facility Address 2: Not reported MORENO VALLEY Facility City: Facility County: Not reported

Facility State: CA

925530000 Facility Zip:

**DRYCLEAN WEST INC** DRYCLEANERS S121699855 N/A

WNW 13373 PERRIS BLVD # E-406 1/8-1/4 **MORENO VALLEY, CA 92553** 

0.131 mi. 692 ft.

Relative: DRYCLEAN SOUTH COAST:

Higher DRYCLEAN WEST INC Name: 13373 PERRIS BLVD # E-406 Address: Actual: City, State, Zip: MORENO VALLEY, CA 92553 1594 ft.

Facility ID: 83708 Application Number: 243792 Permit Number: D36972 Status:

Representative Name: STEVEN MATEO 714 2477181 Representative Telephone: Permit Status: INACT\_NR **BCAT Number:** 000234

**BCAT Description:** DRY CLEANING EQUIP PERCHLOROETHYLENE

**CCAT Number:** 

VAPOR RECOVERY UNIT COMPRESS & CONDENSE **CCAT Description:** 

**UTM East:** 479.1000061

Direction Distance

Elevation Site Database(s) EPA ID Number

**DRYCLEAN WEST INC (Continued)** 

S121699855

**EDR ID Number** 

UTM North: 3753.8000488

B10 MORENO II BOOSTER RCRA NonGen / NLR 1024777026
WSW 24999 COTTONWOOD AVE CAC002996963

1/8-1/4 MORENO VALLEY, CA 92553

0.141 mi.

743 ft. Site 1 of 3 in cluster B
Relative: RCRA NonGen / NLR:

Higher Date Form Received by Agency: 2019-01-17 00:00:00.0

Actual: Handler Name: MORENO II BOOSTER

1592 ft. Handler Address: 24999 COTTONWOOD AVE Handler City, State, Zip: MORENO VALLEY, CA 92553

 EPA ID:
 CAC002996963

 Contact Name:
 ANDREA SAAVEDRA

 Contact Address:
 PO BOX 8300

 Contact City, State, Zip:
 PERRIS, CA 92572

 Contact Telephone:
 951-928-3777

 Contact Fax:
 Not reported

Contact Email: SAAVEDRA@EMWD.ORG

Contact Title: Not reported EPA Region: 09

Land Type: Not reported

Federal Waste Generator Description: Not a generator, verified

Non-Notifier: Not reported Biennial Report Cycle: Not reported Accessibility: Not reported Active Site Indicator: Handler Activities State District Owner: Not reported State District: Not reported Mailing Address: PO BOX 8300 Mailing City, State, Zip: **PERRIS, CA 92572** 

Owner Name: EASTERN MUNICIPAL WATER DISTRICT

Owner Type: Other

Operator Name: ANDREA SAAVEDRA
Operator Type: Other

Short-Term Generator Activity: No Importer Activity: No Mixed Waste Generator: No Transporter Activity: No Transfer Facility Activity: No Recycler Activity with Storage: No Small Quantity On-Site Burner Exemption: No Smelting Melting and Refining Furnace Exemption: Nο **Underground Injection Control:** No Off-Site Waste Receipt: No Universal Waste Indicator: Yes Universal Waste Destination Facility: Yes Federal Universal Waste: No Active Site Fed-Reg Treatment Storage and Disposal Facility:

Active Site Fed-Reg Treatment Storage and Disposal Facility:
Active Site Converter Treatment storage and Disposal Facility:
Active Site State-Reg Treatment Storage and Disposal Facility:
Not reported
Not reported

Active Site State-Reg Handler: --

Federal Facility Indicator: Not reported

Hazardous Secondary Material Indicator: N

Sub-Part K Indicator: Not reported

Commercial TSD Indicator: No

Treatment Storage and Disposal Type: Not reported

Distance Elevation Site EDR ID Number

Database(s) EPA ID Number

MORENO II BOOSTER (Continued)

1024777026

2018 GPRA Permit Baseline:Not on the Baseline2018 GPRA Renewals Baseline:Not on the BaselinePermit Renewals Workload Universe:Not reportedPermit Workload Universe:Not reportedPermit Progress Universe:Not reportedPost-Closure Workload Universe:Not reportedClosure Workload Universe:Not reported

202 GPRA Corrective Action Baseline:

Corrective Action Workload Universe:

Subject to Corrective Action Universe:

No
Non-TSDFs Where RCRA CA has Been Imposed Universe:

TSDFs Potentially Subject to CA Under 3004 (u)/(v) Universe:

No
TSDFs Only Subject to CA under Discretionary Auth Universe:

No

Corrective Action Priority Ranking: No NCAPS ranking

Environmental Control Indicator:

Institutional Control Indicator:

Human Exposure Controls Indicator:

Groundwater Controls Indicator:

N/A

Operating TSDF Universe:

Full Enforcement Universe:

Not reported

Not reported

Significant Non-Complier Universe: No Unaddressed Significant Non-Complier Universe: No Addressed Significant Non-Complier Universe: No Significant Non-Complier With a Compliance Schedule Universe: No

Financial Assurance Required: Not reported

Handler Date of Last Change: 2019-02-22 19:40:09.0

Recognized Trader-Importer:

Recognized Trader-Exporter:

No
Importer of Spent Lead Acid Batteries:

No
Exporter of Spent Lead Acid Batteries:

No
Recycler Activity Without Storage:

No
Manifest Broker:

No
Sub-Part P Indicator:

No

Handler - Owner Operator:

Owner/Operator Indicator: Owner

Owner/Operator Name: EASTERN MUNICIPAL WATER DISTRICT

Legal Status: Other Date Became Current: Not reported Date Ended Current: Not reported Owner/Operator Address: PO BOX 8300 Owner/Operator City, State, Zip: **PERRIS, CA 92572** Owner/Operator Telephone: 951-928-3777 Owner/Operator Telephone Ext: Not reported Owner/Operator Fax: Not reported Owner/Operator Email: Not reported

Owner/Operator Indicator: Operator

Owner/Operator Name: ANDREA SAAVEDRA

Legal Status:OtherDate Became Current:Not reportedDate Ended Current:Not reportedOwner/Operator Address:PO BOX 8300Owner/Operator City,State,Zip:PERRIS, CA 92572Owner/Operator Telephone:951-928-3777Owner/Operator Telephone Ext:Not reported

MAP FINDINGS Map ID Direction

Distance

**EDR ID Number** Elevation Site Database(s) **EPA ID Number** 

**MORENO II BOOSTER (Continued)** 1024777026

Owner/Operator Fax: Not reported Owner/Operator Email: Not reported

Historic Generators:

Receive Date: 2019-01-17 00:00:00.0

MORENO II BOOSTER Handler Name:

Federal Waste Generator Description: Not a generator, verified

State District Owner: Not reported

Large Quantity Handler of Universal Waste: No Recognized Trader Importer: No Recognized Trader Exporter: No Spent Lead Acid Battery Importer: No Spent Lead Acid Battery Exporter: No Current Record: Yes

Non Storage Recycler Activity: Not reported Electronic Manifest Broker: Not reported

List of NAICS Codes and Descriptions:

NAICS Code: 221310

NAICS Description: WATER SUPPLY AND IRRIGATION SYSTEMS

Facility Has Received Notices of Violations:

Violations: No Violations Found

**Evaluation Action Summary:** 

Evaluations: No Evaluations Found

B11 **EMWD MORENO #2 PUMPING PLANT CERS HAZ WASTE** S101589980

**WSW** 24999 COTTONWOOD AVE **SWEEPS UST** N/A 1/8-1/4 **MORENO VALLEY, CA 92343 CA FID UST** 

0.141 mi. ЕМІ 743 ft. Site 2 of 3 in cluster B **CERS** 

Relative: CERS HAZ WASTE:

Higher EMWD MORENO II PUMPING PLANT Name:

Address: 24999 COTTONWOOD AVE Actual: City,State,Zip: MORENO VALLEY, CA 92553 1592 ft.

Site ID: 114516 CERS ID: 10316038

Hazardous Waste Generator **CERS** Description:

SWEEPS UST:

**EMWD MORENO #2 PUMPING PLANT** Name:

Address: 24999 COTTONWOOD AVE

City: MORENO VALLEY

Status: Active Comp Number: 30920 Number:

Board Of Equalization: 44-018137 Referral Date: 10-29-92 Action Date: 10-29-92 Created Date: 02-29-88 Owner Tank Id: 000434

SWRCB Tank Id: 33-000-030920-000001

Direction Distance

**EDR ID Number** Elevation Site Database(s) **EPA ID Number** 

#### **EMWD MORENO #2 PUMPING PLANT (Continued)**

S101589980

Tank Status: 150 Capacity: Active Date: 10-29-92 Tank Use: OIL STG: W

WASTE OIL Content:

Number Of Tanks:

CA FID UST:

Facility ID: 33002020 UTNKA Regulated By: Regulated ID: 00030920 Cortese Code: Not reported SIC Code: Not reported Facility Phone: Not reported Mail To: Not reported

Mailing Address: 24500 SAN JACINTO

Mailing Address 2: Not reported

**MORENO VALLEY 92343** Mailing City, St, Zip:

Not reported Contact: Contact Phone: Not reported Not reported **DUNs Number:** NPDES Number: Not reported EPA ID: Not reported Not reported Comments: Status: Active

EMI:

EASTERN MUNICIPAL WATER DISTRICT Name:

Address: 24999 COTTONWOOD AVE City, State, Zip: MORENO VALLEY, CA

Year: 2005 County Code: 33 SC Air Basin: Facility ID: 70282 Air District Name: SC SIC Code: 4941

SOUTH COAST AQMD Air District Name:

Community Health Air Pollution Info System: Not reported Not reported Consolidated Emission Reporting Rule: Total Organic Hydrocarbon Gases Tons/Yr: 1.14 Reactive Organic Gases Tons/Yr: .104196 Carbon Monoxide Emissions Tons/Yr: 1.153

NOX - Oxides of Nitrogen Tons/Yr: .692 SOX - Oxides of Sulphur Tons/Yr: .00506 Particulate Matter Tons/Yr: .08445 Part. Matter 10 Micrometers and Smllr Tons/Yr:.0839433

EASTERN MUNICIPAL WATER DISTRICT Name:

24999 COTTONWOOD AVE Address: City,State,Zip: MORENO VALLEY, CA 92343

2006 Year: County Code: 33 SC Air Basin: Facility ID: 70282 Air District Name: SC

Direction Distance

Elevation Site Database(s) EPA ID Number

# EMWD MORENO #2 PUMPING PLANT (Continued)

S101589980

**EDR ID Number** 

SIC Code: 4941

Air District Name: SOUTH COAST AQMD

Community Health Air Pollution Info System: Not reported Consolidated Emission Reporting Rule: Not reported

Total Organic Hydrocarbon Gases Tons/Yr: 14.03719912472647702

Reactive Organic Gases Tons/Yr: 1.283
Carbon Monoxide Emissions Tons/Yr: 2.953
NOX - Oxides of Nitrogen Tons/Yr: 1.745
SOX - Oxides of Sulphur Tons/Yr: .004
Particulate Matter Tons/Yr: .07
Part. Matter 10 Micrometers and Smllr Tons/Yr:.06958

Name: EASTERN MUNICIPAL WATER DISTRICT

Address: 24999 COTTONWOOD AVE City, State, Zip: MORENO VALLEY, CA

 Year:
 2007

 County Code:
 33

 Air Basin:
 SC

 Facility ID:
 70282

 Air District Name:
 SC

 SIC Code:
 4941

Air District Name: SOUTH COAST AQMD

Community Health Air Pollution Info System: Not reported Consolidated Emission Reporting Rule: Not reported

Total Organic Hydrocarbon Gases Tons/Yr: 14.03719912472647702

Reactive Organic Gases Tons/Yr: 1.283
Carbon Monoxide Emissions Tons/Yr: 2.953
NOX - Oxides of Nitrogen Tons/Yr: 1.745
SOX - Oxides of Sulphur Tons/Yr: .004
Particulate Matter Tons/Yr: .07
Part. Matter 10 Micrometers and Smllr Tons/Yr:.06958

Name: EASTERN MUNICIPAL WATER DISTRICT

Address: 24999 COTTONWOOD AVE City, State, Zip: MORENO VALLEY, CA 92557

 Year:
 2008

 County Code:
 33

 Air Basin:
 SC

 Facility ID:
 70282

 Air District Name:
 SC

 SIC Code:
 4941

Air District Name: SOUTH COAST AQMD

Community Health Air Pollution Info System: Not reported Consolidated Emission Reporting Rule: Not reported

Total Organic Hydrocarbon Gases Tons/Yr: 8.315098468271334792

Reactive Organic Gases Tons/Yr: .76
Carbon Monoxide Emissions Tons/Yr: 2.15
NOX - Oxides of Nitrogen Tons/Yr: 1.06
SOX - Oxides of Sulphur Tons/Yr: .004695
Particulate Matter Tons/Yr: .07
Part. Matter 10 Micrometers and Smllr Tons/Yr:.06958

Address: 24999 COTTONWOOD AVE City, State, Zip: MORENO VALLEY, CA 92557

EASTERN MUNICIPAL WATER DISTRICT

Year: 2012 County Code: 33

Name:

Direction Distance

Elevation Site Database(s) EPA ID Number

# EMWD MORENO #2 PUMPING PLANT (Continued)

S101589980

**EDR ID Number** 

Air Basin: SC
Facility ID: 70282
Air District Name: SC
SIC Code: 4941

Air District Name: SOUTH COAST AQMD

Community Health Air Pollution Info System: Not reported Consolidated Emission Reporting Rule: Not reported Total Organic Hydrocarbon Gases Tons/Yr: 3.0173960613 Reactive Organic Gases Tons/Yr: 0.27579 Carbon Monoxide Emissions Tons/Yr: 4.01657 NOX - Oxides of Nitrogen Tons/Yr: 0.28794 SOX - Oxides of Sulphur Tons/Yr: 0.00409 Particulate Matter Tons/Yr: 0.06825 Part. Matter 10 Micrometers and Smllr Tons/Yr:0.0678405

Name: EASTERN MUNICIPAL WATER DISTRICT

Address: 24999 COTTONWOOD AVE City, State, Zip: MORENO VALLEY, CA 92557

 Year:
 2013

 County Code:
 33

 Air Basin:
 SC

 Facility ID:
 70282

 Air District Name:
 SC

 SIC Code:
 4941

Air District Name: SOUTH COAST AQMD

Community Health Air Pollution Info System: Not reported Consolidated Emission Reporting Rule: Not reported Total Organic Hydrocarbon Gases Tons/Yr: 3.0549234136 Reactive Organic Gases Tons/Yr: 0.27922 Carbon Monoxide Emissions Tons/Yr: 4.06659 NOX - Oxides of Nitrogen Tons/Yr: 0.29176 SOX - Oxides of Sulphur Tons/Yr: 0.00414 Particulate Matter Tons/Yr: 0.0691 Part. Matter 10 Micrometers and Smllr Tons/Yr:0.0686854

Name: EASTERN MUNICIPAL WATER DISTRICT

Address: 24999 COTTONWOOD AVE City,State,Zip: MORENO VALLEY, CA 92557

 Year:
 2014

 County Code:
 33

 Air Basin:
 SC

 Facility ID:
 70282

 Air District Name:
 SC

 SIC Code:
 4941

Air District Name: SOUTH COAST AQMD

Community Health Air Pollution Info System:
Consolidated Emission Reporting Rule:
Not reported
Not reported
O.16970998926
Reactive Organic Gases Tons/Yr:
O.0158
Corbon Menovide Emissions Tons/Yr:
1,70512

Carbon Monoxide Emissions Tons/Yr: 1.79512

NOX - Oxides of Nitrogen Tons/Yr: 0.2649

SOX - Oxides of Sulphur Tons/Yr: 0.00463

Particulate Matter Tons/Yr: 0.07725

Part. Matter 10 Micrometers and Smllr Tons/Yr:0.0767865

Name: EASTERN MUNICIPAL WATER DISTRICT

Address: 24999 COTTONWOOD AVE

Direction Distance

Elevation Site Database(s) EPA ID Number

### **EMWD MORENO #2 PUMPING PLANT (Continued)**

S101589980

**EDR ID Number** 

City, State, Zip: MORENO VALLEY, CA 92557

 Year:
 2015

 County Code:
 33

 Air Basin:
 SC

 Facility ID:
 70282

 Air District Name:
 SC

 SIC Code:
 4941

Air District Name: SOUTH COAST AQMD

Community Health Air Pollution Info System: Not reported Consolidated Emission Reporting Rule: Not reported Total Organic Hydrocarbon Gases Tons/Yr: 0.079005759635 Reactive Organic Gases Tons/Yr: 0.02162607 Carbon Monoxide Emissions Tons/Yr: 0.6432595 NOX - Oxides of Nitrogen Tons/Yr: 0.21270262 SOX - Oxides of Sulphur Tons/Yr: 0.001692 Particulate Matter Tons/Yr: 0.0282 Part. Matter 10 Micrometers and Smllr Tons/Yr:0.0280308

Name: EASTERN MUNICIPAL WATER DISTRICT

Address: 24999 COTTONWOOD AVE City,State,Zip: MORENO VALLEY, CA 92557

 Year:
 2017

 County Code:
 33

 Air Basin:
 SC

 Facility ID:
 70282

 Air District Name:
 SC

 SIC Code:
 4941

Air District Name: SOUTH COAST AQMD

Community Health Air Pollution Info System: Not reported Consolidated Emission Reporting Rule: Not reported Total Organic Hydrocarbon Gases Tons/Yr: 0.15091299678 Reactive Organic Gases Tons/Yr: 0.01405 Carbon Monoxide Emissions Tons/Yr: 0.46 NOX - Oxides of Nitrogen Tons/Yr: 0.06 SOX - Oxides of Sulphur Tons/Yr: 0.002951 Particulate Matter Tons/Yr: 0.04 Part. Matter 10 Micrometers and Smllr Tons/Yr:0.03976

Name: EASTERN MUNICIPAL WATER DISTRICT

Address: 24999 COTTONWOOD AVE City,State,Zip: MORENO VALLEY, CA 92557

 Year:
 2018

 County Code:
 33

 Air Basin:
 SC

 Facility ID:
 70282

 Air District Name:
 SC

 SIC Code:
 4941

Air District Name: SOUTH COAST AQMD

Community Health Air Pollution Info System: Not reported Not reported Consolidated Emission Reporting Rule: Total Organic Hydrocarbon Gases Tons/Yr: 0.15460580021 Reactive Organic Gases Tons/Yr: 0.0143938 Carbon Monoxide Emissions Tons/Yr: 0.463775 NOX - Oxides of Nitrogen Tons/Yr: 0.0713469 SOX - Oxides of Sulphur Tons/Yr: 0.002967 Particulate Matter Tons/Yr: 0.04945 Part. Matter 10 Micrometers and Smllr Tons/Yr:0.0491533

Direction Distance

**EDR ID Number** Elevation Site Database(s) **EPA ID Number** 

### **EMWD MORENO #2 PUMPING PLANT (Continued)**

S101589980

CERS:

EMWD MORENO II PUMPING PLANT Name:

24999 COTTONWOOD AVE Address: City,State,Zip: MORENO VALLEY, CA 92553

Site ID: 114516 CERS ID: 10316038

CERS Description: Chemical Storage Facilities

Evaluation:

Eval General Type: Compliance Evaluation Inspection

Eval Date: 09-15-2015 Violations Found: No

Eval Type: Routine done by local agency

**Eval Notes:** Not reported

Riverside County Department of Env Health **Eval Division:** 

Eval Program: **HMRRP** Eval Source: **CERS** 

Affiliation:

Affiliation Type Desc: Parent Corporation

Eastern Municipal Water District Entity Name:

Entity Title: Not reported Affiliation Address: Not reported Affiliation City: Not reported Affiliation State: Not reported Affiliation Country: Not reported Not reported Affiliation Zip: Affiliation Phone: Not reported

**CUPA** District Affiliation Type Desc:

Entity Name: Riverside Cnty Env Health

**Entity Title:** Not reported

Affiliation Address: 4065 County Circle Drive, Room 104

Affiliation City: Riverside Affiliation State: CA Affiliation Country: Not reported Affiliation Zip: 92503 Affiliation Phone: (951) 358-5055

Affiliation Type Desc: **Document Preparer** Entity Name: Andrew Stewart **Entity Title:** Not reported Affiliation Address: Not reported Not reported Affiliation City: Not reported Affiliation State: Affiliation Country: Not reported Affiliation Zip: Not reported Affiliation Phone: Not reported

Affiliation Type Desc: Identification Signer Entity Name: Doug Edwards

Entity Title: **Environmental Services Manager** 

Affiliation Address: Not reported Affiliation City: Not reported Affiliation State: Not reported Affiliation Country: Not reported Affiliation Zip: Not reported

Direction Distance Elevation

Site Database(s) **EPA ID Number** 

### **EMWD MORENO #2 PUMPING PLANT (Continued)**

S101589980

**EDR ID Number** 

Affiliation Phone: Not reported

Affiliation Type Desc: Property Owner

Entity Name: Eastern Municipal Water District

**Entity Title:** Not reported Affiliation Address: PO Box 8300 Affiliation City: Perris Affiliation State: CA

Affiliation Country: **United States** Affiliation Zip: 92582

(951) 928-3777 Affiliation Phone:

Affiliation Type Desc: **Environmental Contact** Entity Name: **DOUG EDWARDS** Entity Title: Not reported Affiliation Address: PO Box 8300 Affiliation City: Perris

Affiliation State: CA

Affiliation Country: Not reported 92572 Affiliation Zip: Affiliation Phone: Not reported

Affiliation Type Desc: Facility Mailing Address

Entity Name: Mailing Address Entity Title: Not reported PO Box 8300 Affiliation Address: Affiliation City: Perris Affiliation State: CA

Affiliation Country: Not reported Affiliation Zip: 92572-8300 Affiliation Phone: Not reported

Affiliation Type Desc: Operator

**Entity Name:** Eastern Municipal Water District

Entity Title: Not reported Affiliation Address: Not reported Affiliation City: Not reported Affiliation State: Not reported Affiliation Country: Not reported Affiliation Zip: Not reported Affiliation Phone: (951) 928-3777

Affiliation Type Desc: Legal Owner

Entity Name: Eastrn Municipal Water District

Entity Title: Not reported Affiliation Address: PO Box 8300 Affiliation City: Perris Affiliation State: CA

**United States** Affiliation Country: Affiliation Zip: 92572-8300 Affiliation Phone: (909) 928-3777

EASTERN MUNICIPAL WATER DISTRICT Name:

Address: 24999 COTTONWOOD AVE City, State, Zip: MORENO VALLEY, CA 92553

Site ID: 465764

Direction Distance

**EDR ID Number** Elevation Site Database(s) **EPA ID Number** 

## **EMWD MORENO #2 PUMPING PLANT (Continued)**

S101589980

CERS ID: 110002415805

**CERS** Description: US EPA Air Emission Inventory System (EIS)

**MORENO 2 PUMP PLANT** B12 RCRA NonGen / NLR 1024818400 wsw 24999 COTTONWOOD CAL000325503

1/8-1/4 **PERRIS, CA 92553** 

0.141 mi.

Relative:

743 ft. Site 3 of 3 in cluster B

RCRA NonGen / NLR:

Higher 2007-10-05 00:00:00.0 Date Form Received by Agency:

Handler Name: MORENO 2 PUMP PLANT Actual:

24999 COTTONWOOD 1592 ft. Handler Address: Handler City, State, Zip: **PERRIS, CA 92553** 

> EPA ID: CAL000325503 Contact Name: **DOUG EDWARDS** Contact Address: 2270 TRUMBLE ROAD Contact City, State, Zip: **PERRIS, CA 92572** Contact Telephone: 951-928-3777 Contact Fax: 951-928-6152

Contact Email: EDWARDSD@EMWD.ORG

Contact Title: Not reported

EPA Region: 09 Land Type:

Not reported Not a generator, verified Federal Waste Generator Description:

Non-Notifier: Not reported Biennial Report Cycle: Not reported Accessibility: Not reported Active Site Indicator: Handler Activities State District Owner: Not reported State District: Not reported

Mailing Address: PO BOX 8300

Mailing City, State, Zip: PERRIS, CA 92572-8300 Owner Name: EASTERN MUNICIPAL WATER DISTRICT

Owner Type: Other

Operator Name: **DOUG EDWARDS** 

Operator Type: Other Short-Term Generator Activity: No Importer Activity: No Mixed Waste Generator: No Transporter Activity: No Transfer Facility Activity: No Recycler Activity with Storage: No Small Quantity On-Site Burner Exemption: Nο Smelting Melting and Refining Furnace Exemption: No **Underground Injection Control:** No Off-Site Waste Receipt: No Universal Waste Indicator: Yes Universal Waste Destination Facility: Yes Federal Universal Waste: No

Active Site Fed-Reg Treatment Storage and Disposal Facility: Not reported Active Site Converter Treatment storage and Disposal Facility: Not reported Active Site State-Reg Treatment Storage and Disposal Facility: Not reported

Active Site State-Reg Handler:

Federal Facility Indicator: Not reported

Hazardous Secondary Material Indicator:

Sub-Part K Indicator: Not reported

Commercial TSD Indicator: No

Distance Elevation Site EDR ID Number Database(s) EPA ID Number

# MORENO 2 PUMP PLANT (Continued)

1024818400

Treatment Storage and Disposal Type: Not reported 2018 GPRA Permit Baseline: Not on the Baseline 2018 GPRA Renewals Baseline: Not on the Baseline Permit Renewals Workload Universe: Not reported Permit Workload Universe: Not reported Not reported Permit Progress Universe: Post-Closure Workload Universe: Not reported Closure Workload Universe: Not reported

202 GPRA Corrective Action Baseline:

Corrective Action Workload Universe:

No Subject to Corrective Action Universe:

No Non-TSDFs Where RCRA CA has Been Imposed Universe:

No TSDFs Potentially Subject to CA Under 3004 (u)/(v) Universe:

No TSDFs Only Subject to CA under Discretionary Auth Universe:

No

Corrective Action Priority Ranking: No NCAPS ranking

Environmental Control Indicator:

No
Institutional Control Indicator:

No
Human Exposure Controls Indicator:

N/A
Groundwater Controls Indicator:

N/A

Operating TSDF Universe:

Full Enforcement Universe:

Not reported

Not reported

Significant Non-Complier Universe: No
Unaddressed Significant Non-Complier Universe: No
Addressed Significant Non-Complier Universe: No
Significant Non-Complier With a Compliance Schedule Universe: No

Financial Assurance Required: Not reported

Handler Date of Last Change: 2018-09-05 20:29:43.0

Recognized Trader-Importer:

Recognized Trader-Exporter:

No
Importer of Spent Lead Acid Batteries:

No
Exporter of Spent Lead Acid Batteries:

No
Recycler Activity Without Storage:

No
Manifest Broker:

No
Sub-Part P Indicator:

No

Handler - Owner Operator:

Owner/Operator Indicator: Owner

Owner/Operator Name: EASTERN MUNICIPAL WATER DISTRICT

Legal Status: Other
Date Became Current: Not reported
Date Ended Current: Not reported
Owner/Operator Address: PO BOX 8300

Owner/Operator City, State, Zip: PERRIS, CA 92572-8300

Owner/Operator Telephone: 951-928-3777
Owner/Operator Telephone Ext: Not reported
Owner/Operator Fax: Not reported
Owner/Operator Email: Not reported

Owner/Operator Indicator: Operator

Owner/Operator Name: DOUG EDWARDS

Legal Status: Other
Date Became Current: Not reported
Date Ended Current: Not reported

Owner/Operator Address:2270 TRUMBLE ROADOwner/Operator City, State, Zip:PERRIS, CA 92572Owner/Operator Telephone:951-928-3777

Direction Distance

**EDR ID Number** Elevation Site Database(s) **EPA ID Number** 

**MORENO 2 PUMP PLANT (Continued)** 

1024818400

Owner/Operator Telephone Ext: Not reported Not reported Owner/Operator Fax: Owner/Operator Email: Not reported

Historic Generators:

2007-10-05 00:00:00.0 Receive Date:

MORENO 2 PUMP PLANT Handler Name:

Federal Waste Generator Description: Not a generator, verified

State District Owner: Not reported

Large Quantity Handler of Universal Waste: No Recognized Trader Importer: No Recognized Trader Exporter: No Spent Lead Acid Battery Importer: No Spent Lead Acid Battery Exporter: No Current Record: Yes

Non Storage Recycler Activity: Not reported Electronic Manifest Broker: Not reported

List of NAICS Codes and Descriptions:

NAICS Code:

NAICS Description: ALL OTHER WASTE MANAGEMENT SERVICES

Facility Has Received Notices of Violations:

Violations: No Violations Found

**Evaluation Action Summary:** 

**Evaluations:** No Evaluations Found

13 **DOLLAR GENERAL #13739** RCRA NonGen / NLR 1024833595 West 13473 PERRIS BLVD CAL000373073

1/8-1/4 0.157 mi.

**MORENO VALLEY, CA 92553** 

829 ft.

Relative: RCRA NonGen / NLR:

Higher Date Form Received by Agency: 2019-05-17 00:00:00.0

**DOLLAR GENERAL #13739** Handler Name: Actual:

Handler Address: 13473 PERRIS BLVD 1593 ft.

Handler City, State, Zip: MORENO VALLEY, CA 92553

EPA ID: CAL000373073 Contact Name: KRISTIN ELLIOTT 100 MISSION RIDGE Contact Address: Contact City, State, Zip: GOODLETTSVILLE, TN 37072

Contact Telephone: 615-855-5365 Contact Fax: Not reported

ENVCOMPLIANCE@DOLLARGENERAL.COM Contact Email:

Contact Title: Not reported EPA Region: 09

Land Type: Not reported

Federal Waste Generator Description: Not a generator, verified

Non-Notifier: Not reported Biennial Report Cycle: Not reported Accessibility: Not reported Active Site Indicator: Not reported State District Owner: Not reported

Distance Elevation Site

on Site Database(s) EPA ID Number

## **DOLLAR GENERAL #13739 (Continued)**

1024833595

**EDR ID Number** 

State District: Not reported
Mailing Address: 100 MISSION RDG

Mailing City, State, Zip: GOODLETTS VILLE, TN 37072-2171

No

Owner Name: DOLLAR GENERAL

Owner Type: Other

Operator Name: KRISTIN ELLIOTT

Operator Type: Other Short-Term Generator Activity: No Importer Activity: No Mixed Waste Generator: No Transporter Activity: No Transfer Facility Activity: No Recycler Activity with Storage: No Small Quantity On-Site Burner Exemption: No Smelting Melting and Refining Furnace Exemption: No **Underground Injection Control:** No Off-Site Waste Receipt: Nο Universal Waste Indicator: No Universal Waste Destination Facility: No

Active Site Fed-Reg Treatment Storage and Disposal Facility:
Active Site Converter Treatment storage and Disposal Facility:
Active Site State-Reg Treatment Storage and Disposal Facility:
Not reported
Not reported

Active Site State-Reg Handler:

Federal Universal Waste:

Federal Facility Indicator: Not reported

Hazardous Secondary Material Indicator: N

Sub-Part K Indicator: Not reported

Commercial TSD Indicator: No

Treatment Storage and Disposal Type: Not reported 2018 GPRA Permit Baseline: Not on the Baseline 2018 GPRA Renewals Baseline: Not on the Baseline Permit Renewals Workload Universe: Not reported Permit Workload Universe: Not reported Permit Progress Universe: Not reported Post-Closure Workload Universe: Not reported Closure Workload Universe: Not reported

202 GPRA Corrective Action Baseline:

Corrective Action Workload Universe:

Subject to Corrective Action Universe:

No Non-TSDFs Where RCRA CA has Been Imposed Universe:

TSDFs Potentially Subject to CA Under 3004 (u)/(v) Universe:

TSDFs Only Subject to CA under Discretionary Auth Universe:

No

Corrective Action Priority Ranking: No NCAPS ranking

Environmental Control Indicator: No
Institutional Control Indicator: No
Human Exposure Controls Indicator: N/A
Groundwater Controls Indicator: N/A

Operating TSDF Universe:

Full Enforcement Universe:

Not reported
Not reported

Significant Non-Complier Universe: No Unaddressed Significant Non-Complier Universe: No Addressed Significant Non-Complier Universe: No Significant Non-Complier With a Compliance Schedule Universe: No

Financial Assurance Required: Not reported

Handler Date of Last Change: 2019-05-30 18:53:07.0

Recognized Trader-Importer: No Recognized Trader-Exporter: No

Distance Elevation Site EDR ID Number

Database(s) EPA ID Number

DOLLAR GENERAL #13739 (Continued) 1024833595

Importer of Spent Lead Acid Batteries:

Exporter of Spent Lead Acid Batteries:

No
Recycler Activity Without Storage:

No
Manifest Broker:

No
Sub-Part P Indicator:

No

Handler - Owner Operator:

Owner/Operator Indicator: Operator

Owner/Operator Name: KRISTIN ELLIOTT

Legal Status: Other

Date Became Current:

Date Ended Current:

Not reported

Not reported

Owner/Operator Address: 100 MISSION RIDGE

Owner/Operator City,State,Zip: GOODLETTSVILLE, TN 37072

Owner/Operator Telephone: 615-855-5365
Owner/Operator Telephone Ext: Not reported
Owner/Operator Fax: Not reported
Owner/Operator Email: Not reported

Owner/Operator Indicator: Owner

Owner/Operator Name: DOLLAR GENERAL

 Legal Status:
 Other

 Date Became Current:
 Not reported

 Date Ended Current:
 Not reported

 Owner/Operator Address:
 100 MISSION RDG

Owner/Operator City, State, Zip: GOODLETTS VILLE, TN 37072-2171

Owner/Operator Telephone: 615-855-4000
Owner/Operator Telephone Ext: Not reported
Owner/Operator Fax: Not reported
Owner/Operator Email: Not reported

Historic Generators:

Receive Date: 2019-05-17 00:00:00.0

Handler Name: DOLLAR GENERAL #13739

Federal Waste Generator Description: Not a generator, verified

State District Owner: Not reported

Large Quantity Handler of Universal Waste: No Recognized Trader Importer: No Recognized Trader Exporter: No Spent Lead Acid Battery Importer: No Spent Lead Acid Battery Exporter: No Current Record: Yes Non Storage Recycler Activity: No Electronic Manifest Broker: No

List of NAICS Codes and Descriptions:

NAICS Codes: No NAICS Codes Found

Facility Has Received Notices of Violations:

Violations: No Violations Found

Evaluation Action Summary:

Evaluations: No Evaluations Found

Direction Distance

Elevation Site Database(s) **EPA ID Number** 

C14 **CIRCLE K #0872** LUST S106567753 NW 13261 PERRIS BLVD. N/A

**MORENO VALLEY, CA 92553** 1/8-1/4

0.177 mi.

937 ft. Site 1 of 8 in cluster C

Relative: LUST REG 8: Higher Name:

**CIRCLE K #0872** 13261 PERRIS BLVD. Address: Actual: MORENO VALLEY City: 1600 ft.

Region: 8 County: Riverside

Regional Board: Santa Ana Region Facility Status: Leak being confirmed

Case Number: Not reported Local Case Num: 200420809 Case Type: Undefined Substance: Gasoline Qty Leaked: Not reported Abate Method: Not reported Cross Street: DRACEA AVE. Enf Type: Not reported

Funding: LOPS

How Discovered: Subsurface Monitoring

How Stopped: Other Means Leak Cause: UNK UNK Leak Source:

Global ID: T0606547819 How Stopped Date: Not reported Enter Date: Not reported 8/3/2004 Date Confirmation of Leak Began: Date Preliminary Assessment Began: Not reported Discover Date: 6/10/2004 **Enforcement Date:** Not reported Close Date: Not reported Date Prelim Assessment Workplan Submitted: Not reported Date Pollution Characterization Began: Not reported Date Remediation Plan Submitted: Not reported Date Remedial Action Underway: Not reported Date Post Remedial Action Monitoring: Not reported Enter Date: Not reported **GW Qualifies:** Not reported

Not reported Operator: Facility Contact: Not reported Interim: Not reported LUST Oversite Program: Latitude: 0 Longitude:

Soil Qualifies:

MTBE Date: Not reported Max MTBE GW: Not reported MTBE Concentration:

Max MTBE Soil: Not reported

MTBE Fuel:

MTBE Tested: Site NOT Tested for MTBE.Includes Unknown and Not Analyzed.

Not reported

MTBE Class: NOM Staff: Staff Initials: SCB

Lead Agency: Local Agency **EDR ID Number** 

Direction Distance

**EDR ID Number** Elevation Site Database(s) **EPA ID Number** 

CIRCLE K #0872 (Continued) S106567753

Local Agency: 33000L Hydr Basin #: Not reported Beneficial: Not reported Priority: Not reported Cleanup Fund Id: Not reported Work Suspended: Not reported

Summary: Not reported

C15 CERS HAZ WASTE \$101619424 **CIRCLE K #872 SWEEPS UST** N/A

13261 PERRIS BLVD NW **MORENO VALLEY, CA 92388** 

1/8-1/4 0.177 mi.

937 ft. Site 2 of 8 in cluster C

Relative: CERS HAZ WASTE:

Higher CIRCLE K STORE #2700872 Name: Address: 13261 PERRIS BLVD Actual:

1600 ft. City,State,Zip: MORENO VALLEY, CA 92553

Site ID: 105568 CERS ID: 10175927

**CERS** Description: Hazardous Waste Generator

SWEEPS UST:

CIRCLE K #872 Name: Address: 13261 PERRIS BLVD City: MORENO VALLEY

Status: Active Comp Number: 13636 Number:

Board Of Equalization: 44-017978 Referral Date: 10-28-92 Action Date: 10-28-92 02-29-88 Created Date: Owner Tank Id: 000317

SWRCB Tank Id: 33-000-013636-000001

Tank Status: 9940 Capacity: 10-28-92 Active Date: M.V. FUEL Tank Use:

STG: Content: **LEADED** Number Of Tanks: 2

CIRCLE K #872 Name: Address: 13261 PERRIS BLVD City: MORENO VALLEY

Status: Active Comp Number: 13636 Number: Board Of Equalization: 44-017978 10-28-92 Referral Date: Action Date: 10-28-92 Created Date: 02-29-88 Owner Tank Id: 000317

SWRCB Tank Id: 33-000-013636-000002

Tank Status: Α 9940 Capacity:

**CERS TANKS** 

**CA FID UST** 

**CERS** 

Direction Distance

Elevation Site Database(s) EPA ID Number

### CIRCLE K #872 (Continued)

S101619424

**EDR ID Number** 

Active Date: 10-28-92 Tank Use: M.V. FUEL

STG:

Content: REG UNLEADED Number Of Tanks: Not reported

**CERS TANKS:** 

Name: CIRCLE K STORE #2700872 Address: 13261 PERRIS BLVD

City, State, Zip: MORENO VALLEY, CA 92553

Site ID: 105568 CERS ID: 10175927

CERS Description: Underground Storage Tank

CA FID UST:

Facility ID: 33002559 UTNKA Regulated By: Regulated ID: 00013636 Not reported Cortese Code: SIC Code: Not reported 7146537715 Facility Phone: Mail To: Not reported Mailing Address: P O BOX 52084 Mailing Address 2: Not reported

Mailing City, St, Zip: MORENO VALLEY 92388

Contact: Not reported
Contact Phone: Not reported
DUNs Number: Not reported
NPDES Number: Not reported
EPA ID: Not reported
Comments: Not reported
Status: Active

CERS:

 Name:
 CIRCLE K STORE #2700872

 Address:
 13261 PERRIS BLVD

 City,State,Zip:
 MORENO VALLEY, CA 92553

Site ID: 105568 CERS ID: 10175927

CERS Description: Chemical Storage Facilities

Violations:

Site ID: 105568

Site Name: Circle K Store #2700872

Violation Date: 11/13/2018

Citation: 23 CCR 16 2712(b)(1)(G) - California Code of Regulations, Title 23,

Chapter 16, Section(s) 2712(b)(1)(G)

Violation Description: Failure to comply with one or more of the following overfill

prevention equipment requirements: Alert the transfer operator when the tank is 90 percent full by restricting the flow into the tank or triggering an audible and visual alarm; or Restrict delivery of flow to the tank at least 30 minutes before the tank overfills, provided the restriction occurs when the tank is filled to no more than 95 percent of capacity; and activate an audible alarm at least five minutes before the tank overfills; or Provide positive shut-off of flow to the tank when the tank is filled to no more than 95 percent of

Distance Elevation

Site Database(s) EPA ID Number

CIRCLE K #872 (Continued)

S101619424

**EDR ID Number** 

capacity; or Provide positive shut-off of flow to the tank so that none of the fittings located on the top of the tank are exposed to product due to overfilling. Install/retrofit overfill prevention equipment that does not use flow restrictors on vent piping to meet overfill prevention equipment requirements when the overfill prevention equipment is installed, repaired, or replaced on and after October 1,- 2018. For USTs installed before October 1, 2018, perform an inspection by October 13, 2018 and every 36 months thereafter. For USTs installed on and after October- 1,- 2018, perform an inspection at installation and every 36 months thereafter. Inspected within 30 days after a repair to the overfill prevention equipment. Inspected using an applicable manufacturer guidelines, industry codes, engineering standards, or a method approved by a professional engineer. Inspected by a certified UST service technician. Maintain records of overfill prevention equipment inspection for 36 months. Returned to compliance on 11/13/2018. OBSERVATION: An overfill

Violation Notes: Returned to compliance on 11/13/2018. OBSERVATION: An overfil equipment inspection was not completed by the October 13, 2018

deadline. CORRECTIVE ACTION: Owner/operator shall immediately schedule

and complete an overfill equipment inspection providing the required 48 hour notification prior to conducting the inspection. Inspection results and all supporting documentation (inspection procedures used, tank charts, printouts, etc.) must be submitted to this Department within 30 days upon completion of the inspection. \* This violation is corrected at the time of inspection, because overfill inspection was

performed on November 1, 2018.

Violation Division: Riverside County Department of Env Health

Violation Program: UST Violation Source: CERS

Site ID: 105568

Site Name: Circle K Store #2700872

Violation Date: 12/5/2016

Citation: 23 CCR 16 2632(d)(1)(C), 2641(h), 2711(a)(8) - California Code of

Regulations, Title 23, Chapter 16, Section(s) 2632(d)(1)(C), 2641(h),

2711(a)(8)

Violation Description: Failure to submit or update a plot plan.
Violation Notes: Returned to compliance on 09/21/2017.
Violation Division: Riverside County Department of Env Health

Violation Program: UST Violation Source: CERS

Site ID: 105568

Site Name: Circle K Store #2700872

Violation Date: 12/18/2013

Citation: HSC 6.67 Multiple - California Health and Safety Code, Chapter 6.67,

Section(s) Multiple

Violation Description: Haz Waste Generator Program - Administration/Documentation - General

Violation Notes: Returned to compliance on 02/13/2014.
Violation Division: Riverside County Department of Env Health

Violation Program: HW
Violation Source: CERS
Site ID: 105568

Site Name: Circle K Store #2700872

Violation Date: 11/29/2017

Citation: 23 CCR 16 2632(c)(2)(B), 2634(d)(1)(a), 2636(f)(1) - California Code

of Regulations, Title 23, Chapter 16, Section(s) 2632(c)(2)(B),

Distance EDR ID Number Elevation Site EDR ID Number Database(s) EPA ID Number

CIRCLE K #872 (Continued) S101619424

2634(d)(1)(a), 2636(f)(1)

Violation Description: Failure of the leak detection equipment to have an audible and visual

alarm as required.

Violation Notes: Returned to compliance on 11/29/2017. 91 STP 208
Violation Division: Riverside County Department of Env Health

Violation Program: UST Violation Source: CERS

Site ID: 105568

Site Name: Circle K Store #2700872

Violation Date: 12/18/2014

Citation: 23 CCR 16 2636(f)(1) - California Code of Regulations, Title 23,

Chapter 16, Section(s) 2636(f)(1)

Violation Description: Failure of the double wall pressurized piping in the under dispenser

containment to be continuously monitored by a method that either shuts

down the flow of product to the dispenser or activates an

audible/visual alarm when a leak is detected. Returned to compliance on 12/18/2014. Riverside County Department of Env Health

Violation Program: UST Violation Source: CERS

Violation Notes:

Violation Division:

Site ID: 105568

Site Name: Circle K Store #2700872

Violation Date: 11/13/2018

Citation: 23 CCR 16 2636(f)(1) - California Code of Regulations, Title 23,

Chapter 16, Section(s) 2636(f)(1)

Violation Description: Failure of the double-walled pressurized piping to be continuously

monitored with a system that activates an audible and visual alarm or

stops flow at the dispenser when a leak is detected.

Violation Notes: Returned to compliance on 11/13/2018. OBSERVATION: The float and chain

assembly on the 91 product line in Dispenser 1/2 and on both the 87 and 91 product lines in Dispenser 3/4 failed to stop the flow of product at the dispenser when tested. Each of these required

adjustment/slight repair in order to pass testing. CORRECTIVE ACTION: Owner/operator shall replace the inoperable float & chain assembly and certify proper functionality. The technician on-site adjusted each of

the float and chain assemblies and all passed testing after

adjustment.

Violation Division: Riverside County Department of Env Health

Violation Program: UST Violation Source: CERS

Site ID: 105568

Site Name: Circle K Store #2700872

Violation Date: 12/14/2015

Citation: 23 CCR 16 2636(f)(1) - California Code of Regulations, Title 23,

Chapter 16, Section(s) 2636(f)(1)

Violation Description: Failure of the double wall pressurized piping in the under dispenser

containment to be continuously monitored by a method that either shuts

down the flow of product to the dispenser or activates an audible/visual alarm when a leak is detected.

Violation Notes: Returned to compliance on 12/14/2015.
Violation Division: Riverside County Department of Env Health

Violation Program: UST Violation Source: CERS

Distance Elevation Site EDR ID Number

Database(s) EPA ID Number

CIRCLE K #872 (Continued) S101619424

Site ID: 105568

Site Name: Circle K Store #2700872

Violation Date: 12/5/2016

Citation: HSC 6.75 25299.30-25299.34 - California Health and Safety Code,

Chapter 6.75, Section(s) 25299.30-25299.34

Violation Description: Failure to submit and maintain complete and current Certification of

Financial Responsibility or other mechanism of financial assurance.

Violation Notes: Returned to compliance on 12/05/2016.
Violation Division: Riverside County Department of Env Health

Violation Program: UST Violation Source: CERS

Site ID: 105568

Site Name: Circle K Store #2700872

Violation Date: 12/18/2013

Citation: 22 CCR 15 66265.173 - California Code of Regulations, Title 22,

Chapter 15, Section(s) 66265.173

Violation Description: Failure to properly close hazardous waste containers when not in

active use.

Violation Notes: Returned to compliance on 01/24/2014.
Violation Division: Riverside County Department of Env Health

Violation Program: HW
Violation Source: CERS

Site ID: 105568

Site Name: Circle K Store #2700872

Violation Date: 12/18/2013

Citation: HSC 6.95 Multiple - California Health and Safety Code, Chapter 6.95,

Section(s) Multiple

Violation Description: Business Plan Program - Administration/Documentation - General

Violation Notes: Returned to compliance on 01/24/2014.
Violation Division: Riverside County Department of Env Health

Violation Program: HMRRP
Violation Source: CERS

Site ID: 105568

Site Name: Circle K Store #2700872

Violation Date: 12/5/2016

Citation: 23 CCR 16 2712 - California Code of Regulations, Title 23, Chapter 16,

Section(s) 2712

Violation Description: Failure to comply with any of the applicable requirements of the

permit issued for the operation of the UST system.

Violation Notes: Returned to compliance on 09/21/2017.
Violation Division: Riverside County Department of Env Health

Violation Program: UST Violation Source: CERS

Site ID: 105568

Site Name: Circle K Store #2700872

Violation Date: 12/18/2013

Citation: HSC 6.7 25291 - California Health and Safety Code, Chapter 6.7,

Section(s) 25291

Violation Description: Failure to maintain under-dispenser containment, sumps, and/or other

secondary containment in good condition and/or free of debris/liquid.

Violation Notes: Returned to compliance on 12/18/2013.
Violation Division: Riverside County Department of Env Health

Violation Program: UST

Distance EDR ID Number Elevation Site EDR ID Number Database(s) EPA ID Number

CIRCLE K #872 (Continued) S101619424

Violation Source: CERS

Site ID: 105568

Site Name: Circle K Store #2700872

Violation Date: 12/5/2016

Citation: 23 CCR 16 2712(b) - California Code of Regulations, Title 23, Chapter

16, Section(s) 2712(b)

Violation Description: Failure to maintain records of repairs, lining, and upgrades on site,

or off site if approved by the CUPA, for the life of the UST.

Violation Notes: Returned to compliance on 09/21/2017.
Violation Division: Riverside County Department of Env Health

Violation Program: UST Violation Source: CERS

Site ID: 105568

Site Name: Circle K Store #2700872

Violation Date: 12/14/2015

Citation: 23 CCR 16 2636(f) - California Code of Regulations, Title 23, Chapter

16, Section(s) 2636(f)

Violation Description: Failure to continuously monitor the interstitial space of the tank,

piping and/or sumps sump such that the leak detection activates an

audible/visual alarm when a leak is detected.

Violation Notes: Returned to compliance on 12/14/2015.
Violation Division: Riverside County Department of Env Health

Violation Program: UST Violation Source: CERS

Site ID: 105568

Site Name: Circle K Store #2700872

Violation Date: 11/13/2018

Citation: HSC 6.7 25284, 25286 - California Health and Safety Code, Chapter 6.7,

Section(s) 25284, 25286

Violation Description: Failure to submit a complete and accurate application for a permit to

operate a UST, or for renewal of the permit.

Violation Notes: Returned to compliance on 02/13/2019. OBSERVATION: The Tank

Information forms for both tanks require revision. The tanks indicate that the riser pipe secondary containment is "none", but the spill buckets are contained inside sumps; therefore, the riser pipe

secondary containment should be "fiberglass." CORRECTIVE ACTION:
Owner/operator shall make the corrections noted above to the UST Tank
Information forms for both tanks. Print the forms after the revisions
are made and replace the on-site forms with the newest version.

Violation Division: Riverside County Department of Env Health

Violation Program: UST Violation Source: CERS

Site ID: 105568

Site Name: Circle K Store #2700872

Violation Date: 1/23/2019

Citation: HSC 6.7 25284, 25286 - California Health and Safety Code, Chapter 6.7,

Section(s) 25284, 25286

Violation Description: Failure to submit a complete and accurate application for a permit to

operate a UST, or for renewal of the permit. Returned to compliance on 02/13/2019.

Violation Notes: Returned to compliance on 02/13/2019.
Violation Division: Riverside County Department of Env Health

Violation Program: UST Violation Source: CERS

Distance EDR ID Number Elevation Site EDR ID Number Database(s) EPA ID Number

CIRCLE K #872 (Continued) S101619424

Site ID: 105568

Site Name: Circle K Store #2700872

Violation Date: 12/5/2016

Citation: 23 CCR 16 2636(f)(1) - California Code of Regulations, Title 23,

Chapter 16, Section(s) 2636(f)(1)

Violation Description: Failure of the double-walled pressurized piping to be continuously

monitored with a system that activates an audible and visual alarm or

stops flow at the dispenser when a leak is detected.

Violation Notes: Returned to compliance on 12/05/2016. Dispenser 3/4

Violation Division: Riverside County Department of Env Health

Violation Program: UST Violation Source: CERS

Site ID: 105568

Site Name: Circle K Store #2700872

Violation Date: 11/14/2019

Citation: HSC 6.7 25284.2 - California Health and Safety Code, Chapter 6.7,

Section(s) 25284.2

Violation Description: "Failure to meet one or more of the following requirements: Install or

maintain a liquid-tight spill container. Have a minimum capacity of five gallons. Have a functional drain valve or other method for the removal of liquid from the spill container. Be resistant to galvanic corrosion. Perform a tightness test at installation, every 12 months thereafter, or within 30 days after a repair to the spill container. Tested using applicable manufacturer guidelines, industry codes, engineering standards, or a method approved by a professional engineer. Tested by a certified UST service technician. Maintain

records of spill containment testing for 36 months. "

Violation Notes: Returned to compliance on 11/14/2019.
Violation Division: Riverside County Department of Env Health

Violation Program: UST Violation Source: CERS

Site ID: 105568

Site Name: Circle K Store #2700872

Violation Date: 12/5/2016

Citation: 23 CCR 16 2665 - California Code of Regulations, Title 23, Chapter 16,

Section(s) 2665

Violation Description: Failure to comply with one or more of the following: Failure to

install or maintain a liquid-tight spill bucket. Have a minimum capacity of five gallons. Have a functional drain valve or other method for the removal of liquid from the spill bucket/spill

container. Be resistant to galvanic corrosion.

Violation Notes: Returned to compliance on 12/05/2016. 91

Violation Division: Riverside County Department of Env Health

Violation Program: UST Violation Source: CERS

Site ID: 105568

Site Name: Circle K Store #2700872

Violation Date: 1/24/2014

Citation: HSC 6.67 Multiple - California Health and Safety Code, Chapter 6.67,

Section(s) Multiple

Violation Description: Haz Waste Generator Program - Administration/Documentation - General

Violation Notes: Returned to compliance on 03/06/2014.
Violation Division: Riverside County Department of Env Health

Violation Program: HW

MAP FINDINGS Map ID Direction

Distance

Elevation Site Database(s) **EPA ID Number** 

CIRCLE K #872 (Continued) S101619424

Violation Source: **CERS** 

Evaluation:

Eval General Type: Other/Unknown **Eval Date:** 09-21-2015

Violations Found: No

Eval Type: Other, not routine, done by local agency

Eval Notes: SB989 testing

**Eval Division:** Riverside County Department of Env Health

Eval Program: UST Eval Source: **CERS** 

Eval General Type: Other/Unknown Eval Date: 09-21-2017

Violations Found: No

Eval Type: Other, not routine, done by local agency

Eval Notes: Follow up inspection

**Eval Division:** Riverside County Department of Env Health

Eval Program: UST Eval Source: **CERS** 

Eval General Type: Compliance Evaluation Inspection

Eval Date: 11-14-2019 Violations Found: Yes

Eval Type: Routine done by local agency

**Eval Notes:** Not reported

**Eval Division:** Riverside County Department of Env Health

Eval Program: UST Eval Source: **CERS** 

Eval General Type: Compliance Evaluation Inspection

Eval Date: 12-05-2016

Violations Found: No

Eval Type: Routine done by local agency

Eval Notes: Not reported

Eval Division: Riverside County Department of Env Health

Eval Program: **HMRRP** CERS Eval Source:

Eval General Type: Compliance Evaluation Inspection

Eval Date: 12-05-2016

Violations Found: Yes

Eval Type: Routine done by local agency Not reported **Eval Notes:** 

**Eval Division:** Riverside County Department of Env Health

Eval Program: UST Eval Source: **CERS** 

Eval General Type: Compliance Evaluation Inspection

12-14-2015 Eval Date: Violations Found: Yes

Eval Type: Routine done by local agency

Eval Notes: Not reported

**Eval Division:** Riverside County Department of Env Health

UST Eval Program: Eval Source: **CERS**  **EDR ID Number** 

Distance

Elevation Site Database(s) EPA ID Number

CIRCLE K #872 (Continued)

Eval General Type: Other/Unknown
Eval Date: 01-24-2014
Violations Found: Yes

Eval Type: Other, not routine, done by local agency

Eval Notes: Follow up inspection

Eval Division: Riverside County Department of Env Health

Eval Program: HW
Eval Source: CERS

Eval General Type: Compliance Evaluation Inspection

Eval Date: 11-29-2017 Violations Found: Yes

Eval Type: Routine done by local agency

Eval Notes: Not reported

Eval Division: Riverside County Department of Env Health

Eval Program: UST Eval Source: CERS

Eval General Type: Other/Unknown Eval Date: 12-04-2018

Violations Found: No

Eval Type: Other, not routine, done by local agency

Eval Notes: Not reported

Eval Division: Riverside County Department of Env Health

Eval Program: UST Eval Source: CERS

Eval General Type: Compliance Evaluation Inspection

Eval Date: 12-18-2013 Violations Found: Yes

Eval Type: Routine done by local agency Eval Notes: Monitoring certification

Eval Division: Riverside County Department of Env Health

Eval Program: UST Eval Source: CERS

Eval General Type: Compliance Evaluation Inspection

Eval Date: 11-13-2018 Violations Found: Yes

Eval Type: Routine done by local agency

Eval Notes: Annual monitoring certification today. Ideco on-site to perform

testing.

Eval Division: Riverside County Department of Env Health

Eval Program: UST Eval Source: CERS

Eval General Type: Compliance Evaluation Inspection

Eval Date: 11-14-2019

Violations Found: No

Eval Type: Routine done by local agency

Eval Notes: Not reported

Eval Division: Riverside County Department of Env Health

Eval Program: HMRRP Eval Source: CERS

Eval General Type: Compliance Evaluation Inspection

Eval Date: 12-18-2013

**EDR ID Number** 

S101619424

MAP FINDINGS Map ID Direction

Distance

**EDR ID Number** Elevation Site Database(s) **EPA ID Number** 

CIRCLE K #872 (Continued)

Violations Found: Yes

Eval Type: Routine done by local agency

**Eval Notes:** Handler inspection

**Eval Division:** Riverside County Department of Env Health

**Eval Program: HMRRP Eval Source: CERS** 

Eval General Type: Other/Unknown Eval Date: 03-29-2016

Violations Found: No

Eval Type: Other, not routine, done by local agency

Eval Notes: Clearing Notice of Violation

Riverside County Department of Env Health **Eval Division:** 

Eval Program: **Eval Source: CERS** 

Eval General Type: Compliance Evaluation Inspection

Eval Date: 11-14-2019

Violations Found: No

Routine done by local agency Eval Type:

**Eval Notes:** Not reported

**Eval Division:** Riverside County Department of Env Health

Eval Program: HW **Eval Source: CERS** 

Eval General Type: Compliance Evaluation Inspection

Eval Date: 12-05-2016

Violations Found: No

Eval Type: Routine done by local agency

**Eval Notes:** Not reported

Eval Division: Riverside County Department of Env Health

Eval Program: HW **Eval Source: CERS** 

Eval General Type: Compliance Evaluation Inspection

12-18-2013 Eval Date: Violations Found: Yes

Eval Type: Routine done by local agency

**Eval Notes:** Generator inspection **Eval Division:** Riverside County Department of Env Health

Eval Program: HW Eval Source: **CERS** 

Eval General Type: Compliance Evaluation Inspection

12-18-2014 Eval Date:

Violations Found: Yes

Eval Type: Routine done by local agency

**Eval Notes:** Not reported

**Eval Division:** Riverside County Department of Env Health

Eval Program: UST **Eval Source: CERS** 

Eval General Type: Other/Unknown Eval Date: 01-23-2019 Violations Found: Yes

Other, not routine, done by local agency Eval Type:

**Eval Notes:** Not reported S101619424

Direction Distance

Elevation Site Database(s) EPA ID Number

CIRCLE K #872 (Continued) S101619424

Eval Division: Riverside County Department of Env Health

Eval Program: UST Eval Source: CERS

**Enforcement Action:** 

Site ID: 105568

Site Name: Circle K Store #2700872
Site Address: 13261 PERRIS BLVD
Site City: MORENO VALLEY

 Site Zip:
 92553

 Enf Action Date:
 01-24-2014

Enf Action Type: Notice of Violation (Unified Program)

Enf Action Description: Notice of Violation Issued by the Inspector at the Time of Inspection

Enf Action Notes: Not reported

Enf Action Division: Riverside County Department of Env Health

Enf Action Program: HW
Enf Action Source: CERS

Site ID: 105568

Site Name: Circle K Store #2700872
Site Address: 13261 PERRIS BLVD
Site City: MORENO VALLEY

 Site Zip:
 92553

 Enf Action Date:
 12-14-2015

Enf Action Type: Notice of Violation (Unified Program)

Enf Action Description: Notice of Violation Issued by the Inspector at the Time of Inspection

Enf Action Notes: Not reported

Enf Action Division: Riverside County Department of Env Health

Enf Action Program: UST Enf Action Source: CERS

Site ID: 105568

Site Name: Circle K Store #2700872
Site Address: 13261 PERRIS BLVD
Site City: MORENO VALLEY
Site Zip: 92553

Enf Action Date: 92333 12-18-2013

Enf Action Type: Notice of Violation (Unified Program)

Enf Action Description: Notice of Violation Issued by the Inspector at the Time of Inspection

Enf Action Notes: Not reported

Enf Action Division: Riverside County Department of Env Health

Enf Action Program: HMRRP Enf Action Source: CERS

Site ID: 105568

Site Name: Circle K Store #2700872 Site Address: 13261 PERRIS BLVD Site City: MORENO VALLEY

 Site Zip:
 92553

 Enf Action Date:
 12-18-2013

Enf Action Type: Notice of Violation (Unified Program)

Enf Action Description: Notice of Violation Issued by the Inspector at the Time of Inspection

Enf Action Notes: Not reported

Enf Action Division: Riverside County Department of Env Health

Enf Action Program: HW
Enf Action Source: CERS

**EDR ID Number** 

Direction Distance

**EDR ID Number** Elevation Site Database(s) **EPA ID Number** 

#### CIRCLE K #872 (Continued)

S101619424

Site ID: 105568

Site Name: Circle K Store #2700872 Site Address: 13261 PERRIS BLVD Site City: MORENO VALLEY

Site Zip: 92553 Enf Action Date: 12-18-2013

Enf Action Type: Notice of Violation (Unified Program)

Enf Action Description: Notice of Violation Issued by the Inspector at the Time of Inspection

Enf Action Notes: Not reported

Enf Action Division: Riverside County Department of Env Health

Enf Action Program: UST Enf Action Source: **CERS** 

Site ID: 105568

Circle K Store #2700872 Site Name: Site Address: 13261 PERRIS BLVD Site City: MORENO VALLEY

92553 Site Zip: Enf Action Date: 12-18-2014

Notice of Violation (Unified Program) Enf Action Type:

Enf Action Description: Notice of Violation Issued by the Inspector at the Time of Inspection

Enf Action Notes: Not reported

Enf Action Division: Riverside County Department of Env Health

Enf Action Program: UST **CERS** Enf Action Source:

Coordinates:

Site ID: 105568

Facility Name: Circle K Store #2700872

Env Int Type Code: **HWG** Program ID: 10175927 Coord Name: Not reported

Ref Point Type Desc: Center of a facility or station.

Latitude: 33.927910 Longitude: -117.226690

Affiliation:

Affiliation Type Desc: **Document Preparer** Robert Velasco Entity Name: Entity Title: Not reported Affiliation Address: Not reported Affiliation City: Not reported Affiliation State: Not reported Affiliation Country: Not reported Affiliation Zip: Not reported Affiliation Phone: Not reported

Affiliation Type Desc: **Environmental Contact** 

Entity Name: Yolanda Jones Entity Title: Not reported

Affiliation Address: P.O. Box 52085, Attn: Environmental

Affiliation City: Phoenix Affiliation State: ΑZ

Affiliation Country: Not reported Affiliation Zip: 85072 Affiliation Phone: Not reported

Distance

Elevation Site Database(s) EPA ID Number

CIRCLE K #872 (Continued)

S101619424

**EDR ID Number** 

Affiliation Type Desc: Facility Mailing Address
Entity Name: Mailing Address
Entity Title: Not reported

Affiliation Address: P.O. Box 52085, Attn: Environmental

Affiliation City: Phoenix
Affiliation State: AZ
Affiliation Country: Not reported
Affiliation Zip: 85072
Affiliation Phone: Not reported

Affiliation Type Desc: UST Tank Owner
Entity Name: Circle K Stores Inc.
Entity Title: Not reported

Affiliation Address: P.O. Box 52085, Attn: Environmental

Affiliation City: Phoenix
Affiliation State: AZ

Affiliation Country: United States
Affiliation Zip: 85072

Affiliation Phone: (980) 875-1745

Affiliation Type Desc: Identification Signer Entity Name: Robert Velasco Entity Title: Agent For Circle K Affiliation Address: Not reported Not reported Affiliation City: Affiliation State: Not reported Affiliation Country: Not reported Affiliation Zip: Not reported Affiliation Phone: Not reported

Affiliation Type Desc: Operator

Entity Name: Circle K Stores Inc. **Entity Title:** Not reported Affiliation Address: Not reported Not reported Affiliation City: Affiliation State: Not reported Affiliation Country: Not reported Affiliation Zip: Not reported (980) 875-1745 Affiliation Phone:

Parent Corporation Affiliation Type Desc: Entity Name: Circle K Stores Inc. Entity Title: Not reported Not reported Affiliation Address: Affiliation City: Not reported Affiliation State: Not reported Affiliation Country: Not reported Affiliation Zip: Not reported Affiliation Phone: Not reported

Affiliation Type Desc: UST Tank Operator Entity Name: Circle K Stores Inc. Entity Title: Not reported

Affiliation Address: P.O. Box 52085, Attn: Environmental

Affiliation City: Phoenix
Affiliation State: AZ

Affiliation Country: United States

Distance Elevation Site

Site Database(s) EPA ID Number

CIRCLE K #872 (Continued) S101619424

Affiliation Zip: 85072

Affiliation Phone: (980) 875-1745

Affiliation Type Desc:

Entity Name:

Entity Title:

Legal Owner

Circle K Stores Inc.

Not reported

Affiliation Address: P.O. Box 52085, Attn: Environmental

Affiliation City: Phoenix
Affiliation State: AZ

Affiliation Country: United States
Affiliation Zip: 85072

Affiliation Phone: (980) 875-1745

Affiliation Type Desc: Property Owner
Entity Name: Circle K Stores Inc.
Entity Title: Not reported

Affiliation Address: P.O. Box 52085, Attn: Environmental

Affiliation City: Phoenix
Affiliation State: AZ

Affiliation Country: United States
Affiliation Zip: 85072

Affiliation Phone: (980) 875-1745

Affiliation Type Desc: CUPA District

Entity Name: Riverside Cnty Env Health

Entity Title: Not reported

Affiliation Address: 4065 County Circle Drive, Room 104

Affiliation City: Riverside Affiliation State: CA

Affiliation Country: Not reported Affiliation Zip: 92503

Affiliation Phone: (951) 358-5055

Affiliation Type Desc: **UST Permit Applicant** Entity Name: Robert Velasco Entity Title: Agent For Circle K Affiliation Address: Not reported Affiliation City: Not reported Affiliation State: Not reported Affiliation Country: Not reported Affiliation Zip: Not reported Affiliation Phone: (661) 250-9300

Affiliation Type Desc: UST Property Owner Name

Entity Name: Circle K Stores Inc.
Entity Title: Not reported

Affiliation Address: P.O. Box 52085, Attn: Environmental

Affiliation City: Phoenix
Affiliation State: AZ
Affiliation Country: United States
Affiliation Zip: 85072
Affiliation Phone: (980) 875-1745

**EDR ID Number** 

Direction Distance

**EDR ID Number** Elevation Site **EPA ID Number** Database(s)

C16 **CIRCLE K STORES INC 2700872** RCRA NonGen / NLR 1024808124

CAL000278317

NW 13261 PERRIS BLVD 1/8-1/4 **MORENO VALLEY, CA 92553** 

0.177 mi.

Relative:

937 ft. Site 3 of 8 in cluster C

RCRA NonGen / NLR: Higher Date Form Received by Agency: 2004-01-15 00:00:00.0

Handler Name: CIRCLE K STORES INC 2700872 Actual:

Handler Address: 13261 PERRIS BLVD 1600 ft.

MORENO VALLEY, CA 92553 Handler City, State, Zip:

EPA ID: CAL000278317 Contact Name: KRISTI HODGE

Contact Address: 255 E. RINCON ST. SUITE 100

Contact City, State, Zip: **CORONA, CA 92879** Contact Telephone: 951-270-5153 Contact Fax: 951-270-5116

KHODGE@CIRCLEK.COM Contact Email:

Contact Title: Not reported

EPA Region: 09

Land Type: Not reported Federal Waste Generator Description: Not a generator, verified

Non-Notifier: Not reported Biennial Report Cycle: Not reported Accessibility: Not reported Active Site Indicator: Handler Activities State District Owner: Not reported State District: Not reported

Mailing Address: 255 E RINCON ST STE 100 Mailing City, State, Zip: CORONA, CA 92879-0000 Owner Name: CIRCLE K STORES INC

Owner Type: Other

Operator Name: KRISTI HODGE

Operator Type: Other Short-Term Generator Activity: No Importer Activity: No Mixed Waste Generator: No Transporter Activity: No Transfer Facility Activity: No Recycler Activity with Storage: No Small Quantity On-Site Burner Exemption: No Smelting Melting and Refining Furnace Exemption: No **Underground Injection Control:** No Off-Site Waste Receipt: No Universal Waste Indicator: Yes Universal Waste Destination Facility: Yes Federal Universal Waste: No

Active Site Fed-Reg Treatment Storage and Disposal Facility: Not reported Active Site Converter Treatment storage and Disposal Facility: Not reported Active Site State-Reg Treatment Storage and Disposal Facility: Not reported

Active Site State-Reg Handler:

Federal Facility Indicator: Not reported

Hazardous Secondary Material Indicator: Ν

Sub-Part K Indicator: Not reported

Commercial TSD Indicator: No

Treatment Storage and Disposal Type: Not reported 2018 GPRA Permit Baseline: Not on the Baseline 2018 GPRA Renewals Baseline: Not on the Baseline Permit Renewals Workload Universe: Not reported

Distance EDR ID Number
Elevation Site EDR ID Number
Database(s) EPA ID Number

## CIRCLE K STORES INC 2700872 (Continued)

1024808124

Permit Workload Universe:

Permit Progress Universe:

Post-Closure Workload Universe:

Closure Workload Universe:

Not reported
Not reported
Not reported

202 GPRA Corrective Action Baseline:

Corrective Action Workload Universe:

Subject to Corrective Action Universe:

No
Non-TSDFs Where RCRA CA has Been Imposed Universe:

TSDFs Potentially Subject to CA Under 3004 (u)/(v) Universe:

TSDFs Only Subject to CA under Discretionary Auth Universe:

No

Corrective Action Priority Ranking: No NCAPS ranking

Environmental Control Indicator:

Institutional Control Indicator:

No
Human Exposure Controls Indicator:

Groundwater Controls Indicator:

N/A

No
Not to be a control of the control of

Operating TSDF Universe:

Full Enforcement Universe:

Not reported

Not reported

Significant Non-Complier Universe: No Unaddressed Significant Non-Complier Universe: No Addressed Significant Non-Complier Universe: No Significant Non-Complier With a Compliance Schedule Universe: No

Financial Assurance Required: Not reported

Handler Date of Last Change: 2018-09-05 20:25:27.0

Recognized Trader-Importer:

Recognized Trader-Exporter:

No
Importer of Spent Lead Acid Batteries:

No
Exporter of Spent Lead Acid Batteries:

No
Recycler Activity Without Storage:

No
Manifest Broker:

No
Sub-Part P Indicator:

No

Handler - Owner Operator:

Owner/Operator Indicator: Owner

Owner/Operator Name: CIRCLE K STORES INC

Legal Status: Other
Date Became Current: Not reported

Date Ended Current:

Owner/Operator Address:

Owner/Operator City, State, Zip:

Not reported
255 E RINCON ST STE 100
CORONA, CA 92879-0000

Owner/Operator City, State, Zip: CORONA, CA
Owner/Operator Telephone: 951-270-5153
Owner/Operator Telephone Ext: Not reported
Owner/Operator Fax: Not reported
Owner/Operator Email: Not reported

Owner/Operator Indicator: Operator
Owner/Operator Name: KRISTI HODGE

Legal Status: Other
Date Became Current: Not reported
Date Ended Current: Not reported

Owner/Operator Address: 255 E. RINCON ST. SUITE 100

Owner/Operator City, State, Zip:
Owner/Operator Telephone:
Owner/Operator Telephone Ext:
Owner/Operator Fax:
Owner/Operator Email:
Owner/Operator Email:
CORONA, CA 92879
951-270-5153
Not reported
Not reported
Not reported

Direction Distance

**EDR ID Number** Elevation Site Database(s) **EPA ID Number** 

## CIRCLE K STORES INC 2700872 (Continued)

1024808124

Historic Generators:

2004-01-15 00:00:00.0 Receive Date:

CIRCLE K STORES INC 2700872 Handler Name:

Federal Waste Generator Description: Not a generator, verified

State District Owner: Not reported

Large Quantity Handler of Universal Waste: No Recognized Trader Importer: No Recognized Trader Exporter: No Spent Lead Acid Battery Importer: No Spent Lead Acid Battery Exporter: No Current Record: Yes

Non Storage Recycler Activity: Not reported Electronic Manifest Broker: Not reported

List of NAICS Codes and Descriptions:

NAICS Code: 44719

NAICS Description: OTHER GASOLINE STATIONS

Facility Has Received Notices of Violations:

No Violations Found Violations:

**Evaluation Action Summary:** 

Evaluations: No Evaluations Found

UST U003948842 C17 **CIRCLE K #2700872** 

13261 PERRIS BLVD 1/8-1/4 **MORENO VALLEY, CA 92553** 

0.177 mi.

NW

937 ft. Site 4 of 8 in cluster C

Relative: UST:

Higher CIRCLE K #2700872 Name: Address: 13261 PERRIS BLVD Actual:

1600 ft. City, State, Zip: MORENO VALLEY, CA 92553

Facility ID: 205

Permitting Agency: RIVERSIDE COUNTY

Latitude: 33.9292178 Longitude: -117.2254809

CIRCLE K STORE #2700872 Name: Address: 13261 PERRIS BLVD MORENO VALLEY, CA 92553 City,State,Zip:

Facility ID: FA0014111

Permitting Agency: Riverside County Department of Environmental Health

Latitude: 33.92791 Longitude: -117.22669

RIVERSIDE CO. UST:

CIRCLE K #2700872 Name: Address: 13261 PERRIS BLVD City, State, Zip: MORENO VALLEY, CA 92553

Region: **RIVERSIDE** 

Total Tanks: 2 N/A

Direction Distance

Elevation Site Database(s) EPA ID Number

C18 CIRCLE K STORES INC 2700872 RCRA-SQG 1000174033
NW 13261 PERRIS BLVD FINDS CAD981680028

MORENO VALLEY, CA 92553 ECHO

1/8-1/4 0.177 mi.

937 ft. Site 5 of 8 in cluster C

Relative: RCRA-SQG:

Higher Date Form Received by Agency: 1996-09-01 00:00:00.0

Actual: Handler Name: CIRCLE K STORE #872

1600 ft. Handler Address: 13261 PERRIS BLVD
Handler City, State, Zip: MORENO VALLEY, CA 92553

EPA ID: CAD981680028 Contact Name: Not reported Not reported Contact Address: Contact City, State, Zip: Not reported Contact Telephone: Not reported Contact Fax: Not reported Contact Email: Not reported Contact Title: Not reported EPA Region: 09

Land Type: Not reported

Federal Waste Generator Description: Small Quantity Generator

Non-Notifier: Not reported
Biennial Report Cycle: Not reported
Accessibility: Not reported
Active Site Indicator: Handler Activities

State District Owner: CA
State District: 4

Mailing Address: 5811 MANZANITA AVE
Mailing City, State, Zip: CARMICHAEL, CA 95608

Owner Name:

Owner Type:

Operator Name:

Operator Type:

Oper

Short-Term Generator Activity: No Importer Activity: No Mixed Waste Generator: No Transporter Activity: No Transfer Facility Activity: No Recycler Activity with Storage: No Small Quantity On-Site Burner Exemption: No Smelting Melting and Refining Furnace Exemption: No **Underground Injection Control:** No Off-Site Waste Receipt: No Universal Waste Indicator: No Universal Waste Destination Facility: No Federal Universal Waste: No

Active Site Fed-Reg Treatment Storage and Disposal Facility:
Active Site Converter Treatment storage and Disposal Facility:
Active Site State-Reg Treatment Storage and Disposal Facility:
Active Site State-Reg Handler:

Not reported
Not reported
---

Federal Facility Indicator:

Hazardous Secondary Material Indicator:

Not reported
NN

Commercial TSD Indicator: No

Sub-Part K Indicator:

Treatment Storage and Disposal Type:

2018 GPRA Permit Baseline:

2018 GPRA Renewals Baseline:

Not on the Baseline

Permit Renewals Workload Universe:

Not reported

Not reported

Not reported

**EDR ID Number** 

Distance EDR ID Number
Elevation Site EDR ID Number
Database(s) EPA ID Number

# CIRCLE K STORES INC 2700872 (Continued)

1000174033

Permit Workload Universe:

Permit Progress Universe:

Post-Closure Workload Universe:

Closure Workload Universe:

Not reported
Not reported
Not reported

202 GPRA Corrective Action Baseline:

Corrective Action Workload Universe:

No Subject to Corrective Action Universe:

No Non-TSDFs Where RCRA CA has Been Imposed Universe:

TSDFs Potentially Subject to CA Under 3004 (u)/(v) Universe:

No TSDFs Only Subject to CA under Discretionary Auth Universe:

No

Corrective Action Priority Ranking: No NCAPS ranking

Environmental Control Indicator:

Institutional Control Indicator:

Human Exposure Controls Indicator:

Groundwater Controls Indicator:

N/A

Operating TSPE Universe:

Operating TSDF Universe:

Full Enforcement Universe:

Not reported

Not reported

Significant Non-Complier Universe:

Unaddressed Significant Non-Complier Universe:

No Addressed Significant Non-Complier Universe:

No Significant Non-Complier With a Compliance Schedule Universe:

No

Financial Assurance Required: Not reported

Handler Date of Last Change: 2002-06-27 03:29:55.0

Recognized Trader-Importer:

Recognized Trader-Exporter:

Importer of Spent Lead Acid Batteries:

No
Exporter of Spent Lead Acid Batteries:

No

Recycler Activity Without Storage:

Manifest Broker:

Sub-Part P Indicator:

Not reported

Not reported

Not reported

Handler - Owner Operator:

Owner/Operator Indicator: Owner

Owner/Operator Name: CIRCLE K CORP

Legal Status: Private

Date Became Current: Not reported

Date Ended Current: Not reported

Owner/Operator Address: NOT REQUIRED

Owner/Operator City, State, Zip: NOT REQUIRED, ME 99999

Owner/Operator Telephone: 415-555-1212
Owner/Operator Telephone Ext: Not reported
Owner/Operator Fax: Not reported
Owner/Operator Email: Not reported

Owner/Operator Indicator: Operator
Owner/Operator Name: NOT REQUIRED

Legal Status: Private
Date Became Current: Not reported
Date Ended Current: Not reported
Owner/Operator Address: NOT REQUIRED

Owner/Operator City, State, Zip: NOT REQUIRED, ME 99999

Owner/Operator Telephone: 415-555-1212
Owner/Operator Telephone Ext: Not reported
Owner/Operator Fax: Not reported
Owner/Operator Email: Not reported

Distance Elevation Site

Site Database(s) EPA ID Number

## CIRCLE K STORES INC 2700872 (Continued)

1000174033

**EDR ID Number** 

Historic Generators:

Receive Date: 1996-09-01 00:00:00.0

Handler Name: CIRCLE K STORE #872

Federal Waste Generator Description: Small Quantity Generator

State District Owner:

CA
Large Quantity Handler of Universal Waste:

No
Recognized Trader Importer:

No
Recognized Trader Exporter:

No
Spent Lead Acid Battery Importer:

No
Spent Lead Acid Battery Exporter:

No
Current Record:

Yes

Non Storage Recycler Activity: Not reported Electronic Manifest Broker: Not reported

Receive Date: 1986-10-16 00:00:00.0

Handler Name: CIRCLE K STORE #872

Federal Waste Generator Description: Large Quantity Generator

State District Owner:

Large Quantity Handler of Universal Waste:

No
Recognized Trader Importer:

No
Recognized Trader Exporter:

No
Spent Lead Acid Battery Importer:

No
Spent Lead Acid Battery Exporter:

No
Current Record:

No

Non Storage Recycler Activity: Not reported Electronic Manifest Broker: Not reported

List of NAICS Codes and Descriptions:

NAICS Code: 44511

NAICS Description: SUPERMARKETS AND OTHER GROCERY (EXCEPT CONVENIENCE) STORES

Facility Has Received Notices of Violations:

Violations: No Violations Found

**Evaluation Action Summary:** 

Evaluations: No Evaluations Found

FINDS:

Registry ID: 110006473716

Click Here:

Environmental Interest/Information System:

RCRAInfo is a national information system that supports the Resource Conservation and Recovery Act (RCRA) program through the tracking of events and activities related to facilities that generate, transport, and treat, store, or dispose of hazardous waste. RCRAInfo allows RCRA program staff to track the notification, permit, compliance, and

corrective action activities required under RCRA.

Registry ID: 110055656874

Click Here:

Environmental Interest/Information System:

RCRAInfo is a national information system that supports the Resource

Direction Distance

**EDR ID Number** Elevation Site **EPA ID Number** Database(s)

## CIRCLE K STORES INC 2700872 (Continued)

1000174033

N/A

**CERS** 

Conservation and Recovery Act (RCRA) program through the tracking of events and activities related to facilities that generate, transport, and treat, store, or dispose of hazardous waste. RCRAInfo allows RCRA program staff to track the notification, permit, compliance, and corrective action activities required under RCRA.

STATE MASTER

Click this hyperlink while viewing on your computer to access additional FINDS: detail in the EDR Site Report.

ECHO:

Envid: 1000174033 110006473716 Registry ID:

DFR URL: http://echo.epa.gov/detailed-facility-report?fid=110006473716

Name: CIRCLE K STORE #872 Address: 13261 PERRIS BLVD

MORENO VALLEY, CA 92553 City, State, Zip:

1000174033 Envid: Registry ID: 110055656874

DFR URL: http://echo.epa.gov/detailed-facility-report?fid=110055656874

CIRCLE K STORES INC 2700872 Name:

Address: 13261 PERRIS BLVD

City, State, Zip: MORENO VALLEY, CA 92553

**CIRCLE K #0872** 

C19 LUST S108201615 **CIRCLE K #0872** NW 13261 PERRIS BLVD. Cortese

1/8-1/4

**MORENO VALLEY, CA 92553** 

0.177 mi.

1600 ft.

937 ft. Site 6 of 8 in cluster C

Relative: RIVERSIDE CO. LUST: Higher Name: Actual:

13261 PERRIS BLVD. Address: MORENO VALLEY, CA City,State,Zip: Region: **RIVERSIDE** 

Facility ID: 200420809 Employee: Shurlow-LOP

Site Closed: Yes

Drinking Water Aquifer affected Case Type: closed/action completed Facility Status:

Casetype Decode: An Aquifer used for Drinking Water supply has been contaminated.

Fstatus Decode: Closed/Action completed

LUST:

Name: **CIRCLE K #0872** Address: 13261 PERRIS BLVD. MORENO VALLEY, CA 92553 City, State, Zip: Lead Agency: RIVERSIDE COUNTY LOP Case Type: **LUST Cleanup Site** 

Geo Track: http://geotracker.waterboards.ca.gov/profile\_report.asp?global\_id=T0606547819

Global Id: T0606547819 Latitude: 33.927996679 Longitude: -117.226604839

Status: Completed - Case Closed

Status Date: 06/26/2013 Case Worker: Not reported RB Case Number: Not reported

Distance EDR ID Number Elevation Site EDR ID Number Database(s) EPA ID Number

CIRCLE K #0872 (Continued) S108201615

Local Agency: Not reported

File Location: Local Agency Warehouse

Local Case Number: 200420809

Potential Media Affect: Aquifer used for drinking water supply

Potential Contaminants of Concern: Gasoline

Site History:

\*\*\*Data prior to 2005 does not appear in GeoTracker. Consult agency file for all site data\*\*\* On September 16, 1998, two 10,000-gallon single-walled gasoline USTs and associated product piping and fuel dispensers were removed and replaced at the site. Significant concentrations of TPHg (up to 2,800 ppm), benzene (up to 16 ppm) and MTBE (up to 63 ppm) were reported in the soil samples collected beneath the southeastern portion of the UST cavity. TPHg, BTEX, and MTBE were not reported in the soil samples collected beneath the former fuel dispensers. Approximately 1,238 tons of soil was excavated and transported off-site. In June 2004, five soil borings (B1 through B5) were completed at the site as part of due diligence assessment activities. With the exception of concentrations of TPHg (0.2 ppm) and MTBE (0.11 ppm) reported in the soil sample analyzed from boring B2, TPHg, BTEX and fuel oxygenates were not detected. The site was placed into LOP. In April 2005, one vertical exploratory soil boring (SB-1) and three angle exploratory soil borings (AB-1 through AB-3) were advanced. Boring SB-1 was drilled vertically to approximately 60 bgs near the northeast corner of the UST cavity. Boring AB-1 was drilled beneath the USTs at an approximate angle of 18 degrees to 62 feet bgs (65 feet bgs along axis of the auger). Boring AB-2 was drilled at 21 degrees to 57.7 feet bgs (61 feet bgs along axis of auger). Angle boring AB-3 was drilled at an approximate angle of 20 degrees to 59.5 feet bgs (62 feet bgs along axis of the auger). Groundwater was encountered during drilling at depths ranging from approximately 55 to 60 feet bgs. Petroleum hydrocarbons were reported in soil and groundwater samples. TPHg concentrations were reported in soil samples ranging from 0.4 ppm (AB3@33) to 41 ppm (AB1@60). BTEX were not detected in any soil samples collected from borings SB-1, AB-1 and AB-2, and between the 5 and 40 feet bgs in the soil samples collected from boring AB-3. MTBE was detected at concentrations ranging between 0.013 ppm (AB1@35) and 40 ppm (AB1@60). TPHg was reported at concentrations of 170,000 ppb and 18 ppb in groundwater hydropunch samples HP1@63 and SB1-HP1-60, respectively. Dissolved BTEX were not reported in the groundwater samples from borings AB-1 and SB-1. Dissolved MTBE was reported at concentrations of 32,000 ppb and 8,100 ppb in groundwater at HP1@63 and SB1-HP1-60, respectively. Between May 30 and June 1, 2006, groundwater monitoring wells MW-1 through MW-4 were installed. TPHg was detected in soil from each of the soil borings at depths ranging from 26 to 61 feet bgs with a maximum concentration of 120 ppm. MTBE was detected in soil from each of the soil borings at depths ranging from 46 to 61 feet bgs with a maximum concentration of 1.6 ppm. TBA was detected in soil from borings MW-2 and MW-4 with a maximum concentration of 0.90 ppm. Several volatile organic compounds (VOCs) were reported in borings MW-2, MW-3, and MW-4. MTBE in groundwater was reported in each well at concentrations ranging from 110 ppb to 2,000 ppb. TBA was reported in wells MW-2, MW-3, and MW-4 at concentrations of 7,700 ppb, 1,300 ppb, and 2,100 ppb respectively. TPHg, BTEX, the other fuel oxygenates and full-scan VOCs were not detected. On April 30 and May 8, 2007, two groundwater monitoring wells (MW-5 and MW-6) were completed to a depth of 60 feet bgs and three soil vapor extraction (SVE) wells (SVE-1 through SVE-3) were

Distance EDR ID Number Elevation Site EDR ID Number Database(s) EPA ID Number

## CIRCLE K #0872 (Continued)

S108201615

completed to depths of 45 feet, 30 feet, and 45 feet bgs. respectively. Groundwater was encountered at approximately Soil samples and groundwater samples were non-detect. Three SVE wells (SVE-1 through SVE-3) were installed in May, 2007. From May 14 to 19, 2007, a five day SVE pilot test was conducted. At the end of the 5-day event, influent TPHg concentrations were reported as 240 and 120 ppmv for wells SVE-1 and SVE-3, benzene concentrations were 4.1 and 2.0 ppmv for wells SVE-1 and SVE-3, and influent MTBE concentrations in SVE-1 decreased to 23 ppmv, while increasing in SVE-3 to 11 ppmv. 44 pounds of hydrocarbons was extracted. SVE was effective at removing hydrocarbons and would be a feasible remedial technology. In November 2007, wells MW-7 and MW-8 were installed to complete down-gradient assessment. No TPHg, BTEX or oxygenates were detected in the soil. In June 2008, ten ozone sparge (OS) wells (OS-1 though OS-10) were installed. Up to 0.91 ppm TPHg, 1.3 ppm MTBE and 0.064 ppm TBA was detected in the soil. A 30-day SVE event was started March 16, 2012 using vapor wells SVE-1, SVE-2, and SVE-3 at the request of RCDEH based on the increasing vapor concentrations at the end of the 5-day SVE pilot test. Wells SVE-2 and SVE-3 were taken off line March 30 due to low influent hydrocarbon concentrations with only SVE-1 remaining until the system was shut down April 15, 2012. Vapor samples were taken at 2 hours, 8 hours, 24 hours, and weekly thereafter. TPHg started at 190 ppmV, peaked at 430 ppmV and ended at 200 ppmV. Benzene started at 1.3 ppmV, peaked at 6.6 ppmV and ended at 2.2 ppmV. MTBE started at <0.5 ppmV, peaked at 48 ppmV and ended at 15 ppmV. 254 pounds of TPHg, 3.4 pounds of benzene, and 25 pounds of MTBE were removed at a rate of approximately 8.5 pounds per day The groundwater has been monitored since the third guarter 2006. Up to 1400 ppb TPHg, 3.2 ppb benzene, 0.73 ppb xylenes, 2.5 ppb ethylbenzene, 2900 ppb MTBE and 7700 ppb TBA has been detected in the groundwater and have decreased to non-detectable concentrations of TPHg, BTEX, and TBA since January 2010. MTBE is only detected in MW-2 and was 7 ppb during the first guarter 2012. Petroleum hydrocarbon concentrations in the groundwater have declined since 2006. Based on the rate of natural attenuation occurring at the site, ATC Associates, Inc. determined that active remediation no longer appears warranted. Contaminant decay rate calculations for the groundwater were performed for MTBE concentration reported in MW-2. Based on the decay rate calculations, well MW-2 will reach the clean-up goal of 5 a%g/L MTBE by the third quarter 2012. 60 day public comment period for closure proposal was started March 19, 2013 through April 20, 2013. June 26, 2013 - Closure documents issued by RCDEH. CASE CLOSED.

LUST:

 Global Id:
 T0606547819

 Action Type:
 ENFORCEMENT

 Date:
 07/16/2008

 Action:
 File review

Global Id: T0606547819
Action Type: ENFORCEMENT
Date: 06/08/2010
Action: Meeting

 Global Id:
 T0606547819

 Action Type:
 RESPONSE

 Date:
 12/21/2007

Action: Corrective Action Plan / Remedial Action Plan

Direction Distance Elevation

evation Site Database(s) EPA ID Number

CIRCLE K #0872 (Continued)

S108201615

**EDR ID Number** 

 Global Id:
 T0606547819

 Action Type:
 RESPONSE

 Date:
 01/15/2008

Action: Monitoring Report - Quarterly

Global Id: T0606547819
Action Type: RESPONSE
Date: 10/15/2012

Action: Monitoring Report - Quarterly

 Global Id:
 T0606547819

 Action Type:
 ENFORCEMENT

 Date:
 09/09/2008

 Action:
 File review

 Global Id:
 T0606547819

 Action Type:
 ENFORCEMENT

 Date:
 03/09/2009

 Action:
 File review

Global Id: T0606547819
Action Type: ENFORCEMENT
Date: 03/04/2013

Action: Notification - Public Notice of Case Closure - #RCDEH 030413

 Global Id:
 T0606547819

 Action Type:
 Other

 Date:
 08/03/2004

 Action:
 Leak Reported

 Global Id:
 T0606547819

 Action Type:
 RESPONSE

 Date:
 04/15/2007

Action: Monitoring Report - Quarterly

 Global Id:
 T0606547819

 Action Type:
 RESPONSE

 Date:
 10/15/2007

Action: Monitoring Report - Quarterly

 Global Id:
 T0606547819

 Action Type:
 RESPONSE

 Date:
 01/15/2013

Action: Monitoring Report - Quarterly

Global Id: T0606547819
Action Type: RESPONSE
Date: 03/25/2013

Action: Other Report / Document

 Global Id:
 T0606547819

 Action Type:
 RESPONSE

 Date:
 05/20/2013

 Action:
 Respond to Petition

Global Id: T0606547819
Action Type: ENFORCEMENT

Direction Distance Elevation

ation Site Database(s) EPA ID Number

CIRCLE K #0872 (Continued)

S108201615

**EDR ID Number** 

Date: 06/22/2009

Action: Staff Letter - #Riv Co 062209

Global Id: T0606547819
Action Type: RESPONSE
Date: 04/15/2009

Action: Monitoring Report - Quarterly

 Global Id:
 T0606547819

 Action Type:
 RESPONSE

 Date:
 12/15/2008

Action: Monitoring Report - Quarterly

 Global Id:
 T0606547819

 Action Type:
 ENFORCEMENT

 Date:
 07/31/2009

Action: Staff Letter - #RCDEH073109

 Global Id:
 T0606547819

 Action Type:
 RESPONSE

 Date:
 09/02/2008

Action: Monitoring Report - Quarterly

Global Id: T0606547819
Action Type: RESPONSE
Date: 10/15/2010

Action: Monitoring Report - Quarterly

Global Id: T0606547819
Action Type: RESPONSE
Date: 10/15/2009

Action: Monitoring Report - Quarterly

 Global Id:
 T0606547819

 Action Type:
 RESPONSE

 Date:
 01/15/2010

Action: Monitoring Report - Quarterly

 Global Id:
 T0606547819

 Action Type:
 RESPONSE

 Date:
 04/15/2010

Action: Monitoring Report - Annually

 Global Id:
 T0606547819

 Action Type:
 RESPONSE

 Date:
 07/15/2010

Action: Monitoring Report - Quarterly

 Global Id:
 T0606547819

 Action Type:
 RESPONSE

 Date:
 07/15/2007

Action: Monitoring Report - Quarterly

Global Id: T0606547819
Action Type: ENFORCEMENT
Date: 12/07/2010

Action: Staff Letter - #RCDEH 120710

Direction Distance

Elevation Site Database(s) EPA ID Number

CIRCLE K #0872 (Continued)

S108201615

**EDR ID Number** 

 Global Id:
 T0606547819

 Action Type:
 RESPONSE

 Date:
 07/15/2009

Action: Monitoring Report - Quarterly

 Global Id:
 T0606547819

 Action Type:
 ENFORCEMENT

 Date:
 07/07/2011

Action: Staff Letter - #RCDEH 070711

Global Id: T0606547819
Action Type: ENFORCEMENT
Date: 02/19/2008

Action: Technical Correspondence / Assistance / Other - #021908

 Global Id:
 T0606547819

 Action Type:
 ENFORCEMENT

 Date:
 04/03/2008

 Action:
 File review

 Global Id:
 T0606547819

 Action Type:
 ENFORCEMENT

 Date:
 05/23/2007

 Action:
 File review

 Global Id:
 T0606547819

 Action Type:
 Other

 Date:
 06/10/2004

 Action:
 Leak Discovery

 Global Id:
 T0606547819

 Action Type:
 RESPONSE

 Date:
 02/01/2011

Action: Pilot Study / Treatability Workplan

 Global Id:
 T0606547819

 Action Type:
 RESPONSE

 Date:
 01/15/2011

Action: Monitoring Report - Quarterly

 Global Id:
 T0606547819

 Action Type:
 RESPONSE

 Date:
 07/08/2013

Action: Well Destruction Report - Regulator Responded

Global Id: T0606547819
Action Type: ENFORCEMENT
Date: 09/18/2007

Action: Staff Letter - #RCDEH 091807

Global Id: T0606547819
Action Type: ENFORCEMENT
Date: 02/28/2008

Action: Staff Letter - #022808

Global Id: T0606547819
Action Type: ENFORCEMENT

Direction Distance Elevation

evation Site Database(s) EPA ID Number

CIRCLE K #0872 (Continued)

S108201615

**EDR ID Number** 

Date: 01/25/2012

Action: Staff Letter - #RCDEH 012512

 Global Id:
 T0606547819

 Action Type:
 ENFORCEMENT

 Date:
 06/26/2013

Action: Closure/No Further Action Letter - #RCDEH Closure Documents

 Global Id:
 T0606547819

 Action Type:
 ENFORCEMENT

 Date:
 03/04/2013

Action: Staff Letter - #RCDEH 030413

 Global Id:
 T0606547819

 Action Type:
 RESPONSE

 Date:
 04/15/2008

Action: CAP/RAP - Final Remediation / Design Plan

Global Id: T0606547819
Action Type: RESPONSE
Date: 04/15/2011

Action: Monitoring Report - Annually

 Global Id:
 T0606547819

 Action Type:
 RESPONSE

 Date:
 07/15/2011

Action: Monitoring Report - Quarterly

Global Id: T0606547819
Action Type: RESPONSE
Date: 10/15/2011

Action: Monitoring Report - Quarterly

 Global Id:
 T0606547819

 Action Type:
 RESPONSE

 Date:
 08/26/2011

 Action:
 Other Workplan

 Global Id:
 T0606547819

 Action Type:
 REMEDIATION

 Date:
 09/16/1998

 Action:
 Excavation

Global Id: T0606547819
Action Type: REMEDIATION
Date: 05/14/2007

Action: Soil Vapor Extraction (SVE)

 Global Id:
 T0606547819

 Action Type:
 REMEDIATION

 Date:
 03/16/2012

Action: Soil Vapor Extraction (SVE)

 Global Id:
 T0606547819

 Action Type:
 ENFORCEMENT

 Date:
 03/24/2008

Action: Staff Letter - #032408

Direction Distance

**EDR ID Number** Elevation Site Database(s) **EPA ID Number** 

#### CIRCLE K #0872 (Continued)

S108201615

Global Id: T0606547819 **ENFORCEMENT** Action Type: 06/27/2011 Date: Action: Meeting

Global Id: T0606547819 Action Type: **ENFORCEMENT** Date: 02/14/2013

Action: LOP Case Closure Summary to RB - #RCDEH 021413

Global Id: T0606547819 **ENFORCEMENT** Action Type: 03/01/2012 Date: Action: Meeting

Global Id: T0606547819 **ENFORCEMENT** Action Type: 09/30/2009 Date: Action: Meeting

Global Id: T0606547819 Action Type: Other Date: 08/30/2004 Action: Leak Stopped

Global Id: T0606547819 Action Type: **RESPONSE** Date: 01/15/2012

Action: Monitoring Report - Quarterly

Global Id: T0606547819 Action Type: **RESPONSE** Date: 03/16/2012

Action: Verbal Communication

Global Id: T0606547819 Action Type: **RESPONSE** Date: 04/15/2012

Action: Monitoring Report - Annually

LUST:

Global Id: T0606547819

Status: Open - Case Begin Date

06/10/2004 Status Date:

Global Id: T0606547819

Status: Open - Site Assessment

Status Date: 07/01/2004

T0606547819 Global Id:

Status: Open - Site Assessment

08/04/2004 Status Date:

Global Id: T0606547819 Open - Remediation Status:

Status Date: 05/14/2007

Direction
Distance

Elevation Site Database(s) EPA ID Number

CIRCLE K #0872 (Continued)

S108201615

**EDR ID Number** 

Global Id: T0606547819
Status: Open - Remediation

Status Date: 01/02/2008

Global Id: T0606547819
Status: Open - Remediation

Status Date: 02/28/2008

Global Id: T0606547819
Status: Open - Remediation

Status Date: 03/24/2008

Global Id: T0606547819
Status: Open - Remediation

Status Date: 05/12/2010

Global Id: T0606547819

Status: Open - Site Assessment

Status Date: 05/12/2010

Global Id: T0606547819

Status: Open - Eligible for Closure

Status Date: 03/04/2013

Global Id: T0606547819

Status: Completed - Case Closed

Status Date: 06/26/2013

CORTESE:

 Name:
 CIRCLE K #0872

 Address:
 13261 PERRIS BLVD.

City,State,Zip: MORENO VALLEY, CA 92553

Region: CORTESE
Envirostor Id: Not reported
Global ID: T0606547819

Site/Facility Type: LUST CLEANUP SITE

Cleanup Status: COMPLETED - CASE CLOSED

Status Date: Not reported Site Code: Not reported Latitude: Not reported Longitude: Not reported Owner: Not reported Not reported Enf Type: Swat R: Not reported Flag: active Order No: Not reported Waste Discharge System No: Not reported

Effective Date:
Region 2:
WID Id:
Solid Waste Id No:
Waste Management Uit Name:
Not reported
Not reported
Not reported
Not reported
Active Open

CERS:

Direction Distance

Elevation Site Database(s) EPA ID Number

CIRCLE K #0872 (Continued) S108201615

Name: CIRCLE K #0872 Address: 13261 PERRIS BLVD.

City,State,Zip: MORENO VALLEY, CA 92553

Site ID: 187602 CERS ID: 70606547819

CERS Description: Leaking Underground Storage Tank Cleanup Site

C20 J'S FAMILY AUTO CENTER INC RCRA NonGen / NLR 1025869202

NW 13231 PERRIS BLVD

1/8-1/4 MORENO VALLEY, CA 92553

0.197 mi.

1042 ft. Site 7 of 8 in cluster C

Relative: RCRA NonGen / NLR:
Higher Date Form Received by Agency: 2014-10-24 00:00:00.0

Actual: Handler Name: J'S FAMILY AUTO CENTER INC

1602 ft. Handler Address: 13231 PERRIS BLVD

Handler City, State, Zip: MORENO VALLEY, CA 92553

EPA ID: CAL000401572
Contact Name: JUAN MADRIGAL
Contact Address: 656 BAILEY LN

Contact City, State, Zip: SAN JACINTO, CA 92582

 Contact Telephone:
 951-391-9844

 Contact Fax:
 951-242-4734

Contact Email: JSFAMILYAUTO1@GMAIL.COM

Contact Title: Not reported EPA Region: 09
Land Type: Not reported

Federal Waste Generator Description: Not a generator, verified

Non-Notifier:

Biennial Report Cycle:

Accessibility:

Active Site Indicator:

State District Owner:

Not reported

Mailing Address: 13231 PERRIS BLVD
Mailing City, State, Zip: MORENO VALLEY, CA 92553
Owner Name: J'S FAMILY AUTO CENTER INC

Owner Type: Other

Operator Name: JUAN MADRIGAL

Operator Type: Other Short-Term Generator Activity: No Importer Activity: No Mixed Waste Generator: Nο Transporter Activity: No Transfer Facility Activity: No Recycler Activity with Storage: No Small Quantity On-Site Burner Exemption: No Smelting Melting and Refining Furnace Exemption: No **Underground Injection Control:** No Off-Site Waste Receipt: No Universal Waste Indicator: No Universal Waste Destination Facility: Nο Federal Universal Waste: No

Active Site Fed-Reg Treatment Storage and Disposal Facility:
Active Site Converter Treatment storage and Disposal Facility:
Active Site State-Reg Treatment Storage and Disposal Facility:
Not reported
Not reported

Active Site State-Reg Handler:

**EDR ID Number** 

CAL000401572

Distance Elevation Site

Site Database(s) EPA ID Number

## J'S FAMILY AUTO CENTER INC (Continued)

1025869202

**EDR ID Number** 

Federal Facility Indicator: Not reported

Hazardous Secondary Material Indicator: N

Sub-Part K Indicator: Not reported

Commercial TSD Indicator: No

Treatment Storage and Disposal Type: Not reported 2018 GPRA Permit Baseline: Not on the Baseline 2018 GPRA Renewals Baseline: Not on the Baseline Permit Renewals Workload Universe: Not reported Permit Workload Universe: Not reported Permit Progress Universe: Not reported Post-Closure Workload Universe: Not reported Closure Workload Universe: Not reported

202 GPRA Corrective Action Baseline:

Corrective Action Workload Universe:

No Subject to Corrective Action Universe:

No Non-TSDFs Where RCRA CA has Been Imposed Universe:

TSDFs Potentially Subject to CA Under 3004 (u)/(v) Universe:

No TSDFs Only Subject to CA under Discretionary Auth Universe:

No

Corrective Action Priority Ranking: No NCAPS ranking

Environmental Control Indicator:

Institutional Control Indicator:

No
Human Exposure Controls Indicator:

N/A
Groundwater Controls Indicator:

N/A

Operating TSDF Universe:

Not reported
Full Enforcement Universe:

Not reported

Significant Non-Complier Universe:

Unaddressed Significant Non-Complier Universe:

No Addressed Significant Non-Complier Universe:

No Significant Non-Complier With a Compliance Schedule Universe:

No

Financial Assurance Required: Not reported

Handler Date of Last Change: 2019-10-25 14:16:08.0

Recognized Trader-Importer:

Recognized Trader-Exporter:

No
Importer of Spent Lead Acid Batteries:

No
Exporter of Spent Lead Acid Batteries:

No
Recycler Activity Without Storage:

No
Manifest Broker:

No
Sub-Part P Indicator:

No

Handler - Owner Operator:

Owner/Operator Indicator: Operator

Owner/Operator Name: JUAN MADRIGAL

Legal Status: Other

Date Became Current: Not reported

Date Ended Current: Not reported

Owner/Operator Address: 656 BAILEY LN

Owner/Operator City,State,Zip: SAN JACINTO, CA 92582

Owner/Operator Telephone: 951-391-9844
Owner/Operator Telephone Ext: Not reported
Owner/Operator Fax: Not reported
Owner/Operator Email: Not reported

Owner/Operator Indicator: Owner

Owner/Operator Name: J'S FAMILY AUTO CENTER INC

Legal Status: Other
Date Became Current: Not reported

Direction Distance

**EDR ID Number** Elevation Site Database(s) **EPA ID Number** 

No

J'S FAMILY AUTO CENTER INC (Continued)

1025869202

Date Ended Current: Not reported

13231 PERRIS BLVD Owner/Operator Address:

Owner/Operator City, State, Zip: MORENO VALLEY, CA 92553

Owner/Operator Telephone: 951-242-2886 Owner/Operator Telephone Ext: Not reported Owner/Operator Fax: Not reported Owner/Operator Email: Not reported

Historic Generators:

Receive Date: 2014-10-24 00:00:00.0

J'S FAMILY AUTO CENTER INC Handler Name:

Not a generator, verified Federal Waste Generator Description:

Not reported State District Owner:

Large Quantity Handler of Universal Waste:

Recognized Trader Importer: Not reported Recognized Trader Exporter: Not reported Spent Lead Acid Battery Importer: Not reported Spent Lead Acid Battery Exporter: Not reported Current Record: Yes

Non Storage Recycler Activity: Not reported Electronic Manifest Broker: Not reported

List of NAICS Codes and Descriptions:

NAICS Code: 811111

NAICS Description: GENERAL AUTOMOTIVE REPAIR

Facility Has Received Notices of Violations:

Violations: No Violations Found

**Evaluation Action Summary:** 

Evaluations: No Evaluations Found

C21 **JUST TIRES #4835** CERS HAZ WASTE \$113124758 NW 13231 PERRIS BLVD **HAZNET** N/A 1/8-1/4 **MORENO VALLEY, CA 92553 CERS HWTS** 

0.197 mi. 1042 ft.

Site 8 of 8 in cluster C Relative: **CERS HAZ WASTE:** 

Higher Name: JUST TIRES #4835 Address: 13231 PERRIS BLVD Actual: MORENO VALLEY, CA 92553 City,State,Zip: 1602 ft.

Site ID: 126939 CERS ID: 10327114

CERS Description: Hazardous Waste Generator

HAZNET:

JUST TIRES #4835 Name: Address: 13231 PERRIS BLVD Address 2:

Not reported

City,State,Zip: MORENO VALLEY, CA 92553 Contact: ANTHONY J DESANTO

3307962490 Telephone: Mailing Name: Not reported

Distance

Elevation Site Database(s) EPA ID Number

JUST TIRES #4835 (Continued)

S113124758

**EDR ID Number** 

Mailing Address: 200 INNOVATION WAY DEPT 704

Year: 2014

 Gepaid:
 CAL000266025

 TSD EPA ID:
 CAD044429835

CA Waste Code: 343 - Unspecified organic liquid mixture

Disposal Method: H141 - Storage, Bulking, And/Or Transfer Off Site--No

Treatment/Reovery (H010-H129) Or (H131-H135)

Tons: 0.15

Year: 2014

 Gepaid:
 CAL000266025

 TSD EPA ID:
 CAD044429835

CA Waste Code:

Disposal Method: H141 - Storage, Bulking, And/Or Transfer Off Site--No

Treatment/Reovery (H010-H129) Or (H131-H135)

Tons: 0.025

Year: 2014

 Gepaid:
 CAL000266025

 TSD EPA ID:
 NED981723513

CA Waste Code: 352 - Other organic solids

Disposal Method: H040 - Incineration--Thermal Destruction Other Than Use As A Fuel

Tons: 0.05

Year: 2013

 Gepaid:
 CAL000266025

 TSD EPA ID:
 CAT000613893

CA Waste Code: 352 - Other organic solids

Disposal Method: H141 - Storage, Bulking, And/Or Transfer Off Site--No

Treatment/Reovery (H010-H129) Or (H131-H135)

Tons: 0.1125

Year: 2013

 Gepaid:
 CAL000266025

 TSD EPA ID:
 NVT330010000

CA Waste Code: 352 - Other organic solids

Disposal Method: H132 - Landfill Or Surface Impoundment That Will Be Closed As

Landfill( To Include On-Site Treatment And/Or Stabilization)

Tons: 0.0375

Year: 2013

 Gepaid:
 CAL000266025

 TSD EPA ID:
 CAD044429835

CA Waste Code: 343 - Unspecified organic liquid mixture

Disposal Method: H141 - Storage, Bulking, And/Or Transfer Off Site--No

Treatment/Reovery (H010-H129) Or (H131-H135)

Tons: 0.05

Year: 2012

 Gepaid:
 CAL000266025

 TSD EPA ID:
 NVT330010000

CA Waste Code: 352 - Other organic solids

Disposal Method: H132 - Landfill Or Surface Impoundment That Will Be Closed As

Landfill( To Include On-Site Treatment And/Or Stabilization)

Tons: 0.075

Direction Distance

Elevation Site Database(s) EPA ID Number

JUST TIRES #4835 (Continued)

S113124758

**EDR ID Number** 

Year: 2011

 Gepaid:
 CAL000266025

 TSD EPA ID:
 NVT330010000

CA Waste Code: 352 - Other organic solids

Disposal Method: H132 - Landfill Or Surface Impoundment That Will Be Closed As

Landfill( To Include On-Site Treatment And/Or Stabilization)

Tons: 0.1

Year: 2010

 Gepaid:
 CAL000266025

 TSD EPA ID:
 NVT330010000

CA Waste Code: 352 - Other organic solids

Disposal Method: H132 - Landfill Or Surface Impoundment That Will Be Closed As

Landfill( To Include On-Site Treatment And/Or Stabilization)

Tons: 0.1

Additional Info:

Year: 2011

Gen EPA ID: CAL000266025

Shipment Date: 20111025

Creation Date: 4/11/2012 20:30:30

 Receipt Date:
 20111107

 Manifest ID:
 002973731SKS

 Trans EPA ID:
 TXR000050930

Trans Name: SAFETY-KLEEN SYSTEMS INC

 Trans 2 EPA ID:
 OKD981588791

 Trans 2 Name:
 TRIAD TRANSPORT

 TSDF EPA ID:
 NVT330010000

 Trans Name:
 US ECOLOGY NEVADA

TSDF Alt EPA ID: Not reported TSDF Alt Name: Not reported

Waste Code Description: 352 - Other organic solids

RCRA Code: Not reported

Meth Code: H132 - Landfill Or Surface Impoundment That Will Be Closed As

Landfill( To Include On-Site Treatment And/Or Stabilization)

Quantity Tons:0.05Waste Quantity:100Quantity Unit:P

Additional Code 1: Not reported Additional Code 2: Not reported Additional Code 3: Not reported Additional Code 4: Not reported Additional Code 5: Not reported Not reported

 Shipment Date:
 20110408

 Creation Date:
 9/16/2011 18:30:21

 Receipt Date:
 20110426

 Manifest ID:
 002839672SKS

 Trans EPA ID:
 TXR000050930

Trans Name: SAFETY-KLEEN SYSTEMS INC

 Trans 2 EPA ID:
 OKD981588791

 Trans 2 Name:
 TRIAD TRANSPORT

 TSDF EPA ID:
 NVT330010000

 Trans Name:
 US ECOLOGY NEVADA

TSDF Alt EPA ID: Not reported

Direction Distance

**EDR ID Number** Elevation Site Database(s) **EPA ID Number** 

# JUST TIRES #4835 (Continued)

S113124758

TSDF Alt Name: Not reported

352 - Other organic solids Waste Code Description:

RCRA Code: Not reported

Meth Code: H132 - Landfill Or Surface Impoundment That Will Be Closed As

Landfill( To Include On-Site Treatment And/Or Stabilization)

Quantity Tons: 0.05 100 Waste Quantity: Quantity Unit:

Additional Code 1: Not reported Additional Code 2: Not reported Additional Code 3: Not reported Additional Code 4: Not reported Additional Code 5: Not reported

Additional Info:

2014 Year:

Gen EPA ID: CAL000266025

Shipment Date: 20140806

Creation Date: 2/11/2015 22:15:10

Receipt Date: 20140827 Manifest ID: 004413260SKS Trans EPA ID: TXR000081205

SAFETY-KLEEN SYSTEMS INC Trans Name:

Trans 2 EPA ID: AZR000513770

Trans 2 Name: SLT

TSDF EPA ID: NED981723513

Trans Name: CLEAN HARBORS ENVIRONMENTAL SERVICES IN

TSDF Alt EPA ID: Not reported Not reported TSDF Alt Name:

Waste Code Description: 352 - Other organic solids

RCRA Code: Not reported

Meth Code: H040 - Incineration--Thermal Destruction Other Than Use As A Fuel

Quantity Tons: 0.05 Waste Quantity: 100 Quantity Unit:

Additional Code 1: Not reported Additional Code 2: Not reported Additional Code 3: Not reported Additional Code 4: Not reported Additional Code 5: Not reported

Shipment Date: 20140806 Creation Date: 5/13/2015 9:53:27 Receipt Date: 20140825 Manifest ID: 004413261SKS Trans EPA ID: TXR000081205

SAFETY-KLEEN SYSTEMS INC Trans Name:

Trans 2 EPA ID: Not reported Trans 2 Name: Not reported TSDF EPA ID: CAD044429835

CLEAN HARBORS WILMINGTON LLC Trans Name:

TSDF Alt EPA ID: Not reported TSDF Alt Name: Not reported

343 - Unspecified organic liquid mixture Waste Code Description:

RCRA Code:

Meth Code: H141 - Storage, Bulking, And/Or Transfer Off Site--No

Direction Distance

**EDR ID Number** Elevation Site Database(s) **EPA ID Number** 

#### JUST TIRES #4835 (Continued)

S113124758

Treatment/Reovery (H010-H129) Or (H131-H135)

Quantity Tons: 0.025 Waste Quantity: 50 Quantity Unit:

Additional Code 1: Not reported Additional Code 2: Not reported Additional Code 3: Not reported Additional Code 4: Not reported Additional Code 5: Not reported

Shipment Date: 20140628

Creation Date: 9/13/2014 22:15:14 Receipt Date: 20140710 Manifest ID: 004375675SKS Trans EPA ID: TXR000081205

Trans Name: SAFETY-KLEEN SYSTEMS INC

Trans 2 EPA ID: Not reported Trans 2 Name: Not reported TSDF EPA ID: CAD044429835

CLEAN HARBORS WILMINGTON LLC Trans Name:

TSDF Alt EPA ID: Not reported TSDF Alt Name: Not reported

343 - Unspecified organic liquid mixture Waste Code Description:

RCRA Code: Not reported

Meth Code: H141 - Storage, Bulking, And/Or Transfer Off Site--No Treatment/Reovery (H010-H129) Or (H131-H135)

Quantity Tons: 0.1 Waste Quantity: 200 Quantity Unit: Ρ

Additional Code 1: Not reported Additional Code 2: Not reported Additional Code 3: Not reported Additional Code 4: Not reported Additional Code 5: Not reported

Shipment Date: 20140104

4/29/2014 22:14:58 Creation Date:

Receipt Date: 20140117 Manifest ID: 003982715SKS Trans EPA ID: TXR000081205

Trans Name: SAFETY-KLEEN SYSTEMS INC

Trans 2 EPA ID: Not reported Trans 2 Name: Not reported TSDF EPA ID: CAD044429835

CLEAN HARBORS WILMINGTON LLC Trans Name:

TSDF Alt EPA ID: Not reported TSDF Alt Name: Not reported

Waste Code Description: 343 - Unspecified organic liquid mixture

RCRA Code: Not reported

Meth Code: H141 - Storage, Bulking, And/Or Transfer Off Site--No Treatment/Reovery (H010-H129) Or (H131-H135)

Quantity Tons: 100 Waste Quantity: Quantity Unit:

Additional Code 1: Not reported Additional Code 2: Not reported Additional Code 3: Not reported

Direction Distance

Elevation Site Database(s) EPA ID Number

JUST TIRES #4835 (Continued)

S113124758

**EDR ID Number** 

Additional Code 4: Not reported Additional Code 5: Not reported

Additional Info:

Year: 2010

Gen EPA ID: CAL000266025

Shipment Date: 20100611

 Creation Date:
 1/24/2011 18:30:16

 Receipt Date:
 20100624

 Manifest ID:
 003360243FLE

 Trans EPA ID:
 TXR000050930

Trans Name: SAFETY-KLEEN SYSTEMS INC

 Trans 2 EPA ID:
 OKD981588791

 Trans 2 Name:
 TRIAD TRANSPORT

 TSDF EPA ID:
 NVT330010000

 Trans Name:
 US ECOLOGY NEVADA

TSDF Alt EPA ID: Not reported TSDF Alt Name: Not reported

Waste Code Description: 352 - Other organic solids

RCRA Code: Not reported

Meth Code: H132 - Landfill Or Surface Impoundment That Will Be Closed As

Landfill( To Include On-Site Treatment And/Or Stabilization)

Quantity Tons:0.1Waste Quantity:200Quantity Unit:P

Additional Code 1: Not reported Additional Code 2: Not reported Additional Code 3: Not reported Additional Code 4: Not reported Additional Code 5: Not reported Not reported

Additional Info:

Year: 2013

Gen EPA ID: CAL000266025

Shipment Date: 20131004

Creation Date: 11/25/2013 22:15:16

 Receipt Date:
 20131014

 Manifest ID:
 003955253SKS

 Trans EPA ID:
 TXR000081205

Trans Name: SAFETY-KLEEN SYSTEMS INC

Trans 2 EPA ID: Not reported
Trans 2 Name: Not reported
TSDF EPA ID: CAD044429835

Trans Name: CLEAN HARBORS WILMINGTON LLC

TSDF Alt EPA ID: Not reported TSDF Alt Name: Not reported

Waste Code Description: 343 - Unspecified organic liquid mixture

RCRA Code: Not reported

Meth Code: H141 - Storage, Bulking, And/Or Transfer Off Site--No

Treatment/Reovery (H010-H129) Or (H131-H135)

Quantity Tons:0.05Waste Quantity:100Quantity Unit:P

Additional Code 1: Not reported

Direction Distance

**EDR ID Number** Elevation Site Database(s) **EPA ID Number** 

JUST TIRES #4835 (Continued)

S113124758

Additional Code 2: Not reported Additional Code 3: Not reported Additional Code 4: Not reported Additional Code 5: Not reported

Shipment Date: 20131004

Creation Date: 2/24/2014 22:15:16

Receipt Date: 20131009 Manifest ID: 003955305SKS Trans EPA ID: TXR000081205

Trans Name: SAFETY-KLEEN SYSTEMS INC

Trans 2 EPA ID: Not reported Trans 2 Name: Not reported TSDF EPA ID: CAT000613893

Trans Name: SAFETY-KLEEN SYSTEMS INC

TSDF Alt EPA ID: Not reported TSDF Alt Name: Not reported

352 - Other organic solids Waste Code Description:

RCRA Code: Not reported

H141 - Storage, Bulking, And/Or Transfer Off Site--No Meth Code:

Treatment/Reovery (H010-H129) Or (H131-H135)

Quantity Tons: 0.05 Waste Quantity: 100 Quantity Unit:

Additional Code 1: Not reported Additional Code 2: Not reported Additional Code 3: Not reported Additional Code 4: Not reported Additional Code 5: Not reported

Shipment Date: 20130815

Creation Date: 2/12/2014 22:15:06

Receipt Date: 20130820 Manifest ID: 003850470SKS Trans EPA ID: TXR000081205

SAFETY-KLEEN SYSTEMS INC Trans Name:

Trans 2 EPA ID: Not reported Trans 2 Name: Not reported CAT000613893 TSDF EPA ID: Trans Name: SAFETY KLEEN TSDF Alt EPA ID: Not reported TSDF Alt Name: Not reported

Waste Code Description: 352 - Other organic solids

RCRA Code: Not reported

H141 - Storage, Bulking, And/Or Transfer Off Site--No Meth Code:

Treatment/Reovery (H010-H129) Or (H131-H135)

Quantity Tons: 0.0375 Waste Quantity: 75 Quantity Unit:

Additional Code 1: Not reported Additional Code 2: Not reported Additional Code 3: Not reported Additional Code 4: Not reported Additional Code 5: Not reported

Shipment Date: 20130415

Creation Date: 8/25/2013 22:15:09

Direction Distance

**EDR ID Number** Elevation Site Database(s) **EPA ID Number** 

## JUST TIRES #4835 (Continued)

S113124758

Receipt Date: 20130418 003569764SKS Manifest ID: Trans EPA ID: TXR000081205

Trans Name: SAFETY-KLEEN SYSTEMS INC

Trans 2 EPA ID: Not reported Trans 2 Name: Not reported CAT000613893 TSDF EPA ID:

SAFETY-KLEEN SYSTEMS INC Trans Name:

TSDF Alt EPA ID: Not reported TSDF Alt Name: Not reported

352 - Other organic solids Waste Code Description:

Not reported RCRA Code:

H141 - Storage, Bulking, And/Or Transfer Off Site--No Meth Code:

Treatment/Reovery (H010-H129) Or (H131-H135)

Quantity Tons: 0.025 Waste Quantity: 50 Quantity Unit:

Additional Code 1: Not reported Additional Code 2: Not reported Additional Code 3: Not reported Additional Code 4: Not reported Additional Code 5: Not reported

Shipment Date: 20130128

Creation Date: 8/21/2013 22:15:07 Receipt Date: 20130206 Manifest ID: 003111205SKS Trans EPA ID: TXR000081205

Trans Name: SAFETY-KLEEN SYSTEMS INC

Trans 2 EPA ID: OKD981588791 Trans 2 Name: TRIAD TRANSPORT TSDF EPA ID: NVT330010000 Trans Name: **US ECOLOGY NEVADA** 

TSDF Alt EPA ID: Not reported TSDF Alt Name: Not reported

352 - Other organic solids Waste Code Description:

RCRA Code: Not reported

Meth Code: H132 - Landfill Or Surface Impoundment That Will Be Closed As

Landfill( To Include On-Site Treatment And/Or Stabilization)

Quantity Tons: 0.0375 Waste Quantity: 75 Quantity Unit:

Additional Code 1: Not reported Not reported Additional Code 2: Not reported Additional Code 3: Additional Code 4: Not reported Additional Code 5: Not reported

Additional Info:

Year: 2012

Gen EPA ID: CAL000266025

Shipment Date: 20121204

Creation Date: 2/14/2013 22:15:16 Receipt Date: 20121217

Manifest ID: 003339965SKS Trans EPA ID: TXR000081205

Direction Distance

**EDR ID Number** Elevation Site Database(s) **EPA ID Number** 

# JUST TIRES #4835 (Continued)

S113124758

Trans Name: SAFETY-KLEEN SYSTEMS

Trans 2 EPA ID: OKD981588791 Trans 2 Name: TRIAD TRANSPORT TSDF EPA ID: NVT330010000 Trans Name: **US ECOLOGY NEVADA** 

TSDF Alt EPA ID: Not reported TSDF Alt Name: Not reported

352 - Other organic solids Waste Code Description:

RCRA Code: Not reported

Meth Code: H132 - Landfill Or Surface Impoundment That Will Be Closed As

Landfill( To Include On-Site Treatment And/Or Stabilization)

Quantity Tons: 0.0375 Waste Quantity: 75 Quantity Unit:

Additional Code 1: Not reported Additional Code 2: Not reported Additional Code 3: Not reported Additional Code 4: Not reported Additional Code 5: Not reported

Shipment Date: 20120825 Creation Date: 2/3/2013 22:15:07 Receipt Date: 20120906 Manifest ID: 003120891SKS Trans EPA ID: TXR000050930

SAFETY-KLEEN SYSTEMS INC Trans Name:

Trans 2 EPA ID: OKD981588791

Trans 2 Name: TRIAD TRANSPORT INC

TSDF EPA ID: NVT330010000

Trans Name: **US ECOLOGY NEVADA** 

TSDF Alt EPA ID: Not reported TSDF Alt Name: Not reported

Waste Code Description: 352 - Other organic solids

RCRA Code: Not reported

Meth Code: H132 - Landfill Or Surface Impoundment That Will Be Closed As

Landfill( To Include On-Site Treatment And/Or Stabilization)

**Quantity Tons:** 0.0375 Waste Quantity: 75 Quantity Unit: Р

Additional Code 1: Not reported Additional Code 2: Not reported Additional Code 3: Not reported Additional Code 4: Not reported Additional Code 5: Not reported

CERS:

Name: JUST TIRES #4835 13231 PERRIS BLVD Address: City,State,Zip: MORENO VALLEY, CA 92553

Site ID: 126939 CERS ID: 10327114

**CERS** Description: Chemical Storage Facilities

Violations:

Site ID: 126939 Site Name: Just Tires #4835 Violation Date: 4/8/2015

Direction Distance

Elevation Site Database(s) EPA ID Number

# JUST TIRES #4835 (Continued)

S113124758

**EDR ID Number** 

Citation: HSC 6.11 25404.1 - California Health and Safety Code, Chapter 6.11,

Section(s) 25404.1

Violation Description: Failure to obtain and/or maintain an active hazardous waste generator

permit.

Violation Notes: Returned to compliance on 03/29/2016.

Violation Division: Riverside County Department of Env Health

Violation Program: HW
Violation Source: CERS

Evaluation:

Eval General Type: Other/Unknown Eval Date: 03-29-2016

Violations Found: No

Eval Type: Other, not routine, done by local agency

Eval Notes: All open violations cleared

Eval Division: Riverside County Department of Env Health

Eval Program: HW
Eval Source: CERS

Eval General Type: Compliance Evaluation Inspection

Eval Date: 04-08-2015 Violations Found: Yes

Eval Type: Routine done by local agency

Eval Notes: New facility. J's Family Auto Center, 13231 Perris Blvd, Moreno

Valley. Generator 0-10

Eval Division: Riverside County Department of Env Health

Eval Program: HW
Eval Source: CERS

Eval General Type: Other/Unknown Eval Date: 07-02-2013

Violations Found: No

Eval Type: Other, not routine, done by local agency

Eval Notes: Not reported

Eval Division: Riverside County Department of Env Health

Eval Program: HW
Eval Source: CERS

Eval General Type: Other/Unknown Eval Date: 07-02-2013

Violations Found: No

Eval Type: Other, not routine, done by local agency

Eval Notes: Not reported

Eval Division: Riverside County Department of Env Health

Eval Program: HMRRP Eval Source: CERS

Enforcement Action:

 Site ID:
 126939

 Site Name:
 Just Tires #4835

 Site Address:
 13231 PERRIS BLVD

 Site City:
 MORENO VALLEY

 Site Zip:
 92553

 Enf Action Date:
 04-08-2015

Enf Action Type: Notice of Violation (Unified Program)

Enf Action Description: Notice of Violation Issued by the Inspector at the Time of Inspection

Direction Distance

Elevation Site Database(s) EPA ID Number

# JUST TIRES #4835 (Continued)

S113124758

**EDR ID Number** 

Enf Action Notes: Not reported

Enf Action Division: Riverside County Department of Env Health

Enf Action Program: HW
Enf Action Source: CERS

Coordinates:

Site ID: 126939

Facility Name: Just Tires #4835

Env Int Type Code: HWG
Program ID: 10327114
Coord Name: Not reported

Ref Point Type Desc: Center of a facility or station.

Latitude: 33.928410 Longitude: -117.226620

Affiliation:

Affiliation Type Desc: CUPA District

Entity Name: Riverside Cnty Env Health

Entity Title: Not reported

Affiliation Address: 4065 County Circle Drive, Room 104

Affiliation City: Riverside
Affiliation State: CA

Affiliation Country: Not reported Affiliation Zip: 92503

Affiliation Phone: (951) 358-5055

Affiliation Type Desc: Legal Owner

Entity Name: Goodyear Tire & Rubber Co.

Entity Title: Not reported
Affiliation Address: 200 Innovation Way

Affiliation City: AKRON
Affiliation State: OH

Affiliation Country: United States
Affiliation Zip: 44316

Affiliation Phone: (330) 796-7202

Affiliation Type Desc: Operator Entity Name: Just Tires #4835 Entity Title: Not reported Affiliation Address: Not reported Affiliation City: Not reported Affiliation State: Not reported Not reported Affiliation Country: Affiliation Zip: Not reported Affiliation Phone: (951) 924-0864

Affiliation Type Desc: Environmental Contact Entity Name: Anthony DeSanto Entity Title: Not reported

Affiliation Address: 200 Innovation Way, Dept 704

Affiliation City: Akron
Affiliation State: Oh

Affiliation Country: Not reported Affiliation Zip: 44316
Affiliation Phone: Not reported

Direction Distance

Elevation Site Database(s) EPA ID Number

# JUST TIRES #4835 (Continued)

S113124758

**EDR ID Number** 

Affiliation Type Desc: Facility Mailing Address
Entity Name: Mailing Address
Entity Title: Not reported
Affiliation Address: 13231 Perris Blvd
Affiliation City: Moreno Valley

Affiliation State: CA

Affiliation Country: Not reported
Affiliation Zip: 92553
Affiliation Phone: Not reported

Affiliation Type Desc: Parent Corporation

Entity Name: The Goodyear Tire and Rubber Company

Entity Title: Not reported
Affiliation Address: Not reported
Affiliation City: Not reported
Affiliation State: Not reported
Affiliation Country: Not reported
Affiliation Zip: Not reported
Affiliation Phone: Not reported

HWTS:

Name: JUST TIRES #4835 Address: 13231 PERRIS BLVD

Address 2: Not reported

City, State, Zip: MORENO VALLEY, CA 92553

 EPA ID:
 CAL000266025

 Inactive Date:
 06/30/2015

 Create Date:
 02/06/2003

 Last Act Date:
 06/19/2015

Mailing Name: TONY DESANTO, DEPT 704
Mailing Address: 200 INNOVATION WAY

Mailing Address 2: Not reported

Mailing City, State, Zip: AKRON, OH 443161000

Owner Name: THE GOODYEAR TIRE & RUBBER CO

Owner Address: 200 INNOVATION WAY

Owner Address 2: Not reported

Owner City,State,Zip: AKRON, OH 443161000
Contact Name: ANTHONY J DESANTO
Contact Address: 200 INNOVATION WAY

Contact Address 2: Not reported
City,State,Zip: AKRON, OH 44316

NAICS:

EPA ID: CAL000266025

Create Date: 2003-02-06 11:38:46.327

NAICS Code: 44132 NAICS Description: Tire Dealers

 Issued EPA ID Date:
 2003-02-06 11:38:46.29300

 Inactive Date:
 2015-06-30 00:00:00

 Facility Name:
 JUST TIRES #4835

 Facility Address:
 13231 PERRIS BLVD

 Facility Address 2:
 Not reported

 Facility City:
 MORENO VALLEY

Facility County:

Facility State:

CA

Facility Zip:

92553

Direction Distance

Distance Elevation Site EDR ID Number

EAR ID Number

EAR ID Number

EAR ID Number

22 MORENO VALLEY REGIONAL LEARNING CENTER ENVIROSTOR \$108407586 SSW NEC PERRIS BOULEVARD & BAY AVENUE SCH N/A

1/8-1/4 MORENO VALLEY, CA 92553

0.241 mi. 1270 ft.

Relative: ENVIROSTOR:

Lower Name: MORENO VALLEY REGIONAL LEARNING CENTER

Actual: Address: NEC PERRIS BOULEVARD & BAY AVENUE

**1580 ft.** City, State, Zip: MORENO VALLEY, CA 92553 Facility ID: 60000502

Facility ID: 60000502

Status: No Further Action

Status Date: 05/21/2007

Site Code: 404729

Site Type: School Investigation

Site Type Detailed: School
Acres: 4.26
NPL: NO
Regulatory Agencies: SMBRP
Lead Agency: SMBRP
Program Manager: Not reported
Supervisor: Shahir Haddad

Division Branch: Southern California Schools & Brownfields Outreach

Assembly: 61 Senate: 31

Special Program: Not reported

Restricted Use: NO

Site Mgmt Req: NONE SPECIFIED Funding: School District Latitude: 33.9213 Longitude: -117.2254

APN: NONE SPECIFIED

Past Use: AGRICULTURAL - ROW CROPS, RESIDENTIAL AREA

Potential COC: Under Investigation Confirmed COC: Under Investigation

Potential Description: SOIL
Alias Name: 404729

Alias Type: Project Code (Site Code)

Alias Name: 60000502

Alias Type: Envirostor ID Number

Completed Info:

Completed Area Name: PROJECT WIDE Completed Sub Area Name: Not reported

Completed Document Type: Preliminary Endangerment Assessment Workplan

Completed Date: 03/08/2007

Comments: TM approved for implementation.

Completed Area Name: PROJECT WIDE Completed Sub Area Name: Not reported

Completed Document Type: Preliminary Endangerment Assessment Report

Completed Date: 05/21/2007

Comments: DTSC issued a "No Further Action determination" based on the

preliminary Environmental Assessment report.

Completed Area Name: PROJECT WIDE Completed Sub Area Name: Not reported

Completed Document Type: Environmental Oversight Agreement

Completed Date: 12/11/2006
Comments: Not reported

Direction Distance

Elevation Site Database(s) EPA ID Number

# MORENO VALLEY REGIONAL LEARNING CENTER (Continued)

S108407586

**EDR ID Number** 

Completed Area Name: PROJECT WIDE Completed Sub Area Name: Not reported

Completed Document Type: Cost Recovery Closeout Memo

Completed Date: 06/07/2007
Comments: Project Complete.

Future Area Name: Not reported Not reported Future Sub Area Name: Future Document Type: Not reported Future Due Date: Not reported Not reported Schedule Area Name: Not reported Schedule Sub Area Name: Not reported Schedule Document Type: Schedule Due Date: Not reported Schedule Revised Date: Not reported

### SCH:

Name: MORENO VALLEY REGIONAL LEARNING CENTER

Address: NEC PERRIS BOULEVARD & BAY AVENUE

City, State, Zip: MORENO VALLEY, CA 92553

Facility ID: 60000502

Site Type: School Investigation

Site Type Detail: School

Site Mgmt. Req.: NONE SPECIFIED

Acres: 4.26
National Priorities List: NO
Cleanup Oversight Agencies: SMBRP
Lead Agency: SMBRP

Lead Agency Description: DTSC - Site Cleanup Program

Project Manager: Not reported Supervisor: Shahir Haddad

Division Branch: Southern California Schools & Brownfields Outreach

Site Code: 404729
Assembly: 61
Senate: 31
Special Program Status: Not repr

Special Program Status: Not reported
Status: No Further Action
Status Date: 05/21/2007
Restricted Use: NO

Funding: School District
Latitude: 33.9213
Longitude: -117.2254

APN: NONE SPECIFIED

Past Use: AGRICULTURAL - ROW CROPS, RESIDENTIAL AREA

Potential COC: Under Investigation Confirmed COC: Under Investigation

Potential Description: SOIL Alias Name: 404729

Alias Type: Project Code (Site Code)

Alias Name: 60000502

Alias Type: Envirostor ID Number

Completed Info:

Completed Area Name: PROJECT WIDE Completed Sub Area Name: Not reported

Completed Document Type: Preliminary Endangerment Assessment Workplan

MAP FINDINGS Map ID

Direction Distance

**EDR ID Number** Elevation Site Database(s) **EPA ID Number** 

# MORENO VALLEY REGIONAL LEARNING CENTER (Continued)

S108407586

Completed Date: 03/08/2007

Comments: TM approved for implementation.

Completed Area Name: PROJECT WIDE Completed Sub Area Name: Not reported

Completed Document Type: Preliminary Endangerment Assessment Report

Completed Date: 05/21/2007

Comments: DTSC issued a "No Further Action determination" based on the

preliminary Environmental Assessment report.

Completed Area Name: PROJECT WIDE Completed Sub Area Name: Not reported

Completed Document Type: **Environmental Oversight Agreement** 

Completed Date: 12/11/2006 Comments: Not reported

PROJECT WIDE Completed Area Name: Completed Sub Area Name: Not reported

Completed Document Type: Cost Recovery Closeout Memo

06/07/2007 Completed Date: Comments: Project Complete.

Future Area Name: Not reported Future Sub Area Name: Not reported Future Document Type: Not reported Future Due Date: Not reported Schedule Area Name: Not reported Schedule Sub Area Name: Not reported Schedule Document Type: Not reported Schedule Due Date: Not reported Schedule Revised Date: Not reported

**BAY AVENUE ELEMENTARY SCHOOL** 

**MORENO VALLEY, CA 92553** 

24801 BAY AVENUE

ENVIROSTOR S105628794

> SCH N/A

**CERS** 

1/4-1/2 0.411 mi. 2169 ft.

23

SW

**ENVIROSTOR:** Relative:

Lower BAY AVENUE ELEMENTARY SCHOOL Name:

Address: 24801 BAY AVENUE Actual:

City,State,Zip: MORENO VALLEY, CA 92553 1583 ft.

> Facility ID: 33820010 Status: No Further Action Status Date: 08/19/2003 Site Code: 404308

School Investigation Site Type:

Site Type Detailed: School Acres: 8 NPL: NO Regulatory Agencies: **DTSC** Lead Agency: **DTSC** Program Manager: Not reported Supervisor: Javier Hinojosa

Division Branch: Southern California Schools & Brownfields Outreach

Assembly: 61 Senate: 31

Special Program: Not reported

Direction Distance

Elevation Site Database(s) EPA ID Number

# **BAY AVENUE ELEMENTARY SCHOOL (Continued)**

S105628794

**EDR ID Number** 

Restricted Use: NO

Site Mgmt Req: NONE SPECIFIED Funding: School District Latitude: 33.92047 Longitude: -117.2295

APN: NONE SPECIFIED

Past Use: \* EDUCATIONAL SERVICES, AGRICULTURAL - ROW CROPS

Potential COC: DDD DDE DDT

Confirmed COC: 30006-NO 30007-NO 30008-NO

Potential Description: SOIL

Alias Name: AKA: RAMONA ELEM SCHOOL

Alias Type: Alternate Name

Alias Name: BAY AVENUE ELEMENTARY SCHOOL

Alias Type: Alternate Name

Alias Name: MORENO VALLEY UNIFIED SCHOOL DISTRICT

Alias Type: Alternate Name

Alias Name: MORENO VALLEY USD-BAY AVENUE ELEM SCHOOL

Alias Type: Alternate Name

Alias Name: 404308

Alias Type: Project Code (Site Code)

Alias Name: 33820010

Alias Type: Envirostor ID Number

Completed Info:

Completed Area Name: PROJECT WIDE Completed Sub Area Name: Not reported

Completed Document Type: Preliminary Endangerment Assessment Report

Completed Date: 08/19/2003
Comments: Not reported

Completed Area Name: PROJECT WIDE
Completed Sub Area Name: Not reported
Completed Document Type: Technical Report
Completed Date: 05/10/2002
Comments: Not reported

Completed Area Name: PROJECT WIDE
Completed Sub Area Name: Not reported
Completed Document Type: \* Workplan
Completed Date: 12/24/2002
Comments: Not reported

Completed Area Name: PROJECT WIDE Completed Sub Area Name: Not reported

Completed Document Type: Environmental Oversight Agreement

Completed Date: 01/31/2002 Comments: Not reported

Completed Area Name: PROJECT WIDE Completed Sub Area Name: Not reported

Completed Document Type: Site Inspections/Visit (Non LUR)

Completed Date: 03/14/2002 Comments: Not reported

Completed Area Name: PROJECT WIDE
Completed Sub Area Name: Not reported

Completed Document Type: Cost Recovery Closeout Memo

Completed Date: 09/08/2003

Direction Distance

Elevation Site Database(s) EPA ID Number

# **BAY AVENUE ELEMENTARY SCHOOL (Continued)**

S105628794

**EDR ID Number** 

Future Area Name: Not reported
Future Sub Area Name: Not reported
Future Document Type: Not reported
Future Due Date: Not reported
Schedule Area Name: Not reported
Schedule Sub Area Name: Not reported

Schedule Document Type: Not reported Schedule Due Date: Not reported Schedule Revised Date: Not reported

SCH:

Comments:

Name: BAY AVENUE ELEMENTARY SCHOOL

Not reported

Address: 24801 BAY AVENUE

City,State,Zip: MORENO VALLEY, CA 92553

Facility ID: 33820010

Site Type: School Investigation

Site Type Detail: School

Site Mgmt. Req.: NONE SPECIFIED

Acres: 8
National Priorities List: NO
Cleanup Oversight Agencies: DTSC
Lead Agency: DTSC
Lead Agency Description: \* DTSC
Project Manager: Not reported
Supervisor: Javier Hinojosa

Division Branch: Southern California Schools & Brownfields Outreach

 Site Code:
 404308

 Assembly:
 61

 Senate:
 31

Special Program Status: Not reported
Status: No Further Action
Status Date: 08/19/2003
Restricted Use: NO

Funding: School District
Latitude: 33.92047
Longitude: -117.2295

APN: NONE SPECIFIED

Past Use: \* EDUCATIONAL SERVICES, AGRICULTURAL - ROW CROPS

Potential COC: DDD, DDE, DDT

Confirmed COC: 30006-NO, 30007-NO, 30008-NO

Potential Description: SOIL

Alias Name: AKA: RAMONA ELEM SCHOOL

Alias Type: Alternate Name

Alias Name: BAY AVENUE ELEMENTARY SCHOOL

Alias Type: Alternate Name

Alias Name: MORENO VALLEY UNIFIED SCHOOL DISTRICT

Alias Type: Alternate Name

Alias Name: MORENO VALLEY USD-BAY AVENUE ELEM SCHOOL

Alias Type: Alternate Name

Alias Name: 404308

Alias Type: Project Code (Site Code)

Alias Name: 33820010

Alias Type: Envirostor ID Number

Direction Distance Elevation

ation Site Database(s) EPA ID Number

# **BAY AVENUE ELEMENTARY SCHOOL (Continued)**

S105628794

**EDR ID Number** 

Completed Info:

Completed Area Name: PROJECT WIDE Completed Sub Area Name: Not reported

Completed Document Type: Preliminary Endangerment Assessment Report

Completed Date: 08/19/2003 Comments: Not reported

Completed Area Name: PROJECT WIDE
Completed Sub Area Name: Not reported
Completed Document Type: Technical Report
Completed Date: 05/10/2002
Comments: Not reported

Completed Area Name: PROJECT WIDE
Completed Sub Area Name: Not reported
Completed Document Type: \* Workplan
Completed Date: 12/24/2002
Comments: Not reported

Completed Area Name: PROJECT WIDE Completed Sub Area Name: Not reported

Completed Document Type: Environmental Oversight Agreement

Completed Date: 01/31/2002 Comments: Not reported

Completed Area Name: PROJECT WIDE Completed Sub Area Name: Not reported

Completed Document Type: Site Inspections/Visit (Non LUR)

Completed Date: 03/14/2002 Comments: Not reported

Completed Area Name: PROJECT WIDE Completed Sub Area Name: Not reported

Completed Document Type: Cost Recovery Closeout Memo

Completed Date: 09/08/2003 Comments: Not reported

Future Area Name: Not reported Future Sub Area Name: Not reported Future Document Type: Not reported Future Due Date: Not reported Schedule Area Name: Not reported Schedule Sub Area Name: Not reported Schedule Document Type: Not reported Schedule Due Date: Not reported Schedule Revised Date: Not reported

CERS:

Name:BAY AVENUE ELEMENTARAddress:24801 BAY AVENUECity,State,Zip:MORENO VALLEY, CA 92553

 Site ID:
 334969

 CERS ID:
 33820010

CERS Description: School Investigation

Affiliation:

Affiliation Type Desc: Supervisor

MAP FINDINGS Map ID

Direction Distance

**EDR ID Number** Elevation Site Database(s) **EPA ID Number** 

## **BAY AVENUE ELEMENTARY SCHOOL (Continued)**

S105628794

**Entity Name:** JAVIER HINOJOSA Not reported Entity Title: Affiliation Address: Not reported Affiliation City: Not reported Affiliation State: Not reported Affiliation Country: Not reported Not reported Affiliation Zip: Affiliation Phone: Not reported

D24 **TOSCO/76 STATION #6962** S100944817 LUST SSW **HIST CORTESE** N/A

1/4-1/2 **MORENO VALLEY, CA 92553** 

0.488 mi.

2574 ft. Site 1 of 2 in cluster D

Relative: LUST REG 8:

Lower Name: TOSCO/76 STATION #6962 25020 ALESSANDRO BLVD Address: Actual:

MORENO VALLEY City: 1571 ft.

Region: 8

County: Riverside

Regional Board: Santa Ana Region

Facility Status: Preliminary site assessment underway

Case Number: 083303232T Local Case Num: 980609 Case Type: Aguifer affected Substance: Gasoline Qty Leaked: Not reported Abate Method: Not reported Cross Street: **PERRIS** Enf Type: Not reported Funding: Not reported Not reported How Discovered: How Stopped: Not reported Leak Cause: Not reported Leak Source: Not reported T0606500535 Global ID: How Stopped Date: Not reported 9/25/1998 Enter Date: Date Confirmation of Leak Began: Not reported Date Preliminary Assessment Began: 3/16/2000

Discover Date: 7/16/1998 **Enforcement Date:** Not reported Close Date: Not reported Date Prelim Assessment Workplan Submitted: Not reported Date Pollution Characterization Began: Not reported Date Remediation Plan Submitted: Not reported Date Remedial Action Underway: Not reported Date Post Remedial Action Monitoring: Not reported 9/25/1998 Enter Date:

GW Qualifies: Soil Qualifies:

Operator: Not reported Facility Contact: Not reported Not reported Interim: Oversite Program: LUST Latitude: 33.9172373

MAP FINDINGS Map ID

Direction Distance

**EDR ID Number** Elevation Site Database(s) **EPA ID Number** 

## TOSCO/76 STATION #6962 (Continued)

S100944817

Longitude: -117.2260607 MTBE Date: 7/29/2002 Max MTBE GW: 59000 MTBE Concentration: 2 Max MTBE Soil: .4 MTBE Fuel:

MTBE Tested: MTBE Detected. Site tested for MTBE & MTBE detected

MTBE Class: Staff: NOM Staff Initials: UNK Lead Agency: Local Agency 33000L Local Agency:

Hydr Basin #: SAN JACINTO (8-5) Beneficial: Not reported

Priority: Not reported Cleanup Fund Id: Not reported Work Suspended: Not reported

Summary: Not reported

HIST CORTESE:

**TOSCO/76 STATION #6962** edr\_fname:

edr\_fadd1: 25020

City,State,Zip: MORENO VALLEY, CA 92553

CORTESE Region: Facility County Code: 33 Reg By: **LTNKA** 083303232T Reg Id:

D25 **TOSCO / 76 STATION #6962** SSW 25020 ALESSANDRO BLVD 1/4-1/2 **MORENO VALLEY, CA 92553** 

LUST S107863276 Cortese N/A

**CERS** 

0.488 mi. 2574 ft.

Site 2 of 2 in cluster D

RIVERSIDE CO. LUST: Relative:

Lower Name: **TOSCO/76 STATION #6962** 25020 ALESSANDRO BLVD Address: Actual: City,State,Zip: MORENO VALLEY, CA 1571 ft.

**RIVERSIDE** Region: Facility ID: 980609 Employee: Shurlow-LOP

Site Closed: Yes

Drinking Water Aquifer affected Case Type: closed/action completed Facility Status:

Casetype Decode: An Aquifer used for Drinking Water supply has been contaminated.

Fstatus Decode: Closed/Action completed

TOSCO #6962 - WASTE OIL Name: 25020 ALESSANDRO BLVD Address: City,State,Zip: MORENO VALLEY, CA

Region: **RIVERSIDE** Facility ID: 200622573 Employee: **Boltinghous-LOP** 

Site Closed: Yes Case Type: Soil only

Facility Status: closed/action completed Casetype Decode: Soil only is impacted

Direction Distance Elevation

vation Site Database(s) EPA ID Number

## TOSCO / 76 STATION #6962 (Continued)

S107863276

**EDR ID Number** 

Fstatus Decode: Closed/Action completed

LUST:

Name:TOSCO / 76 STATION #6962Address:25020 ALESSANDRO BLVDCity,State,Zip:MORENO VALLEY, CA 92553Lead Agency:RIVERSIDE COUNTY LOP

Case Type: LUST Cleanup Site

Geo Track: http://geotracker.waterboards.ca.gov/profile\_report.asp?global\_id=T0606500535

Global Id: T0606500535
Latitude: 33.9172373
Longitude: -117.2260607

Status: Completed - Case Closed

Status Date: 12/09/2010
Case Worker: Not reported
RB Case Number: 083303232T
Local Agency: Not reported

File Location: Local Agency Warehouse

Local Case Number: 980609

Potential Media Affect: Aquifer used for drinking water supply

Potential Contaminants of Concern: Gasoline

Site History:

\*\*\*Data prior to 2005 does not appear in GeoTracker. Consult agency file for all site data\*\*\* September 1997 Soil Gas Survey: eight soil vapor samples were collected at the Site at a depth of approximately 3 feet bgs. The highest vapor concentrations detected were 941 ppmv TPHg and 1,940 ppbv benzene. MTBE was analyzed using GC method at 218,000 ppby and GS/MC method at 844,000 ppby. June 1998 UST System Upgrade: the USTs and fuel distribution system was upgraded with the installation of spill containment sumps on the fuel USTs, fill and vapor vent ports, spill containment beneath the dispensers, and replacement of fuel system product lines. Soil samples were collected from beneath the dispensers and product lines. The highest concentration detected in soil was 5,200 ppm TPHg from DI-3 at 2 feet bgs. October 1998 Soil Boring: One angle-boring (B-1) was drilled to a linear depth of 60 feet at an angle of approximately 10 degrees. The highest concentrations detected in soil were 0.87 ppm MTBE at 35 feet bgs, and 0.030 ppm total xylenes at 40 feet bgs. No TPHg, benzene, toluene, or ethyl-benzene were detected in any sample analyzed from boring B-1 December 1999 Site Investigation: Groundwater monitoring wells MW-1, MW-2, and MW-3 were installed to depths of 60 feet bgs. MTBE was detected in soil from MW-3 at concentrations of 0.092 ppm at 20 feet bgs and 0.44 ppm at 30 feet bgs. No other concentrations were detected in any of the soil samples. The highest concentrations detected in groundwater were 1,500 ppb TPHg and 2,200 ppb MTBE from well MW-3. February 2001 Site Investigation: Monitoring wells MW-4, MW-5, and MW-6 were installed to a depth of 60 feet bgs each. Maximum concentrations detected in soil were 3.2 ppm TPHg, and 5.2 ppm MTBE from MW-4 at 45 feet bgs, 55 ppm ethanol from MW-6 at 35 feet bgs, and 22 ppm methanol from MW-6 at 55 feet bgs. No BTEX were detected in any soil sample analyzed. TBA was detected at concentrations of 0.180 ppm and 0.039 ppm in MW-4 at 45 and 50 feet bgs, respectively. June 2004 Site Investigation: Off-Site groundwater monitoring wells MW-7 and MW-8 were installed to a depth of approximately 50 feet bgs each in the Walgreens parking lot, located south of the Site across Alessandro Boulevard, No TPHq. BTEX, fuel oxygenates (including MTBE), or ethanol were detected in any of the soil samples. October 2004 Well Installation: Oxygen

Map ID MAP FINDINGS
Direction

Distance
Elevation Site Database(s)

EDR ID Number Database(s) EPA ID Number

## TOSCO / 76 STATION #6962 (Continued)

S107863276

injection wells SP-4, SP-5, SP-6, and SP-8 and nested soil vapor extraction/oxygen injection wells VSP-1, VSP-2, VSP-3, and VSP-7 were installed to depths between 40 to 45 feet bgs. The maximum concentrations detected in soil samples analyzed were 13 ppm TPHg and 11 ppm MTBE from well VSP-3 at 35 feet bgs. March 2005 C-Sparge System Installation: A C-Sparge system was installed. C-Sparge system operation began on April 2, 2005 utilizing wells SP-4 through SP-6, SP-8, VSP-1 through VSP-3, and VSP-7. May 2006 Waste-Oil Site Assessment: Spill bucket replacement activities were conducted in association with the on-Site waste-oil UST. Two soil samples were collected. Total petroleum hydrocarbons as motor oil were detected at concentrations of 19,000 ppm in OW-1 at 3 feet bgs and 15,000 ppm in OW-2 at 4.5 feet bgs. TPHg was detected at 620 ppm in OW-1 at 3 feet bgs. No benzene, MTBE, or ethanol was detected in either sample. July 2006 Soil Confirmation Borings: Soil confirmation borings B-2, B-3, B-4, B-5, B-6, B-7, and B-8 were drilled to depths ranging between 46.0 to 47.5 feet bgs. Maximum concentrations detected in soil were 7.6 ppm TPHg from B-3 at 11 feet bgs, and 1.1 ppm MTBE from B-3 at 31 feet bgs. No other petroleum hydrocarbons were detected in any of the samples. January 2008 Soil Confirmation Borings: Soil confirmation borings B-9 and B-10 were drilled to a depth of 45 feet bgs each. Maximum concentrations detected in soil were 2.1 ppm MTBE, 0.0079 ppm TAME, and 0.085 ppm TBA. These concentrations were detected in boring B-10 at a depth of 30 feet. No additional hydrocarbon constituents were detected in the soil samples analyzed. December 2008 Closure Request: A Closure Request Report to CRDEH dated December 22, 2008, detailing site conditions and all assessment and remediation efforts, and recommending the case for closure. The CRDEH requested the re-installation of MW-3, MW-4 and MW-5 due to the rise in the groundwater table at the Site. Further, they requested the installation of an additional monitoring well and additional groundwater monitoring and sampling activities, and denied the Site closure. July 2009 Well Installation: Wells MW-3, MW-4, and MW-5, were destroyed and wells MW-3A, MW-4A, MW-5A, and MW-9 were installed to a depth of 41 feet bgs. The maximum concentrations detected in soil were 5.4 ppm TPHg from MW-5A at 11 feet bgs, 0.0017 J ppm benzene, and 0.048 ppm MTBE from MW-3A at 26 feet bgs and 36 feet bgs, respectively. REMEDIATION ACTIVITIES Operation of the ozone injection system began in April 2005 and was shut down in October 2009. The system operated for a total of 8,165 hours, injecting a total of approximately 73.5 pounds of ozone into the groundwater. The ozone injection system was shut down between May 2006 and April 2009 to complete confirmation soil borings, post-remedial groundwater monitoring, and request closure. The ozone injection system was restarted on April 28, 2009 for continuous operation to further remediate any residual hydrocarbons in groundwater. The system was permanently shut down on October 27, 2009 GW Monitoring: GW monitoring has been conducted quarterly since 2000. GW flow has been predominantly to the south. The depth to gw has ranged from 35 to 25 ft below grade and is currently 25 to 27 ft below grade. GW was above the top of the well screens in wells MW-1 through MW-6 and wells MW-3, MW-4, and MW-5 were replaced with deeper-screened wells. Historically, the highest groundwater concentrations were detected in MW-3 and MW-4 near the UST cavity. Recent groundwater monitoring shows no TPHg or BTEX detections in any of the wells and 1.2 and 0.51 ppb MTBE detections in MW-4A and MW-9. Soil Confirmation: Jul 2006 Five confirmation soil borings were drilled to 46 ft below grade to

Direction Distance Elevation

Site Database(s) EPA ID Number

### TOSCO / 76 STATION #6962 (Continued)

S107863276

**EDR ID Number** 

verify the effectiveness of remediation associated with the gasoline release. Up to 7.6 ppm TPPH (B-3 at 36 ft) and 1.1 ppm MTBE (B-5 @ 31) were detected in the soil. No BTEX was detected. Jan 2008 Two additional confirmation soil borings were drilled to further assess area where elevated MTBE detected in confirmation boring B-5 (1.1 ppm). No TPHg or BTEX was detected. Up to 2.1 ppm MTBE (B-10 @ 30 ft) was detected. Closure request: February 2009 - Closure was denied by RCDEH based on elevated MTBE below the water table (2.1 ppm) and submerged well screens. Installation of a well southeast of the USTs and replacement of submerged wells MW-3, MW-4, and MW-5 was required. The highest soil sample below the water table near B-5 was required to be sampled for chromium. Further Soil & Groundwater Verification: July 2009 - Wells MW-3, MW-4, and MW-5, were destroyed by pressure grouting and wells MW-3A, MW-4A, MW-5A, and MW-9 were installed to a depth of 41 feet bgs. The wells were screened from 20-40 ft bgs. The maximum concentrations detected in soil were 5.4 ppm TPHg from MW-5A at 11 feet bgs, 0.0017 J ppm benzene, and 0.048 ppm MTBE from MW-3A at 26 feet bgs and 36 feet bgs, respectively. The new wells were sampled for 3 quarters. During the last quarterly monitoring event, all wells were non-detect for TPHg and BTEX and 1.2 and 0.51 ppb MTBE was detected in MW-4A and MW-9. Sept-Oct. 2009 All wells associated with this UST cleanup were properly destroyed. Dec 9, 2010 Case closed/ NFA required by Riv Co LOP.

LUST:

 Global Id:
 T0606500535

 Action Type:
 ENFORCEMENT

 Date:
 11/06/2008

 Action:
 File review

 Global Id:
 T0606500535

 Action Type:
 ENFORCEMENT

 Date:
 10/26/2004

 Action:
 File review

 Global Id:
 T0606500535

 Action Type:
 ENFORCEMENT

 Date:
 09/16/2008

 Action:
 File review

 Global Id:
 T0606500535

 Action Type:
 ENFORCEMENT

 Date:
 02/24/2009

Action: Staff Letter - #RCDEH 022409

Global Id: T0606500535
Action Type: ENFORCEMENT
Date: 12/18/2008

Action: Staff Letter - #RCDEH 121808

 Global Id:
 T0606500535

 Action Type:
 Other

 Date:
 07/21/1998

 Action:
 Leak Reported

 Global Id:
 T0606500535

 Action Type:
 RESPONSE

 Date:
 04/15/2008

Direction Distance

Elevation Site Database(s) EPA ID Number

# TOSCO / 76 STATION #6962 (Continued)

S107863276

**EDR ID Number** 

Action: Monitoring Report - Quarterly

 Global Id:
 T0606500535

 Action Type:
 ENFORCEMENT

 Date:
 06/19/2009

Action: Staff Letter - #RCDEH 061909

 Global Id:
 T0606500535

 Action Type:
 ENFORCEMENT

 Date:
 06/22/2009

Action: Notice of Responsibility - #RCDEH 062209

 Global Id:
 T0606500535

 Action Type:
 ENFORCEMENT

 Date:
 08/13/2009

Action: Staff Letter - #Riv Co 081309

 Global Id:
 T0606500535

 Action Type:
 RESPONSE

 Date:
 02/06/2009

 Action:
 Request for Closure

Global Id: T0606500535
Action Type: RESPONSE
Date: 07/15/2008

Action: Monitoring Report - Quarterly

 Global Id:
 T0606500535

 Action Type:
 RESPONSE

 Date:
 01/15/2008

Action: Monitoring Report - Quarterly

 Global Id:
 T0606500535

 Action Type:
 RESPONSE

 Date:
 07/20/2007

 Action:
 Other Workplan

 Global Id:
 T0606500535

 Action Type:
 RESPONSE

 Date:
 10/15/2007

Action: Monitoring Report - Quarterly

Global Id: T0606500535
Action Type: ENFORCEMENT
Date: 09/16/2009

Action: Letter - Notice - #Riv Co 091609

 Global Id:
 T0606500535

 Action Type:
 RESPONSE

 Date:
 01/15/2009

Action: Monitoring Report - Quarterly

 Global Id:
 T0606500535

 Action Type:
 RESPONSE

 Date:
 08/14/2009

Action: Well Installation Report

Direction Distance

Elevation Site Database(s) EPA ID Number

# TOSCO / 76 STATION #6962 (Continued)

S107863276

**EDR ID Number** 

 Global Id:
 T0606500535

 Action Type:
 RESPONSE

 Date:
 02/06/2009

 Action:
 Request for Closure

Global Id: T0606500535
Action Type: RESPONSE
Date: 10/15/2008

Action: Monitoring Report - Quarterly

 Global Id:
 T0606500535

 Action Type:
 RESPONSE

 Date:
 03/31/2009

Action: Well Installation Workplan

Global Id: T0606500535
Action Type: RESPONSE
Date: 04/15/2009

Action: Monitoring Report - Quarterly

Global Id: T0606500535
Action Type: RESPONSE
Date: 01/11/2008

Action: Other Report / Document

 Global Id:
 T0606500535

 Action Type:
 RESPONSE

 Date:
 08/19/2009

Action: Site Assessment Report

 Global Id:
 T0606500535

 Action Type:
 RESPONSE

 Date:
 10/15/2009

Action: Monitoring Report - Quarterly

 Global Id:
 T0606500535

 Action Type:
 RESPONSE

 Date:
 01/15/2010

Action: Monitoring Report - Quarterly

 Global Id:
 T0606500535

 Action Type:
 RESPONSE

 Date:
 04/15/2010

Action: Monitoring Report - Annually

 Global Id:
 T0606500535

 Action Type:
 RESPONSE

 Date:
 07/15/2010

Action: Monitoring Report - Quarterly

 Global Id:
 T0606500535

 Action Type:
 RESPONSE

 Date:
 10/15/2010

Action: Monitoring Report - Quarterly

Global Id: T0606500535
Action Type: RESPONSE

Direction Distance

Elevation Site Database(s) EPA ID Number

## TOSCO / 76 STATION #6962 (Continued)

S107863276

**EDR ID Number** 

Date: 07/15/2009

Action: Monitoring Report - Quarterly

Global Id: T0606500535
Action Type: ENFORCEMENT
Date: 12/08/2010

Action: File review - #RCDEH Upload Site File 3/14/2011

 Global Id:
 T0606500535

 Action Type:
 ENFORCEMENT

 Date:
 08/17/2010

Action: Staff Letter - #RCDEH 081710

 Global Id:
 T0606500535

 Action Type:
 RESPONSE

 Date:
 10/18/2010

Action: Well Destruction Report

 Global Id:
 T0606500535

 Action Type:
 ENFORCEMENT

 Date:
 11/19/2007

 Action:
 File review

 Global Id:
 T0606500535

 Action Type:
 ENFORCEMENT

 Date:
 09/14/2007

Action: Technical Correspondence / Assistance / Other - #RCDEH 091407

 Global Id:
 T0606500535

 Action Type:
 ENFORCEMENT

 Date:
 05/24/2007

Action: Staff Letter - #RCDEH 052407

Global Id: T0606500535
Action Type: ENFORCEMENT
Date: 03/24/2008

Action: Staff Letter - #RCDEH032408

 Global Id:
 T0606500535

 Action Type:
 ENFORCEMENT

 Date:
 12/09/2010

Action: Closure/No Further Action Letter - #RCDEH Closure

Global Id: T0606500535
Action Type: Other
Date: 07/16/1998
Action: Leak Discovery

 Global Id:
 T0606500535

 Action Type:
 REMEDIATION

 Date:
 04/01/2005

Action: In Situ Physical/Chemical Treatment (other than SVE)

 Global Id:
 T0606500535

 Action Type:
 Other

 Date:
 06/24/1998

 Action:
 Leak Stopped

Direction Distance

Elevation Site Database(s) EPA ID Number

# TOSCO / 76 STATION #6962 (Continued)

S107863276

**EDR ID Number** 

LUST:

Global Id: T0606500535

Status: Open - Case Begin Date

Status Date: 06/24/1998

Global Id: T0606500535

Status: Open - Site Assessment

Status Date: 10/23/1998

Global Id: T0606500535
Status: Open - Remediation

Status Date: 11/01/2004

Global Id: T0606500535

Status: Open - Verification Monitoring

Status Date: 07/19/2006

Global Id: T0606500535

Status: Completed - Case Closed

Status Date: 12/09/2010

Name: TOSCO/ 76 STATION #6962 - WASTE OIL RELEASE

Address: 25020 ALESSANDRO BLVD
City,State,Zip: MORENO VALLEY, CA 92553
Lead Agency: RIVERSIDE COUNTY LOP

Case Type: LUST Cleanup Site

Geo Track: http://geotracker.waterboards.ca.gov/profile\_report.asp?global\_id=T0606504503

Global Id: T0606504503 Latitude: 33.917604 Longitude: -117.225908

Status: Completed - Case Closed

Status Date: 02/28/2007
Case Worker: SCB
RB Case Number: Not reported

Local Agency: RIVERSIDE COUNTY LOP

File Location: Local Agency
Local Case Number: 200622573
Potential Media Affect: Soil

Potential Contaminants of Concern: Waste Oil / Motor / Hydraulic / Lubricating

Site History: Not reported

LUST:

Global Id: T0606504503

Contact Type: Local Agency Caseworker
Contact Name: SHARON BOLTINGHOUSE
Organization Name: RIVERSIDE COUNTY LOP
Address: 3880 LEMON ST SUITE 200

City: RIVERSIDE
Email: sbolting@rivco.org
Phone Number: 9519558980

LUST:

 Global Id:
 T0606504503

 Action Type:
 Other

 Date:
 05/25/2006

 Action:
 Leak Reported

MAP FINDINGS Map ID

Direction Distance

**EDR ID Number** Elevation Site Database(s) **EPA ID Number** 

# TOSCO / 76 STATION #6962 (Continued)

S107863276

T0606504503 Global Id: **ENFORCEMENT** Action Type: Date: 02/27/2007

Action: File review - #RCDEG Site File 11/23/2010

Global Id: T0606504503 **RESPONSE** Action Type: Date: 08/04/2006

Action: Preliminary Site Assessment Report

Global Id: T0606504503 **RESPONSE** Action Type: Date: 08/14/2006

Action: Preliminary Site Assessment Workplan

Global Id: T0606504503 **RESPONSE** Action Type: 08/18/2013 Date:

Action: Tank Removal Report / UST Sampling Report

Global Id: T0606504503 **ENFORCEMENT** Action Type: Date: 06/14/2006

Action: Notice of Responsibility

T0606504503 Global Id: Action Type: **ENFORCEMENT** Date: 02/28/2007

Action: Closure/No Further Action Letter

Global Id: T0606504503 Action Type: Other Date: 05/25/2006 Action: Leak Discovery

Global Id: T0606504503 Action Type: REMEDIATION Date: 05/17/2006

Other (Use Description Field) Action:

T0606504503 Global Id: Action Type: Other Date: 05/17/2006 Action: Leak Stopped

LUST:

T0606504503 Global Id:

Open - Case Begin Date Status:

05/17/2006 Status Date:

Global Id: T0606504503

Status: Open - Site Assessment

Status Date: 06/01/2006

Global Id: T0606504503

Status: Open - Site Assessment

06/08/2006 Status Date:

Direction Distance

Elevation Site Database(s) EPA ID Number

TOSCO / 76 STATION #6962 (Continued)

S107863276

**EDR ID Number** 

Global Id: T0606504503

Status: Open - Site Assessment

Status Date: 06/09/2006

Global Id: T0606504503

Status: Open - Site Assessment

Status Date: 06/15/2006

Global Id: T0606504503

Status: Open - Site Assessment

Status Date: 11/08/2006

Global Id: T0606504503

Status: Completed - Case Closed

Status Date: 02/28/2007

CORTESE:

Name: TOSCO / 76 STATION #6962 Address: 25020 ALESSANDRO BLVD City,State,Zip: MORENO VALLEY, CA 92553

Region: CORTESE
Envirostor Id: Not reported
Global ID: T0606500535

Site/Facility Type: LUST CLEANUP SITE

Cleanup Status: COMPLETED - CASE CLOSED

Status Date: Not reported Site Code: Not reported Latitude: Not reported Longitude: Not reported Owner: Not reported Enf Type: Not reported Not reported Swat R: Flag: active Order No: Not reported

Waste Discharge System No:

Effective Date:

Region 2:

WID Id:

Solid Waste Id No:

Waste Management Uit Name:

Not reported

Not reported

Not reported

Not reported

Not reported

Not reported

Active Open

Name: TOSCO/ 76 STATION #6962 - WASTE OIL RELEASE

Address: 25020 ALESSANDRO BLVD
City, State, Zip: MORENO VALLEY, CA 92553

Region: CORTESE
Envirostor Id: Not reported
Global ID: T0606504503

Site/Facility Type: LUST CLEANUP SITE

Cleanup Status: COMPLETED - CASE CLOSED

Status Date: Not reported
Site Code: Not reported
Latitude: Not reported
Longitude: Not reported
Owner: Not reported
Enf Type: Not reported

Direction Distance

Elevation Site Database(s) EPA ID Number

TOSCO / 76 STATION #6962 (Continued)

S107863276

**EDR ID Number** 

Swat R: Not reported Flag: active Order No: Not reported Waste Discharge System No: Not reported Effective Date: Not reported Not reported Region 2: WID Id: Not reported Solid Waste Id No: Not reported Waste Management Uit Name: Not reported File Name: Active Open

CERS:

Name: TOSCO/ 76 STATION #6962 - WASTE OIL RELEASE

Address: 25020 ALESSANDRO BLVD City, State, Zip: MORENO VALLEY, CA 92553

Site ID: 187715 CERS ID: 10606504503

CERS Description: Leaking Underground Storage Tank Cleanup Site

Affiliation:

Affiliation Type Desc: Local Agency Caseworker

Entity Name: SHARON BOLTINGHOUSE - RIVERSIDE COUNTY LOP

Entity Title: Not reported

Affiliation Address: 3880 LEMON ST SUITE 200

Affiliation City: RIVERSIDE Affiliation State: CA

Affiliation Country: Not reported Affiliation Zip: Not reported Affiliation Phone: 9519558980

Name:TOSCO / 76 STATION #6962Address:25020 ALESSANDRO BLVDCity,State,Zip:MORENO VALLEY, CA 92553

Site ID: 251187 CERS ID: 70606500535

CERS Description: Leaking Underground Storage Tank Cleanup Site

26 PROPOSED ALESSANDRO ADMINISTRATION BLDG. EXPANSION ENVIROSTOR

SE ALESSANDRO BOULEVARD/CHARA STREET 1/2-1 MORENO VALLEY, CA 92553

0.690 mi. 3645 ft.

Relative: ENVIROSTOR:

Lower Name: PROPOSED ALESSANDRO ADMINISTRATION BLDG. EXPANSION - EAST PROPERTY

Actual: Address: ALESSANDRO BOULEVARD/CHARA STREET

**1580 ft.** City, State, Zip: MORENO VALLEY, CA 92553

 Facility ID:
 60000944

 Status:
 No Further Action

 Status Date:
 11/06/2008

 Site Code:
 404810

Site Type: School Investigation

Site Type Detailed: School
Acres: 5.1
NPL: NO
Regulatory Agencies: SMBRP
Lead Agency: SMBRP

S109149568

N/A

SCH

Direction Distance

Elevation Site Database(s) EPA ID Number

## PROPOSED ALESSANDRO ADMINISTRATION BLDG. EXPANSION - EAST PR (Continued)

S109149568

**EDR ID Number** 

Program Manager: Not reported Supervisor: Shahir Haddad

Division Branch: Southern California Schools & Brownfields Outreach

Assembly: 61 Senate: 31

Special Program: Not reported

Restricted Use: NO

Site Mgmt Req: NONE SPECIFIED Funding: School District Latitude: 33.918 Longitude: -117.2131

APN: NONE SPECIFIED

Past Use: AGRICULTURAL - ROW CROPS

Potential COC: Chlordane DDD DDE DDT Endrin Toxaphene

Confirmed COC: 30004-NO 30023-NO 30006-NO 30007-NO 30008-NO 30010-NO

Potential Description: SOIL

Alias Name: Alternative High School
Alias Type: Alternate Name
Alias Name: 404810

Alias Type: Project Code (Site Code)

Alias Name: 60000944

Alias Type: Envirostor ID Number

Completed Info:

Completed Area Name: PROJECT WIDE Completed Sub Area Name: Not reported

Completed Document Type: Preliminary Endangerment Assessment Report

Completed Date: 09/10/2008

Comments: DTSC approved the PEA with a Further Action determination

Completed Area Name: PROJECT WIDE Completed Sub Area Name: Not reported

Completed Document Type: Supplemental Site Investigation Report

Completed Date: 11/06/2008

Comments: DTSC concurs with the SSI that No Further Action is required.

Completed Area Name: PROJECT WIDE Completed Sub Area Name: Not reported

Completed Document Type: Environmental Oversight Agreement

Completed Date: 08/18/2008

Comments: Signed agreement sent (FedEx) to District.

Completed Area Name: PROJECT WIDE Completed Sub Area Name: Not reported

Completed Document Type: Cost Recovery Closeout Memo

Completed Date: 11/13/2008 Comments: Not reported

Not reported Future Area Name: Not reported Future Sub Area Name: Future Document Type: Not reported Not reported Future Due Date: Schedule Area Name: Not reported Schedule Sub Area Name: Not reported Not reported Schedule Document Type: Schedule Due Date: Not reported Schedule Revised Date: Not reported

Direction Distance

Elevation Site Database(s) EPA ID Number

### PROPOSED ALESSANDRO ADMINISTRATION BLDG. EXPANSION - EAST PR (Continued)

S109149568

**EDR ID Number** 

SCH:

Name: PROPOSED ALESSANDRO ADMINISTRATION BLDG, EXPANSION - EAST PROPERTY

Address: ALESSANDRO BOULEVARD/CHARA STREET

City, State, Zip: MORENO VALLEY, CA 92553

Facility ID: 60000944

Site Type: School Investigation

Site Type Detail: School

Site Mgmt. Req.: NONE SPECIFIED

Acres:

National Priorities List: NO
Cleanup Oversight Agencies: SMBRP
Lead Agency: SMBRP

Lead Agency Description: DTSC - Site Cleanup Program

5.1

Project Manager: Not reported Supervisor: Shahir Haddad

Division Branch: Southern California Schools & Brownfields Outreach

 Site Code:
 404810

 Assembly:
 61

 Senate:
 31

Special Program Status: Not reported
Status: No Further Action
Status Date: 11/06/2008

Restricted Use: NO

Funding: School District
Latitude: 33.918
Longitude: -117.2131
APN: NONE SPECIFIED

Past Use: AGRICULTURAL - ROW CROPS

Potential COC: Chlordane, DDD, DDE, DDT, Endrin, Toxaphene

Confirmed COC: 30004-NO, 30023-NO, 30006-NO, 30007-NO, 30008-NO, 30010-NO

Potential Description: SOIL

Alias Name: Alternative High School
Alias Type: Alternate Name

Alias Name: 404810

Alias Type: Project Code (Site Code)

Alias Name: 60000944

Alias Type: Envirostor ID Number

Completed Info:

Completed Area Name: PROJECT WIDE Completed Sub Area Name: Not reported

Completed Document Type: Preliminary Endangerment Assessment Report

Completed Date: 09/10/2008

Comments: DTSC approved the PEA with a Further Action determination

Completed Area Name: PROJECT WIDE Completed Sub Area Name: Not reported

Completed Document Type: Supplemental Site Investigation Report

Completed Date: 11/06/2008

Comments: DTSC concurs with the SSI that No Further Action is required.

Completed Area Name: PROJECT WIDE Completed Sub Area Name: Not reported

Completed Document Type: Environmental Oversight Agreement

Completed Date: 08/18/2008

Comments: Signed agreement sent (FedEx) to District.

Map ID MAP FINDINGS Direction

Distance Elevation Site EDR ID Number

Database(s) EPA ID Number

# PROPOSED ALESSANDRO ADMINISTRATION BLDG. EXPANSION - EAST PR (Continued)

Completed Area Name: PROJECT WIDE Completed Sub Area Name: Not reported

Completed Document Type: Cost Recovery Closeout Memo

Completed Date: 11/13/2008
Comments: Not reported

Future Area Name: Not reported Future Sub Area Name: Not reported Future Document Type: Not reported Future Due Date: Not reported Not reported Schedule Area Name: Schedule Sub Area Name: Not reported Schedule Document Type: Not reported Schedule Due Date: Not reported Schedule Revised Date: Not reported S109149568

Count: 1 records. ORPHAN SUMMARY

City	EDR ID	Site Name	Site Address	Zip	Database(s)
MORENO VALLEY	S125431918		14044 OLD 215 FRONTAGE ROAD AN	92553	ENVIROSTOR, VCP

To maintain currency of the following federal and state databases, EDR contacts the appropriate governmental agency on a monthly or quarterly basis, as required.

**Number of Days to Update:** Provides confirmation that EDR is reporting records that have been updated within 90 days from the date the government agency made the information available to the public.

## STANDARD ENVIRONMENTAL RECORDS

#### Federal NPL site list

NPL: National Priority List

National Priorities List (Superfund). The NPL is a subset of CERCLIS and identifies over 1,200 sites for priority cleanup under the Superfund Program. NPL sites may encompass relatively large areas. As such, EDR provides polygon coverage for over 1,000 NPL site boundaries produced by EPA's Environmental Photographic Interpretation Center (EPIC) and regional EPA offices.

Date of Government Version: 10/28/2020 Source: EPA
Date Data Arrived at EDR: 11/05/2020 Telephone: N/A

Date Made Active in Reports: 11/25/2020 Last EDR Contact: 12/02/2020

Number of Days to Update: 20 Next Scheduled EDR Contact: 01/11/2021
Data Release Frequency: Quarterly

**NPL Site Boundaries** 

Sources

EPA's Environmental Photographic Interpretation Center (EPIC)

Telephone: 202-564-7333

EPA Region 1 EPA Region 6

Telephone 617-918-1143 Telephone: 214-655-6659

EPA Region 3 EPA Region 7

Telephone 215-814-5418 Telephone: 913-551-7247

EPA Region 4 EPA Region 8

Telephone 404-562-8033 Telephone: 303-312-6774

EPA Region 5 EPA Region 9

Telephone 312-886-6686 Telephone: 415-947-4246

EPA Region 10

Telephone 206-553-8665

Proposed NPL: Proposed National Priority List Sites

A site that has been proposed for listing on the National Priorities List through the issuance of a proposed rule in the Federal Register. EPA then accepts public comments on the site, responds to the comments, and places on the NPL those sites that continue to meet the requirements for listing.

Date of Government Version: 10/28/2020 Source: EPA
Date Data Arrived at EDR: 11/05/2020 Telephone: N/A

Date Made Active in Reports: 11/25/2020 Last EDR Contact: 12/02/2020

Next Scheduled EDR Contact: 01/11/2021
Data Release Frequency: Quarterly

NPL LIENS: Federal Superfund Liens

Number of Days to Update: 20

Federal Superfund Liens. Under the authority granted the USEPA by CERCLA of 1980, the USEPA has the authority to file liens against real property in order to recover remedial action expenditures or when the property owner received notification of potential liability. USEPA compiles a listing of filed notices of Superfund Liens.

Date of Government Version: 10/15/1991 Date Data Arrived at EDR: 02/02/1994 Date Made Active in Reports: 03/30/1994

Number of Days to Update: 56

Source: EPA

Telephone: 202-564-4267 Last EDR Contact: 08/15/2011

Next Scheduled EDR Contact: 11/28/2011 Data Release Frequency: No Update Planned

### Federal Delisted NPL site list

Delisted NPL: National Priority List Deletions

The National Oil and Hazardous Substances Pollution Contingency Plan (NCP) establishes the criteria that the EPA uses to delete sites from the NPL. In accordance with 40 CFR 300.425.(e), sites may be deleted from the NPL where no further response is appropriate.

Date of Government Version: 10/28/2020 Date Data Arrived at EDR: 11/05/2020 Date Made Active in Reports: 11/25/2020

Number of Days to Update: 20

Source: EPA Telephone: N/A

Last EDR Contact: 12/02/2020

Next Scheduled EDR Contact: 01/11/2021 Data Release Frequency: Quarterly

### Federal CERCLIS list

FEDERAL FACILITY: Federal Facility Site Information listing

A listing of National Priority List (NPL) and Base Realignment and Closure (BRAC) sites found in the Comprehensive Environmental Response, Compensation and Liability Information System (CERCLIS) Database where EPA Federal Facilities Restoration and Reuse Office is involved in cleanup activities.

Date of Government Version: 04/03/2019 Date Data Arrived at EDR: 04/05/2019 Date Made Active in Reports: 05/14/2019

Number of Days to Update: 39

Source: Environmental Protection Agency Telephone: 703-603-8704

Last EDR Contact: 10/02/2020

Next Scheduled EDR Contact: 01/11/2021 Data Release Frequency: Varies

## SEMS: Superfund Enterprise Management System

SEMS (Superfund Enterprise Management System) tracks hazardous waste sites, potentially hazardous waste sites, and remedial activities performed in support of EPA's Superfund Program across the United States. The list was formerly know as CERCLIS, renamed to SEMS by the EPA in 2015. The list contains data on potentially hazardous waste sites that have been reported to the USEPA by states, municipalities, private companies and private persons, pursuant to Section 103 of the Comprehensive Environmental Response, Compensation, and Liability Act (CERCLA). This dataset also contains sites which are either proposed to or on the National Priorities List (NPL) and the sites which are in the screening and assessment phase for possible inclusion on the NPL.

Date of Government Version: 10/28/2020 Date Data Arrived at EDR: 11/05/2020 Date Made Active in Reports: 11/25/2020

Number of Days to Update: 20

Source: EPA

Telephone: 800-424-9346 Last EDR Contact: 12/02/2020

Next Scheduled EDR Contact: 01/25/2021 Data Release Frequency: Quarterly

#### Federal CERCLIS NFRAP site list

SEMS-ARCHIVE: Superfund Enterprise Management System Archive

SEMS-ARCHIVE (Superfund Enterprise Management System Archive) tracks sites that have no further interest under the Federal Superfund Program based on available information. The list was formerly known as the CERCLIS-NFRAP, renamed to SEMS ARCHIVE by the EPA in 2015. EPA may perform a minimal level of assessment work at a site while it is archived if site conditions change and/or new information becomes available. Archived sites have been removed and archived from the inventory of SEMS sites. Archived status indicates that, to the best of EPA's knowledge, assessment at a site has been completed and that EPA has determined no further steps will be taken to list the site on the National Priorities List (NPL), unless information indicates this decision was not appropriate or other considerations require a recommendation for listing at a later time. The decision does not necessarily mean that there is no hazard associated with a given site; it only means that based upon available information, the location is not judged to be potential NPL site.

Date of Government Version: 10/28/2020 Date Data Arrived at EDR: 11/05/2020 Date Made Active in Reports: 11/25/2020

Number of Days to Update: 20

Source: EPA

Telephone: 800-424-9346 Last EDR Contact: 12/02/2020

Next Scheduled EDR Contact: 01/25/2021 Data Release Frequency: Quarterly

### Federal RCRA CORRACTS facilities list

CORRACTS: Corrective Action Report

CORRACTS identifies hazardous waste handlers with RCRA corrective action activity.

Date of Government Version: 06/15/2020 Date Data Arrived at EDR: 06/22/2020 Date Made Active in Reports: 09/17/2020

Number of Days to Update: 87

Source: EPA

Telephone: 800-424-9346 Last EDR Contact: 09/22/2020

Next Scheduled EDR Contact: 01/04/2021 Data Release Frequency: Quarterly

#### Federal RCRA non-CORRACTS TSD facilities list

RCRA-TSDF: RCRA - Treatment, Storage and Disposal

RCRAInfo is EPA's comprehensive information system, providing access to data supporting the Resource Conservation and Recovery Act (RCRA) of 1976 and the Hazardous and Solid Waste Amendments (HSWA) of 1984. The database includes selective information on sites which generate, transport, store, treat and/or dispose of hazardous waste as defined by the Resource Conservation and Recovery Act (RCRA). Transporters are individuals or entities that move hazardous waste from the generator offsite to a facility that can recycle, treat, store, or dispose of the waste. TSDFs treat, store, or dispose of the waste.

Date of Government Version: 06/15/2020 Date Data Arrived at EDR: 06/22/2020 Date Made Active in Reports: 09/18/2020

Number of Days to Update: 88

Source: Environmental Protection Agency

Telephone: (415) 495-8895 Last EDR Contact: 09/22/2020

Next Scheduled EDR Contact: 01/04/2021 Data Release Frequency: Quarterly

## Federal RCRA generators list

RCRA-LQG: RCRA - Large Quantity Generators

RCRAInfo is EPA's comprehensive information system, providing access to data supporting the Resource Conservation and Recovery Act (RCRA) of 1976 and the Hazardous and Solid Waste Amendments (HSWA) of 1984. The database includes selective information on sites which generate, transport, store, treat and/or dispose of hazardous waste as defined by the Resource Conservation and Recovery Act (RCRA). Large quantity generators (LQGs) generate over 1,000 kilograms (kg) of hazardous waste, or over 1 kg of acutely hazardous waste per month.

Date of Government Version: 06/15/2020 Date Data Arrived at EDR: 06/22/2020 Date Made Active in Reports: 09/18/2020

Number of Days to Update: 88

Source: Environmental Protection Agency

Telephone: (415) 495-8895 Last EDR Contact: 09/22/2020

Next Scheduled EDR Contact: 01/04/2021 Data Release Frequency: Quarterly

## RCRA-SQG: RCRA - Small Quantity Generators

RCRAInfo is EPA's comprehensive information system, providing access to data supporting the Resource Conservation and Recovery Act (RCRA) of 1976 and the Hazardous and Solid Waste Amendments (HSWA) of 1984. The database includes selective information on sites which generate, transport, store, treat and/or dispose of hazardous waste as defined by the Resource Conservation and Recovery Act (RCRA). Small quantity generators (SQGs) generate between 100 kg and 1,000 kg of hazardous waste per month.

Date of Government Version: 06/15/2020 Date Data Arrived at EDR: 06/22/2020 Date Made Active in Reports: 09/18/2020

Number of Days to Update: 88

Source: Environmental Protection Agency

Telephone: (415) 495-8895 Last EDR Contact: 09/22/2020

Next Scheduled EDR Contact: 01/04/2021 Data Release Frequency: Quarterly

RCRA-VSQG: RCRA - Very Small Quantity Generators (Formerly Conditionally Exempt Small Quantity Generators)
RCRAInfo is EPA's comprehensive information system, providing access to data supporting the Resource Conservation
and Recovery Act (RCRA) of 1976 and the Hazardous and Solid Waste Amendments (HSWA) of 1984. The database
includes selective information on sites which generate, transport, store, treat and/or dispose of hazardous waste
as defined by the Resource Conservation and Recovery Act (RCRA). Very small quantity generators (VSQGs) generate
less than 100 kg of hazardous waste, or less than 1 kg of acutely hazardous waste per month.

Date of Government Version: 06/15/2020 Date Data Arrived at EDR: 06/22/2020 Date Made Active in Reports: 09/18/2020

Number of Days to Update: 88

Source: Environmental Protection Agency

Telephone: (415) 495-8895 Last EDR Contact: 09/22/2020

Next Scheduled EDR Contact: 01/04/2021 Data Release Frequency: Quarterly

### Federal institutional controls / engineering controls registries

#### LUCIS: Land Use Control Information System

LUCIS contains records of land use control information pertaining to the former Navy Base Realignment and Closure properties.

Date of Government Version: 08/06/2020 Date Data Arrived at EDR: 08/21/2020 Date Made Active in Reports: 11/11/2020

Number of Days to Update: 82

Source: Department of the Navy Telephone: 843-820-7326 Last EDR Contact: 11/05/2020

Next Scheduled EDR Contact: 02/22/2021 Data Release Frequency: Varies

### US ENG CONTROLS: Engineering Controls Sites List

A listing of sites with engineering controls in place. Engineering controls include various forms of caps, building foundations, liners, and treatment methods to create pathway elimination for regulated substances to enter environmental media or effect human health.

Date of Government Version: 10/28/2020 Date Data Arrived at EDR: 11/05/2020 Date Made Active in Reports: 11/18/2020

Number of Days to Update: 13

Source: Environmental Protection Agency

Telephone: 703-603-0695 Last EDR Contact: 11/05/2020

Next Scheduled EDR Contact: 03/08/2021 Data Release Frequency: Varies

## US INST CONTROLS: Institutional Controls Sites List

A listing of sites with institutional controls in place. Institutional controls include administrative measures, such as groundwater use restrictions, construction restrictions, property use restrictions, and post remediation care requirements intended to prevent exposure to contaminants remaining on site. Deed restrictions are generally required as part of the institutional controls.

Date of Government Version: 10/28/2020 Date Data Arrived at EDR: 11/05/2020 Date Made Active in Reports: 11/18/2020

Number of Days to Update: 13

Source: Environmental Protection Agency

Telephone: 703-603-0695 Last EDR Contact: 11/05/2020

Next Scheduled EDR Contact: 03/08/2021

Data Release Frequency: Varies

#### Federal ERNS list

ERNS: Emergency Response Notification System

Emergency Response Notification System. ERNS records and stores information on reported releases of oil and hazardous substances.

Date of Government Version: 06/15/2020 Date Data Arrived at EDR: 06/22/2020 Date Made Active in Reports: 09/17/2020

Number of Days to Update: 87

Source: National Response Center, United States Coast Guard

Telephone: 202-267-2180 Last EDR Contact: 12/15/2020

Next Scheduled EDR Contact: 04/05/2021 Data Release Frequency: Quarterly

## State- and tribal - equivalent NPL

RESPONSE: State Response Sites

Identifies confirmed release sites where DTSC is involved in remediation, either in a lead or oversight capacity.

These confirmed release sites are generally high-priority and high potential risk.

Date of Government Version: 07/27/2020 Date Data Arrived at EDR: 07/27/2020 Date Made Active in Reports: 10/08/2020

Number of Days to Update: 73

Source: Department of Toxic Substances Control

Telephone: 916-323-3400 Last EDR Contact: 10/26/2020

Next Scheduled EDR Contact: 02/08/2021 Data Release Frequency: Quarterly

### State- and tribal - equivalent CERCLIS

**ENVIROSTOR:** EnviroStor Database

The Department of Toxic Substances Control's (DTSC's) Site Mitigation and Brownfields Reuse Program's (SMBRP's) EnviroStor database identifes sites that have known contamination or sites for which there may be reasons to investigate further. The database includes the following site types: Federal Superfund sites (National Priorities List (NPL)); State Response, including Military Facilities and State Superfund; Voluntary Cleanup; and School sites. EnviroStor provides similar information to the information that was available in CalSites, and provides additional site information, including, but not limited to, identification of formerly-contaminated properties that have been released for reuse, properties where environmental deed restrictions have been recorded to prevent inappropriate land uses, and risk characterization information that is used to assess potential impacts to public health and the environment at contaminated sites.

Date of Government Version: 07/27/2020 Date Data Arrived at EDR: 07/27/2020 Date Made Active in Reports: 10/08/2020

Number of Days to Update: 73

Source: Department of Toxic Substances Control

Telephone: 916-323-3400 Last EDR Contact: 10/26/2020

Next Scheduled EDR Contact: 02/08/2021 Data Release Frequency: Quarterly

## State and tribal landfill and/or solid waste disposal site lists

SWF/LF (SWIS): Solid Waste Information System

Active, Closed and Inactive Landfills. SWF/LF records typically contain an inventory of solid waste disposal facilities or landfills. These may be active or inactive facilities or open dumps that failed to meet RCRA Section 4004 criteria for solid waste landfills or disposal sites.

Date of Government Version: 05/11/2020 Date Data Arrived at EDR: 05/12/2020 Date Made Active in Reports: 07/27/2020

Number of Days to Update: 76

Source: Department of Resources Recycling and Recovery

Telephone: 916-341-6320 Last EDR Contact: 11/10/2020

Next Scheduled EDR Contact: 02/22/2021 Data Release Frequency: Quarterly

## State and tribal leaking storage tank lists

LUST REG 6L: Leaking Underground Storage Tank Case Listing

For more current information, please refer to the State Water Resources Control Board's LUST database.

Date of Government Version: 09/09/2003 Date Data Arrived at EDR: 09/10/2003 Date Made Active in Reports: 10/07/2003

Number of Days to Update: 27

Source: California Regional Water Quality Control Board Lahontan Region (6)

Source: California Regional Water Quality Control Board Santa Ana Region (8)

Telephone: 530-542-5572 Last EDR Contact: 09/12/2011

Next Scheduled EDR Contact: 12/26/2011 Data Release Frequency: No Update Planned

LUST REG 8: Leaking Underground Storage Tanks

California Regional Water Quality Control Board Santa Ana Region (8). For more current information, please refer to the State Water Resources Control Board's LUST database.

Date of Government Version: 02/14/2005 Date Data Arrived at EDR: 02/15/2005 Date Made Active in Reports: 03/28/2005

Number of Days to Update: 41

Telephone: 909-782-4496

Last EDR Contact: 08/15/2011

Next Scheduled EDR Contact: 11/28/2011 Data Release Frequency: No Update Planned

LUST REG 4: Underground Storage Tank Leak List

Los Angeles, Ventura counties. For more current information, please refer to the State Water Resources Control Board's LUST database.

Date of Government Version: 09/07/2004 Date Data Arrived at EDR: 09/07/2004 Date Made Active in Reports: 10/12/2004

Number of Days to Update: 35

Source: California Regional Water Quality Control Board Los Angeles Region (4)

Telephone: 213-576-6710 Last EDR Contact: 09/06/2011

Next Scheduled EDR Contact: 12/19/2011 Data Release Frequency: No Update Planned

LUST REG 7: Leaking Underground Storage Tank Case Listing

Leaking Underground Storage Tank locations. Imperial, Riverside, San Diego, Santa Barbara counties.

Date of Government Version: 02/26/2004 Date Data Arrived at EDR: 02/26/2004 Date Made Active in Reports: 03/24/2004

Number of Days to Update: 27

Source: California Regional Water Quality Control Board Colorado River Basin Region (7)

Telephone: 760-776-8943 Last EDR Contact: 08/01/2011

Next Scheduled EDR Contact: 11/14/2011 Data Release Frequency: No Update Planned

LUST REG 1: Active Toxic Site Investigation

Del Norte, Humboldt, Lake, Mendocino, Modoc, Siskiyou, Sonoma, Trinity counties. For more current information, please refer to the State Water Resources Control Board's LUST database.

Date of Government Version: 02/01/2001 Date Data Arrived at EDR: 02/28/2001 Date Made Active in Reports: 03/29/2001

Number of Days to Update: 29

Source: California Regional Water Quality Control Board North Coast (1)

Telephone: 707-570-3769 Last EDR Contact: 08/01/2011

Next Scheduled EDR Contact: 11/14/2011 Data Release Frequency: No Update Planned

LUST REG 2: Fuel Leak List

Leaking Underground Storage Tank locations. Alameda, Contra Costa, Marin, Napa, San Francisco, San Mateo, Santa Clara, Solano, Sonoma counties.

Date of Government Version: 09/30/2004 Date Data Arrived at EDR: 10/20/2004 Date Made Active in Reports: 11/19/2004

Number of Days to Update: 30

Source: California Regional Water Quality Control Board San Francisco Bay Region (2)

Telephone: 510-622-2433 Last EDR Contact: 09/19/2011

Next Scheduled EDR Contact: 01/02/2012 Data Release Frequency: No Update Planned

LUST REG 9: Leaking Underground Storage Tank Report

Orange, Riverside, San Diego counties. For more current information, please refer to the State Water Resources Control Board's LUST database.

Date of Government Version: 03/01/2001 Date Data Arrived at EDR: 04/23/2001 Date Made Active in Reports: 05/21/2001

Number of Days to Update: 28

Source: California Regional Water Quality Control Board San Diego Region (9)

Telephone: 858-637-5595 Last EDR Contact: 09/26/2011

Next Scheduled EDR Contact: 01/09/2012 Data Release Frequency: No Update Planned

LUST: Leaking Underground Fuel Tank Report (GEOTRACKER)

Leaking Underground Storage Tank (LUST) Sites included in GeoTracker. GeoTracker is the Water Boards data management system for sites that impact, or have the potential to impact, water quality in California, with emphasis on groundwater.

Date of Government Version: 09/08/2020 Date Data Arrived at EDR: 09/08/2020 Date Made Active in Reports: 11/30/2020

Number of Days to Update: 83

Source: State Water Resources Control Board

Telephone: see region list Last EDR Contact: 12/04/2020

Next Scheduled EDR Contact: 03/22/2021 Data Release Frequency: Quarterly

LUST REG 3: Leaking Underground Storage Tank Database

Leaking Underground Storage Tank locations. Monterey, San Benito, San Luis Obispo, Santa Barbara, Santa Cruz counties.

Date of Government Version: 05/19/2003 Date Data Arrived at EDR: 05/19/2003 Date Made Active in Reports: 06/02/2003

Number of Days to Update: 14

Source: California Regional Water Quality Control Board Central Coast Region (3)

Telephone: 805-542-4786 Last EDR Contact: 07/18/2011

Next Scheduled EDR Contact: 10/31/2011 Data Release Frequency: No Update Planned

LUST REG 5: Leaking Underground Storage Tank Database

Leaking Underground Storage Tank locations. Alameda, Alpine, Amador, Butte, Colusa, Contra Costa, Calveras, El Dorado, Fresno, Glenn, Kern, Kings, Lake, Lassen, Madera, Mariposa, Merced, Modoc, Napa, Nevada, Placer, Plumas, Sacramento, San Joaquin, Shasta, Solano, Stanislaus, Sutter, Tehama, Tulare, Tuolumne, Yolo, Yuba counties.

Date of Government Version: 07/01/2008 Date Data Arrived at EDR: 07/22/2008 Date Made Active in Reports: 07/31/2008

Number of Days to Update: 9

Source: California Regional Water Quality Control Board Central Valley Region (5)

Telephone: 916-464-4834 Last EDR Contact: 07/01/2011

Next Scheduled EDR Contact: 10/17/2011 Data Release Frequency: No Update Planned

LUST REG 6V: Leaking Underground Storage Tank Case Listing

Leaking Underground Storage Tank locations. Inyo, Kern, Los Angeles, Mono, San Bernardino counties.

Date of Government Version: 06/07/2005 Date Data Arrived at EDR: 06/07/2005 Date Made Active in Reports: 06/29/2005

Number of Days to Update: 22

Source: California Regional Water Quality Control Board Victorville Branch Office (6)

Telephone: 760-241-7365 Last EDR Contact: 09/12/2011

Next Scheduled EDR Contact: 12/26/2011 Data Release Frequency: No Update Planned

INDIAN LUST R10: Leaking Underground Storage Tanks on Indian Land LUSTs on Indian land in Alaska, Idaho, Oregon and Washington.

Date of Government Version: 04/14/2020 Date Data Arrived at EDR: 05/20/2020 Date Made Active in Reports: 08/12/2020

Number of Days to Update: 84

Source: EPA Region 10 Telephone: 206-553-2857 Last EDR Contact: 12/16/2020

Next Scheduled EDR Contact: 02/01/2021 Data Release Frequency: Varies

INDIAN LUST R1: Leaking Underground Storage Tanks on Indian Land
A listing of leaking underground storage tank locations on Indian Land.

Date of Government Version: 04/29/2020 Date Data Arrived at EDR: 05/20/2020 Date Made Active in Reports: 08/12/2020

Number of Days to Update: 84

Source: EPA Region 1 Telephone: 617-918-1313 Last EDR Contact: 12/16/2020

Next Scheduled EDR Contact: 02/01/2021 Data Release Frequency: Varies

INDIAN LUST R4: Leaking Underground Storage Tanks on Indian Land LUSTs on Indian land in Florida, Mississippi and North Carolina.

Date of Government Version: 04/14/2020 Date Data Arrived at EDR: 05/26/2020 Date Made Active in Reports: 08/12/2020

Number of Days to Update: 78

Source: EPA Region 4 Telephone: 404-562-8677 Last EDR Contact: 12/16/2020

Next Scheduled EDR Contact: 02/01/2021 Data Release Frequency: Varies

INDIAN LUST R5: Leaking Underground Storage Tanks on Indian Land

Leaking underground storage tanks located on Indian Land in Michigan, Minnesota and Wisconsin.

Date of Government Version: 04/14/2020 Date Data Arrived at EDR: 05/20/2020 Date Made Active in Reports: 08/12/2020

Number of Days to Update: 84

Source: EPA, Region 5 Telephone: 312-886-7439 Last EDR Contact: 12/16/2020

Next Scheduled EDR Contact: 02/01/2021

Data Release Frequency: Varies

INDIAN LUST R9: Leaking Underground Storage Tanks on Indian Land LUSTs on Indian land in Arizona, California, New Mexico and Nevada

Date of Government Version: 04/08/2020 Date Data Arrived at EDR: 05/20/2020 Date Made Active in Reports: 08/12/2020

Number of Days to Update: 84

Source: Environmental Protection Agency

Telephone: 415-972-3372 Last EDR Contact: 12/16/2020

Next Scheduled EDR Contact: 02/01/2021 Data Release Frequency: Varies

INDIAN LUST R8: Leaking Underground Storage Tanks on Indian Land

LUSTs on Indian land in Colorado, Montana, North Dakota, South Dakota, Utah and Wyoming.

Date of Government Version: 04/14/2020 Date Data Arrived at EDR: 05/20/2020 Date Made Active in Reports: 08/12/2020

Number of Days to Update: 84

Source: EPA Region 8 Telephone: 303-312-6271 Last EDR Contact: 12/16/2020

Next Scheduled EDR Contact: 02/01/2021 Data Release Frequency: Varies

INDIAN LUST R7: Leaking Underground Storage Tanks on Indian Land

LUSTs on Indian land in Iowa, Kansas, and Nebraska

Date of Government Version: 04/15/2020 Date Data Arrived at EDR: 05/20/2020 Date Made Active in Reports: 08/12/2020

Number of Days to Update: 84

Source: EPA Region 7 Telephone: 913-551-7003 Last EDR Contact: 12/16/2020

Next Scheduled EDR Contact: 02/01/2021 Data Release Frequency: Varies

INDIAN LUST R6: Leaking Underground Storage Tanks on Indian Land

LUSTs on Indian land in New Mexico and Oklahoma.

Date of Government Version: 04/08/2020 Date Data Arrived at EDR: 05/20/2020 Date Made Active in Reports: 08/12/2020

Number of Days to Update: 84

Source: EPA Region 6 Telephone: 214-665-6597 Last EDR Contact: 12/16/2020

Next Scheduled EDR Contact: 02/01/2021 Data Release Frequency: Varies

CPS-SLIC: Statewide SLIC Cases (GEOTRACKER)

Cleanup Program Sites (CPS; also known as Site Cleanups [SC] and formerly known as Spills, Leaks, Investigations, and Cleanups [SLIC] sites) included in GeoTracker. GeoTracker is the Water Boards data management system for sites that impact, or have the potential to impact, water quality in California, with emphasis on groundwater.

Date of Government Version: 09/08/2020 Date Data Arrived at EDR: 09/08/2020 Date Made Active in Reports: 11/30/2020

Number of Days to Update: 83

Source: State Water Resources Control Board Telephone: 866-480-1028

Last EDR Contact: 12/04/2020

Next Scheduled EDR Contact: 03/22/2021

Data Release Frequency: Varies

SLIC REG 1: Active Toxic Site Investigations

The SLIC (Spills, Leaks, Investigations and Cleanup) program is designed to protect and restore water quality

from spills, leaks, and similar discharges.

Date of Government Version: 04/03/2003 Date Data Arrived at EDR: 04/07/2003 Date Made Active in Reports: 04/25/2003

Number of Days to Update: 18

Source: California Regional Water Quality Control Board, North Coast Region (1)

Telephone: 707-576-2220 Last EDR Contact: 08/01/2011

Next Scheduled EDR Contact: 11/14/2011 Data Release Frequency: No Update Planned

SLIC REG 2: Spills, Leaks, Investigation & Cleanup Cost Recovery Listing

The SLIC (Spills, Leaks, Investigations and Cleanup) program is designed to protect and restore water quality

from spills, leaks, and similar discharges.

Date of Government Version: 09/30/2004 Date Data Arrived at EDR: 10/20/2004 Date Made Active in Reports: 11/19/2004

Number of Days to Update: 30

Source: Regional Water Quality Control Board San Francisco Bay Region (2)

Telephone: 510-286-0457 Last EDR Contact: 09/19/2011

Next Scheduled EDR Contact: 01/02/2012 Data Release Frequency: No Update Planned

SLIC REG 3: Spills, Leaks, Investigation & Cleanup Cost Recovery Listing

The SLIC (Spills, Leaks, Investigations and Cleanup) program is designed to protect and restore water quality

from spills, leaks, and similar discharges.

Date of Government Version: 05/18/2006 Date Data Arrived at EDR: 05/18/2006 Date Made Active in Reports: 06/15/2006

Number of Days to Update: 28

Source: California Regional Water Quality Control Board Central Coast Region (3)

Telephone: 805-549-3147 Last EDR Contact: 07/18/2011

Next Scheduled EDR Contact: 10/31/2011 Data Release Frequency: No Update Planned

SLIC REG 4: Spills, Leaks, Investigation & Cleanup Cost Recovery Listing

The SLIC (Spills, Leaks, Investigations and Cleanup) program is designed to protect and restore water quality

from spills, leaks, and similar discharges.

Date of Government Version: 11/17/2004 Date Data Arrived at EDR: 11/18/2004 Date Made Active in Reports: 01/04/2005

Number of Days to Update: 47

Source: Region Water Quality Control Board Los Angeles Region (4)

Telephone: 213-576-6600 Last EDR Contact: 07/01/2011

Next Scheduled EDR Contact: 10/17/2011 Data Release Frequency: No Update Planned

SLIC REG 5: Spills, Leaks, Investigation & Cleanup Cost Recovery Listing

The SLIC (Spills, Leaks, Investigations and Cleanup) program is designed to protect and restore water quality

from spills, leaks, and similar discharges.

Date of Government Version: 04/01/2005 Date Data Arrived at EDR: 04/05/2005 Date Made Active in Reports: 04/21/2005

Number of Days to Update: 16

Source: Regional Water Quality Control Board Central Valley Region (5)

Telephone: 916-464-3291 Last EDR Contact: 09/12/2011

Next Scheduled EDR Contact: 12/26/2011 Data Release Frequency: No Update Planned

SLIC REG 6V: Spills, Leaks, Investigation & Cleanup Cost Recovery Listing

The SLIC (Spills, Leaks, Investigations and Cleanup) program is designed to protect and restore water quality

from spills, leaks, and similar discharges.

Date of Government Version: 05/24/2005 Date Data Arrived at EDR: 05/25/2005 Date Made Active in Reports: 06/16/2005

Number of Days to Update: 22

Source: Regional Water Quality Control Board, Victorville Branch

Telephone: 619-241-6583 Last EDR Contact: 08/15/2011

Next Scheduled EDR Contact: 11/28/2011 Data Release Frequency: No Update Planned

SLIC REG 6L: SLIC Sites

The SLIC (Spills, Leaks, Investigations and Cleanup) program is designed to protect and restore water quality

from spills, leaks, and similar discharges.

Date of Government Version: 09/07/2004 Date Data Arrived at EDR: 09/07/2004 Date Made Active in Reports: 10/12/2004

Number of Days to Update: 35

Source: California Regional Water Quality Control Board, Lahontan Region

Telephone: 530-542-5574 Last EDR Contact: 08/15/2011

Next Scheduled EDR Contact: 11/28/2011 Data Release Frequency: No Update Planned

SLIC REG 7: SLIC List

The SLIC (Spills, Leaks, Investigations and Cleanup) program is designed to protect and restore water quality

from spills, leaks, and similar discharges.

Date of Government Version: 11/24/2004 Date Data Arrived at EDR: 11/29/2004 Date Made Active in Reports: 01/04/2005

Number of Days to Update: 36

Source: California Regional Quality Control Board, Colorado River Basin Region

Telephone: 760-346-7491 Last EDR Contact: 08/01/2011

Next Scheduled EDR Contact: 11/14/2011 Data Release Frequency: No Update Planned

SLIC REG 8: Spills, Leaks, Investigation & Cleanup Cost Recovery Listing

The SLIC (Spills, Leaks, Investigations and Cleanup) program is designed to protect and restore water quality

from spills, leaks, and similar discharges.

Date of Government Version: 04/03/2008 Date Data Arrived at EDR: 04/03/2008 Date Made Active in Reports: 04/14/2008

Number of Days to Update: 11

Source: California Region Water Quality Control Board Santa Ana Region (8)

Telephone: 951-782-3298 Last EDR Contact: 09/12/2011

Next Scheduled EDR Contact: 12/26/2011 Data Release Frequency: No Update Planned

SLIC REG 9: Spills, Leaks, Investigation & Cleanup Cost Recovery Listing

The SLIC (Spills, Leaks, Investigations and Cleanup) program is designed to protect and restore water quality

from spills, leaks, and similar discharges.

Date of Government Version: 09/10/2007 Date Data Arrived at EDR: 09/11/2007 Date Made Active in Reports: 09/28/2007

Number of Days to Update: 17

Source: California Regional Water Quality Control Board San Diego Region (9)

Telephone: 858-467-2980 Last EDR Contact: 08/08/2011

Next Scheduled EDR Contact: 11/21/2011
Data Release Frequency: No Update Planned

#### State and tribal registered storage tank lists

FEMA UST: Underground Storage Tank Listing

A listing of all FEMA owned underground storage tanks.

Date of Government Version: 07/21/2020 Date Data Arrived at EDR: 09/03/2020 Date Made Active in Reports: 11/25/2020

Number of Days to Update: 83

Source: FEMA

Telephone: 202-646-5797 Last EDR Contact: 10/01/2020

Next Scheduled EDR Contact: 01/18/2021 Data Release Frequency: Varies

UST CLOSURE: Proposed Closure of Underground Storage Tank (UST) Cases

UST cases that are being considered for closure by either the State Water Resources Control Board or the Executive Director have been posted for a 60-day public comment period. UST Case Closures being proposed for consideration by the State Water Resources Control Board. These are primarily UST cases that meet closure criteria under the decisional framework in State Water Board Resolution No. 92-49 and other Board orders. UST Case Closures proposed for consideration by the Executive Director pursuant to State Water Board Resolution No. 2012-0061. These are cases that meet the criteria of the Low-Threat UST Case Closure Policy. UST Case Closure Review Denials and Approved Orders.

Date of Government Version: 09/03/2020 Date Data Arrived at EDR: 09/08/2020 Date Made Active in Reports: 12/03/2020

Number of Days to Update: 86

Source: State Water Resources Control Board

Telephone: 916-327-7844 Last EDR Contact: 12/08/2020

Next Scheduled EDR Contact: 03/22/2021 Data Release Frequency: Varies

UST: Active UST Facilities

Active UST facilities gathered from the local regulatory agencies

Date of Government Version: 09/08/2020 Date Data Arrived at EDR: 09/08/2020 Date Made Active in Reports: 11/30/2020

Number of Days to Update: 83

Source: SWRCB Telephone: 916-341-5851 Last EDR Contact: 12/04/2020

Next Scheduled EDR Contact: 03/22/2021 Data Release Frequency: Semi-Annually

MILITARY UST SITES: Military UST Sites (GEOTRACKER)

Military ust sites

Date of Government Version: 09/08/2020 Date Data Arrived at EDR: 09/08/2020 Date Made Active in Reports: 11/30/2020

Number of Days to Update: 83

Source: State Water Resources Control Board

Telephone: 866-480-1028 Last EDR Contact: 12/04/2020

Next Scheduled EDR Contact: 03/22/2021 Data Release Frequency: Varies

AST: Aboveground Petroleum Storage Tank Facilities

A listing of aboveground storage tank petroleum storage tank locations.

Date of Government Version: 07/06/2016 Date Data Arrived at EDR: 07/12/2016 Date Made Active in Reports: 09/19/2016

Number of Days to Update: 69

Source: California Environmental Protection Agency

Telephone: 916-327-5092 Last EDR Contact: 12/09/2020

Next Scheduled EDR Contact: 03/29/2021 Data Release Frequency: Varies

INDIAN UST R6: Underground Storage Tanks on Indian Land

The Indian Underground Storage Tank (UST) database provides information about underground storage tanks on Indian

land in EPA Region 6 (Louisiana, Arkansas, Oklahoma, New Mexico, Texas and 65 Tribes).

Date of Government Version: 04/08/2020 Date Data Arrived at EDR: 05/20/2020 Date Made Active in Reports: 08/12/2020

Number of Days to Update: 84

Source: EPA Region 6 Telephone: 214-665-7591 Last EDR Contact: 12/16/2020

Next Scheduled EDR Contact: 02/01/2021 Data Release Frequency: Varies

INDIAN UST R7: Underground Storage Tanks on Indian Land

The Indian Underground Storage Tank (UST) database provides information about underground storage tanks on Indian land in EPA Region 7 (Iowa, Kansas, Missouri, Nebraska, and 9 Tribal Nations).

Date of Government Version: 04/03/2020 Date Data Arrived at EDR: 05/20/2020 Date Made Active in Reports: 08/12/2020

Number of Days to Update: 84

Source: EPA Region 7 Telephone: 913-551-7003 Last EDR Contact: 12/16/2020

Next Scheduled EDR Contact: 02/01/2021 Data Release Frequency: Varies

INDIAN UST R9: Underground Storage Tanks on Indian Land

The Indian Underground Storage Tank (UST) database provides information about underground storage tanks on Indian land in EPA Region 9 (Arizona, California, Hawaii, Nevada, the Pacific Islands, and Tribal Nations).

Date of Government Version: 04/08/2020 Date Data Arrived at EDR: 05/20/2020 Date Made Active in Reports: 08/12/2020

Number of Days to Update: 84

Source: EPA Region 9 Telephone: 415-972-3368 Last EDR Contact: 12/16/2020

Next Scheduled EDR Contact: 02/01/2021 Data Release Frequency: Varies

#### INDIAN UST R10: Underground Storage Tanks on Indian Land

The Indian Underground Storage Tank (UST) database provides information about underground storage tanks on Indian land in EPA Region 10 (Alaska, Idaho, Oregon, Washington, and Tribal Nations).

Date of Government Version: 04/14/2020 Date Data Arrived at EDR: 05/20/2020 Date Made Active in Reports: 08/12/2020

Number of Days to Update: 84

Source: EPA Region 10 Telephone: 206-553-2857 Last EDR Contact: 12/15/2020

Next Scheduled EDR Contact: 02/01/2021 Data Release Frequency: Varies

#### INDIAN UST R1: Underground Storage Tanks on Indian Land

The Indian Underground Storage Tank (UST) database provides information about underground storage tanks on Indian land in EPA Region 1 (Connecticut, Maine, Massachusetts, New Hampshire, Rhode Island, Vermont and ten Tribal Nations).

Date of Government Version: 04/29/2020 Date Data Arrived at EDR: 05/20/2020 Date Made Active in Reports: 08/12/2020

Number of Days to Update: 84

Source: EPA, Region 1 Telephone: 617-918-1313 Last EDR Contact: 11/16/2020

Next Scheduled EDR Contact: 02/01/2021 Data Release Frequency: Varies

#### INDIAN UST R8: Underground Storage Tanks on Indian Land

The Indian Underground Storage Tank (UST) database provides information about underground storage tanks on Indian land in EPA Region 8 (Colorado, Montana, North Dakota, South Dakota, Utah, Wyoming and 27 Tribal Nations).

Date of Government Version: 04/14/2020 Date Data Arrived at EDR: 05/20/2020 Date Made Active in Reports: 08/13/2020

Number of Days to Update: 85

Source: EPA Region 8 Telephone: 303-312-6137 Last EDR Contact: 12/16/2020

Next Scheduled EDR Contact: 02/01/2021 Data Release Frequency: Varies

### INDIAN UST R4: Underground Storage Tanks on Indian Land

The Indian Underground Storage Tank (UST) database provides information about underground storage tanks on Indian land in EPA Region 4 (Alabama, Florida, Georgia, Kentucky, Mississippi, North Carolina, South Carolina, Tennessee and Tribal Nations)

Date of Government Version: 04/14/2020 Date Data Arrived at EDR: 05/26/2020 Date Made Active in Reports: 08/12/2020

Number of Days to Update: 78

Source: EPA Region 4 Telephone: 404-562-9424 Last EDR Contact: 12/16/2020

Next Scheduled EDR Contact: 02/01/2021 Data Release Frequency: Varies

# INDIAN UST R5: Underground Storage Tanks on Indian Land

The Indian Underground Storage Tank (UST) database provides information about underground storage tanks on Indian land in EPA Region 5 (Michigan, Minnesota and Wisconsin and Tribal Nations).

Date of Government Version: 04/14/2020 Date Data Arrived at EDR: 05/20/2020 Date Made Active in Reports: 08/12/2020

Number of Days to Update: 84

Source: EPA Region 5 Telephone: 312-886-6136 Last EDR Contact: 12/16/2020

Next Scheduled EDR Contact: 02/01/2021 Data Release Frequency: Varies

#### State and tribal voluntary cleanup sites

# VCP: Voluntary Cleanup Program Properties

Contains low threat level properties with either confirmed or unconfirmed releases and the project proponents have request that DTSC oversee investigation and/or cleanup activities and have agreed to provide coverage for DTSC's costs.

Date of Government Version: 07/27/2020 Date Data Arrived at EDR: 07/27/2020 Date Made Active in Reports: 10/08/2020

Number of Days to Update: 73

Source: Department of Toxic Substances Control

Telephone: 916-323-3400 Last EDR Contact: 10/26/2020

Next Scheduled EDR Contact: 02/08/2021 Data Release Frequency: Quarterly

INDIAN VCP R1: Voluntary Cleanup Priority Listing

A listing of voluntary cleanup priority sites located on Indian Land located in Region 1.

Date of Government Version: 07/27/2015
Date Data Arrived at EDR: 09/29/2015
Date Made Active in Reports: 02/18/2016

Number of Days to Update: 142

Source: EPA, Region 1 Telephone: 617-918-1102 Last EDR Contact: 12/15/2020

Next Scheduled EDR Contact: 04/05/2021 Data Release Frequency: Varies

INDIAN VCP R7: Voluntary Cleanup Priority Lisitng

A listing of voluntary cleanup priority sites located on Indian Land located in Region 7.

Date of Government Version: 03/20/2008 Date Data Arrived at EDR: 04/22/2008 Date Made Active in Reports: 05/19/2008

Number of Days to Update: 27

Source: EPA, Region 7 Telephone: 913-551-7365 Last EDR Contact: 04/20/2009

Next Scheduled EDR Contact: 07/20/2009 Data Release Frequency: Varies

### State and tribal Brownfields sites

BROWNFIELDS: Considered Brownfieds Sites Listing

A listing of sites the SWRCB considers to be Brownfields since these are sites have come to them through the MOA Process.

Date of Government Version: 09/21/2020 Date Data Arrived at EDR: 09/22/2020 Date Made Active in Reports: 12/11/2020

Number of Days to Update: 80

Source: State Water Resources Control Board

Telephone: 916-323-7905 Last EDR Contact: 09/22/2020

Next Scheduled EDR Contact: 01/04/2021 Data Release Frequency: Quarterly

## ADDITIONAL ENVIRONMENTAL RECORDS

## Local Brownfield lists

US BROWNFIELDS: A Listing of Brownfields Sites

Brownfields are real property, the expansion, redevelopment, or reuse of which may be complicated by the presence or potential presence of a hazardous substance, pollutant, or contaminant. Cleaning up and reinvesting in these properties takes development pressures off of undeveloped, open land, and both improves and protects the environment. Assessment, Cleanup and Redevelopment Exchange System (ACRES) stores information reported by EPA Brownfields grant recipients on brownfields properties assessed or cleaned up with grant funding as well as information on Targeted Brownfields Assessments performed by EPA Regions. A listing of ACRES Brownfield sites is obtained from Cleanups in My Community. Cleanups in My Community provides information on Brownfields properties for which information is reported back to EPA, as well as areas served by Brownfields grant programs.

Date of Government Version: 09/14/2020 Date Data Arrived at EDR: 09/15/2020 Date Made Active in Reports: 12/10/2020

Number of Days to Update: 86

Source: Environmental Protection Agency

Telephone: 202-566-2777 Last EDR Contact: 12/11/2020

Next Scheduled EDR Contact: 03/29/2021 Data Release Frequency: Semi-Annually

# Local Lists of Landfill / Solid Waste Disposal Sites

WMUDS/SWAT: Waste Management Unit Database

Waste Management Unit Database System. WMUDS is used by the State Water Resources Control Board staff and the Regional Water Quality Control Boards for program tracking and inventory of waste management units. WMUDS is composed of the following databases: Facility Information, Scheduled Inspections Information, Waste Management Unit Information, SWAT Program Information, SWAT Report Summary Information, SWAT Report Summary Data, Chapter 15 (formerly Subchapter 15) Information, Chapter 15 Monitoring Parameters, TPCA Program Information, RCRA Program Information, Closure Information, and Interested Parties Information.

Date of Government Version: 04/01/2000 Date Data Arrived at EDR: 04/10/2000 Date Made Active in Reports: 05/10/2000

Number of Days to Update: 30

Source: State Water Resources Control Board

Telephone: 916-227-4448 Last EDR Contact: 10/20/2020

Next Scheduled EDR Contact: 02/08/2021 Data Release Frequency: No Update Planned

SWRCY: Recycler Database

A listing of recycling facilities in California.

Date of Government Version: 09/08/2020 Date Data Arrived at EDR: 09/08/2020 Date Made Active in Reports: 11/30/2020

Number of Days to Update: 83

Source: Department of Conservation

Telephone: 916-323-3836 Last EDR Contact: 12/08/2020

Next Scheduled EDR Contact: 03/22/2021 Data Release Frequency: Quarterly

HAULERS: Registered Waste Tire Haulers Listing A listing of registered waste tire haulers.

Date of Government Version: 05/28/2020 Date Data Arrived at EDR: 05/29/2020 Date Made Active in Reports: 08/12/2020

Number of Days to Update: 75

Source: Integrated Waste Management Board

Telephone: 916-341-6422 Last EDR Contact: 11/05/2020

Next Scheduled EDR Contact: 02/22/2021 Data Release Frequency: Varies

INDIAN ODI: Report on the Status of Open Dumps on Indian Lands

Location of open dumps on Indian land.

Date of Government Version: 12/31/1998 Date Data Arrived at EDR: 12/03/2007 Date Made Active in Reports: 01/24/2008

Number of Days to Update: 52

Source: Environmental Protection Agency

Telephone: 703-308-8245 Last EDR Contact: 10/20/2020

Next Scheduled EDR Contact: 02/08/2021 Data Release Frequency: Varies

DEBRIS REGION 9: Torres Martinez Reservation Illegal Dump Site Locations

A listing of illegal dump sites location on the Torres Martinez Indian Reservation located in eastern Riverside County and northern Imperial County, California.

Date of Government Version: 01/12/2009

Date Data Arrived at EDR: 05/07/2009 Date Made Active in Reports: 09/21/2009

Number of Days to Update: 137

Source: EPA, Region 9 Telephone: 415-947-4219 Last EDR Contact: 10/13/2020

Next Scheduled EDR Contact: 02/01/2021 Data Release Frequency: No Update Planned

ODI: Open Dump Inventory

An open dump is defined as a disposal facility that does not comply with one or more of the Part 257 or Part 258 Subtitle D Criteria.

Date of Government Version: 06/30/1985 Date Data Arrived at EDR: 08/09/2004 Date Made Active in Reports: 09/17/2004

Number of Days to Update: 39

Source: Environmental Protection Agency

Telephone: 800-424-9346 Last EDR Contact: 06/09/2004 Next Scheduled EDR Contact: N/A

Data Release Frequency: No Update Planned

IHS OPEN DUMPS: Open Dumps on Indian Land

A listing of all open dumps located on Indian Land in the United States.

Date of Government Version: 04/01/2014
Date Data Arrived at EDR: 08/06/2014
Date Made Active in Reports: 01/29/2015

Number of Days to Update: 176

Source: Department of Health & Human Serivces, Indian Health Service

Telephone: 301-443-1452 Last EDR Contact: 10/30/2020

Next Scheduled EDR Contact: 02/08/2021
Data Release Frequency: Varies

#### Local Lists of Hazardous waste / Contaminated Sites

US HIST CDL: National Clandestine Laboratory Register

A listing of clandestine drug lab locations that have been removed from the DEAs National Clandestine Laboratory Register.

Date of Government Version: 03/18/2020 Date Data Arrived at EDR: 03/19/2020 Date Made Active in Reports: 06/09/2020

Number of Days to Update: 82

Source: Drug Enforcement Administration

Telephone: 202-307-1000 Last EDR Contact: 11/16/2020

Next Scheduled EDR Contact: 03/08/2021 Data Release Frequency: No Update Planned

HIST CAL-SITES: Calsites Database

The Calsites database contains potential or confirmed hazardous substance release properties. In 1996, California EPA reevaluated and significantly reduced the number of sites in the Calsites database. No longer updated by the state agency. It has been replaced by ENVIROSTOR.

Date of Government Version: 08/08/2005 Date Data Arrived at EDR: 08/03/2006 Date Made Active in Reports: 08/24/2006

Number of Days to Update: 21

Source: Department of Toxic Substance Control

Telephone: 916-323-3400 Last EDR Contact: 02/23/2009

Next Scheduled EDR Contact: 05/25/2009 Data Release Frequency: No Update Planned

SCH: School Property Evaluation Program

This category contains proposed and existing school sites that are being evaluated by DTSC for possible hazardous materials contamination. In some cases, these properties may be listed in the CalSites category depending on the level of threat to public health and safety or the environment they pose.

Date of Government Version: 07/27/2020 Date Data Arrived at EDR: 07/27/2020 Date Made Active in Reports: 10/08/2020

Number of Days to Update: 73

Source: Department of Toxic Substances Control

Telephone: 916-323-3400 Last EDR Contact: 10/26/2020

Next Scheduled EDR Contact: 02/08/2021 Data Release Frequency: Quarterly

CDL: Clandestine Drug Labs

A listing of drug lab locations. Listing of a location in this database does not indicate that any illegal drug lab materials were or were not present there, and does not constitute a determination that the location either requires or does not require additional cleanup work.

Date of Government Version: 06/30/2019 Date Data Arrived at EDR: 05/28/2020 Date Made Active in Reports: 08/12/2020

Number of Days to Update: 76

Source: Department of Toxic Substances Control

Telephone: 916-255-6504 Last EDR Contact: 11/11/2020

Next Scheduled EDR Contact: 01/18/2021 Data Release Frequency: Varies

TOXIC PITS: Toxic Pits Cleanup Act Sites

Toxic PITS Cleanup Act Sites. TOXIC PITS identifies sites suspected of containing hazardous substances where cleanup has not yet been completed.

Date of Government Version: 07/01/1995 Date Data Arrived at EDR: 08/30/1995 Date Made Active in Reports: 09/26/1995

Number of Days to Update: 27

Source: State Water Resources Control Board

Telephone: 916-227-4364 Last EDR Contact: 01/26/2009

Next Scheduled EDR Contact: 04/27/2009 Data Release Frequency: No Update Planned

CERS HAZ WASTE: CERS HAZ WASTE

List of sites in the California Environmental Protection Agency (CalEPA) Regulated Site Portal which fall under the Hazardous Chemical Management, Hazardous Waste Onsite Treatment, Household Hazardous Waste Collection, Hazardous Waste Generator, and RCRA LQ HW Generator programs.

Date of Government Version: 07/20/2020 Date Data Arrived at EDR: 07/21/2020 Date Made Active in Reports: 10/07/2020

Number of Days to Update: 78

Source: CalEPA

Telephone: 916-323-2514 Last EDR Contact: 10/19/2020

Next Scheduled EDR Contact: 02/01/2021 Data Release Frequency: Quarterly

US CDL: Clandestine Drug Labs

A listing of clandestine drug lab locations. The U.S. Department of Justice ("the Department") provides this web site as a public service. It contains addresses of some locations where law enforcement agencies reported they found chemicals or other items that indicated the presence of either clandestine drug laboratories or dumpsites. In most cases, the source of the entries is not the Department, and the Department has not verified the entry and does not guarantee its accuracy. Members of the public must verify the accuracy of all entries by, for example, contacting local law enforcement and local health departments.

Date of Government Version: 03/18/2020 Date Data Arrived at EDR: 03/19/2020 Date Made Active in Reports: 06/09/2020

Number of Days to Update: 82

Source: Drug Enforcement Administration

Telephone: 202-307-1000 Last EDR Contact: 11/16/2020

Next Scheduled EDR Contact: 03/08/2021 Data Release Frequency: Quarterly

PFAS: PFAS Contamination Site Location Listing

A listing of PFAS contaminated sites included in the GeoTracker database.

Date of Government Version: 09/08/2020 Date Data Arrived at EDR: 09/08/2020 Date Made Active in Reports: 12/01/2020

Number of Days to Update: 84

Source: State Water Resources Control Board

Telephone: 866-480-1028 Last EDR Contact: 12/08/2020

Next Scheduled EDR Contact: 03/22/2021

Data Release Frequency: Varies

## Local Lists of Registered Storage Tanks

SWEEPS UST: SWEEPS UST Listing

Statewide Environmental Evaluation and Planning System. This underground storage tank listing was updated and maintained by a company contacted by the SWRCB in the early 1990's. The listing is no longer updated or maintained. The local agency is the contact for more information on a site on the SWEEPS list.

Date of Government Version: 06/01/1994 Date Data Arrived at EDR: 07/07/2005 Date Made Active in Reports: 08/11/2005

Number of Days to Update: 35

Source: State Water Resources Control Board

Telephone: N/A

Last EDR Contact: 06/03/2005 Next Scheduled EDR Contact: N/A

Data Release Frequency: No Update Planned

UST MENDOCINO: Mendocino County UST Database

A listing of underground storage tank locations in Mendocino County.

Date of Government Version: 05/20/2020 Date Data Arrived at EDR: 05/20/2020 Date Made Active in Reports: 08/06/2020

Number of Days to Update: 78

Source: Department of Public Health Telephone: 707-463-4466

Last EDR Contact: 11/16/2020

Next Scheduled EDR Contact: 03/08/2021 Data Release Frequency: Annually

HIST UST: Hazardous Substance Storage Container Database

The Hazardous Substance Storage Container Database is a historical listing of UST sites. Refer to local/county source for current data.

Date of Government Version: 10/15/1990 Date Data Arrived at EDR: 01/25/1991 Date Made Active in Reports: 02/12/1991

Number of Days to Update: 18

Source: State Water Resources Control Board

Telephone: 916-341-5851 Last EDR Contact: 07/26/2001 Next Scheduled EDR Contact: N/A

Data Release Frequency: No Update Planned

SAN FRANCISCO AST: Aboveground Storage Tank Site Listing

Aboveground storage tank sites

Date of Government Version: 08/03/2020 Date Data Arrived at EDR: 08/05/2020 Date Made Active in Reports: 10/22/2020

Number of Days to Update: 78

Source: San Francisco County Department of Public Health

Telephone: 415-252-3896 Last EDR Contact: 10/28/2020

Next Scheduled EDR Contact: 02/15/2021 Data Release Frequency: Varies

CERS TANKS: California Environmental Reporting System (CERS) Tanks

List of sites in the California Environmental Protection Agency (CalEPA) Regulated Site Portal which fall under the Aboveground Petroleum Storage and Underground Storage Tank regulatory programs.

Date of Government Version: 07/20/2020 Date Data Arrived at EDR: 07/21/2020 Date Made Active in Reports: 10/07/2020

Number of Days to Update: 78

Source: California Environmental Protection Agency

Telephone: 916-323-2514 Last EDR Contact: 10/19/2020

Next Scheduled EDR Contact: 02/01/2021 Data Release Frequency: Quarterly

CA FID UST: Facility Inventory Database

The Facility Inventory Database (FID) contains a historical listing of active and inactive underground storage tank locations from the State Water Resource Control Board. Refer to local/county source for current data.

Date of Government Version: 10/31/1994 Date Data Arrived at EDR: 09/05/1995 Date Made Active in Reports: 09/29/1995

Number of Days to Update: 24

Source: California Environmental Protection Agency

Telephone: 916-341-5851 Last EDR Contact: 12/28/1998 Next Scheduled EDR Contact: N/A

Data Release Frequency: No Update Planned

### Local Land Records

LIENS: Environmental Liens Listing

A listing of property locations with environmental liens for California where DTSC is a lien holder.

Date of Government Version: 08/26/2020 Date Data Arrived at EDR: 08/28/2020 Date Made Active in Reports: 11/17/2020

Number of Days to Update: 81

Source: Department of Toxic Substances Control

Telephone: 916-323-3400 Last EDR Contact: 11/23/2020

Next Scheduled EDR Contact: 03/15/2021 Data Release Frequency: Varies

LIENS 2: CERCLA Lien Information

A Federal CERCLA ('Superfund') lien can exist by operation of law at any site or property at which EPA has spent Superfund monies. These monies are spent to investigate and address releases and threatened releases of contamination. CERCLIS provides information as to the identity of these sites and properties.

Date of Government Version: 10/28/2020 Date Data Arrived at EDR: 11/05/2020 Date Made Active in Reports: 11/25/2020

Number of Days to Update: 20

Source: Environmental Protection Agency

Telephone: 202-564-6023 Last EDR Contact: 12/02/2020

Next Scheduled EDR Contact: 01/11/2021 Data Release Frequency: Semi-Annually

**DEED: Deed Restriction Listing** 

Site Mitigation and Brownfields Reuse Program Facility Sites with Deed Restrictions & Hazardous Waste Management Program Facility Sites with Deed / Land Use Restriction. The DTSC Site Mitigation and Brownfields Reuse Program (SMBRP) list includes sites cleaned up under the program's oversight and generally does not include current or former hazardous waste facilities that required a hazardous waste facility permit. The list represents deed restrictions that are active. Some sites have multiple deed restrictions. The DTSC Hazardous Waste Management Program (HWMP) has developed a list of current or former hazardous waste facilities that have a recorded land use restriction at the local county recorder's office. The land use restrictions on this list were required by the DTSC HWMP as a result of the presence of hazardous substances that remain on site after the facility (or part of the facility) has been closed or cleaned up. The types of land use restriction include deed notice, deed restriction, or a land use restriction that binds current and future owners.

Date of Government Version: 08/31/2020 Date Data Arrived at EDR: 08/31/2020 Date Made Active in Reports: 11/20/2020

Number of Days to Update: 81

Source: DTSC and SWRCB Telephone: 916-323-3400 Last EDR Contact: 12/01/2020

Next Scheduled EDR Contact: 03/15/2021 Data Release Frequency: Semi-Annually

## Records of Emergency Release Reports

HMIRS: Hazardous Materials Information Reporting System

Hazardous Materials Incident Report System. HMIRS contains hazardous material spill incidents reported to DOT.

Date of Government Version: 09/20/2020 Date Data Arrived at EDR: 09/22/2020 Date Made Active in Reports: 12/14/2020

Number of Days to Update: 83

Source: U.S. Department of Transportation

Telephone: 202-366-4555 Last EDR Contact: 09/22/2020

Next Scheduled EDR Contact: 01/04/2021 Data Release Frequency: Quarterly

CHMIRS: California Hazardous Material Incident Report System

California Hazardous Material Incident Reporting System. CHMIRS contains information on reported hazardous material incidents (accidental releases or spills).

Date of Government Version: 06/30/2020 Date Data Arrived at EDR: 07/21/2020 Date Made Active in Reports: 10/07/2020

Number of Days to Update: 78

Source: Office of Emergency Services

Telephone: 916-845-8400 Last EDR Contact: 10/19/2020

Next Scheduled EDR Contact: 02/01/2021 Data Release Frequency: Semi-Annually

LDS: Land Disposal Sites Listing (GEOTRACKER)

Land Disposal sites (Landfills) included in GeoTracker. GeoTracker is the Water Boards data management system for sites that impact, or have the potential to impact, water quality in California, with emphasis on groundwater.

Date of Government Version: 09/08/2020 Date Data Arrived at EDR: 09/08/2020 Date Made Active in Reports: 11/30/2020

Number of Days to Update: 83

Source: State Water Qualilty Control Board

Telephone: 866-480-1028 Last EDR Contact: 12/04/2020

Next Scheduled EDR Contact: 03/22/2021 Data Release Frequency: Quarterly

MCS: Military Cleanup Sites Listing (GEOTRACKER)

Military sites (consisting of: Military UST sites; Military Privatized sites; and Military Cleanup sites [formerly known as DoD non UST]) included in GeoTracker. GeoTracker is the Water Boards data management system for sites that impact, or have the potential to impact, water quality in California, with emphasis on groundwater.

Date of Government Version: 09/08/2020 Date Data Arrived at EDR: 09/08/2020 Date Made Active in Reports: 11/30/2020

Number of Days to Update: 83

Source: State Water Resources Control Board

Telephone: 866-480-1028 Last EDR Contact: 12/04/2020

Next Scheduled EDR Contact: 03/22/2021 Data Release Frequency: Quarterly

#### SPILLS 90: SPILLS90 data from FirstSearch

Spills 90 includes those spill and release records available exclusively from FirstSearch databases. Typically, they may include chemical, oil and/or hazardous substance spills recorded after 1990. Duplicate records that are already included in EDR incident and release records are not included in Spills 90.

Date of Government Version: 06/06/2012 Date Data Arrived at EDR: 01/03/2013 Date Made Active in Reports: 02/22/2013

Number of Days to Update: 50

Source: FirstSearch Telephone: N/A

Last EDR Contact: 01/03/2013 Next Scheduled EDR Contact: N/A

Data Release Frequency: No Update Planned

#### Other Ascertainable Records

### RCRA NonGen / NLR: RCRA - Non Generators / No Longer Regulated

RCRAInfo is EPA's comprehensive information system, providing access to data supporting the Resource Conservation and Recovery Act (RCRA) of 1976 and the Hazardous and Solid Waste Amendments (HSWA) of 1984. The database includes selective information on sites which generate, transport, store, treat and/or dispose of hazardous waste as defined by the Resource Conservation and Recovery Act (RCRA). Non-Generators do not presently generate hazardous waste.

Date of Government Version: 06/15/2020 Date Data Arrived at EDR: 06/22/2020 Date Made Active in Reports: 09/18/2020

Number of Days to Update: 88

Source: Environmental Protection Agency

Telephone: (415) 495-8895 Last EDR Contact: 09/22/2020

Next Scheduled EDR Contact: 01/04/2021 Data Release Frequency: Quarterly

### FUDS: Formerly Used Defense Sites

The listing includes locations of Formerly Used Defense Sites properties where the US Army Corps of Engineers is actively working or will take necessary cleanup actions.

Date of Government Version: 08/05/2020 Date Data Arrived at EDR: 08/13/2020 Date Made Active in Reports: 10/21/2020

Number of Days to Update: 69

Source: U.S. Army Corps of Engineers

Telephone: 202-528-4285 Last EDR Contact: 11/17/2020

Next Scheduled EDR Contact: 03/01/2021 Data Release Frequency: Varies

## DOD: Department of Defense Sites

This data set consists of federally owned or administered lands, administered by the Department of Defense, that have any area equal to or greater than 640 acres of the United States, Puerto Rico, and the U.S. Virgin Islands.

Date of Government Version: 12/31/2005 Date Data Arrived at EDR: 11/10/2006 Date Made Active in Reports: 01/11/2007

Number of Days to Update: 62

Source: USGS

Telephone: 888-275-8747 Last EDR Contact: 10/13/2020

Next Scheduled EDR Contact: 01/25/2021 Data Release Frequency: Semi-Annually

## FEDLAND: Federal and Indian Lands

Federally and Indian administrated lands of the United States. Lands included are administrated by: Army Corps of Engineers, Bureau of Reclamation, National Wild and Scenic River, National Wildlife Refuge, Public Domain Land, Wilderness, Wilderness Study Area, Wildlife Management Area, Bureau of Indian Affairs, Bureau of Land Management, Department of Justice, Forest Service, Fish and Wildlife Service, National Park Service.

Date of Government Version: 04/02/2018 Date Data Arrived at EDR: 04/11/2018 Date Made Active in Reports: 11/06/2019

Number of Days to Update: 574

Source: U.S. Geological Survey Telephone: 888-275-8747 Last EDR Contact: 10/08/2020

Next Scheduled EDR Contact: 01/18/2021

Data Release Frequency: N/A

## SCRD DRYCLEANERS: State Coalition for Remediation of Drycleaners Listing

The State Coalition for Remediation of Drycleaners was established in 1998, with support from the U.S. EPA Office of Superfund Remediation and Technology Innovation. It is comprised of representatives of states with established drycleaner remediation programs. Currently the member states are Alabama, Connecticut, Florida, Illinois, Kansas, Minnesota, Missouri, North Carolina, Oregon, South Carolina, Tennessee, Texas, and Wisconsin.

Date of Government Version: 01/01/2017 Date Data Arrived at EDR: 02/03/2017 Date Made Active in Reports: 04/07/2017

Number of Days to Update: 63

Source: Environmental Protection Agency

Telephone: 615-532-8599 Last EDR Contact: 11/09/2020

Next Scheduled EDR Contact: 02/22/2021 Data Release Frequency: Varies

## US FIN ASSUR: Financial Assurance Information

All owners and operators of facilities that treat, store, or dispose of hazardous waste are required to provide proof that they will have sufficient funds to pay for the clean up, closure, and post-closure care of their facilities.

Date of Government Version: 09/21/2020 Date Data Arrived at EDR: 09/22/2020 Date Made Active in Reports: 12/14/2020

Number of Days to Update: 83

Source: Environmental Protection Agency

Telephone: 202-566-1917 Last EDR Contact: 09/22/2020

Next Scheduled EDR Contact: 01/04/2021 Data Release Frequency: Quarterly

## EPA WATCH LIST: EPA WATCH LIST

EPA maintains a "Watch List" to facilitate dialogue between EPA, state and local environmental agencies on enforcement matters relating to facilities with alleged violations identified as either significant or high priority. Being on the Watch List does not mean that the facility has actually violated the law only that an investigation by EPA or a state or local environmental agency has led those organizations to allege that an unproven violation has in fact occurred. Being on the Watch List does not represent a higher level of concern regarding the alleged violations that were detected, but instead indicates cases requiring additional dialogue between EPA, state and local agencies - primarily because of the length of time the alleged violation has gone unaddressed or unresolved.

Date of Government Version: 08/30/2013 Date Data Arrived at EDR: 03/21/2014 Date Made Active in Reports: 06/17/2014

Number of Days to Update: 88

Source: Environmental Protection Agency

Telephone: 617-520-3000 Last EDR Contact: 11/02/2020

Next Scheduled EDR Contact: 02/15/2021 Data Release Frequency: Quarterly

## 2020 COR ACTION: 2020 Corrective Action Program List

The EPA has set ambitious goals for the RCRA Corrective Action program by creating the 2020 Corrective Action Universe. This RCRA cleanup baseline includes facilities expected to need corrective action. The 2020 universe contains a wide variety of sites. Some properties are heavily contaminated while others were contaminated but have since been cleaned up. Still others have not been fully investigated yet, and may require little or no remediation. Inclusion in the 2020 Universe does not necessarily imply failure on the part of a facility to meet its RCRA obligations.

Date of Government Version: 09/30/2017 Date Data Arrived at EDR: 05/08/2018 Date Made Active in Reports: 07/20/2018

Number of Days to Update: 73

Source: Environmental Protection Agency

Telephone: 703-308-4044 Last EDR Contact: 11/06/2020

Next Scheduled EDR Contact: 02/15/2021 Data Release Frequency: Varies

### TSCA: Toxic Substances Control Act

Toxic Substances Control Act. TSCA identifies manufacturers and importers of chemical substances included on the TSCA Chemical Substance Inventory list. It includes data on the production volume of these substances by plant site.

Date of Government Version: 12/31/2016 Date Data Arrived at EDR: 06/17/2020 Date Made Active in Reports: 09/10/2020

Number of Days to Update: 85

Source: EPA

Telephone: 202-260-5521 Last EDR Contact: 09/18/2020

Next Scheduled EDR Contact: 12/28/2020 Data Release Frequency: Every 4 Years

## TRIS: Toxic Chemical Release Inventory System

Toxic Release Inventory System. TRIS identifies facilities which release toxic chemicals to the air, water and land in reportable quantities under SARA Title III Section 313.

Date of Government Version: 12/31/2018 Date Data Arrived at EDR: 08/14/2020 Date Made Active in Reports: 11/04/2020

Number of Days to Update: 82

Source: EPA

Telephone: 202-566-0250 Last EDR Contact: 11/17/2020

Next Scheduled EDR Contact: 03/01/2021 Data Release Frequency: Annually

### SSTS: Section 7 Tracking Systems

Section 7 of the Federal Insecticide, Fungicide and Rodenticide Act, as amended (92 Stat. 829) requires all registered pesticide-producing establishments to submit a report to the Environmental Protection Agency by March 1st each year. Each establishment must report the types and amounts of pesticides, active ingredients and devices being produced, and those having been produced and sold or distributed in the past year.

Date of Government Version: 07/20/2020 Date Data Arrived at EDR: 07/21/2020 Date Made Active in Reports: 10/08/2020

Number of Days to Update: 79

Source: EPA Telephone: 202-564-4203

Last EDR Contact: 10/19/2020

Next Scheduled EDR Contact: 02/01/2021 Data Release Frequency: Annually

## ROD: Records Of Decision

Record of Decision. ROD documents mandate a permanent remedy at an NPL (Superfund) site containing technical and health information to aid in the cleanup.

Date of Government Version: 10/28/2020 Date Data Arrived at EDR: 11/05/2020 Date Made Active in Reports: 11/25/2020

Number of Days to Update: 20

Source: EPA

Telephone: 703-416-0223 Last EDR Contact: 12/02/2020

Next Scheduled EDR Contact: 03/15/2021 Data Release Frequency: Annually

#### RMP: Risk Management Plans

When Congress passed the Clean Air Act Amendments of 1990, it required EPA to publish regulations and guidance for chemical accident prevention at facilities using extremely hazardous substances. The Risk Management Program Rule (RMP Rule) was written to implement Section 112(r) of these amendments. The rule, which built upon existing industry codes and standards, requires companies of all sizes that use certain flammable and toxic substances to develop a Risk Management Program, which includes a(n): Hazard assessment that details the potential effects of an accidental release, an accident history of the last five years, and an evaluation of worst-case and alternative accidental releases; Prevention program that includes safety precautions and maintenance, monitoring, and employee training measures; and Emergency response program that spells out emergency health care, employee training measures and procedures for informing the public and response agencies (e.g the fire department) should an accident occur.

Date of Government Version: 07/24/2020 Date Data Arrived at EDR: 08/03/2020 Date Made Active in Reports: 10/21/2020

Number of Days to Update: 79

Source: Environmental Protection Agency

Telephone: 202-564-8600 Last EDR Contact: 10/14/2020

Next Scheduled EDR Contact: 02/01/2021 Data Release Frequency: Varies

## RAATS: RCRA Administrative Action Tracking System

RCRA Administration Action Tracking System. RAATS contains records based on enforcement actions issued under RCRA pertaining to major violators and includes administrative and civil actions brought by the EPA. For administration actions after September 30, 1995, data entry in the RAATS database was discontinued. EPA will retain a copy of the database for historical records. It was necessary to terminate RAATS because a decrease in agency resources made it impossible to continue to update the information contained in the database.

Date of Government Version: 04/17/1995 Date Data Arrived at EDR: 07/03/1995 Date Made Active in Reports: 08/07/1995

Number of Days to Update: 35

Source: EPA

Telephone: 202-564-4104 Last EDR Contact: 06/02/2008

Next Scheduled EDR Contact: 09/01/2008 Data Release Frequency: No Update Planned

PRP: Potentially Responsible Parties

A listing of verified Potentially Responsible Parties

Date of Government Version: 04/27/2020 Date Data Arrived at EDR: 05/06/2020 Date Made Active in Reports: 06/09/2020

Number of Days to Update: 34

Source: EPA

Telephone: 202-564-6023 Last EDR Contact: 12/02/2020

Next Scheduled EDR Contact: 02/15/2021 Data Release Frequency: Quarterly

PADS: PCB Activity Database System

PCB Activity Database. PADS Identifies generators, transporters, commercial storers and/or brokers and disposers of PCB's who are required to notify the EPA of such activities.

Date of Government Version: 10/09/2019 Date Data Arrived at EDR: 10/11/2019 Date Made Active in Reports: 12/20/2019

Number of Days to Update: 70

Source: EPA

Telephone: 202-566-0500 Last EDR Contact: 10/02/2020

Next Scheduled EDR Contact: 01/18/2021 Data Release Frequency: Annually

ICIS: Integrated Compliance Information System

The Integrated Compliance Information System (ICIS) supports the information needs of the national enforcement and compliance program as well as the unique needs of the National Pollutant Discharge Elimination System (NPDES) program.

Date of Government Version: 11/18/2016 Date Data Arrived at EDR: 11/23/2016 Date Made Active in Reports: 02/10/2017

Number of Days to Update: 79

Source: Environmental Protection Agency

Telephone: 202-564-2501 Last EDR Contact: 10/01/2020

Next Scheduled EDR Contact: 01/18/2021 Data Release Frequency: Quarterly

FTTS: FIFRA/ TSCA Tracking System - FIFRA (Federal Insecticide, Fungicide, & Rodenticide Act)/TSCA (Toxic Substances Control Act)

FTTS tracks administrative cases and pesticide enforcement actions and compliance activities related to FIFRA, TSCA and EPCRA (Emergency Planning and Community Right-to-Know Act). To maintain currency, EDR contacts the Agency on a quarterly basis.

Date of Government Version: 04/09/2009 Date Data Arrived at EDR: 04/16/2009 Date Made Active in Reports: 05/11/2009

Number of Days to Update: 25

Source: EPA/Office of Prevention, Pesticides and Toxic Substances

Telephone: 202-566-1667 Last EDR Contact: 08/18/2017

Next Scheduled EDR Contact: 12/04/2017 Data Release Frequency: No Update Planned

FTTS INSP: FIFRA/TSCA Tracking System - FIFRA (Federal Insecticide, Fungicide, & Rodenticide Act)/TSCA (Toxic Substances Control Act) A listing of FIFRA/TSCA Tracking System (FTTS) inspections and enforcements.

Date of Government Version: 04/09/2009 Date Data Arrived at EDR: 04/16/2009 Date Made Active in Reports: 05/11/2009

Number of Days to Update: 25

Source: EPA

Telephone: 202-566-1667 Last EDR Contact: 08/18/2017

Next Scheduled EDR Contact: 12/04/2017 Data Release Frequency: No Update Planned

MLTS: Material Licensing Tracking System

MLTS is maintained by the Nuclear Regulatory Commission and contains a list of approximately 8,100 sites which possess or use radioactive materials and which are subject to NRC licensing requirements. To maintain currency, EDR contacts the Agency on a quarterly basis.

Date of Government Version: 08/05/2020 Date Data Arrived at EDR: 08/10/2020 Date Made Active in Reports: 10/08/2020

Number of Days to Update: 59

Source: Nuclear Regulatory Commission

Telephone: 301-415-7169 Last EDR Contact: 10/12/2020

Next Scheduled EDR Contact: 01/31/2021 Data Release Frequency: Quarterly

COAL ASH DOE: Steam-Electric Plant Operation Data
A listing of power plants that store ash in surface ponds.

Date of Government Version: 12/31/2018 Date Data Arrived at EDR: 12/04/2019 Date Made Active in Reports: 01/15/2020

Number of Days to Update: 42

Source: Department of Energy Telephone: 202-586-8719 Last EDR Contact: 12/01/2020

Next Scheduled EDR Contact: 03/15/2021 Data Release Frequency: Varies

COAL ASH EPA: Coal Combustion Residues Surface Impoundments List

A listing of coal combustion residues surface impoundments with high hazard potential ratings.

Date of Government Version: 01/12/2017 Date Data Arrived at EDR: 03/05/2019 Date Made Active in Reports: 11/11/2019

Number of Days to Update: 251

Source: Environmental Protection Agency

Telephone: N/A

Last EDR Contact: 11/30/2020

Next Scheduled EDR Contact: 03/15/2021 Data Release Frequency: Varies

PCB TRANSFORMER: PCB Transformer Registration Database

The database of PCB transformer registrations that includes all PCB registration submittals.

Date of Government Version: 09/13/2019 Date Data Arrived at EDR: 11/06/2019 Date Made Active in Reports: 02/10/2020

Number of Days to Update: 96

Source: Environmental Protection Agency

Telephone: 202-566-0517 Last EDR Contact: 11/06/2021

Next Scheduled EDR Contact: 02/15/2021 Data Release Frequency: Varies

RADINFO: Radiation Information Database

The Radiation Information Database (RADINFO) contains information about facilities that are regulated by U.S. Environmental Protection Agency (EPA) regulations for radiation and radioactivity.

Date of Government Version: 07/01/2019 Date Data Arrived at EDR: 07/01/2019 Date Made Active in Reports: 09/23/2019

Number of Days to Update: 84

Source: Environmental Protection Agency

Telephone: 202-343-9775 Last EDR Contact: 09/24/2020

Next Scheduled EDR Contact: 01/11/2021 Data Release Frequency: Quarterly

HIST FTTS: FIFRA/TSCA Tracking System Administrative Case Listing

A complete administrative case listing from the FIFRA/TSCA Tracking System (FTTS) for all ten EPA regions. The information was obtained from the National Compliance Database (NCDB). NCDB supports the implementation of FIFRA (Federal Insecticide, Fungicide, and Rodenticide Act) and TSCA (Toxic Substances Control Act). Some EPA regions are now closing out records. Because of that, and the fact that some EPA regions are not providing EPA Headquarters with updated records, it was decided to create a HIST FTTS database. It included records that may not be included in the newer FTTS database updates. This database is no longer updated.

Date of Government Version: 10/19/2006 Date Data Arrived at EDR: 03/01/2007 Date Made Active in Reports: 04/10/2007

Number of Days to Update: 40

Source: Environmental Protection Agency

Telephone: 202-564-2501 Last EDR Contact: 12/17/2007

Next Scheduled EDR Contact: 03/17/2008

Data Release Frequency: No Update Planned

HIST FTTS INSP: FIFRA/TSCA Tracking System Inspection & Enforcement Case Listing

A complete inspection and enforcement case listing from the FIFRA/TSCA Tracking System (FTTS) for all ten EPA regions. The information was obtained from the National Compliance Database (NCDB). NCDB supports the implementation of FIFRA (Federal Insecticide, Fungicide, and Rodenticide Act) and TSCA (Toxic Substances Control Act). Some EPA regions are now closing out records. Because of that, and the fact that some EPA regions are not providing EPA Headquarters with updated records, it was decided to create a HIST FTTS database. It included records that may not be included in the newer FTTS database updates. This database is no longer updated.

Date of Government Version: 10/19/2006 Date Data Arrived at EDR: 03/01/2007 Date Made Active in Reports: 04/10/2007

Number of Days to Update: 40

Source: Environmental Protection Agency

Telephone: 202-564-2501 Last EDR Contact: 12/17/2008

Next Scheduled EDR Contact: 03/17/2008 Data Release Frequency: No Update Planned

DOT OPS: Incident and Accident Data

Department of Transporation, Office of Pipeline Safety Incident and Accident data.

Date of Government Version: 01/02/2020 Date Data Arrived at EDR: 01/28/2020 Date Made Active in Reports: 04/17/2020

Number of Days to Update: 80

Source: Department of Transporation, Office of Pipeline Safety

Telephone: 202-366-4595 Last EDR Contact: 10/27/2020

Next Scheduled EDR Contact: 02/08/2021 Data Release Frequency: Quarterly

CONSENT: Superfund (CERCLA) Consent Decrees

Major legal settlements that establish responsibility and standards for cleanup at NPL (Superfund) sites. Released periodically by United States District Courts after settlement by parties to litigation matters.

Date of Government Version: 06/30/2020 Date Data Arrived at EDR: 07/15/2020 Date Made Active in Reports: 07/21/2020

Number of Days to Update: 6

Source: Department of Justice, Consent Decree Library

Telephone: Varies

Last EDR Contact: 10/01/2020

Next Scheduled EDR Contact: 01/18/2021

Data Release Frequency: Varies

**BRS: Biennial Reporting System** 

The Biennial Reporting System is a national system administered by the EPA that collects data on the generation and management of hazardous waste. BRS captures detailed data from two groups: Large Quantity Generators (LQG) and Treatment, Storage, and Disposal Facilities.

Date of Government Version: 12/31/2017 Date Data Arrived at EDR: 06/22/2020 Date Made Active in Reports: 11/20/2020

Number of Days to Update: 151

Source: EPA/NTIS Telephone: 800-424-9346 Last EDR Contact: 09/22/2020

Next Scheduled EDR Contact: 01/04/2021 Data Release Frequency: Biennially

INDIAN RESERV: Indian Reservations

This map layer portrays Indian administered lands of the United States that have any area equal to or greater than 640 acres.

Date of Government Version: 12/31/2014 Date Data Arrived at EDR: 07/14/2015 Date Made Active in Reports: 01/10/2017

Number of Days to Update: 546

Source: USGS

Telephone: 202-208-3710 Last EDR Contact: 10/06/2020

Next Scheduled EDR Contact: 01/18/2021 Data Release Frequency: Semi-Annually

FUSRAP: Formerly Utilized Sites Remedial Action Program

DOE established the Formerly Utilized Sites Remedial Action Program (FUSRAP) in 1974 to remediate sites where radioactive contamination remained from Manhattan Project and early U.S. Atomic Energy Commission (AEC) operations.

Date of Government Version: 08/08/2017 Date Data Arrived at EDR: 09/11/2018 Date Made Active in Reports: 09/14/2018

Number of Days to Update: 3

Source: Department of Energy Telephone: 202-586-3559 Last EDR Contact: 11/06/2020

Next Scheduled EDR Contact: 02/15/2021 Data Release Frequency: Varies

UMTRA: Uranium Mill Tailings Sites

Uranium ore was mined by private companies for federal government use in national defense programs. When the mills shut down, large piles of the sand-like material (mill tailings) remain after uranium has been extracted from the ore. Levels of human exposure to radioactive materials from the piles are low; however, in some cases tailings were used as construction materials before the potential health hazards of the tailings were recognized.

Date of Government Version: 08/30/2019 Date Data Arrived at EDR: 11/15/2019 Date Made Active in Reports: 01/28/2020

Number of Days to Update: 74

Source: Department of Energy Telephone: 505-845-0011 Last EDR Contact: 11/20/2020

Next Scheduled EDR Contact: 03/01/2021 Data Release Frequency: Varies

LEAD SMELTER 1: Lead Smelter Sites

A listing of former lead smelter site locations.

Date of Government Version: 10/28/2020 Date Data Arrived at EDR: 11/05/2020 Date Made Active in Reports: 11/25/2020

Number of Days to Update: 20

Source: Environmental Protection Agency

Telephone: 703-603-8787 Last EDR Contact: 12/02/2020

Next Scheduled EDR Contact: 01/11/2021 Data Release Frequency: Varies

LEAD SMELTER 2: Lead Smelter Sites

A list of several hundred sites in the U.S. where secondary lead smelting was done from 1931and 1964. These sites

may pose a threat to public health through ingestion or inhalation of contaminated soil or dust

Date of Government Version: 04/05/2001 Date Data Arrived at EDR: 10/27/2010 Date Made Active in Reports: 12/02/2010

Number of Days to Update: 36

Source: American Journal of Public Health

Telephone: 703-305-6451 Last EDR Contact: 12/02/2009 Next Scheduled EDR Contact: N/A

Data Release Frequency: No Update Planned

US AIRS (AFS): Aerometric Information Retrieval System Facility Subsystem (AFS)

The database is a sub-system of Aerometric Information Retrieval System (AIRS). AFS contains compliance data on air pollution point sources regulated by the U.S. EPA and/or state and local air regulatory agencies. This information comes from source reports by various stationary sources of air pollution, such as electric power plants, steel mills, factories, and universities, and provides information about the air pollutants they produce. Action, air program, air program pollutant, and general level plant data. It is used to track emissions and compliance data from industrial plants.

Date of Government Version: 10/12/2016 Date Data Arrived at EDR: 10/26/2016 Date Made Active in Reports: 02/03/2017

Number of Days to Update: 100

Source: EPA

Telephone: 202-564-2496 Last EDR Contact: 09/26/2017

Next Scheduled EDR Contact: 01/08/2018 Data Release Frequency: Annually

US AIRS MINOR: Air Facility System Data A listing of minor source facilities.

Date of Government Version: 10/12/2016 Date Data Arrived at EDR: 10/26/2016 Date Made Active in Reports: 02/03/2017

Number of Days to Update: 100

Source: EPA

Telephone: 202-564-2496 Last EDR Contact: 09/26/2017

Next Scheduled EDR Contact: 01/08/2018 Data Release Frequency: Annually

MINES VIOLATIONS: MSHA Violation Assessment Data

Mines violation and assessment information. Department of Labor, Mine Safety & Health Administration.

Date of Government Version: 09/10/2020 Date Data Arrived at EDR: 09/15/2020 Date Made Active in Reports: 11/20/2020

Number of Days to Update: 66

Source: DOL, Mine Safety & Health Admi

Telephone: 202-693-9424 Last EDR Contact: 11/24/2020

Next Scheduled EDR Contact: 03/15/2021 Data Release Frequency: Quarterly

US MINES: Mines Master Index File

Contains all mine identification numbers issued for mines active or opened since 1971. The data also includes violation information.

Date of Government Version: 08/04/2020 Date Data Arrived at EDR: 08/25/2020 Date Made Active in Reports: 11/18/2020

Number of Days to Update: 85

Source: Department of Labor, Mine Safety and Health Administration

Telephone: 303-231-5959 Last EDR Contact: 11/23/2020

Next Scheduled EDR Contact: 03/08/2021 Data Release Frequency: Semi-Annually

### US MINES 2: Ferrous and Nonferrous Metal Mines Database Listing

This map layer includes ferrous (ferrous metal mines are facilities that extract ferrous metals, such as iron ore or molybdenum) and nonferrous (Nonferrous metal mines are facilities that extract nonferrous metals, such as gold, silver, copper, zinc, and lead) metal mines in the United States.

Date of Government Version: 05/06/2020 Date Data Arrived at EDR: 05/27/2020 Date Made Active in Reports: 08/13/2020

Number of Days to Update: 78

Source: USGS Telephone: 703-648-7709

Last EDR Contact: 11/25/2020 Next Scheduled EDR Contact: 03/08/2021 Data Release Frequency: Varies

### US MINES 3: Active Mines & Mineral Plants Database Listing

Active Mines and Mineral Processing Plant operations for commodities monitored by the Minerals Information Team of the USGS.

Date of Government Version: 04/14/2011 Date Data Arrived at EDR: 06/08/2011 Date Made Active in Reports: 09/13/2011

Number of Days to Update: 97

Source: USGS

Telephone: 703-648-7709 Last EDR Contact: 11/25/2020

Next Scheduled EDR Contact: 03/08/2021 Data Release Frequency: Varies

#### ABANDONED MINES: Abandoned Mines

An inventory of land and water impacted by past mining (primarily coal mining) is maintained by OSMRE to provide information needed to implement the Surface Mining Control and Reclamation Act of 1977 (SMCRA). The inventory contains information on the location, type, and extent of AML impacts, as well as, information on the cost associated with the reclamation of those problems. The inventory is based upon field surveys by State, Tribal, and OSMRE program officials. It is dynamic to the extent that it is modified as new problems are identified and existing problems are reclaimed.

Date of Government Version: 09/16/2020 Date Data Arrived at EDR: 09/17/2020 Date Made Active in Reports: 12/10/2020

Number of Days to Update: 84

Source: Department of Interior Telephone: 202-208-2609 Last EDR Contact: 12/10/2020

Next Scheduled EDR Contact: 03/22/2021 Data Release Frequency: Quarterly

## FINDS: Facility Index System/Facility Registry System

Facility Index System. FINDS contains both facility information and 'pointers' to other sources that contain more detail. EDR includes the following FINDS databases in this report: PCS (Permit Compliance System), AIRS (Aerometric Information Retrieval System), DOCKET (Enforcement Docket used to manage and track information on civil judicial enforcement cases for all environmental statutes), FURS (Federal Underground Injection Control), C-DOCKET (Criminal Docket System used to track criminal enforcement actions for all environmental statutes), FFIS (Federal Facilities Information System), STATE (State Environmental Laws and Statutes), and PADS (PCB Activity Data System).

Date of Government Version: 09/04/2020 Date Data Arrived at EDR: 09/15/2020 Date Made Active in Reports: 11/20/2020

Number of Days to Update: 66

Source: EPA

Telephone: (415) 947-8000 Last EDR Contact: 12/01/2020

Next Scheduled EDR Contact: 03/15/2021 Data Release Frequency: Quarterly

UXO: Unexploded Ordnance Sites

A listing of unexploded ordnance site locations

Date of Government Version: 12/31/2018 Date Data Arrived at EDR: 07/02/2020 Date Made Active in Reports: 09/17/2020

Number of Days to Update: 77

Source: Department of Defense Telephone: 703-704-1564 Last EDR Contact: 10/08/2020

Next Scheduled EDR Contact: 01/25/2021 Data Release Frequency: Varies

ECHO: Enforcement & Compliance History Information

ECHO provides integrated compliance and enforcement information for about 800,000 regulated facilities nationwide.

Date of Government Version: 06/27/2020 Date Data Arrived at EDR: 07/02/2020 Date Made Active in Reports: 09/28/2020

Number of Days to Update: 88

Source: Environmental Protection Agency

Telephone: 202-564-2280 Last EDR Contact: 10/06/2020

Next Scheduled EDR Contact: 01/18/2021 Data Release Frequency: Quarterly

DOCKET HWC: Hazardous Waste Compliance Docket Listing

A complete list of the Federal Agency Hazardous Waste Compliance Docket Facilities.

Date of Government Version: 05/31/2018 Date Data Arrived at EDR: 07/26/2018 Date Made Active in Reports: 10/05/2018

Number of Days to Update: 71

Source: Environmental Protection Agency

Telephone: 202-564-0527 Last EDR Contact: 11/17/2020

Next Scheduled EDR Contact: 03/08/2021 Data Release Frequency: Varies

FUELS PROGRAM: EPA Fuels Program Registered Listing

This listing includes facilities that are registered under the Part 80 (Code of Federal Regulations) EPA Fuels

Programs. All companies now are required to submit new and updated registrations.

Date of Government Version: 08/17/2020 Date Data Arrived at EDR: 08/17/2020 Date Made Active in Reports: 10/21/2020

Number of Days to Update: 65

Source: EPA

Telephone: 800-385-6164 Last EDR Contact: 11/13/2020

Next Scheduled EDR Contact: 03/01/2021 Data Release Frequency: Quarterly

CA BOND EXP. PLAN: Bond Expenditure Plan

Department of Health Services developed a site-specific expenditure plan as the basis for an appropriation of

Hazardous Substance Cleanup Bond Act funds. It is not updated.

Date of Government Version: 01/01/1989 Date Data Arrived at EDR: 07/27/1994 Date Made Active in Reports: 08/02/1994

Number of Days to Update: 6

Source: Department of Health Services

Telephone: 916-255-2118 Last EDR Contact: 05/31/1994 Next Scheduled EDR Contact: N/A

Data Release Frequency: No Update Planned

CORTESE: "Cortese" Hazardous Waste & Substances Sites List

The sites for the list are designated by the State Water Resource Control Board (LUST), the Integrated Waste

Board (SWF/LS), and the Department of Toxic Substances Control (Cal-Sites).

Date of Government Version: 06/22/2020 Date Data Arrived at EDR: 06/22/2020 Date Made Active in Reports: 09/04/2020

Number of Days to Update: 74

Source: CAL EPA/Office of Emergency Information

Telephone: 916-323-3400 Last EDR Contact: 09/23/2020

Next Scheduled EDR Contact: 01/04/2021 Data Release Frequency: Quarterly

CUPA LIVERMORE-PLEASANTON: CUPA Facility Listing

list of facilities associated with the various CUPA programs in Livermore-Pleasanton

Date of Government Version: 05/01/2019 Date Data Arrived at EDR: 05/14/2019 Date Made Active in Reports: 07/17/2019

Number of Days to Update: 64

Source: Livermore-Pleasanton Fire Department

Telephone: 925-454-2361 Last EDR Contact: 11/13/2020

Next Scheduled EDR Contact: 02/22/2021 Data Release Frequency: Varies

DRYCLEAN SOUTH COAST: South Coast Air Quality Management District Drycleaner Listing

A listing of dry cleaners in the South Coast Air Quality Management District

Date of Government Version: 08/19/2020 Date Data Arrived at EDR: 08/21/2020 Date Made Active in Reports: 09/04/2020

Number of Days to Update: 14

Source: South Coast Air Quality Management District

Telephone: 909-396-3211 Last EDR Contact: 11/16/2020

Next Scheduled EDR Contact: 03/08/2021 Data Release Frequency: Varies

DRYCLEAN AVAQMD: Antelope Valley Air Quality Management District Drycleaner Listing A listing of dry cleaners in the Antelope Valley Air Quality Management District.

Date of Government Version: 08/25/2020 Date Data Arrived at EDR: 08/26/2020 Date Made Active in Reports: 11/13/2020

Number of Days to Update: 79

Source: Antelope Valley Air Quality Management District

Telephone: 661-723-8070 Last EDR Contact: 11/23/2020

Next Scheduled EDR Contact: 03/15/2021 Data Release Frequency: Varies

**DRYCLEANERS: Cleaner Facilities** 

A list of drycleaner related facilities that have EPA ID numbers. These are facilities with certain SIC codes: power laundries, family and commercial; garment pressing and cleaner's agents; linen supply; coin-operated laundries and cleaning; drycleaning plants, except rugs; carpet and upholster cleaning; industrial launderers; laundry and garment services.

Date of Government Version: 08/06/2020 Date Data Arrived at EDR: 08/28/2020 Date Made Active in Reports: 11/17/2020

Number of Days to Update: 81

Source: Department of Toxic Substance Control

Telephone: 916-327-4498 Last EDR Contact: 11/23/2020

Next Scheduled EDR Contact: 03/15/2021 Data Release Frequency: Annually

EMI: Emissions Inventory Data

Toxics and criteria pollutant emissions data collected by the ARB and local air pollution agencies.

Date of Government Version: 12/31/2018 Date Data Arrived at EDR: 06/16/2020 Date Made Active in Reports: 08/28/2020

Number of Days to Update: 73

Source: California Air Resources Board

Telephone: 916-322-2990 Last EDR Contact: 09/18/2020

Next Scheduled EDR Contact: 12/28/2020 Data Release Frequency: Varies

ENF: Enforcement Action Listing

A listing of Water Board Enforcement Actions. Formal is everything except Oral/Verbal Communication, Notice of Violation, Expedited Payment Letter, and Staff Enforcement Letter.

Date of Government Version: 07/20/2020 Date Data Arrived at EDR: 07/21/2020 Date Made Active in Reports: 10/07/2020

Number of Days to Update: 78

Source: State Water Resoruces Control Board

Telephone: 916-445-9379 Last EDR Contact: 10/19/2020

Next Scheduled EDR Contact: 02/01/2021 Data Release Frequency: Varies

Financial Assurance 1: Financial Assurance Information Listing

Financial Assurance information

Date of Government Version: 07/13/2020 Date Data Arrived at EDR: 07/16/2020 Date Made Active in Reports: 09/29/2020

Number of Days to Update: 75

Source: Department of Toxic Substances Control

Telephone: 916-255-3628 Last EDR Contact: 10/13/2020

Next Scheduled EDR Contact: 02/01/2021 Data Release Frequency: Varies

Financial Assurance 2: Financial Assurance Information Listing

A listing of financial assurance information for solid waste facilities. Financial assurance is intended to ensure that resources are available to pay for the cost of closure, post-closure care, and corrective measures if the owner or operator of a regulated facility is unable or unwilling to pay.

Date of Government Version: 08/05/2020 Date Data Arrived at EDR: 08/05/2020 Date Made Active in Reports: 10/23/2020

Number of Days to Update: 79

Source: California Integrated Waste Management Board

Telephone: 916-341-6066 Last EDR Contact: 11/04/2020

Next Scheduled EDR Contact: 02/22/2021 Data Release Frequency: Varies

HAZNET: Facility and Manifest Data

Facility and Manifest Data. The data is extracted from the copies of hazardous waste manifests received each year by the DTSC. The annual volume of manifests is typically 700,000 - 1,000,000 annually, representing approximately 350,000 - 500,000 shipments. Data are from the manifests submitted without correction, and therefore many contain some invalid values for data elements such as generator ID, TSD ID, waste category, and disposal method. This database begins with calendar year 1993.

Date of Government Version: 12/31/2019 Date Data Arrived at EDR: 04/15/2020 Date Made Active in Reports: 07/02/2020

Number of Days to Update: 78

Source: California Environmental Protection Agency

Telephone: 916-255-1136 Last EDR Contact: 10/05/2020

Next Scheduled EDR Contact: 01/18/2021 Data Release Frequency: Annually

ICE: ICE

Contains data pertaining to the Permitted Facilities with Inspections / Enforcements sites tracked in Envirostor.

Date of Government Version: 08/17/2020 Date Data Arrived at EDR: 08/17/2020 Date Made Active in Reports: 11/05/2020

Number of Days to Update: 80

Source: Department of Toxic Subsances Control

Telephone: 877-786-9427 Last EDR Contact: 11/13/2020

Next Scheduled EDR Contact: 03/01/2021 Data Release Frequency: Quarterly

HIST CORTESE: Hazardous Waste & Substance Site List

The sites for the list are designated by the State Water Resource Control Board [LUST], the Integrated Waste Board [SWF/LS], and the Department of Toxic Substances Control [CALSITES]. This listing is no longer updated by the state agency.

Date of Government Version: 04/01/2001 Date Data Arrived at EDR: 01/22/2009 Date Made Active in Reports: 04/08/2009

Number of Days to Update: 76

Source: Department of Toxic Substances Control

Telephone: 916-323-3400 Last EDR Contact: 01/22/2009 Next Scheduled EDR Contact: N/A

Data Release Frequency: No Update Planned

HWP: EnviroStor Permitted Facilities Listing

Detailed information on permitted hazardous waste facilities and corrective action ("cleanups") tracked in EnviroStor.

Date of Government Version: 08/17/2020 Date Data Arrived at EDR: 08/17/2020 Date Made Active in Reports: 11/05/2020

Number of Days to Update: 80

Source: Department of Toxic Substances Control

Telephone: 916-323-3400 Last EDR Contact: 11/13/2020

Next Scheduled EDR Contact: 03/01/2021 Data Release Frequency: Quarterly

HWT: Registered Hazardous Waste Transporter Database

A listing of hazardous waste transporters. In California, unless specifically exempted, it is unlawful for any person to transport hazardous wastes unless the person holds a valid registration issued by DTSC. A hazardous waste transporter registration is valid for one year and is assigned a unique registration number.

Date of Government Version: 07/06/2020 Date Data Arrived at EDR: 07/07/2020 Date Made Active in Reports: 09/17/2020

Number of Days to Update: 72

Source: Department of Toxic Substances Control

Telephone: 916-440-7145 Last EDR Contact: 10/06/2020

Next Scheduled EDR Contact: 01/18/2021 Data Release Frequency: Quarterly

MINES: Mines Site Location Listing

A listing of mine site locations from the Office of Mine Reclamation.

Date of Government Version: 09/08/2020 Date Data Arrived at EDR: 09/08/2020 Date Made Active in Reports: 11/30/2020

Number of Days to Update: 83

Source: Department of Conservation Telephone: 916-322-1080

Last EDR Contact: 12/08/2020

Next Scheduled EDR Contact: 03/22/2021 Data Release Frequency: Quarterly

MWMP: Medical Waste Management Program Listing

The Medical Waste Management Program (MWMP) ensures the proper handling and disposal of medical waste by permitting and inspecting medical waste Offsite Treatment Facilities (PDF) and Transfer Stations (PDF) throughout the

state. MWMP also oversees all Medical Waste Transporters.

Date of Government Version: 08/31/2020 Date Data Arrived at EDR: 08/31/2020 Date Made Active in Reports: 11/20/2020

Number of Days to Update: 81

Source: Department of Public Health

Telephone: 916-558-1784 Last EDR Contact: 12/01/2020

Next Scheduled EDR Contact: 03/15/2021 Data Release Frequency: Varies

NPDES: NPDES Permits Listing

A listing of NPDES permits, including stormwater.

Date of Government Version: 08/10/2020 Date Data Arrived at EDR: 08/10/2020 Date Made Active in Reports: 10/29/2020

Number of Days to Update: 80

Source: State Water Resources Control Board

Telephone: 916-445-9379 Last EDR Contact: 11/09/2020

Next Scheduled EDR Contact: 02/22/2021 Data Release Frequency: Quarterly

PEST LIC: Pesticide Regulation Licenses Listing

A listing of licenses and certificates issued by the Department of Pesticide Regulation. The DPR issues licenses and/or certificates to: Persons and businesses that apply or sell pesticides; Pest control dealers and brokers;

Persons who advise on agricultural pesticide applications.

Date of Government Version: 08/31/2020 Date Data Arrived at EDR: 08/31/2020 Date Made Active in Reports: 11/20/2020

Number of Days to Update: 81

Source: Department of Pesticide Regulation

Telephone: 916-445-4038 Last EDR Contact: 12/01/2020

Next Scheduled EDR Contact: 03/15/2021 Data Release Frequency: Quarterly

PROC: Certified Processors Database A listing of certified processors.

> Date of Government Version: 09/08/2020 Date Data Arrived at EDR: 09/08/2020 Date Made Active in Reports: 12/01/2020

Number of Days to Update: 84

Source: Department of Conservation

Telephone: 916-323-3836 Last EDR Contact: 12/08/2020

Next Scheduled EDR Contact: 03/22/2021 Data Release Frequency: Quarterly

NOTIFY 65: Proposition 65 Records

Listings of all Proposition 65 incidents reported to counties by the State Water Resources Control Board and the Regional Water Quality Control Board. This database is no longer updated by the reporting agency.

Date of Government Version: 12/07/2020 Date Data Arrived at EDR: 12/09/2020 Date Made Active in Reports: 12/10/2020

Number of Days to Update: 1

Source: State Water Resources Control Board

Telephone: 916-445-3846 Last EDR Contact: 12/07/2020

Next Scheduled EDR Contact: 03/29/2021 Data Release Frequency: No Update Planned

UIC: UIC Listing

A listing of wells identified as underground injection wells, in the California Oil and Gas Wells database.

Date of Government Version: 09/08/2020 Date Data Arrived at EDR: 09/08/2020 Date Made Active in Reports: 12/01/2020

Number of Days to Update: 84

Source: Deaprtment of Conservation

Telephone: 916-445-2408 Last EDR Contact: 12/08/2020

Next Scheduled EDR Contact: 03/22/2021 Data Release Frequency: Varies

UIC GEO: Underground Injection Control Sites (GEOTRACKER)

Underground control injection sites

Date of Government Version: 09/08/2020 Date Data Arrived at EDR: 09/08/2020 Date Made Active in Reports: 11/30/2020

Number of Days to Update: 83

Source: State Water Resource Control Board

Telephone: 866-480-1028 Last EDR Contact: 12/04/2020

Next Scheduled EDR Contact: 03/22/2021

Data Release Frequency: Varies

WASTEWATER PITS: Oil Wastewater Pits Listing

Water officials discovered that oil producers have been dumping chemical-laden wastewater into hundreds of unlined pits that are operating without proper permits. Inspections completed by the Central Valley Regional Water Quality Control Board revealed the existence of previously unidentified waste sites. The water boards review found that more than one-third of the region's active disposal pits are operating without permission.

Date of Government Version: 11/19/2019 Date Data Arrived at EDR: 01/07/2020 Date Made Active in Reports: 03/09/2020

Number of Days to Update: 62

Source: RWQCB, Central Valley Region

Telephone: 559-445-5577 Last EDR Contact: 10/09/2020

Next Scheduled EDR Contact: 01/18/2021

Data Release Frequency: Varies

WDS: Waste Discharge System

Sites which have been issued waste discharge requirements.

Date of Government Version: 06/19/2007 Date Data Arrived at EDR: 06/20/2007 Date Made Active in Reports: 06/29/2007

Number of Days to Update: 9

Source: State Water Resources Control Board

Telephone: 916-341-5227 Last EDR Contact: 11/13/2020

Next Scheduled EDR Contact: 03/01/2021 Data Release Frequency: No Update Planned

WIP: Well Investigation Program Case List

Well Investigation Program case in the San Gabriel and San Fernando Valley area.

Date of Government Version: 07/03/2009 Date Data Arrived at EDR: 07/21/2009 Date Made Active in Reports: 08/03/2009

Number of Days to Update: 13

Source: Los Angeles Water Quality Control Board

Telephone: 213-576-6726 Last EDR Contact: 12/15/2020

Next Scheduled EDR Contact: 04/05/2021 Data Release Frequency: No Update Planned

MILITARY PRIV SITES: Military Privatized Sites (GEOTRACKER)

Military privatized sites

Date of Government Version: 09/08/2020 Date Data Arrived at EDR: 09/08/2020 Date Made Active in Reports: 11/30/2020

Number of Days to Update: 83

Source: State Water Resources Control Board

Telephone: 866-480-1028 Last EDR Contact: 12/04/2020

Next Scheduled EDR Contact: 03/22/2021

Data Release Frequency: Varies

PROJECT: Project Sites (GEOTRACKER)

Projects sites

Date of Government Version: 09/08/2020 Date Data Arrived at EDR: 09/08/2020 Date Made Active in Reports: 11/30/2020

Number of Days to Update: 83

Source: State Water Resources Control Board

Telephone: 866-480-1028 Last EDR Contact: 12/04/2020

Next Scheduled EDR Contact: 03/22/2021 Data Release Frequency: Varies

### WDR: Waste Discharge Requirements Listing

In general, the Waste Discharge Requirements (WDRs) Program (sometimes also referred to as the "Non Chapter 15 (Non 15) Program") regulates point discharges that are exempt pursuant to Subsection 20090 of Title 27 and not subject to the Federal Water Pollution Control Act. Exemptions from Title 27 may be granted for nine categories of discharges (e.g., sewage, wastewater, etc.) that meet, and continue to meet, the preconditions listed for each specific exemption. The scope of the WDRs Program also includes the discharge of wastes classified as inert, pursuant to section 20230 of Title 27.

Date of Government Version: 09/08/2020 Date Data Arrived at EDR: 09/08/2020 Date Made Active in Reports: 12/01/2020

Number of Days to Update: 84

Source: State Water Resources Control Board

Telephone: 916-341-5810 Last EDR Contact: 12/08/2020

Next Scheduled EDR Contact: 03/22/2021 Data Release Frequency: Quarterly

## CIWQS: California Integrated Water Quality System

The California Integrated Water Quality System (CIWQS) is a computer system used by the State and Regional Water Quality Control Boards to track information about places of environmental interest, manage permits and other orders, track inspections, and manage violations and enforcement activities.

Date of Government Version: 08/31/2020 Date Data Arrived at EDR: 08/31/2020 Date Made Active in Reports: 11/20/2020

Number of Days to Update: 81

Source: State Water Resources Control Board

Telephone: 866-794-4977 Last EDR Contact: 12/01/2020

Next Scheduled EDR Contact: 03/01/2021

Data Release Frequency: Varies

## CERS: CalEPA Regulated Site Portal Data

The CalEPA Regulated Site Portal database combines data about environmentally regulated sites and facilities in California into a single database. It combines data from a variety of state and federal databases, and provides an overview of regulated activities across the spectrum of environmental programs for any given location in California. These activities include hazardous materials and waste, state and federal cleanups, impacted ground and surface waters, and toxic materials

Date of Government Version: 07/20/2020 Date Data Arrived at EDR: 07/21/2020 Date Made Active in Reports: 10/07/2020

Number of Days to Update: 78

Source: California Environmental Protection Agency

Telephone: 916-323-2514 Last EDR Contact: 10/19/2020

Next Scheduled EDR Contact: 02/01/2021 Data Release Frequency: Varies

## NON-CASE INFO: Non-Case Information Sites (GEOTRACKER)

Non-Case Information sites

Date of Government Version: 09/08/2020 Date Data Arrived at EDR: 09/08/2020 Date Made Active in Reports: 11/30/2020

Number of Days to Update: 83

Source: State Water Resources Control Board

Telephone: 866-480-1028 Last EDR Contact: 12/04/2020

Next Scheduled EDR Contact: 03/22/2021 Data Release Frequency: Varies

## OTHER OIL GAS: Other Oil & Gas Projects Sites (GEOTRACKER)

Other Oil & Gas Projects sites

Date of Government Version: 09/08/2020 Date Data Arrived at EDR: 09/08/2020 Date Made Active in Reports: 11/30/2020

Number of Days to Update: 83

Source: State Water Resources Control Board

Telephone: 866-480-1028 Last EDR Contact: 12/04/2020

Next Scheduled EDR Contact: 03/22/2021

Data Release Frequency: Varies

PROD WATER PONDS: Produced Water Ponds Sites (GEOTRACKER)

Produced water ponds sites

Date of Government Version: 09/08/2020 Date Data Arrived at EDR: 09/08/2020 Date Made Active in Reports: 11/30/2020

Number of Days to Update: 83

Source: State Water Resources Control Board

Telephone: 866-480-1028 Last EDR Contact: 12/04/2020

Next Scheduled EDR Contact: 03/22/2021 Data Release Frequency: Varies

SAMPLING POINT: Sampling Point? Public Sites (GEOTRACKER)

Sampling point - public sites

Date of Government Version: 09/08/2020 Date Data Arrived at EDR: 09/08/2020 Date Made Active in Reports: 11/30/2020

Number of Days to Update: 83

Source: State Water Resources Control Board

Telephone: 866-480-1028 Last EDR Contact: 12/04/2020

Next Scheduled EDR Contact: 03/22/2021

Data Release Frequency: Varies

WELL STIM PROJ: Well Stimulation Project (GEOTRACKER)

Includes areas of groundwater monitoring plans, a depiction of the monitoring network, and the facilities, boundaries, and subsurface characteristics of the oilfield and the features (oil and gas wells, produced water ponds, UIC

wells, water supply wells, etc?) being monitored

Date of Government Version: 09/08/2020 Date Data Arrived at EDR: 09/08/2020 Date Made Active in Reports: 11/30/2020

Number of Days to Update: 83

Source: State Water Resources Control Board

Telephone: 866-480-1028 Last EDR Contact: 12/04/2020

Next Scheduled EDR Contact: 03/22/2021

Data Release Frequency: Varies

PCS: Permit Compliance System

PCS is a computerized management information system that contains data on National Pollutant Discharge Elimination System (NPDES) permit holding facilities. PCS tracks the permit, compliance, and enforcement status of NPDES

facilities.

Date of Government Version: 07/14/2011 Date Data Arrived at EDR: 08/05/2011 Date Made Active in Reports: 09/29/2011

Number of Days to Update: 55

Source: EPA, Office of Water Telephone: 202-564-2496 Last EDR Contact: 10/02/2020

Next Scheduled EDR Contact: 01/18/2021 Data Release Frequency: Semi-Annually

PCS INACTIVE: Listing of Inactive PCS Permits

An inactive permit is a facility that has shut down or is no longer discharging.

Date of Government Version: 11/05/2014 Date Data Arrived at EDR: 01/06/2015 Date Made Active in Reports: 05/06/2015

Number of Days to Update: 120

Source: EPA

Telephone: 202-564-2496 Last EDR Contact: 10/02/2020

Next Scheduled EDR Contact: 01/18/2021 Data Release Frequency: Semi-Annually

PCS ENF: Enforcement data

No description is available for this data

Date of Government Version: 12/31/2014 Date Data Arrived at EDR: 02/05/2015 Date Made Active in Reports: 03/06/2015

Number of Days to Update: 29

Source: EPA

Telephone: 202-564-2497 Last EDR Contact: 10/02/2020

Next Scheduled EDR Contact: 01/18/2021 Data Release Frequency: Varies

MINES MRDS: Mineral Resources Data System Mineral Resources Data System

Date of Government Version: 04/06/2018 Date Data Arrived at EDR: 10/21/2019 Date Made Active in Reports: 10/24/2019

Number of Days to Update: 3

Source: USGS

Telephone: 703-648-6533 Last EDR Contact: 11/25/2020

Next Scheduled EDR Contact: 03/08/2021 Data Release Frequency: Varies

HWTS: Hazardous Waste Tracking System

DTSC maintains the Hazardous Waste Tracking System that stores ID number information since the early 1980s and manifest data since 1993. The system collects both manifest copies from the generator and destination facility.

Date of Government Version: 10/13/2020 Date Data Arrived at EDR: 10/14/2020 Date Made Active in Reports: 11/03/2020

Number of Days to Update: 20

Source: Department of Toxic Substances Control

Telephone: 916-324-2444 Last EDR Contact: 10/01/2020

Next Scheduled EDR Contact: 01/18/2021 Data Release Frequency: Varies

### **EDR HIGH RISK HISTORICAL RECORDS**

### **EDR Exclusive Records**

EDR MGP: EDR Proprietary Manufactured Gas Plants

The EDR Proprietary Manufactured Gas Plant Database includes records of coal gas plants (manufactured gas plants) compiled by EDR's researchers. Manufactured gas sites were used in the United States from the 1800's to 1950's to produce a gas that could be distributed and used as fuel. These plants used whale oil, rosin, coal, or a mixture of coal, oil, and water that also produced a significant amount of waste. Many of the byproducts of the gas production, such as coal tar (oily waste containing volatile and non-volatile chemicals), sludges, oils and other compounds are potentially hazardous to human health and the environment. The byproduct from this process was frequently disposed of directly at the plant site and can remain or spread slowly, serving as a continuous source of soil and groundwater contamination.

Date of Government Version: N/A Date Data Arrived at EDR: N/A Date Made Active in Reports: N/A Number of Days to Update: N/A Source: EDR, Inc. Telephone: N/A Last EDR Contact: N/A

Next Scheduled EDR Contact: N/A

Data Release Frequency: No Update Planned

### EDR Hist Auto: EDR Exclusive Historical Auto Stations

EDR has searched selected national collections of business directories and has collected listings of potential gas station/filling station/service station sites that were available to EDR researchers. EDR's review was limited to those categories of sources that might, in EDR's opinion, include gas station/filling station/service station establishments. The categories reviewed included, but were not limited to gas, gas station, gasoline station, filling station, auto, automobile repair, auto service station, service station, etc. This database falls within a category of information EDR classifies as "High Risk Historical Records", or HRHR. EDR's HRHR effort presents unique and sometimes proprietary data about past sites and operations that typically create environmental concerns, but may not show up in current government records searches.

Date of Government Version: N/A Date Data Arrived at EDR: N/A Date Made Active in Reports: N/A

Number of Days to Update: N/A

Source: EDR, Inc. Telephone: N/A Last EDR Contact: N/A

Next Scheduled EDR Contact: N/A Data Release Frequency: Varies

### EDR Hist Cleaner: EDR Exclusive Historical Cleaners

EDR has searched selected national collections of business directories and has collected listings of potential dry cleaner sites that were available to EDR researchers. EDR's review was limited to those categories of sources that might, in EDR's opinion, include dry cleaning establishments. The categories reviewed included, but were not limited to dry cleaners, cleaners, laundry, laundromat, cleaning/laundry, wash & dry etc. This database falls within a category of information EDR classifies as "High Risk Historical Records", or HRHR. EDR's HRHR effort presents unique and sometimes proprietary data about past sites and operations that typically create environmental concerns, but may not show up in current government records searches.

Date of Government Version: N/A
Date Data Arrived at EDR: N/A
Date Made Active in Reports: N/A
Number of Days to Update: N/A

Source: EDR, Inc. Telephone: N/A Last EDR Contact: N/A

Next Scheduled EDR Contact: N/A Data Release Frequency: Varies

#### **EDR RECOVERED GOVERNMENT ARCHIVES**

### Exclusive Recovered Govt. Archives

RGA LF: Recovered Government Archive Solid Waste Facilities List

The EDR Recovered Government Archive Landfill database provides a list of landfills derived from historical databases and includes many records that no longer appear in current government lists. Compiled from Records formerly available from the Department of Resources Recycling and Recovery in California.

Date of Government Version: N/A
Date Data Arrived at EDR: 07/01/2013
Date Made Active in Reports: 01/13/2014
Number of Days to Update: 196

Source: Department of Resources Recycling and Recovery Telephone: N/A Last EDR Contact: 06/01/2012

Next Scheduled EDR Contact: N/A
Data Release Frequency: Varies

RGA LUST: Recovered Government Archive Leaking Underground Storage Tank

The EDR Recovered Government Archive Leaking Underground Storage Tank database provides a list of LUST incidents derived from historical databases and includes many records that no longer appear in current government lists. Compiled from Records formerly available from the State Water Resources Control Board in California.

Date of Government Version: N/A
Date Data Arrived at EDR: 07/01/2013
Date Made Active in Reports: 12/30/2013
Number of Days to Update: 182

Source: State Water Resources Control Board Telephone: N/A

Last EDR Contact: 06/01/2012 Next Scheduled EDR Contact: N/A Data Release Frequency: Varies

## **COUNTY RECORDS**

## ALAMEDA COUNTY:

CS ALAMEDA: Contaminated Sites

A listing of contaminated sites overseen by the Toxic Release Program (oil and groundwater contamination from chemical releases and spills) and the Leaking Underground Storage Tank Program (soil and ground water contamination from leaking petroleum USTs).

Date of Government Version: 01/09/2019 Date Data Arrived at EDR: 01/11/2019 Date Made Active in Reports: 03/05/2019

Source: Alameda County Environmental Health Services

Telephone: 510-567-6700 Last EDR Contact: 10/01/2020

Number of Days to Update: 53 Next Scheduled EDR Contact: 01/18/2021
Data Release Frequency: Semi-Annually

UST ALAMEDA: Underground Tanks

Number of Days to Update: 16

Underground storage tank sites located in Alameda county.

Date of Government Version: 06/30/2020 Date Data Arrived at EDR: 07/01/2020 Date Made Active in Reports: 07/17/2020

Source: Alameda County Environmental Health Services Telephone: 510-567-6700

Last EDR Contact: 10/01/2020

Next Scheduled EDR Contact: 01/18/2021 Data Release Frequency: Semi-Annually

AMADOR COUNTY:

CUPA AMADOR: CUPA Facility List

Cupa Facility List

Date of Government Version: 05/18/2020 Date Data Arrived at EDR: 05/19/2020 Date Made Active in Reports: 06/01/2020

Number of Days to Update: 13

Source: Amador County Environmental Health

Telephone: 209-223-6439 Last EDR Contact: 10/19/2020

Next Scheduled EDR Contact: 02/15/2021

Data Release Frequency: Varies

#### **BUTTE COUNTY:**

CUPA BUTTE: CUPA Facility Listing

Cupa facility list.

Date of Government Version: 04/21/2017 Date Data Arrived at EDR: 04/25/2017 Date Made Active in Reports: 08/09/2017

Number of Days to Update: 106

Source: Public Health Department Telephone: 530-538-7149 Last EDR Contact: 10/01/2020

Next Scheduled EDR Contact: 01/18/2021 Data Release Frequency: No Update Planned

#### CALVERAS COUNTY:

CUPA CALVERAS: CUPA Facility Listing

Cupa Facility Listing

Date of Government Version: 06/17/2020 Date Data Arrived at EDR: 06/18/2020 Date Made Active in Reports: 09/02/2020

Number of Days to Update: 76

Source: Calveras County Environmental Health

Telephone: 209-754-6399 Last EDR Contact: 12/15/2020

Next Scheduled EDR Contact: 04/05/2021 Data Release Frequency: Quarterly

#### COLUSA COUNTY:

CUPA COLUSA: CUPA Facility List

Cupa facility list.

Date of Government Version: 04/06/2020 Date Data Arrived at EDR: 04/23/2020 Date Made Active in Reports: 07/10/2020

Number of Days to Update: 78

Source: Health & Human Services Telephone: 530-458-0396 Last EDR Contact: 10/28/2020

Next Scheduled EDR Contact: 02/15/2021 Data Release Frequency: Semi-Annually

## CONTRA COSTA COUNTY:

SL CONTRA COSTA: Site List

List includes sites from the underground tank, hazardous waste generator and business plan/2185 programs.

Date of Government Version: 07/16/2020 Date Data Arrived at EDR: 07/22/2020 Date Made Active in Reports: 10/08/2020

Number of Days to Update: 78

Source: Contra Costa Health Services Department

Telephone: 925-646-2286 Last EDR Contact: 10/20/2020

Next Scheduled EDR Contact: 02/08/2021 Data Release Frequency: Semi-Annually

## DEL NORTE COUNTY:

CUPA DEL NORTE: CUPA Facility List

Cupa Facility list

Date of Government Version: 06/08/2020 Date Data Arrived at EDR: 08/13/2020 Date Made Active in Reports: 10/22/2020

Number of Days to Update: 70

Source: Del Norte County Environmental Health Division

Source: El Dorado County Environmental Management Department

Telephone: 707-465-0426 Last EDR Contact: 10/20/2020

Next Scheduled EDR Contact: 02/08/2021

Data Release Frequency: Varies

#### EL DORADO COUNTY:

CUPA EL DORADO: CUPA Facility List

CUPA facility list.

Date of Government Version: 08/13/2020 Date Data Arrived at EDR: 08/13/2020 Date Made Active in Reports: 10/22/2020

Number of Days to Update: 70

Telephone: 530-621-6623 Last EDR Contact: 10/20/2020

Next Scheduled EDR Contact: 02/08/2021

Data Release Frequency: Varies

#### FRESNO COUNTY:

CUPA FRESNO: CUPA Resources List

Certified Unified Program Agency. CUPA's are responsible for implementing a unified hazardous materials and hazardous waste management regulatory program. The agency provides oversight of businesses that deal with hazardous materials, operate underground storage tanks or aboveground storage tanks.

Date of Government Version: 06/30/2020 Date Data Arrived at EDR: 07/01/2020 Date Made Active in Reports: 09/17/2020

Number of Days to Update: 78

Source: Dept. of Community Health Telephone: 559-445-3271 Last EDR Contact: 10/02/2020

Next Scheduled EDR Contact: 01/11/2021 Data Release Frequency: Semi-Annually

## GLENN COUNTY:

CUPA GLENN: CUPA Facility List

Cupa facility list

Date of Government Version: 01/22/2018 Date Data Arrived at EDR: 01/24/2018 Date Made Active in Reports: 03/14/2018

Number of Days to Update: 49

Source: Glenn County Air Pollution Control District

Telephone: 830-934-6500 Last EDR Contact: 10/13/2020

Next Scheduled EDR Contact: 02/01/2021 Data Release Frequency: No Update Planned

## **HUMBOLDT COUNTY:**

CUPA HUMBOLDT: CUPA Facility List

CUPA facility list.

Date of Government Version: 08/13/2020 Date Data Arrived at EDR: 08/17/2020 Date Made Active in Reports: 11/05/2020

Number of Days to Update: 80

Source: Humboldt County Environmental Health

Telephone: N/A

Last EDR Contact: 11/11/2020

Next Scheduled EDR Contact: 03/01/2021 Data Release Frequency: Semi-Annually

### IMPERIAL COUNTY:

CUPA IMPERIAL: CUPA Facility List

Cupa facility list.

Date of Government Version: 07/14/2020 Date Data Arrived at EDR: 07/16/2020 Date Made Active in Reports: 09/29/2020

Number of Days to Update: 75

Source: San Diego Border Field Office

Telephone: 760-339-2777 Last EDR Contact: 10/13/2020

Next Scheduled EDR Contact: 02/01/2021 Data Release Frequency: Varies

#### INYO COUNTY:

CUPA INYO: CUPA Facility List

Cupa facility list.

Date of Government Version: 04/02/2018 Date Data Arrived at EDR: 04/03/2018 Date Made Active in Reports: 06/14/2018

Number of Days to Update: 72

Source: Inyo County Environmental Health Services

Telephone: 760-878-0238 Last EDR Contact: 11/11/2020

Next Scheduled EDR Contact: 03/01/2021

Data Release Frequency: Varies

#### KERN COUNTY:

CUPA KERN: CUPA Facility List

A listing of sites included in the Kern County Hazardous Material Business Plan.

Date of Government Version: 07/28/2020 Date Data Arrived at EDR: 07/30/2020 Date Made Active in Reports: 10/13/2020

Number of Days to Update: 75

Source: Kern County Public Health Telephone: 661-321-3000 Last EDR Contact: 10/28/2020

Next Scheduled EDR Contact: 02/15/2021 Data Release Frequency: Varies

UST KERN: Underground Storage Tank Sites & Tank Listing

Kern County Sites and Tanks Listing.

Date of Government Version: 07/28/2020 Date Data Arrived at EDR: 07/30/2020 Date Made Active in Reports: 10/14/2020

Number of Days to Update: 76

Source: Kern County Environment Health Services Department

Telephone: 661-862-8700 Last EDR Contact: 10/28/2020

Next Scheduled EDR Contact: 02/15/2021 Data Release Frequency: Quarterly

## KINGS COUNTY:

CUPA KINGS: CUPA Facility List

A listing of sites included in the county's Certified Unified Program Agency database. California's Secretary for Environmental Protection established the unified hazardous materials and hazardous waste regulatory program as required by chapter 6.11 of the California Health and Safety Code. The Unified Program consolidates the administration, permits, inspections, and enforcement activities.

Date of Government Version: 05/11/2020 Date Data Arrived at EDR: 05/12/2020 Date Made Active in Reports: 07/27/2020

Number of Days to Update: 76

Source: Kings County Department of Public Health

Telephone: 559-584-1411 Last EDR Contact: 12/15/2020

Next Scheduled EDR Contact: 03/01/2021

Data Release Frequency: Varies

## LAKE COUNTY:

CUPA LAKE: CUPA Facility List

Cupa facility list

Date of Government Version: 08/13/2020 Date Data Arrived at EDR: 08/13/2020 Date Made Active in Reports: 10/23/2020

Number of Days to Update: 71

Source: Lake County Environmental Health

Telephone: 707-263-1164 Last EDR Contact: 10/07/2020

Next Scheduled EDR Contact: 01/25/2021 Data Release Frequency: Varies

LASSEN COUNTY:

CUPA LASSEN: CUPA Facility List

Cupa facility list

Date of Government Version: 07/31/2020 Date Data Arrived at EDR: 08/21/2020 Date Made Active in Reports: 11/09/2020

Number of Days to Update: 80

Source: Lassen County Environmental Health

Telephone: 530-251-8528 Last EDR Contact: 10/13/2020

Next Scheduled EDR Contact: 02/01/2021

Data Release Frequency: Varies

LOS ANGELES COUNTY:

AOCONCERN: Key Areas of Concerns in Los Angeles County

San Gabriel Valley areas where VOC contamination is at or above the MCL as designated by region 9 EPA office. Date of Government Version: 3/30/2009 Exide Site area is a cleanup plan of lead-impacted soil surrounding the former

Exide Facility as designated by the DTSC. Date of Government Version: 7/17/2017

Date of Government Version: 03/30/2009 Date Data Arrived at EDR: 03/31/2009 Date Made Active in Reports: 10/23/2009

Number of Days to Update: 206

Source: N/A Telephone: N/A

Last EDR Contact: 12/09/2020

Next Scheduled EDR Contact: 03/29/2021 Data Release Frequency: No Update Planned

HMS LOS ANGELES: HMS: Street Number List

Industrial Waste and Underground Storage Tank Sites.

Date of Government Version: 07/06/2020 Date Data Arrived at EDR: 07/10/2020 Date Made Active in Reports: 09/28/2020

Number of Days to Update: 80

Source: Department of Public Works

Telephone: 626-458-3517 Last EDR Contact: 10/01/2020

Next Scheduled EDR Contact: 01/18/2021 Data Release Frequency: Semi-Annually

LF LOS ANGELES: List of Solid Waste Facilities Solid Waste Facilities in Los Angeles County.

> Date of Government Version: 07/13/2020 Date Data Arrived at EDR: 07/13/2020 Date Made Active in Reports: 09/29/2020

Number of Days to Update: 78

Source: La County Department of Public Works

Telephone: 818-458-5185 Last EDR Contact: 10/09/2020

Next Scheduled EDR Contact: 01/25/2021 Data Release Frequency: Varies

LF LOS ANGELES CITY: City of Los Angeles Landfills

Landfills owned and maintained by the City of Los Angeles.

Date of Government Version: 12/31/2019 Date Data Arrived at EDR: 08/17/2020 Date Made Active in Reports: 11/05/2020

Number of Days to Update: 80

Source: Engineering & Construction Division

Telephone: 213-473-7869 Last EDR Contact: 10/07/2020

Next Scheduled EDR Contact: 01/25/2021 Data Release Frequency: Varies

#### LOS ANGELES AST: Active & Inactive AST Inventory

A listing of active & inactive above ground petroleum storage tank site locations, located in the City of Los Angeles.

Date of Government Version: 06/01/2019 Date Data Arrived at EDR: 06/25/2019 Date Made Active in Reports: 08/22/2019

Number of Days to Update: 58

Source: Los Angeles Fire Department

Telephone: 213-978-3800 Last EDR Contact: 09/25/2020

Next Scheduled EDR Contact: 01/04/2021 Data Release Frequency: Varies

#### LOS ANGELES CO LF METHANE: Methane Producing Landfills

This data was created on April 30, 2012 to represent known disposal sites in Los Angeles County that may produce and emanate methane gas. The shapefile contains disposal sites within Los Angeles County that once accepted degradable refuse material. Information used to create this data was extracted from a landfill survey performed by County Engineers (Major Waste System Map, 1973) as well as historical records from CalRecycle, Regional Water Quality Control Board, and Los Angeles County Department of Public Health

Date of Government Version: 04/30/2012 Date Data Arrived at EDR: 04/17/2019 Date Made Active in Reports: 05/29/2019

Number of Days to Update: 42

Source: Los Angeles County Department of Public Works

Telephone: 626-458-6973 Last EDR Contact: 10/12/2020

Next Scheduled EDR Contact: 01/25/2021 Data Release Frequency: No Update Planned

## LOS ANGELES HM: Active & Inactive Hazardous Materials Inventory

A listing of active & inactive hazardous materials facility locations, located in the City of Los Angeles.

Date of Government Version: 06/01/2019 Date Data Arrived at EDR: 06/25/2019 Date Made Active in Reports: 08/22/2019

Number of Days to Update: 58

Source: Los Angeles Fire Department

Telephone: 213-978-3800 Last EDR Contact: 09/25/2020

Next Scheduled EDR Contact: 01/04/2021 Data Release Frequency: Varies

## LOS ANGELES UST: Active & Inactive UST Inventory

A listing of active & inactive underground storage tank site locations and underground storage tank historical sites, located in the City of Los Angeles.

Date of Government Version: 06/01/2019 Date Data Arrived at EDR: 06/25/2019 Date Made Active in Reports: 08/22/2019

Number of Days to Update: 58

Source: Los Angeles Fire Department

Telephone: 213-978-3800 Last EDR Contact: 09/25/2020

Next Scheduled EDR Contact: 01/04/2021 Data Release Frequency: Varies

## SITE MIT LOS ANGELES: Site Mitigation List

Industrial sites that have had some sort of spill or complaint.

Date of Government Version: 03/25/2020 Date Data Arrived at EDR: 04/14/2020 Date Made Active in Reports: 07/01/2020

Number of Days to Update: 78

Source: Community Health Services

Telephone: 323-890-7806 Last EDR Contact: 10/09/2020

Next Scheduled EDR Contact: 01/25/2021 Data Release Frequency: Annually

## UST EL SEGUNDO: City of El Segundo Underground Storage Tank

Underground storage tank sites located in El Segundo city.

Date of Government Version: 01/21/2017 Date Data Arrived at EDR: 04/19/2017 Date Made Active in Reports: 05/10/2017

Number of Days to Update: 21

Source: City of El Segundo Fire Department

Telephone: 310-524-2236 Last EDR Contact: 10/07/2020

Next Scheduled EDR Contact: 01/25/2021 Data Release Frequency: No Update Planned

UST LONG BEACH: City of Long Beach Underground Storage Tank
Underground storage tank sites located in the city of Long Beach.

Date of Government Version: 04/22/2019 Date Data Arrived at EDR: 04/23/2019 Date Made Active in Reports: 06/27/2019

Number of Days to Update: 65

Source: City of Long Beach Fire Department

Telephone: 562-570-2563 Last EDR Contact: 10/13/2020

Next Scheduled EDR Contact: 02/01/2021 Data Release Frequency: Varies

UST TORRANCE: City of Torrance Underground Storage Tank
Underground storage tank sites located in the city of Torrance.

Date of Government Version: 06/27/2019 Date Data Arrived at EDR: 07/30/2019 Date Made Active in Reports: 10/02/2019

Number of Days to Update: 64

Source: City of Torrance Fire Department

Telephone: 310-618-2973 Last EDR Contact: 10/05/2020

Next Scheduled EDR Contact: 02/01/2021 Data Release Frequency: Semi-Annually

### MADERA COUNTY:

CUPA MADERA: CUPA Facility List

A listing of sites included in the county's Certified Unified Program Agency database. California's Secretary for Environmental Protection established the unified hazardous materials and hazardous waste regulatory program as required by chapter 6.11 of the California Health and Safety Code. The Unified Program consolidates the administration, permits, inspections, and enforcement activities.

Date of Government Version: 08/10/2020 Date Data Arrived at EDR: 08/12/2020 Date Made Active in Reports: 10/23/2020

Number of Days to Update: 72

Source: Madera County Environmental Health

Telephone: 559-675-7823 Last EDR Contact: 11/11/2020

Next Scheduled EDR Contact: 03/01/2021

Data Release Frequency: Varies

#### MARIN COUNTY:

UST MARIN: Underground Storage Tank Sites Currently permitted USTs in Marin County.

> Date of Government Version: 09/26/2018 Date Data Arrived at EDR: 10/04/2018 Date Made Active in Reports: 11/02/2018

Number of Days to Update: 29

Source: Public Works Department Waste Management

Telephone: 415-473-6647 Last EDR Contact: 09/23/2020

Next Scheduled EDR Contact: 01/11/2021 Data Release Frequency: Semi-Annually

## MERCED COUNTY:

CUPA MERCED: CUPA Facility List CUPA facility list.

Date of Government Version: 07/28/2020 Date Data Arrived at EDR: 07/30/2020 Date Made Active in Reports: 07/31/2020

Number of Days to Update: 1

Source: Merced County Environmental Health

Telephone: 209-381-1094 Last EDR Contact: 11/11/2020

Next Scheduled EDR Contact: 03/01/2021

Data Release Frequency: Varies

## MONO COUNTY:

CUPA MONO: CUPA Facility List CUPA Facility List

> Date of Government Version: 08/20/2020 Date Data Arrived at EDR: 08/24/2020 Date Made Active in Reports: 11/09/2020

Number of Days to Update: 77

Source: Mono County Health Department

Telephone: 760-932-5580 Last EDR Contact: 11/15/2020

Next Scheduled EDR Contact: 03/08/3021 Data Release Frequency: Varies

#### MONTEREY COUNTY:

CUPA MONTEREY: CUPA Facility Listing

CUPA Program listing from the Environmental Health Division.

Date of Government Version: 07/13/2020 Date Data Arrived at EDR: 07/15/2020 Date Made Active in Reports: 07/31/2020

Number of Days to Update: 16

Source: Monterey County Health Department

Telephone: 831-796-1297 Last EDR Contact: 09/23/2020

Next Scheduled EDR Contact: 01/11/2021 Data Release Frequency: Varies

#### NAPA COUNTY:

LUST NAPA: Sites With Reported Contamination

A listing of leaking underground storage tank sites located in Napa county.

Date of Government Version: 01/09/2017 Date Data Arrived at EDR: 01/11/2017 Date Made Active in Reports: 03/02/2017

Number of Days to Update: 50

Source: Napa County Department of Environmental Management

Telephone: 707-253-4269 Last EDR Contact: 11/16/2020

Next Scheduled EDR Contact: 03/08/2021 Data Release Frequency: No Update Planned

UST NAPA: Closed and Operating Underground Storage Tank Sites Underground storage tank sites located in Napa county.

Onderground storage tank sites located in Napa ec

Date of Government Version: 09/05/2019 Date Data Arrived at EDR: 09/09/2019 Date Made Active in Reports: 10/31/2019

Number of Days to Update: 52

Source: Napa County Department of Environmental Management

Telephone: 707-253-4269 Last EDR Contact: 11/16/2020

Next Scheduled EDR Contact: 03/08/2021 Data Release Frequency: No Update Planned

## **NEVADA COUNTY:**

CUPA NEVADA: CUPA Facility List CUPA facility list.

Date of Government Version: 07/29/2020 Date Data Arrived at EDR: 07/30/2020 Date Made Active in Reports: 10/13/2020

Number of Days to Update: 75

Source: Community Development Agency

Telephone: 530-265-1467 Last EDR Contact: 10/20/2020

Next Scheduled EDR Contact: 02/08/2021 Data Release Frequency: Varies

## ORANGE COUNTY:

IND SITE ORANGE: List of Industrial Site Cleanups

Petroleum and non-petroleum spills.

Date of Government Version: 06/10/2020 Date Data Arrived at EDR: 08/03/2020 Date Made Active in Reports: 10/19/2020

Number of Days to Update: 77

Source: Health Care Agency Telephone: 714-834-3446 Last EDR Contact: 11/02/2020

Next Scheduled EDR Contact: 02/15/2021 Data Release Frequency: Annually

LUST ORANGE: List of Underground Storage Tank Cleanups Orange County Underground Storage Tank Cleanups (LUST).

Date of Government Version: 07/02/2020 Date Data Arrived at EDR: 08/05/2020 Date Made Active in Reports: 10/23/2020

Number of Days to Update: 79

Source: Health Care Agency Telephone: 714-834-3446 Last EDR Contact: 11/02/2020

Next Scheduled EDR Contact: 02/15/2021 Data Release Frequency: Quarterly

UST ORANGE: List of Underground Storage Tank Facilities
Orange County Underground Storage Tank Facilities (UST).

Date of Government Version: 07/01/2020 Date Data Arrived at EDR: 08/03/2020 Date Made Active in Reports: 10/19/2020

Number of Days to Update: 77

Source: Health Care Agency Telephone: 714-834-3446 Last EDR Contact: 11/03/2020

Next Scheduled EDR Contact: 02/15/2021 Data Release Frequency: Quarterly

## PLACER COUNTY:

MS PLACER: Master List of Facilities

List includes aboveground tanks, underground tanks and cleanup sites.

Date of Government Version: 11/24/2020 Date Data Arrived at EDR: 11/24/2020 Date Made Active in Reports: 11/25/2020

Number of Days to Update: 1

Source: Placer County Health and Human Services

Telephone: 530-745-2363 Last EDR Contact: 11/23/2020

Next Scheduled EDR Contact: 03/15/2021 Data Release Frequency: Semi-Annually

## PLUMAS COUNTY:

CUPA PLUMAS: CUPA Facility List

Plumas County CUPA Program facilities.

Date of Government Version: 03/31/2019 Date Data Arrived at EDR: 04/23/2019 Date Made Active in Reports: 06/26/2019

Number of Days to Update: 64

Source: Plumas County Environmental Health

Telephone: 530-283-6355 Last EDR Contact: 10/13/2020

Next Scheduled EDR Contact: 02/01/2021

Data Release Frequency: Varies

### RIVERSIDE COUNTY:

LUST RIVERSIDE: Listing of Underground Tank Cleanup Sites

Riverside County Underground Storage Tank Cleanup Sites (LUST).

Date of Government Version: 10/06/2020 Date Data Arrived at EDR: 10/07/2020 Date Made Active in Reports: 11/03/2020

Number of Days to Update: 27

Source: Department of Environmental Health

Telephone: 951-358-5055 Last EDR Contact: 12/09/2020

Next Scheduled EDR Contact: 03/29/2021 Data Release Frequency: Quarterly

UST RIVERSIDE: Underground Storage Tank Tank List

Underground storage tank sites located in Riverside county.

Date of Government Version: 10/06/2020 Date Data Arrived at EDR: 10/07/2020 Date Made Active in Reports: 11/03/2020

Number of Days to Update: 27

Source: Department of Environmental Health

Telephone: 951-358-5055 Last EDR Contact: 12/09/2020

Next Scheduled EDR Contact: 03/29/2021 Data Release Frequency: Quarterly

#### SACRAMENTO COUNTY:

CS SACRAMENTO: Toxic Site Clean-Up List

List of sites where unauthorized releases of potentially hazardous materials have occurred.

Date of Government Version: 02/18/2020 Date Data Arrived at EDR: 03/31/2020 Date Made Active in Reports: 06/15/2020

Number of Days to Update: 76

Source: Sacramento County Environmental Management

Telephone: 916-875-8406 Last EDR Contact: 10/02/2020

Next Scheduled EDR Contact: 01/11/2021 Data Release Frequency: Quarterly

ML SACRAMENTO: Master Hazardous Materials Facility List

Any business that has hazardous materials on site - hazardous material storage sites, underground storage tanks,

waste generators.

Date of Government Version: 02/24/2020 Date Data Arrived at EDR: 03/31/2020 Date Made Active in Reports: 06/17/2020

Number of Days to Update: 78

Source: Sacramento County Environmental Management

Telephone: 916-875-8406 Last EDR Contact: 10/02/2020

Next Scheduled EDR Contact: 01/11/2021 Data Release Frequency: Quarterly

#### SAN BENITO COUNTY:

CUPA SAN BENITO: CUPA Facility List

Cupa facility list

Date of Government Version: 08/04/2020 Date Data Arrived at EDR: 08/05/2020

Number of Days to Update: 78

Date Made Active in Reports: 10/22/2020

Last EDR Contact: 10/28/2020

Next Scheduled EDR Contact: 02/15/2021 Data Release Frequency: Varies

Source: San Benito County Environmental Health

### SAN BERNARDINO COUNTY:

PERMITS SAN BERNARDINO: Hazardous Material Permits

This listing includes underground storage tanks, medical waste handlers/generators, hazardous materials handlers, hazardous waste generators, and waste oil generators/handlers.

Telephone: N/A

Date of Government Version: 08/04/2020 Date Data Arrived at EDR: 08/05/2020 Date Made Active in Reports: 10/26/2020

Number of Days to Update: 82

Source: San Bernardino County Fire Department Hazardous Materials Division

Telephone: 909-387-3041 Last EDR Contact: 10/28/2020

Next Scheduled EDR Contact: 02/15/2021 Data Release Frequency: Quarterly

SAN DIEGO COUNTY:

#### HMMD SAN DIEGO: Hazardous Materials Management Division Database

The database includes: HE58 - This report contains the business name, site address, business phone number, establishment 'H' permit number, type of permit, and the business status. HE17 - In addition to providing the same information provided in the HE58 listing, HE17 provides inspection dates, violations received by the establishment, hazardous waste generated, the quantity, method of storage, treatment/disposal of waste and the hauler, and information on underground storage tanks. Unauthorized Release List - Includes a summary of environmental contamination cases in San Diego County (underground tank cases, non-tank cases, groundwater contamination, and soil contamination are included.)

Date of Government Version: 08/31/2020 Date Data Arrived at EDR: 08/31/2020 Date Made Active in Reports: 11/23/2020

Number of Days to Update: 84

Source: Hazardous Materials Management Division

Telephone: 619-338-2268 Last EDR Contact: 12/01/2020

Next Scheduled EDR Contact: 03/15/2021 Data Release Frequency: Quarterly

LF SAN DIEGO: Solid Waste Facilities
San Diego County Solid Waste Facilities.

Date of Government Version: 04/18/2018 Date Data Arrived at EDR: 04/24/2018 Date Made Active in Reports: 06/19/2018

Number of Days to Update: 56

Source: Department of Health Services

Telephone: 619-338-2209 Last EDR Contact: 11/16/2020

Next Scheduled EDR Contact: 02/01/2021 Data Release Frequency: Varies

SAN DIEGO CO LOP: Local Oversight Program Listing

A listing of all LOP release sites that are or were under the County of San Diego's jurisdiction. Included are closed or transferred cases, open cases, and cases that did not have a case type indicated. The cases without a case type are mostly complaints; however, some of them could be LOP cases.

Date of Government Version: 07/14/2020 Date Data Arrived at EDR: 07/16/2020 Date Made Active in Reports: 09/29/2020

Number of Days to Update: 75

Source: Department of Environmental Health

Telephone: 858-505-6874 Last EDR Contact: 10/13/2020

Next Scheduled EDR Contact: 02/01/2021 Data Release Frequency: Varies

SAN DIEGO CO SAM: Environmental Case Listing

The listing contains all underground tank release cases and projects pertaining to properties contaminated with hazardous substances that are actively under review by the Site Assessment and Mitigation Program.

Date of Government Version: 03/23/2010 Date Data Arrived at EDR: 06/15/2010 Date Made Active in Reports: 07/09/2010

Number of Days to Update: 24

Source: San Diego County Department of Environmental Health

Telephone: 619-338-2371 Last EDR Contact: 11/23/2020

Next Scheduled EDR Contact: 03/15/2021 Data Release Frequency: No Update Planned

SAN FRANCISCO COUNTY:

CUPA SAN FRANCISCO CO: CUPA Facility Listing

Cupa facilities

Date of Government Version: 08/03/2020 Date Data Arrived at EDR: 08/05/2020 Date Made Active in Reports: 10/22/2020

Number of Days to Update: 78

Source: San Francisco County Department of Environmental Health

Telephone: 415-252-3896 Last EDR Contact: 10/28/2020

Next Scheduled EDR Contact: 02/15/2021

Data Release Frequency: Varies

LUST SAN FRANCISCO: Local Oversite Facilities

A listing of leaking underground storage tank sites located in San Francisco county.

Date of Government Version: 09/19/2008 Date Data Arrived at EDR: 09/19/2008 Date Made Active in Reports: 09/29/2008

Number of Days to Update: 10

Source: Department Of Public Health San Francisco County

Telephone: 415-252-3920 Last EDR Contact: 10/28/2020

Next Scheduled EDR Contact: 02/15/2021 Data Release Frequency: No Update Planned

UST SAN FRANCISCO: Underground Storage Tank Information Underground storage tank sites located in San Francisco county.

Date of Government Version: 08/03/2020 Date Data Arrived at EDR: 08/05/2020 Date Made Active in Reports: 10/26/2020

Number of Days to Update: 82

Source: Department of Public Health Telephone: 415-252-3920

Last EDR Contact: 10/28/2020

Next Scheduled EDR Contact: 02/15/2021 Data Release Frequency: Quarterly

#### SAN JOAQUIN COUNTY:

UST SAN JOAQUIN: San Joaquin Co. UST

A listing of underground storage tank locations in San Joaquin county.

Date of Government Version: 06/22/2018 Date Data Arrived at EDR: 06/26/2018 Date Made Active in Reports: 07/11/2018

Number of Days to Update: 15

Source: Environmental Health Department

Telephone: N/A

Last EDR Contact: 12/09/2020

Next Scheduled EDR Contact: 03/29/2021 Data Release Frequency: Semi-Annually

#### SAN LUIS OBISPO COUNTY:

CUPA SAN LUIS OBISPO: CUPA Facility List Cupa Facility List.

> Date of Government Version: 07/27/2020 Date Data Arrived at EDR: 08/12/2020 Date Made Active in Reports: 10/26/2020

Number of Days to Update: 75

Source: San Luis Obispo County Public Health Department

Telephone: 805-781-5596 Last EDR Contact: 11/11/2020

Next Scheduled EDR Contact: 03/01/2021

Data Release Frequency: Varies

## SAN MATEO COUNTY:

BI SAN MATEO: Business Inventory

List includes Hazardous Materials Business Plan, hazardous waste generators, and underground storage tanks.

Date of Government Version: 02/20/2020 Date Data Arrived at EDR: 02/20/2020 Date Made Active in Reports: 04/24/2020

Number of Days to Update: 64

Source: San Mateo County Environmental Health Services Division

Telephone: 650-363-1921 Last EDR Contact: 12/11/2020

Next Scheduled EDR Contact: 03/22/2021 Data Release Frequency: Annually

LUST SAN MATEO: Fuel Leak List

A listing of leaking underground storage tank sites located in San Mateo county.

Date of Government Version: 03/29/2019 Date Data Arrived at EDR: 03/29/2019 Date Made Active in Reports: 05/29/2019

Number of Days to Update: 61

Source: San Mateo County Environmental Health Services Division

Telephone: 650-363-1921 Last EDR Contact: 12/01/2020

Next Scheduled EDR Contact: 03/22/2021 Data Release Frequency: Semi-Annually

#### SANTA BARBARA COUNTY:

CUPA SANTA BARBARA: CUPA Facility Listing

CUPA Program Listing from the Environmental Health Services division.

Date of Government Version: 09/08/2011 Date Data Arrived at EDR: 09/09/2011 Date Made Active in Reports: 10/07/2011

Number of Days to Update: 28

Source: Santa Barbara County Public Health Department

Telephone: 805-686-8167 Last EDR Contact: 11/11/2020

Next Scheduled EDR Contact: 03/01/2021 Data Release Frequency: No Update Planned

SANTA CLARA COUNTY:

CUPA SANTA CLARA: Cupa Facility List

Cupa facility list

Date of Government Version: 08/20/2020 Date Data Arrived at EDR: 08/20/2020 Date Made Active in Reports: 11/09/2020

Number of Days to Update: 81

Source: Department of Environmental Health

Telephone: 408-918-1973 Last EDR Contact: 11/11/2020

Next Scheduled EDR Contact: 03/01/2021

Data Release Frequency: Varies

HIST LUST SANTA CLARA: HIST LUST - Fuel Leak Site Activity Report

A listing of open and closed leaking underground storage tanks. This listing is no longer updated by the county.

Leaking underground storage tanks are now handled by the Department of Environmental Health.

Date of Government Version: 03/29/2005 Date Data Arrived at EDR: 03/30/2005 Date Made Active in Reports: 04/21/2005

Number of Days to Update: 22

Source: Santa Clara Valley Water District

Telephone: 408-265-2600 Last EDR Contact: 03/23/2009

Next Scheduled EDR Contact: 06/22/2009 Data Release Frequency: No Update Planned

LUST SANTA CLARA: LOP Listing

A listing of leaking underground storage tanks located in Santa Clara county.

Date of Government Version: 03/03/2014 Date Data Arrived at EDR: 03/05/2014 Date Made Active in Reports: 03/18/2014

Number of Days to Update: 13

Source: Department of Environmental Health

Telephone: 408-918-3417 Last EDR Contact: 11/16/2020

Next Scheduled EDR Contact: 03/08/2021 Data Release Frequency: No Update Planned

SAN JOSE HAZMAT: Hazardous Material Facilities

Hazardous material facilities, including underground storage tank sites.

Date of Government Version: 07/30/2020 Date Data Arrived at EDR: 07/31/2020 Date Made Active in Reports: 10/16/2020

Number of Days to Update: 77

Source: City of San Jose Fire Department

Telephone: 408-535-7694 Last EDR Contact: 10/28/2020

Next Scheduled EDR Contact: 02/15/2021 Data Release Frequency: Annually

SANTA CRUZ COUNTY:

CUPA SANTA CRUZ: CUPA Facility List

CUPA facility listing.

Date of Government Version: 01/21/2017 Date Data Arrived at EDR: 02/22/2017 Date Made Active in Reports: 05/23/2017

Number of Days to Update: 90

Source: Santa Cruz County Environmental Health

Telephone: 831-464-2761 Last EDR Contact: 11/11/2020

Next Scheduled EDR Contact: 03/01/2021 Data Release Frequency: Varies

SHASTA COUNTY:

CUPA SHASTA: CUPA Facility List

Cupa Facility List.

Date of Government Version: 06/15/2017 Date Data Arrived at EDR: 06/19/2017 Date Made Active in Reports: 08/09/2017

Number of Days to Update: 51

Source: Shasta County Department of Resource Management

Telephone: 530-225-5789 Last EDR Contact: 11/11/2020

Next Scheduled EDR Contact: 03/01/2021 Data Release Frequency: Varies

#### SOLANO COUNTY:

LUST SOLANO: Leaking Underground Storage Tanks

A listing of leaking underground storage tank sites located in Solano county.

Date of Government Version: 06/04/2019 Date Data Arrived at EDR: 06/06/2019 Date Made Active in Reports: 08/13/2019

Number of Days to Update: 68

Source: Solano County Department of Environmental Management

Telephone: 707-784-6770 Last EDR Contact: 06/03/2019

Next Scheduled EDR Contact: 03/15/2021 Data Release Frequency: Quarterly

UST SOLANO: Underground Storage Tanks

Underground storage tank sites located in Solano county.

Date of Government Version: 08/25/2020 Date Data Arrived at EDR: 08/26/2020 Date Made Active in Reports: 09/16/2020

Number of Days to Update: 21

Source: Solano County Department of Environmental Management

Telephone: 707-784-6770 Last EDR Contact: 12/03/2020

Next Scheduled EDR Contact: 03/15/2021 Data Release Frequency: Quarterly

### SONOMA COUNTY:

CUPA SONOMA: Cupa Facility List

Cupa Facility list

Date of Government Version: 07/07/2020 Date Data Arrived at EDR: 07/08/2020 Date Made Active in Reports: 09/25/2020

Number of Days to Update: 79

Source: County of Sonoma Fire & Emergency Services Department

Telephone: 707-565-1174 Last EDR Contact: 12/15/2020

Next Scheduled EDR Contact: 04/05/2021 Data Release Frequency: Varies

LUST SONOMA: Leaking Underground Storage Tank Sites

A listing of leaking underground storage tank sites located in Sonoma county.

Date of Government Version: 09/18/2020 Date Data Arrived at EDR: 09/22/2020 Date Made Active in Reports: 12/14/2020

Number of Days to Update: 83

Source: Department of Health Services

Telephone: 707-565-6565 Last EDR Contact: 12/15/2020

Next Scheduled EDR Contact: 04/05/2021 Data Release Frequency: Quarterly

### STANISLAUS COUNTY:

CUPA STANISLAUS: CUPA Facility List

Cupa facility list

Date of Government Version: 02/04/2020 Date Data Arrived at EDR: 02/05/2020 Date Made Active in Reports: 04/15/2020

Number of Days to Update: 70

Source: Stanislaus County Department of Ennvironmental Protection

Telephone: 209-525-6751 Last EDR Contact: 10/02/2020

Next Scheduled EDR Contact: 01/25/2021 Data Release Frequency: Varies

SUTTER COUNTY:

UST SUTTER: Underground Storage Tanks

Underground storage tank sites located in Sutter county.

Date of Government Version: 08/25/2020 Date Data Arrived at EDR: 08/26/2020 Date Made Active in Reports: 11/17/2020

Number of Days to Update: 83

Source: Sutter County Environmental Health Services

Telephone: 530-822-7500 Last EDR Contact: 11/23/2020

Next Scheduled EDR Contact: 03/15/2021 Data Release Frequency: Semi-Annually

TEHAMA COUNTY:

CUPA TEHAMA: CUPA Facility List

Cupa facilities

Date of Government Version: 08/11/2020 Date Data Arrived at EDR: 08/12/2020 Date Made Active in Reports: 10/26/2020

Number of Days to Update: 75

Source: Tehama County Department of Environmental Health

Telephone: 530-527-8020 Last EDR Contact: 11/11/2020

Next Scheduled EDR Contact: 02/15/2021

Data Release Frequency: Varies

TRINITY COUNTY:

CUPA TRINITY: CUPA Facility List

Cupa facility list

Date of Government Version: 07/14/2020 Date Data Arrived at EDR: 07/16/2020 Date Made Active in Reports: 09/29/2020

Number of Days to Update: 75

Source: Department of Toxic Substances Control

Telephone: 760-352-0381 Last EDR Contact: 10/13/2020

Next Scheduled EDR Contact: 02/01/2021

Data Release Frequency: Varies

TULARE COUNTY:

CUPA TULARE: CUPA Facility List Cupa program facilities

> Date of Government Version: 08/06/2020 Date Data Arrived at EDR: 08/06/2020 Date Made Active in Reports: 10/26/2020

Number of Days to Update: 81

Source: Tulare County Environmental Health Services Division

Telephone: 559-624-7400 Last EDR Contact: 10/28/2020

Next Scheduled EDR Contact: 02/15/2021

Data Release Frequency: Varies

TUOLUMNE COUNTY:

CUPA TUOLUMNE: CUPA Facility List

Cupa facility list

Date of Government Version: 04/23/2018 Date Data Arrived at EDR: 04/25/2018 Date Made Active in Reports: 06/25/2018

Number of Days to Update: 61

Source: Divison of Environmental Health

Telephone: 209-533-5633 Last EDR Contact: 10/13/2020

Next Scheduled EDR Contact: 02/01/2021 Data Release Frequency: Varies

**VENTURA COUNTY:** 

BWT VENTURA: Business Plan, Hazardous Waste Producers, and Operating Underground Tanks

The BWT list indicates by site address whether the Environmental Health Division has Business Plan (B), Waste

Producer (W), and/or Underground Tank (T) information.

Date of Government Version: 07/10/2020 Date Data Arrived at EDR: 07/22/2020 Date Made Active in Reports: 10/08/2020

Number of Days to Update: 78

Source: Ventura County Environmental Health Division

Telephone: 805-654-2813 Last EDR Contact: 10/19/2020

Next Scheduled EDR Contact: 02/01/2021 Data Release Frequency: Quarterly

LF VENTURA: Inventory of Illegal Abandoned and Inactive Sites

Ventura County Inventory of Closed, Illegal Abandoned, and Inactive Sites.

Date of Government Version: 12/01/2011 Date Data Arrived at EDR: 12/01/2011 Date Made Active in Reports: 01/19/2012

Number of Days to Update: 49

Source: Environmental Health Division

Telephone: 805-654-2813 Last EDR Contact: 09/23/2020

Next Scheduled EDR Contact: 01/11/2021 Data Release Frequency: No Update Planned

LUST VENTURA: Listing of Underground Tank Cleanup Sites

Ventura County Underground Storage Tank Cleanup Sites (LUST).

Date of Government Version: 05/29/2008 Date Data Arrived at EDR: 06/24/2008 Date Made Active in Reports: 07/31/2008

Number of Days to Update: 37

Source: Environmental Health Division

Telephone: 805-654-2813 Last EDR Contact: 11/05/2020

Next Scheduled EDR Contact: 02/22/2021 Data Release Frequency: No Update Planned

MED WASTE VENTURA: Medical Waste Program List

To protect public health and safety and the environment from potential exposure to disease causing agents, the Environmental Health Division Medical Waste Program regulates the generation, handling, storage, treatment and disposal of medical waste throughout the County.

Date of Government Version: 07/10/2020 Date Data Arrived at EDR: 07/22/2020 Date Made Active in Reports: 10/07/2020

Number of Days to Update: 77

Source: Ventura County Resource Management Agency

Telephone: 805-654-2813 Last EDR Contact: 10/19/2020

Next Scheduled EDR Contact: 02/01/2021 Data Release Frequency: Quarterly

UST VENTURA: Underground Tank Closed Sites List

Ventura County Operating Underground Storage Tank Sites (UST)/Underground Tank Closed Sites List.

Date of Government Version: 08/26/2020 Date Data Arrived at EDR: 09/08/2020 Date Made Active in Reports: 12/01/2020

Number of Days to Update: 84

Source: Environmental Health Division Telephone: 805-654-2813

Last EDR Contact: 12/08/2020

Next Scheduled EDR Contact: 03/22/2021 Data Release Frequency: Quarterly

YOLO COUNTY:

UST YOLO: Underground Storage Tank Comprehensive Facility Report Underground storage tank sites located in Yolo county.

Date of Government Version: 06/23/2020 Date Data Arrived at EDR: 06/29/2020 Date Made Active in Reports: 09/15/2020

Number of Days to Update: 78

Source: Yolo County Department of Health

Telephone: 530-666-8646 Last EDR Contact: 10/07/2020

Next Scheduled EDR Contact: 01/11/2021 Data Release Frequency: Annually

YUBA COUNTY:

CUPA YUBA: CUPA Facility List

CUPA facility listing for Yuba County.

Date of Government Version: 08/06/2020 Date Data Arrived at EDR: 08/07/2020 Date Made Active in Reports: 10/26/2020

Number of Days to Update: 80

Source: Yuba County Environmental Health Department

Telephone: 530-749-7523 Last EDR Contact: 11/03/2020

Next Scheduled EDR Contact: 02/08/2021

Data Release Frequency: Varies

#### OTHER DATABASE(S)

Depending on the geographic area covered by this report, the data provided in these specialty databases may or may not be complete. For example, the existence of wetlands information data in a specific report does not mean that all wetlands in the area covered by the report are included. Moreover, the absence of any reported wetlands information does not necessarily mean that wetlands do not exist in the area covered by the report.

CT MANIFEST: Hazardous Waste Manifest Data

Facility and manifest data. Manifest is a document that lists and tracks hazardous waste from the generator through transporters to a tsd facility.

Date of Government Version: 08/10/2020 Date Data Arrived at EDR: 10/20/2020 Date Made Active in Reports: 11/02/2020

Number of Days to Update: 13

Source: Department of Energy & Environmental Protection

Telephone: 860-424-3375 Last EDR Contact: 11/09/2020

Next Scheduled EDR Contact: 02/22/2021 Data Release Frequency: No Update Planned

NJ MANIFEST: Manifest Information

Hazardous waste manifest information.

Date of Government Version: 12/31/2018 Date Data Arrived at EDR: 04/10/2019 Date Made Active in Reports: 05/16/2019

Number of Days to Update: 36

Source: Department of Environmental Protection

Telephone: N/A

Last EDR Contact: 10/09/2020

Next Scheduled EDR Contact: 01/18/2021 Data Release Frequency: Annually

NY MANIFEST: Facility and Manifest Data

Manifest is a document that lists and tracks hazardous waste from the generator through transporters to a TSD facility.

Date of Government Version: 01/01/2019 Date Data Arrived at EDR: 04/29/2020 Date Made Active in Reports: 07/10/2020

Number of Days to Update: 72

Source: Department of Environmental Conservation

Telephone: 518-402-8651 Last EDR Contact: 10/30/2020

Next Scheduled EDR Contact: 02/08/2021 Data Release Frequency: Quarterly

PA MANIFEST: Manifest Information

Hazardous waste manifest information.

Date of Government Version: 06/30/2018 Date Data Arrived at EDR: 07/19/2019 Date Made Active in Reports: 09/10/2019

Number of Days to Update: 53

Source: Department of Environmental Protection

Telephone: 717-783-8990 Last EDR Contact: 10/07/2020

Next Scheduled EDR Contact: 01/25/2021 Data Release Frequency: Annually

RI MANIFEST: Manifest information

Hazardous waste manifest information

Date of Government Version: 12/31/2018 Date Data Arrived at EDR: 10/02/2019 Date Made Active in Reports: 12/10/2019

Number of Days to Update: 69

Source: Department of Environmental Management

Telephone: 401-222-2797 Last EDR Contact: 11/11/2020

Next Scheduled EDR Contact: 03/01/2021 Data Release Frequency: Annually

WI MANIFEST: Manifest Information

Hazardous waste manifest information.

Date of Government Version: 05/31/2018 Date Data Arrived at EDR: 06/19/2019 Date Made Active in Reports: 09/03/2019

Number of Days to Update: 76

Source: Department of Natural Resources

Telephone: N/A

Last EDR Contact: 12/03/2020

Next Scheduled EDR Contact: 03/22/2021 Data Release Frequency: Annually

#### Oil/Gas Pipelines

Source: Endeavor Business Media

Petroleum Bundle (Crude Oil, Refined Products, Petrochemicals, Gas Liquids (LPG/NGL), and Specialty Gases (Miscellaneous)) N = Natural Gas Bundle (Natural Gas, Gas Liquids (LPG/NGL), and Specialty Gases (Miscellaneous)). This map includes information copyrighted by Endeavor Business Media. This information is provided on a best effort basis and Endeavor Business Media does not guarantee its accuracy nor warrant its fitness for any particular purpose. Such information has been reprinted with the permission of Endeavor Business Media.

#### Electric Power Transmission Line Data

Source: Endeavor Business Media

This map includes information copyrighted by Endeavor Business Media. This information is provided on a best effort basis and Endeavor Business Media does not guarantee its accuracy nor warrant its fitness for any particular purpose. Such information has been reprinted with the permission of Endeavor Business Media.

Sensitive Receptors: There are individuals deemed sensitive receptors due to their fragile immune systems and special sensitivity to environmental discharges. These sensitive receptors typically include the elderly, the sick, and children. While the location of all sensitive receptors cannot be determined, EDR indicates those buildings and facilities - schools, daycares, hospitals, medical centers, and nursing homes - where individuals who are sensitive receptors are likely to be located.

#### AHA Hospitals:

Source: American Hospital Association, Inc.

Telephone: 312-280-5991

The database includes a listing of hospitals based on the American Hospital Association's annual survey of hospitals.

Medical Centers: Provider of Services Listing

Source: Centers for Medicare & Medicaid Services

Telephone: 410-786-3000

A listing of hospitals with Medicare provider number, produced by Centers of Medicare & Medicaid Services,

a federal agency within the U.S. Department of Health and Human Services.

### Nursing Homes

Source: National Institutes of Health

Telephone: 301-594-6248

Information on Medicare and Medicaid certified nursing homes in the United States.

#### **Public Schools**

Source: National Center for Education Statistics

Telephone: 202-502-7300

The National Center for Education Statistics' primary database on elementary

and secondary public education in the United States. It is a comprehensive, annual, national statistical database of all public elementary and secondary schools and school districts, which contains data that are comparable across all states.

Private Schools

Source: National Center for Education Statistics

Telephone: 202-502-7300

The National Center for Education Statistics' primary database on private school locations in the United States.

Daycare Centers: Licensed Facilities Source: Department of Social Services

Telephone: 916-657-4041

Flood Zone Data: This data was obtained from the Federal Emergency Management Agency (FEMA). It depicts 100-year and 500-year flood zones as defined by FEMA. It includes the National Flood Hazard Layer (NFHL) which incorporates Flood Insurance Rate Map (FIRM) data and Q3 data from FEMA in areas not covered by NFHL.

Source: FEMA

Telephone: 877-336-2627

Date of Government Version: 2003, 2015

NWI: National Wetlands Inventory. This data, available in select counties across the country, was obtained by EDR in 2002, 2005 and 2010 from the U.S. Fish and Wildlife Service.

State Wetlands Data: Wetland Inventory
Source: Department of Fish and Wildlife

Telephone: 916-445-0411

Current USGS 7.5 Minute Topographic Map Source: U.S. Geological Survey

## STREET AND ADDRESS INFORMATION

© 2015 TomTom North America, Inc. All rights reserved. This material is proprietary and the subject of copyright protection and other intellectual property rights owned by or licensed to Tele Atlas North America, Inc. The use of this material is subject to the terms of a license agreement. You will be held liable for any unauthorized copying or disclosure of this material.

# **GEOCHECK®-PHYSICAL SETTING SOURCE ADDENDUM**

#### **TARGET PROPERTY ADDRESS**

APN 479-140-022 CORTTONWOOD AVENUE/PERRIS BOULEVARD MORENO VALLEY, CA 92553

### **TARGET PROPERTY COORDINATES**

Latitude (North): 33.925507 - 33° 55' 31.83" Longitude (West): 117.223156 - 117° 13' 23.36"

Universal Tranverse Mercator: Zone 11 UTM X (Meters): 479373.6 UTM Y (Meters): 3753724.5

Elevation: 1590 ft. above sea level

### **USGS TOPOGRAPHIC MAP**

Target Property Map: 5641326 SUNNYMEAD, CA

Version Date: 2012

EDR's GeoCheck Physical Setting Source Addendum is provided to assist the environmental professional in forming an opinion about the impact of potential contaminant migration.

Assessment of the impact of contaminant migration generally has two principle investigative components:

- 1. Groundwater flow direction, and
- 2. Groundwater flow velocity.

Groundwater flow direction may be impacted by surface topography, hydrology, hydrogeology, characteristics of the soil, and nearby wells. Groundwater flow velocity is generally impacted by the nature of the geologic strata.

## **GROUNDWATER FLOW DIRECTION INFORMATION**

Groundwater flow direction for a particular site is best determined by a qualified environmental professional using site-specific well data. If such data is not reasonably ascertainable, it may be necessary to rely on other sources of information, such as surface topographic information, hydrologic information, hydrogeologic data collected on nearby properties, and regional groundwater flow information (from deep aquifers).

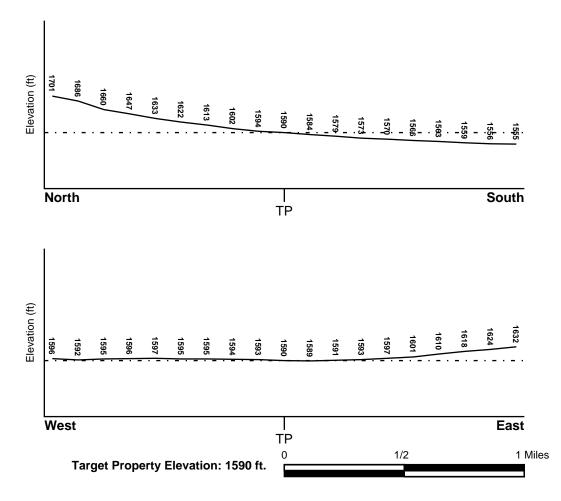
### **TOPOGRAPHIC INFORMATION**

Surface topography may be indicative of the direction of surficial groundwater flow. This information can be used to assist the environmental professional in forming an opinion about the impact of nearby contaminated properties or, should contamination exist on the target property, what downgradient sites might be impacted.

#### TARGET PROPERTY TOPOGRAPHY

General Topographic Gradient: General South

#### **SURROUNDING TOPOGRAPHY: ELEVATION PROFILES**



Source: Topography has been determined from the USGS 7.5' Digital Elevation Model and should be evaluated on a relative (not an absolute) basis. Relative elevation information between sites of close proximity should be field verified.

### HYDROLOGIC INFORMATION

Surface water can act as a hydrologic barrier to groundwater flow. Such hydrologic information can be used to assist the environmental professional in forming an opinion about the impact of nearby contaminated properties or, should contamination exist on the target property, what downgradient sites might be impacted.

Refer to the Physical Setting Source Map following this summary for hydrologic information (major waterways and bodies of water).

#### **FEMA FLOOD ZONE**

Flood Plain Panel at Target Property FEMA Source Type

06065C0761G FEMA FIRM Flood data

Additional Panels in search area: FEMA Source Type

06065C0755GFEMA FIRM Flood data06065C0753GFEMA FIRM Flood data06065C0765GFEMA FIRM Flood data

**NATIONAL WETLAND INVENTORY** 

NWI Electronic
NWI Quad at Target Property
Data Coverage

NOT AVAILABLE

YES - refer to the Overview Map and Detail Map

## HYDROGEOLOGIC INFORMATION

Hydrogeologic information obtained by installation of wells on a specific site can often be an indicator of groundwater flow direction in the immediate area. Such hydrogeologic information can be used to assist the environmental professional in forming an opinion about the impact of nearby contaminated properties or, should contamination exist on the target property, what downgradient sites might be impacted.

# Site-Specific Hydrogeological Data\*:

Search Radius: 1.25 miles Status: Not found

## **AQUIFLOW**®

Search Radius: 1.000 Mile.

EDR has developed the AQUIFLOW Information System to provide data on the general direction of groundwater flow at specific points. EDR has reviewed reports submitted by environmental professionals to regulatory authorities at select sites and has extracted the date of the report, groundwater flow direction as determined hydrogeologically, and the depth to water table.

	LOCATION	GENERAL DIRECTION
MAP ID	FROM TP	GROUNDWATER FLOW
B19	1/2 - 1 Mile SSW	Not Reported
B20	1/2 - 1 Mile SSW	Not Reported
1G	1/2 - 1 Mile SSW	Not Reported
2G	1/2 - 1 Mile SSW	Not Reported

For additional site information, refer to Physical Setting Source Map Findings.

## **GROUNDWATER FLOW VELOCITY INFORMATION**

Groundwater flow velocity information for a particular site is best determined by a qualified environmental professional using site specific geologic and soil strata data. If such data are not reasonably ascertainable, it may be necessary to rely on other sources of information, including geologic age identification, rock stratigraphic unit and soil characteristics data collected on nearby properties and regional soil information. In general, contaminant plumes move more quickly through sandy-gravelly types of soils than silty-clayey types of soils.

## GEOLOGIC INFORMATION IN GENERAL AREA OF TARGET PROPERTY

Geologic information can be used by the environmental professional in forming an opinion about the relative speed at which contaminant migration may be occurring.

#### **ROCK STRATIGRAPHIC UNIT**

#### **GEOLOGIC AGE IDENTIFICATION**

Era: Mesozoic Category: Plutonic and Intrusive Rocks

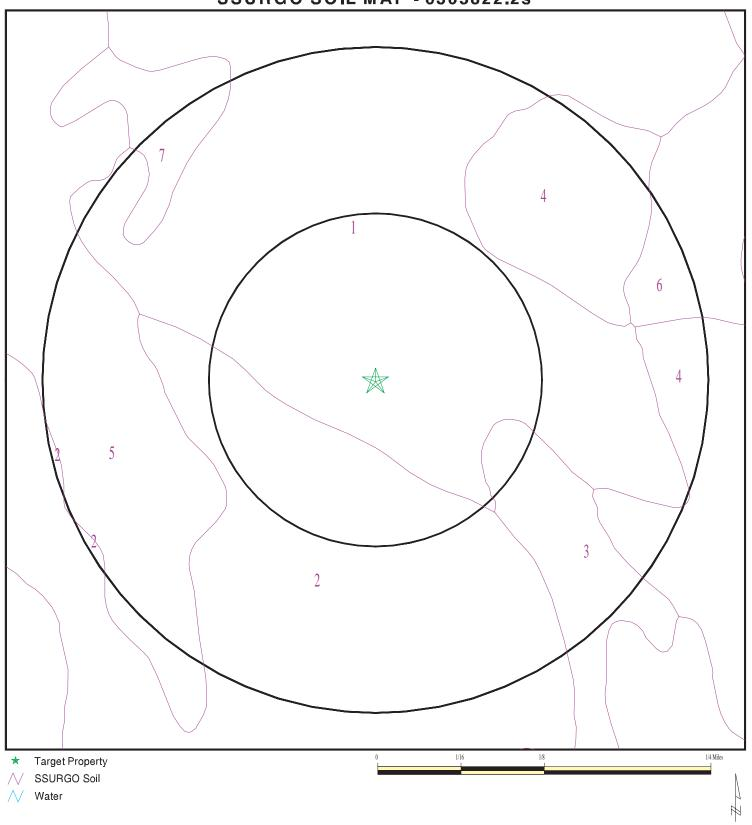
System: Cretaceous

Series: Cretaceous granitic rocks

Code: Kg (decoded above as Era, System & Series)

Geologic Age and Rock Stratigraphic Unit Source: P.G. Schruben, R.E. Arndt and W.J. Bawiec, Geology of the Conterminous U.S. at 1:2,500,000 Scale - a digital representation of the 1974 P.B. King and H.M. Beikman Map, USGS Digital Data Series DDS - 11 (1994).

# SSURGO SOIL MAP - 6305822.2s



SITE NAME: APN 479-140-022 ADDRESS: Corttonwood Aven

Corttonwood Avenue/Perris Boulevard

Moreno Valley CA 92553 33.925507 / 117.223156 LAT/LONG:

CLIENT: Geotek
CONTACT: Anna M. Scott
INQUIRY#: 6305822.2s

DATE: December 17, 2020 2:46 pm

## DOMINANT SOIL COMPOSITION IN GENERAL AREA OF TARGET PROPERTY

The U.S. Department of Agriculture's (USDA) Soil Conservation Service (SCS) leads the National Cooperative Soil Survey (NCSS) and is responsible for collecting, storing, maintaining and distributing soil survey information for privately owned lands in the United States. A soil map in a soil survey is a representation of soil patterns in a landscape. The following information is based on Soil Conservation Service SSURGO data.

Soil Map ID: 1

Soil Component Name: RAMONA

Soil Surface Texture: sandy loam

Hydrologic Group: Class B - Moderate infiltration rates. Deep and moderately deep,

moderately well and well drained soils with moderately coarse

textures.

Soil Drainage Class: Well drained

Hydric Status: Not hydric

Corrosion Potential - Uncoated Steel: Moderate

Depth to Bedrock Min: > 0 inches

			Soil Layer	r Information			
	Воц	ındary		Classit	fication	Saturated hydraulic	
Layer	Upper	Lower	Soil Texture Class	AASHTO Group	Unified Soil	conductivity micro m/sec	Soil Reaction (pH)
1	0 inches	14 inches	sandy loam	Granular materials (35 pct. or less passing No. 200), Silty, or Clayey Gravel and Sand.	COARSE-GRAINED SOILS, Sands, Sands with fines, Clayey sand. COARSE-GRAINED SOILS, Sands, Sands with fines, Silty Sand.	Max: 4 Min: 1.4	Max: 8.4 Min: 6.6
2	14 inches	22 inches	fine sandy loam	Granular materials (35 pct. or less passing No. 200), Silty, or Clayey Gravel and Sand.	COARSE-GRAINED SOILS, Sands, Sands with fines, Clayey sand. COARSE-GRAINED SOILS, Sands, Sands with fines, Silty Sand.	Max: 4 Min: 1.4	Max: 8.4 Min: 6.6
3	22 inches	68 inches	sandy clay loam	Granular materials (35 pct. or less passing No. 200), Silty, or Clayey Gravel and Sand.	COARSE-GRAINED SOILS, Sands, Sands with fines, Clayey sand. COARSE-GRAINED SOILS, Sands, Sands with fines, Silty Sand.	Max: 4 Min: 1.4	Max: 8.4 Min: 6.6

	Soil Layer Information										
	Bou	ndary		Classif	ication	Saturated hydraulic					
Layer	Upper	Lower	Soil Texture Class	AASHTO Group	Unified Soil	conductivity micro m/sec					
4	68 inches	74 inches	gravelly sandy loam	Granular materials (35 pct. or less passing No. 200), Silty, or Clayey Gravel and Sand.	COARSE-GRAINED SOILS, Sands, Sands with fines, Clayey sand. COARSE-GRAINED SOILS, Sands, Sands with fines, Silty Sand.	Max: 4 Min: 1.4	Max: 8.4 Min: 6.6				

Soil Map ID: 2

Soil Component Name: PACHAPPA

Soil Surface Texture: fine sandy loam

Hydrologic Group: Class B - Moderate infiltration rates. Deep and moderately deep,

moderately well and well drained soils with moderately coarse

textures.

Soil Drainage Class: Well drained

Hydric Status: Not hydric

Corrosion Potential - Uncoated Steel: Low

Depth to Bedrock Min: > 0 inches

Depth to Watertable Min: > 0 inches

	Soil Layer Information										
	Bou	ındary		Classi	fication	Saturated hydraulic	Oon Roadion				
Layer	Upper	Lower	Soil Texture Class	AASHTO Group	Unified Soil	conductivity micro m/sec					
1	0 inches	20 inches	fine sandy loam	Silt-Clay Materials (more than 35 pct. passing No. 200), Silty Soils.	COARSE-GRAINED SOILS, Sands, Sands with fines, Silty Sand.	Max: 14 Min: 4	Max: 8.4 Min: 6.6				
2	20 inches	40 inches	loam	Silt-Clay Materials (more than 35 pct. passing No. 200), Silty Soils.	COARSE-GRAINED SOILS, Sands, Sands with fines, Silty Sand.	Max: 14 Min: 4	Max: 8.4 Min: 6.6				

	Soil Layer Information										
	Bou	ndary		Classif	ication	Saturated hydraulic					
Layer	Upper	Lower	Soil Texture Class	AASHTO Group	Unified Soil						
3	40 inches	62 inches	fine sandy loam	Silt-Clay Materials (more than 35 pct. passing No. 200), Silty Soils.	COARSE-GRAINED SOILS, Sands, Sands with fines, Silty Sand.	Max: 14 Min: 4	Max: 8.4 Min: 6.6				

Soil Map ID: 3

Soil Component Name: EXETER

Soil Surface Texture: sandy loam

Hydrologic Group: Class B - Moderate infiltration rates. Deep and moderately deep,

moderately well and well drained soils with moderately coarse

textures.

Soil Drainage Class: Well drained

Hydric Status: Not hydric

Corrosion Potential - Uncoated Steel: High

Depth to Bedrock Min: > 0 inches

Depth to Watertable Min: > 0 inches

	Soil Layer Information										
	Bou	ındary	Soil Texture Class	Classi	fication	Saturated hydraulic					
Layer	Upper	Lower		AASHTO Group	Unified Soil	conductivity micro m/sec					
1	0 inches	16 inches	sandy loam	Silt-Clay Materials (more than 35 pct. passing No. 200), Silty Soils.	FINE-GRAINED SOILS, Silts and Clays (liquid limit less than 50%), silt.	Max: 4 Min: 1.4	Max: 8.4 Min: 7.4				
2	16 inches	37 inches	sandy clay loam	Silt-Clay Materials (more than 35 pct. passing No. 200), Silty Soils.	FINE-GRAINED SOILS, Silts and Clays (liquid limit less than 50%), silt.	Max: 4 Min: 1.4	Max: 8.4 Min: 7.4				

	Soil Layer Information										
	Bou	ındary		Classi	fication	Saturated hydraulic conductivity micro m/sec	Soil Reaction (pH)				
Layer	Upper	Lower	Soil Texture Class	AASHTO Group	Unified Soil						
3	37 inches	50 inches	indurated	Silt-Clay Materials (more than 35 pct. passing No. 200), Silty Soils.	FINE-GRAINED SOILS, Silts and Clays (liquid limit less than 50%), silt.	Max: 4 Min: 1.4	Max: 8.4 Min: 7.4				
4	50 inches	59 inches	stratified sandy loam to silt loam	Silt-Clay Materials (more than 35 pct. passing No. 200), Silty Soils.	FINE-GRAINED SOILS, Silts and Clays (liquid limit less than 50%), silt.	Max: 4 Min: 1.4	Max: 8.4 Min: 7.4				

Soil Map ID: 4

Soil Component Name: GREENFIELD

Soil Surface Texture: sandy loam

Hydrologic Group: Class B - Moderate infiltration rates. Deep and moderately deep,

moderately well and well drained soils with moderately coarse

textures.

Soil Drainage Class: Well drained

Hydric Status: Not hydric

Corrosion Potential - Uncoated Steel: Low

Depth to Bedrock Min: > 0 inches

Depth to Watertable Min: > 0 inches

Soil Layer Information											
	Воц	ındary		Classification		Saturated hydraulic					
Layer	Upper	Lower	Soil Texture Class	AASHTO Group	Unified Soil		Soil Reaction (pH)				
1	0 inches	25 inches	sandy loam	Granular materials (35 pct. or less passing No. 200), Silty, or Clayey Gravel and Sand.	COARSE-GRAINED SOILS, Sands, Sands with fines, Silty Sand.	Max: 42 Min: 14	Max: 8.4 Min: 6.6				

			Soil Layer	Information			
	Bou	ındary	Soil Texture Class	Classi	fication	Saturated hydraulic	
Layer	Upper	Lower		AASHTO Group	Unified Soil	conductivity micro m/sec	
2	25 inches	42 inches	fine sandy loam	Granular materials (35 pct. or less passing No. 200), Silty, or Clayey Gravel and Sand.	COARSE-GRAINED SOILS, Sands, Sands with fines, Silty Sand.	Max: 42 Min: 14	Max: 8.4 Min: 6.6
3	42 inches	59 inches	loam	Granular materials (35 pct. or less passing No. 200), Silty, or Clayey Gravel and Sand.	COARSE-GRAINED SOILS, Sands, Sands with fines, Silty Sand.	Max: 42 Min: 14	Max: 8.4 Min: 6.6
4	59 inches	72 inches	stratified loamy sand to sandy loam	Granular materials (35 pct. or less passing No. 200), Silty, or Clayey Gravel and Sand.	COARSE-GRAINED SOILS, Sands, Sands with fines, Silty Sand.	Max: 42 Min: 14	Max: 8.4 Min: 6.6

Soil Map ID: 5

Soil Component Name: HANFORD

Soil Surface Texture: coarse sandy loam

Hydrologic Group: Class B - Moderate infiltration rates. Deep and moderately deep,

moderately well and well drained soils with moderately coarse

textures.

Soil Drainage Class: Well drained

Hydric Status: Not hydric

Corrosion Potential - Uncoated Steel: Low

Depth to Bedrock Min: > 0 inches

			Soil Layer	Information			
	Вои	ındary		Classi	fication	Saturated hydraulic	
Layer	Upper	Lower	Soil Texture Class	AASHTO Group	Unified Soil	conductivity micro m/sec	Soil Reaction (pH)
1	0 inches	7 inches	coarse sandy loam	Silt-Clay Materials (more than 35 pct. passing No. 200), Silty Soils.	COARSE-GRAINED SOILS, Sands, Sands with fines, Silty Sand.	Max: 141 Min: 42	Max: 7.8 Min: 5.6
2	7 inches	40 inches	fine sandy loam	Silt-Clay Materials (more than 35 pct. passing No. 200), Silty Soils.	COARSE-GRAINED SOILS, Sands, Sands with fines, Silty Sand.	Max: 141 Min: 42	Max: 7.8 Min: 5.6
3	40 inches	59 inches	stratified loamy sand to coarse sandy loam	Silt-Clay Materials (more than 35 pct. passing No. 200), Silty Soils.	COARSE-GRAINED SOILS, Sands, Sands with fines, Silty Sand.	Max: 141 Min: 42	Max: 7.8 Min: 5.6

# Soil Map ID: 6

Soil Component Name: MONSERATE

Soil Surface Texture: sandy loam

Hydrologic Group: Class C - Slow infiltration rates. Soils with layers impeding downward

movement of water, or soils with moderately fine or fine textures.

Soil Drainage Class: Well drained

Hydric Status: Not hydric

Corrosion Potential - Uncoated Steel: Low

Depth to Bedrock Min: > 0 inches

			1	Information		Saturated	
	Boundary			Classif	fication	_hydraulic	
Layer	Upper	Lower	Soil Texture Class	AASHTO Group	Unified Soil	conductivity micro m/sec	Soil Reaction (pH)
1	0 inches	9 inches	sandy loam	Silt-Clay Materials (more than 35 pct. passing No. 200), Silty Soils.	COARSE-GRAINED SOILS, Sands, Sands with fines, Silty Sand.	Max: 14 Min: 4	Max: 8.4 Min: 6.6
2	9 inches	27 inches	sandy clay loam	Silt-Clay Materials (more than 35 pct. passing No. 200), Silty Soils.	COARSE-GRAINED SOILS, Sands, Sands with fines, Silty Sand.	Max: 14 Min: 4	Max: 8.4 Min: 6.6
3	27 inches	44 inches	indurated	Silt-Clay Materials (more than 35 pct. passing No. 200), Silty Soils.	COARSE-GRAINED SOILS, Sands, Sands with fines, Silty Sand.	Max: 14 Min: 4	Max: 8.4 Min: 6.6
4	44 inches	57 inches	cemented	Silt-Clay Materials (more than 35 pct. passing No. 200), Silty Soils.	COARSE-GRAINED SOILS, Sands, Sands with fines, Silty Sand.	Max: 14 Min: 4	Max: 8.4 Min: 6.6
5	57 inches	70 inches	loamy coarse sand	Silt-Clay Materials (more than 35 pct. passing No. 200), Silty Soils.	COARSE-GRAINED SOILS, Sands, Sands with fines, Silty Sand.	Max: 14 Min: 4	Max: 8.4 Min: 6.6

Soil Map ID: 7

Soil Component Name: RAMONA

Soil Surface Texture: sandy loam

Hydrologic Group: Class B - Moderate infiltration rates. Deep and moderately deep,

moderately well and well drained soils with moderately coarse

textures.

Soil Drainage Class: Well drained

Hydric Status: Not hydric

Corrosion Potential - Uncoated Steel: Moderate

Depth to Bedrock Min: > 0 inches

			Soil Layer	Information			
	Bou	ındary	Soil Texture Class	Classi	fication	Saturated hydraulic	
Layer	Upper	Lower		AASHTO Group	Unified Soil	conductivity micro m/sec	Soil Reaction (pH)
1	0 inches	14 inches	sandy loam	Granular materials (35 pct. or less passing No. 200), Silty, or Clayey Gravel and Sand.	COARSE-GRAINED SOILS, Sands, Sands with fines, Clayey sand. COARSE-GRAINED SOILS, Sands, Sands with fines, Silty Sand.	Max: 4 Min: 1.4	Max: 8.4 Min: 6.6
2	14 inches	22 inches	fine sandy loam	Granular materials (35 pct. or less passing No. 200), Silty, or Clayey Gravel and Sand.	COARSE-GRAINED SOILS, Sands, Sands with fines, Clayey sand. COARSE-GRAINED SOILS, Sands, Sands with fines, Silty Sand.	Max: 4 Min: 1.4	Max: 8.4 Min: 6.6
3	22 inches	68 inches	sandy clay loam	Granular materials (35 pct. or less passing No. 200), Silty, or Clayey Gravel and Sand.	COARSE-GRAINED SOILS, Sands, Sands with fines, Clayey sand. COARSE-GRAINED SOILS, Sands, Sands with fines, Silty Sand.	Max: 4 Min: 1.4	Max: 8.4 Min: 6.6
4	68 inches	74 inches	gravelly sandy loam	Granular materials (35 pct. or less passing No. 200), Silty, or Clayey Gravel and Sand.	COARSE-GRAINED SOILS, Sands, Sands with fines, Clayey sand. COARSE-GRAINED SOILS, Sands, Sands with fines, Silty Sand.	Max: 4 Min: 1.4	Max: 8.4 Min: 6.6

# **LOCAL / REGIONAL WATER AGENCY RECORDS**

EDR Local/Regional Water Agency records provide water well information to assist the environmental professional in assessing sources that may impact ground water flow direction, and in forming an opinion about the impact of contaminant migration on nearby drinking water wells.

## WELL SEARCH DISTANCE INFORMATION

DATABASE SEARCH DISTANCE (miles)

Federal USGS 1.000

Federal FRDS PWS Nearest PWS within 1 mile

State Database 1.000

# FEDERAL USGS WELL INFORMATION

MAP ID WELL ID LOCATION FROM TP

No Wells Found

### FEDERAL FRDS PUBLIC WATER SUPPLY SYSTEM INFORMATION

MAP ID WELL ID LOCATION FROM TP

No PWS System Found

Note: PWS System location is not always the same as well location.

## STATE DATABASE WELL INFORMATION

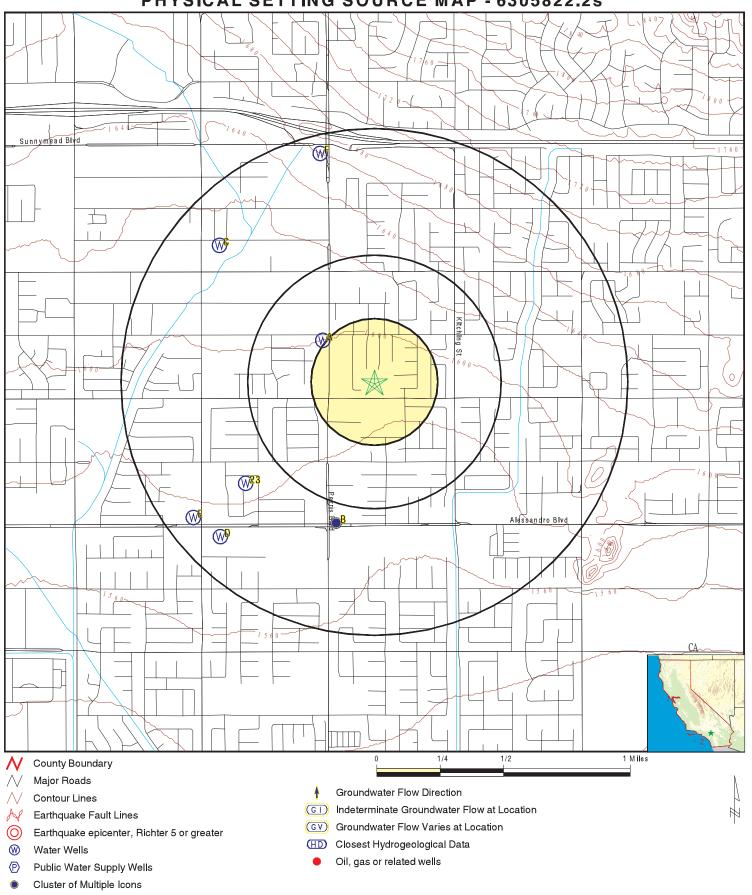
MAP ID	WELL ID	LOCATION FROM TP
	CAEDF0000089878	1/8 - 1/4 Mile NW
A2	CAEDF0000071594	1/8 - 1/4 Mile NW
A3	CAEDF0000134299	1/4 - 1/2 Mile NW
A4	CAEDF0000086180	1/4 - 1/2 Mile NW
A5	CAEDF0000009449	1/4 - 1/2 Mile NW
A6	CAEDF0000058327	1/4 - 1/2 Mile NW
A7	CAEDF0000109748	1/4 - 1/2 Mile NW
A8	CAEDF0000086210	1/4 - 1/2 Mile NW
B9	CAEDF0000007037	1/2 - 1 Mile SSW
B10	CAEDF0000095467	1/2 - 1 Mile SSW
B11	CAEDF0000132156	1/2 - 1 Mile SSW
B12	CAEDF0000124193	1/2 - 1 Mile SSW
B13	CAEDF0000011120	1/2 - 1 Mile SSW
B14	CAEDF0000122767	1/2 - 1 Mile SSW
B15	CAEDF0000044503	1/2 - 1 Mile SSW
B16	CAEDF0000062634	1/2 - 1 Mile SSW
B17	CAEDF0000008021	1/2 - 1 Mile SSW
B18	CAEDF0000069315	1/2 - 1 Mile SSW
B21	CAEDF0000049169	1/2 - 1 Mile SSW
B22	CAEDF0000089877	1/2 - 1 Mile SSW
23	CADWR0000035878	1/2 - 1 Mile SW
C24	CADDW000008325	1/2 - 1 Mile NW
C25	CADDW0000013119	1/2 - 1 Mile NW
C26	CADDW000010113	1/2 - 1 Mile NW
C27	3496	1/2 - 1 Mile NW
C28	3520	1/2 - 1 Mile NW
C29	3494	1/2 - 1 Mile NW
C30	3493	1/2 - 1 Mile NW
D31	CADDW0000021366	1/2 - 1 Mile SW
D32	CADDW000009085	1/2 - 1 Mile SW
E33	CAEDF0000087146	1/2 - 1 Mile SW
E34	CAEDF0000085898	1/2 - 1 Mile SW
D35	3498	1/2 - 1 Mile SW
D36	3497	1/2 - 1 Mile SW
E37	CAEDF0000021013	1/2 - 1 Mile SW
E38	CAEDF0000123735	1/2 - 1 Mile SW

# **GEOCHECK<sup>®</sup> - PHYSICAL SETTING SOURCE SUMMARY**

# STATE DATABASE WELL INFORMATION

MAP ID	WELL ID	LOCATION FROM TP
E39	CAEDF00000049470	1/2 - 1 Mile SW
E40	CAEDF0000133545	1/2 - 1 Mile SW
E41	CAEDF0000073410	1/2 - 1 Mile SW
E42	CAEDF0000006569	1/2 - 1 Mile SW
E43	CAEDF0000035858	1/2 - 1 Mile SW
E44	CAEDF0000139554	1/2 - 1 Mile SW
E45	CAEDF0000065071	1/2 - 1 Mile SW
E46	CAEDF0000009545	1/2 - 1 Mile SW
F47	CAEDF0000123296	1/2 - 1 Mile NNW
E48	CAEDF0000042671	1/2 - 1 Mile SW
E49	CAEDF0000140537	1/2 - 1 Mile SW
F50	CAEDF0000078200	1/2 - 1 Mile NNW
F51	CAEDF0000080115	1/2 - 1 Mile NNW
E52	CAEDF0000124228	1/2 - 1 Mile SW
F53	CAEDF0000031894	1/2 - 1 Mile NNW
F54	CAEDF0000096582	1/2 - 1 Mile NNW
F55	CAEDF0000133470	1/2 - 1 Mile NNW
F56	CAEDF0000134295	1/2 - 1 Mile NNW
F57	CAEDF0000124905	1/2 - 1 Mile NNW
F58	CAEDF0000090874	1/2 - 1 Mile NNW
F59	CAEDF0000062914	1/2 - 1 Mile NNW
F60	CAEDF0000081281	1/2 - 1 Mile NNW

# PHYSICAL SETTING SOURCE MAP - 6305822.2s



SITE NAME: APN 479-140-022

ADDRESS: Corttonwood Avenue/Perris Boulevard

Moreno Valley CA 92553 LAT/LONG: 33.925507 / 117.223156 CLIENT: Geotek CONTACT: Anna M. Scott

INQUIRY #: 6305822.2s DATE: December 17, 2020 2:46 pm

Copyright © 2020 EDR, Inc. © 2015 TomTom Rel. 2015.

Map ID Direction Distance

EDR ID Number Elevation Database

A1 NW

**CA WELLS** CAEDF0000089878

1/8 - 1/4 Mile Higher

> Well ID: T0606547819-MW-5 Well Type: MONITORING

**EDF** Other Name: Source: MW-5

**GAMA PFAS Testing:** Not Reported

Groundwater Quality Data: https://gamagroundwater.waterboards.ca.gov/gama/gamamap/public/GamaDataDisplay.asp?dataset=EDF&samp\_

date=&global\_id=T0606547819&assigned\_name=MW-5&store\_num=

GeoTracker Data: https://geotracker.waterboards.ca.gov/profile\_report.asp?cmd=MWEDFResults&global\_id=T0606547819&assi

gned\_name=MW-5

**CA WELLS** CAEDF0000071594 NW

1/8 - 1/4 Mile Higher

> Well ID: T0606547819-MW-6 Well Type: MONITORING

Source: **EDF** Other Name: MW-6

**GAMA PFAS Testing:** Not Reported

Groundwater Quality Data: https://gamagroundwater.waterboards.ca.gov/gama/gamamap/public/GamaDataDisplay.asp?dataset=EDF&samp\_

date=&global\_id=T0606547819&assigned\_name=MW-6&store\_num=

https://geotracker.waterboards.ca.gov/profile\_report.asp?cmd=MWEDFResults&global\_id=T0606547819&assi GeoTracker Data:

gned\_name=MW-6

A3 NW **CA WELLS** CAEDF0000134299

1/4 - 1/2 Mile Higher

Groundwater Quality Data:

**MONITORING** Well ID: T0606547819-MW-1 Well Type:

Source: **EDF** Other Name: MW-1

**GAMA PFAS Testing:** Not Reported

date=&global\_id=T0606547819&assigned\_name=MW-1&store\_num=

https://gamagroundwater.waterboards.ca.gov/gama/gamamap/public/GamaDataDisplay.asp?dataset=EDF&samp\_

GeoTracker Data: https://geotracker.waterboards.ca.gov/profile\_report.asp?cmd=MWEDFResults&global\_id=T0606547819&assi

gned\_name=MW-1

CAEDF0000086180 **CA WELLS** 1/4 - 1/2 Mile

Higher

Well ID: T0606547819-MW-2 Well Type: **MONITORING** 

**EDF** Other Name: MW-2 Source:

GAMA PFAS Testing:

https://gamagroundwater.waterboards.ca.gov/gama/gamamap/public/GamaDataDisplay.asp?dataset=EDF&samp\_ Groundwater Quality Data:

date=&global\_id=T0606547819&assigned\_name=MW-2&store\_num=

GeoTracker Data: https://geotracker.waterboards.ca.gov/profile\_report.asp?cmd=MWEDFResults&global\_id=T0606547819&assi

gned name=MW-2

Map ID Direction Distance

Elevation Database EDR ID Number

A5 NW

1/4 - 1/2 Mile Higher CA WELLS CAEDF0000009449

 Well ID:
 T0606547819-MW-4
 Well Type:
 MONITORING

 Source:
 EDF
 Other Name:
 MW-4

GAMA PFAS Testing: Not Reported

Groundwater Quality Data: https://gamagroundwater.waterboards.ca.gov/gama/gamamap/public/GamaDataDisplay.asp?dataset=EDF&samp\_

date=&global\_id=T0606547819&assigned\_name=MW-4&store\_num=

GeoTracker Data: https://geotracker.waterboards.ca.gov/profile\_report.asp?cmd=MWEDFResults&global\_id=T0606547819&assi

gned\_name=MW-4

A6 NW CA WELLS CAEDF000058327

1/4 - 1/2 Mile Higher

 Well ID:
 T0606547819-MW-8
 Well Type:
 MONITORING

 Source:
 EDF
 Other Name:
 MW-8

GAMA PFAS Testing: Not Reported

Groundwater Quality Data: https://gamagroundwater.waterboards.ca.gov/gama/gamamap/public/GamaDataDisplay.asp?dataset=EDF&samp\_

date=&global\_id=T0606547819&assigned\_name=MW-8&store\_num=

GeoTracker Data: https://geotracker.waterboards.ca.gov/profile\_report.asp?cmd=MWEDFResults&global\_id=T0606547819&assi

gned\_name=MW-8

A7 NW CA WELLS CAEDF0000109748

1/4 - 1/2 Mile Higher

Well ID: T0606547819-MW-3 Well Type: MONITORING

Source: EDF Other Name: MW-3

GAMA PFAS Testing: Not Reported

Groundwater Quality Data: https://gamagroundwater.waterboards.ca.gov/gama/gamamap/public/GamaDataDisplay.asp?dataset=EDF&samp\_date=&qlobal\_id=T0606547819&assigned\_name=MW-3&store\_num=

GeoTracker Data: https://geotracker.waterboards.ca.gov/profile\_report.asp?cmd=MWEDFResults&global\_id=T0606547819&assi

gned\_name=MW-3

A8 NW CA WELLS CAEDF000086210

1/4 - 1/2 Mile Higher

 Well ID:
 T0606547819-MW-7
 Well Type:
 MONITORING

 Source:
 EDF
 Other Name:
 MW-7

GAMA PFAS Testing: Not Reported

Gama PFAS Testing: Not Reported

Groundwater Quality Data: https://gamagroundwater.waterboards.ca.gov/gama/gamamap/public/GamaDataDisplay.asp?dataset=EDF&samp\_

date=&global\_id=T0606547819&assigned\_name=MW-7&store\_num=

GeoTracker Data: https://geotracker.waterboards.ca.gov/profile\_report.asp?cmd=MWEDFResults&global\_id=T0606547819&assi

gned\_name=MW-7

Map ID Direction Distance

EDR ID Number Elevation Database

**B9** SSW

**CA WELLS** CAEDF0000007037

CAEDF0000095467

**CA WELLS** 

1/2 - 1 Mile Lower

> Well ID: T0606500535-MW-1 Well Type: MONITORING

**EDF** Other Name: Source: MW-1

**GAMA PFAS Testing:** Not Reported

Groundwater Quality Data: https://gamagroundwater.waterboards.ca.gov/gama/gamamap/public/GamaDataDisplay.asp?dataset=EDF&samp\_

date=&global\_id=T0606500535&assigned\_name=MW-1&store\_num=

GeoTracker Data: https://geotracker.waterboards.ca.gov/profile\_report.asp?cmd=MWEDFResults&global\_id=T0606500535&assi

gned\_name=MW-1

**B10** 

SSW 1/2 - 1 Mile Lower

> Well ID: T0606500535-MW-6 Well Type: **MONITORING**

Source: **EDF** Other Name: MW-6

**GAMA PFAS Testing:** Not Reported

Groundwater Quality Data: https://gamagroundwater.waterboards.ca.gov/gama/gamamap/public/GamaDataDisplay.asp?dataset=EDF&samp\_

date=&global\_id=T0606500535&assigned\_name=MW-6&store\_num=

https://geotracker.waterboards.ca.gov/profile\_report.asp?cmd=MWEDFResults&global\_id=T0606500535&assi GeoTracker Data:

gned\_name=MW-6

B11 SSW **CA WELLS** CAEDF0000132156

1/2 - 1 Mile Lower

> **MONITORING** Well ID: T0606500535-MW-2 Well Type:

Source: **EDF** Other Name: MW-2

**GAMA PFAS Testing:** Not Reported Groundwater Quality Data: https://gamagroundwater.waterboards.ca.gov/gama/gamamap/public/GamaDataDisplay.asp?dataset=EDF&samp\_

date=&global\_id=T0606500535&assigned\_name=MW-2&store\_num=

GeoTracker Data: https://geotracker.waterboards.ca.gov/profile\_report.asp?cmd=MWEDFResults&global\_id=T0606500535&assi

gned\_name=MW-2

**B12 CA WELLS** CAEDF0000124193 SSW 1/2 - 1 Mile

Lower

Well Type: Well ID: T0606500535-MW-3A **MONITORING EDF** Other Name: MW-3A Source:

GAMA PFAS Testing:

Groundwater Quality Data: https://gamagroundwater.waterboards.ca.gov/gama/gamamap/public/GamaDataDisplay.asp?dataset=EDF&samp\_

date=&global\_id=T0606500535&assigned\_name=MW-3A&store\_num=

GeoTracker Data: https://geotracker.waterboards.ca.gov/profile\_report.asp?cmd=MWEDFResults&global\_id=T0606500535&assi

gned name=MW-3A

Map ID Direction Distance

EDR ID Number Elevation Database

**B13** SSW

**CA WELLS** CAEDF0000011120

CAEDF0000122767

CAEDF0000044503

**CA WELLS** 

**CA WELLS** 

1/2 - 1 Mile Lower

> Well ID: T0606500535-MW-3 Well Type: MONITORING

**EDF** Other Name: Source: MW-3

**GAMA PFAS Testing:** Not Reported

Groundwater Quality Data: https://gamagroundwater.waterboards.ca.gov/gama/gamamap/public/GamaDataDisplay.asp?dataset=EDF&samp\_

date=&global\_id=T0606500535&assigned\_name=MW-3&store\_num=

GeoTracker Data: https://geotracker.waterboards.ca.gov/profile\_report.asp?cmd=MWEDFResults&global\_id=T0606500535&assi

gned\_name=MW-3

**B14** SSW 1/2 - 1 Mile Lower

Well ID: T0606500535-MW-5 Well Type: MONITORING

Source: **FDF** Other Name: MW-5

**GAMA PFAS Testing:** Not Reported

Groundwater Quality Data: https://gamagroundwater.waterboards.ca.gov/gama/gamamap/public/GamaDataDisplay.asp?dataset=EDF&samp\_

date=&global\_id=T0606500535&assigned\_name=MW-5&store\_num=

https://geotracker.waterboards.ca.gov/profile\_report.asp?cmd=MWEDFResults&global\_id=T0606500535&assi GeoTracker Data:

gned\_name=MW-5

B15

SSW 1/2 - 1 Mile Lower

> **MONITORING** Well ID: T0606500535-MW-5A Well Type:

**EDF** Other Name: MW-5A Source: **GAMA PFAS Testing:** Not Reported

Groundwater Quality Data: https://gamagroundwater.waterboards.ca.gov/gama/gamamap/public/GamaDataDisplay.asp?dataset=EDF&samp\_

date=&global\_id=T0606500535&assigned\_name=MW-5A&store\_num=

GeoTracker Data: https://geotracker.waterboards.ca.gov/profile\_report.asp?cmd=MWEDFResults&global\_id=T0606500535&assi

gned\_name=MW-5A

**B16** CAEDF0000062634 **CA WELLS** 

1/2 - 1 Mile Lower

SSW

Well Type: Well ID: T0606500535-MW-9 **MONITORING EDF** Other Name: MW-9 Source:

GAMA PFAS Testing:

Groundwater Quality Data: https://gamagroundwater.waterboards.ca.gov/gama/gamamap/public/GamaDataDisplay.asp?dataset=EDF&samp\_

date=&global\_id=T0606500535&assigned\_name=MW-9&store\_num=

GeoTracker Data: https://geotracker.waterboards.ca.gov/profile\_report.asp?cmd=MWEDFResults&global\_id=T0606500535&assi

gned\_name=MW-9

Map ID Direction Distance

EDR ID Number Elevation Database

**B17** SSW

**CA WELLS** CAEDF0000008021

**CA WELLS** 

**AQUIFLOW** 

**AQUIFLOW** 

50186

50185

CAEDF0000069315

1/2 - 1 Mile Lower

> Well ID: T0606500535-MW-4A Well Type: MONITORING **EDF** Other Name: Source: MW-4A

GAMA PFAS Testing: Not Reported

Groundwater Quality Data: https://gamagroundwater.waterboards.ca.gov/gama/gamamap/public/GamaDataDisplay.asp?dataset=EDF&samp\_

date=&global\_id=T0606500535&assigned\_name=MW-4A&store\_num=

GeoTracker Data: https://geotracker.waterboards.ca.gov/profile\_report.asp?cmd=MWEDFResults&global\_id=T0606500535&assi

gned\_name=MW-4A

**B18** 

SSW 1/2 - 1 Mile Lower

> Well ID: T0606500535-MW-4 Well Type: MONITORING

Source: **EDF** Other Name: MW-4

**GAMA PFAS Testing:** Not Reported

Groundwater Quality Data: https://gamagroundwater.waterboards.ca.gov/gama/gamamap/public/GamaDataDisplay.asp?dataset=EDF&samp\_

date=&global\_id=T0606500535&assigned\_name=MW-4&store\_num=

https://geotracker.waterboards.ca.gov/profile\_report.asp?cmd=MWEDFResults&global\_id=T0606500535&assi GeoTracker Data:

gned\_name=MW-4

Site ID: B19 980609

SSW Groundwater Flow: Not Reported 1/2 - 1 Mile Shallow Water Depth: Not Reported Lower

Deep Water Depth: Not Reported Average Water Depth: 50 ft Date: 12/22/1998

Site ID: 083303232T B20

SSW Groundwater Flow: Not Reported 1/2 - 1 Mile Shallow Water Depth: Not Reported Lower Deep Water Depth: Not Reported

Average Water Depth: 50 ft 12/22/1998 Date:

**B21** SSW **CA WELLS** CAEDF0000049169 1/2 - 1 Mile

Lower

Well ID: T0606500535-MW-8 Well Type: **MONITORING** Source: **EDF** Other Name: MW-8

GAMA PFAS Testing: Not Reported

Groundwater Quality Data: https://gamagroundwater.waterboards.ca.gov/gama/gamamap/public/GamaDataDisplay.asp?dataset=EDF&samp\_

date=&global\_id=T0606500535&assigned\_name=MW-8&store\_num=

GeoTracker Data: https://geotracker.waterboards.ca.gov/profile\_report.asp?cmd=MWEDFResults&global\_id=T0606500535&assi

gned\_name=MW-8

Map ID Direction Distance

EDR ID Number Elevation Database

**B22** SSW

**CA WELLS** CAEDF0000089877

CADWR0000035878

CADDW000008325

CADDW0000013119

**CA WELLS** 

**CA WELLS** 

**CA WELLS** 

1/2 - 1 Mile Lower

> Well ID: T0606500535-MW-7 Well Type: MONITORING

**EDF** Other Name: Source: MW-7

GAMA PFAS Testing: Not Reported

Groundwater Quality Data: https://gamagroundwater.waterboards.ca.gov/gama/gamamap/public/GamaDataDisplay.asp?dataset=EDF&samp\_

date=&global\_id=T0606500535&assigned\_name=MW-7&store\_num=

GeoTracker Data: https://geotracker.waterboards.ca.gov/profile\_report.asp?cmd=MWEDFResults&global\_id=T0606500535&assi

gned\_name=MW-7

23 SW 1/2 - 1 Mile Lower

Well ID: 03S03W07Q001S Well Type: UNK

Source: Department of Water Resources

Other Name: 03S03W07Q001S **GAMA PFAS Testing:** Not Reported

Groundwater Quality Data: https://gamagroundwater.waterboards.ca.gov/gama/gamamap/public/GamaDataDisplay.asp?dataset=DWR&samp

date=&global\_id=&assigned\_name=03S03W07Q001S&store\_num=

GeoTracker Data: Not Reported

C24 NW

1/2 - 1 Mile Higher

> Well ID: **MUNICIPAL** 3310010-004 Well Type: Source:

> Department of Health Services Other Name: WELL 04 **GAMA PFAS Testing:** Not Reported

Groundwater Quality Data: https://gamagroundwater.waterboards.ca.gov/gama/gamamap/public/GamaDataDisplay.asp?dataset=DHS&samp\_

date=&global\_id=&assigned\_name=3310010-004&store\_num=

GeoTracker Data: Not Reported

NW 1/2 - 1 Mile Higher

**MUNICIPAL** Well ID: 3310009-036 Well Type:

Source: Department of Health Services

Other Name: WELL 43 - SUNNYMEAD 3 - ABANDONED

**GAMA PFAS Testing:** Not Reported

Groundwater Quality Data: https://gamagroundwater.waterboards.ca.gov/gama/gamamap/public/GamaDataDisplay.asp?dataset=DHS&samp\_

date=&global\_id=&assigned\_name=3310009-036&store\_num=

GeoTracker Data: Not Reported

Map ID Direction Distance

Elevation Database EDR ID Number

NW 1/2 - 1 Mile

C26

CA WELLS CADDW0000010113

Higher

Well ID: 3310009-041 Well Type: MUNICIPAL

Source: Department of Health Services

Other Name: WELL 02 - SUNNYMEAD 02 - DESTROYED

GAMA PFAS Testing: Not Reported

Groundwater Quality Data: https://gamagroundwater.waterboards.ca.gov/gama/gamamap/public/GamaDataDisplay.asp?dataset=DHS&samp\_

date=&global\_id=&assigned\_name=3310009-041&store\_num=

GeoTracker Data: Not Reported

C27
NW
CA WELLS 3496
1/2 - 1 Mile

Higher

Seq: 3496 Prim sta c: 03S/03W-06M01 S

 Frds no:
 3310010003
 County:
 33

 District:
 14
 User id:
 WAT

 System no:
 3310010
 Water type:
 G

Source nam: WELL 03 - ABANDONED Station ty: WELL/AMBNT/MUN/INTAKE/SUPPLY

 Latitude:
 335600.0
 Longitude:
 1171400.0

 Precision:
 8
 Status:
 AB

Comment 1: Not Reported Comment 2: Not Reported Comment 3: Not Reported Comment 4: Not Reported Comment 5: Not Reported Comment 6: Not Reported

Comment 7: Not Reported

System no: 3310010 System nam: Moreno Valley Mutual Wc

Hqname: EDGEMONT GARDENS MUTUAL WTR CO Address: 24195 Fir Avenue

City: Moreno Valley State: CA

Zip: 92553 Zip ext: Not Reported

Pop serv: 3000 Connection: 850

Area serve: SUNNYMEAD & VICINITY

C28
NW
CA WELLS 3520

1/2 - 1 Mile Higher

Seq: 3520 Prim sta c: 03S/04W-01J01 S

 Frds no:
 3310010004
 County:
 33

 District:
 14
 User id:
 WAT

 System no:
 3310010
 Water type:
 G

Source nam: WELL 04 Station ty: WELL/AMBNT/MUN/INTAKE/SUPPLY

 Latitude:
 335600.0
 Longitude:
 1171400.0

 Precision:
 8
 Status:
 AR

Comment 1: Not Reported Comment 2: Not Reported Comment 3: Not Reported Comment 4: Not Reported Comment 5: Not Reported Comment 6: Not Reported

Comment 7: Not Reported

System no: 3310010 System nam: Moreno Valley Mutual Wc

Hqname: EDGEMONT GARDENS MUTUAL WTR CO Address: 24195 Fir Avenue

City: Moreno Valley State: CA

Zip: 92553 Zip ext: Not Reported

Pop serv: 3000 Connection: 850

Area serve: SUNNYMEAD & VICINITY

C29 NW CA WELLS 3494

1/2 - 1 Mile Higher

Seq: 3494 Prim sta c: 03S/03W-06D03 S

 Frds no:
 3310009041
 County:
 33

 District:
 14
 User id:
 WAT

 System no:
 3310009
 Water type:
 G

 Source nam:
 WELL 0002 (SUNNYMEAD 02) - DESTROYED
 G

Station ty: WELL/AMBNT Latitude: 335600.0

Longitude: 1171400.0 Precision: 2

Status: DS Comment 1: (1945 WELL) DESTROYED

Comment 2: Not Reported Comment 3: Not Reported Comment 4: Not Reported Comment 5: Not Reported Comment 6: Not Reported Comment 7: Not Reported

System no: 3310009 System nam: Eastern Municipal Wd

Hqname: EASTERN MUNICIPAL WATER DIST Address: P.O. Box 8300

 City:
 San Jacinto
 State:
 CA

 Zip:
 92381
 Zip ext:
 1300

 Pop serv:
 253705
 Connection:
 84839

Area serve: HEMET-SAN JACINTO-SUN CITY

C30

NW 1/2 - 1 Mile Higher

Seq: 3493 Prim sta c: 03S/03W-06D02 S

 Frds no:
 3310009036
 County:
 33

 District:
 14
 User id:
 WAT

 System no:
 3310009
 Water type:
 G

Source nam: WELL 1970-03 SUNNYMEAD 3 - INACTIVE Station ty: WELL/AMBNT Latitude: 335600.0 Longitude: 1171400.0

Precision: 4 Status: IR

Comment 1: (1970) WELL Comment 2: Not Reported

Comment 3: Not Reported Comment 4: Not Reported

Comment 5: Not Reported Comment 6: Not Reported

Comment 7: Not Reported

System no: 3310009 System nam: Eastern Municipal Wd

Hqname: EASTERN MUNICIPAL WATER DIST Address: P.O. Box 8300

 City:
 San Jacinto
 State:
 CA

 Zip:
 92381
 Zip ext:
 1300

 Pop serv:
 253705
 Connection:
 84839

Area serve: HEMET-SAN JACINTO-SUN CITY

D31

SW 1/2 - 1 Mile Lower

Well ID: 3310010-001 Well Type: MUNICIPAL

Source: Department of Health Services

**CA WELLS** 

CADDW0000021366

**CA WELLS** 

3493

WELL 01 - ABANDONED GAMA PFAS Testing: Other Name: Not Reported

https://gamagroundwater.waterboards.ca.gov/gama/gamamap/public/GamaDataDisplay.asp?dataset=DHS&samp\_ Groundwater Quality Data:

date=&global\_id=&assigned\_name=3310010-001&store\_num=

GeoTracker Data: Not Reported

D32 CADDW0000009085 **CA WELLS** SW

1/2 - 1 Mile Lower

> Well ID: 3310010-002 Well Type: **MUNICIPAL** Source: Department of Health Services

> Other Name: WELL 02 **GAMA PFAS Testing:** Not Reported

Groundwater Quality Data: https://gamagroundwater.waterboards.ca.gov/gama/gamamap/public/GamaDataDisplay.asp?dataset=DHS&samp\_

date=&global\_id=&assigned\_name=3310010-002&store\_num=

GeoTracker Data: Not Reported

**CA WELLS** CAEDF0000087146

1/2 - 1 Mile Lower

Lower

**MONITORING** Well ID: T0606599291-MW08 Well Type:

Source: **EDF** Other Name: **MW08** 

GAMA PFAS Testing: Not Reported

Groundwater Quality Data: https://gamagroundwater.waterboards.ca.gov/gama/gamamap/public/GamaDataDisplay.asp?dataset=EDF&samp\_

date=&global id=T0606599291&assigned name=MW08&store num=

GeoTracker Data: https://geotracker.waterboards.ca.gov/profile\_report.asp?cmd=MWEDFResults&global\_id=T0606599291&assi

gned\_name=MW08

E34 **CA WELLS** CAEDF0000085898

SW 1/2 - 1 Mile

MONITORING Well ID: T0606599291-MW17 Well Type: Other Name: **MW17** Source: **EDF** 

GAMA PFAS Testing: Not Reported

Groundwater Quality Data: https://gamagroundwater.waterboards.ca.gov/gama/gamamap/public/GamaDataDisplay.asp?dataset=EDF&samp\_

date=&global\_id=T0606599291&assigned\_name=MW17&store\_num=

GeoTracker Data: https://geotracker.waterboards.ca.gov/profile\_report.asp?cmd=MWEDFResults&global\_id=T0606599291&assi

gned\_name=MW17

**D35** SW 1/2 - 1 Mile **CA WELLS** 3498

Lower

Prim sta c: 03S/03W-06N03 S Seq: 3498

County: Frds no: 3310010002 33 District: 14 User id: WAT System no: 3310010 Water type:

WELL 02 WELL/AMBNT/MUN/INTAKE/SUPPLY Source nam: Station ty:

Latitude: 335500.0 Longitude: 1171400.0

Precision: 8 Status: AR

Comment 1: Not Reported Comment 2: Not Reported Comment 3: Not Reported Comment 4: Not Reported Comment 5: Not Reported Comment 6: Not Reported

Comment 7: Not Reported

System no: 3310010 System nam: Moreno Valley Mutual Wc

Hqname: EDGEMONT GARDENS MUTUAL WTR CO Address: 24195 Fir Avenue

City: Moreno Valley State: CA

Zip: 92553 Zip ext: Not Reported

Pop serv: 3000 Connection: 850

Area serve: SUNNYMEAD & VICINITY

D36 SW CA WELLS 3497

1/2 - 1 Mile Lower

Seq: 3497 Prim sta c: 03S/03W-06N02 S

 Frds no:
 3310010001
 County:
 33

 District:
 14
 User id:
 WAT

 System no:
 3310010
 Water type:
 G

Source nam: WELL 01 - ABANDONED Station ty: WELL/AMBNT/MUN/INTAKE/SUPPLY

 Latitude:
 335500.0
 Longitude:
 1171400.0

 Precision:
 8
 Status:
 AB

Comment 1: Not Reported Comment 2: Not Reported Comment 3: Not Reported Comment 4: Not Reported Comment 5: Not Reported Comment 6: Not Reported

Comment 7: Not Reported

System no: 3310010 System nam: Moreno Valley Mutual Wc

Hqname: EDGEMONT GARDENS MUTUAL WTR CO Address: 24195 Fir Avenue

City: Moreno Valley State: CA

Zip: 92553 Zip ext: Not Reported

Pop serv: 3000 Connection: 850

Area serve: SUNNYMEAD & VICINITY

5W 1/2 - 1 Mile Lower

 Well ID:
 T0606599291-MW13
 Well Type:
 MONITORING

 Source:
 EDF
 Other Name:
 MW13

GAMA PFAS Testing: Not Reported

Groundwater Quality Data: https://gamagroundwater.waterboards.ca.gov/gama/gamamap/public/GamaDataDisplay.asp?dataset=EDF&samp\_

date=&global\_id=T0606599291&assigned\_name=MW13&store\_num=

GeoTracker Data: https://geotracker.waterboards.ca.gov/profile\_report.asp?cmd=MWEDFResults&global\_id=T0606599291&assi

gned\_name=MW13

E38
SW CA WELLS CAEDF0000123735

1/2 - 1 Mile Lower

 Well ID:
 T0606599291-MW11
 Well Type:
 MONITORING

 Source:
 EDF
 Other Name:
 MW11

GAMA PFAS Testing: Not Reported

TC6305822.2s Page A-26

Groundwater Quality Data:  $https://gamagroundwater.waterboards.ca.gov/gama/gamamap/public/GamaDataDisplay.asp?dataset=EDF\&samp\_table.gamagroundwater.waterboards.ca.gov/gama/gamamap/public/GamaDataDisplay.asp?dataset=EDF\&samp\_table.gamagroundwater.waterboards.ca.gov/gama/gamamap/public/GamaDataDisplay.asp?dataset=EDF\&samp\_table.gamagroundwater.waterboards.ca.gov/gama/gamamap/public/GamaDataDisplay.asp?dataset=EDF\&samp\_table.gamagroundwater.waterboards.ca.gov/gama/gamamap/public/GamaDataDisplay.asp?dataset=EDF\&samp\_table.gamagroundwater.waterboards.ca.gov/gama/gamamap/public/GamaDataDisplay.asp?dataset=EDF\&samp\_table.gamagroundwater.waterboards.ca.gov/gama/gamamap/public/GamaDataDisplay.asp?dataset=EDF\&samp\_table.gamagroundwater.waterboards.ca.gov/gamagroundwater.waterboards.ca.gov/gamagroundwater.waterboards.ca.gov/gamagroundwater.waterboards.ca.gov/gamagroundwater.waterboards.ca.gov/gamagroundwater.waterboards.ca.gov/gamagroundwaterboards.ca.gov/gamagroundwater.waterboards.ca.gov/gamagroundwaterboards.co.gov/gam$ 

date=&global id=T0606599291&assigned name=MW11&store num=

GeoTracker Data: https://geotracker.waterboards.ca.gov/profile\_report.asp?cmd=MWEDFResults&global\_id=T0606599291&assi

gned name=MW11

E39 SW **CA WELLS** CAEDF0000049470

1/2 - 1 Mile Lower

> Well ID: T0606599291-MW03 Well Type: **MONITORING**

**EDF** Other Name: MW03 Source:

**GAMA PFAS Testing:** Not Reported

Groundwater Quality Data: https://gamagroundwater.waterboards.ca.gov/gama/gamamap/public/GamaDataDisplay.asp?dataset=EDF&samp\_ date=&global\_id=T0606599291&assigned\_name=MW03&store\_num=

https://geotracker.waterboards.ca.gov/profile\_report.asp?cmd=MWEDFResults&global\_id=T0606599291&assi GeoTracker Data:

gned\_name=MW03

E40 SW CAEDF0000133545 **CA WELLS** 

1/2 - 1 Mile Lower

> T0606599291-MW02 MONITORING Well ID: Well Type:

MW02 Source: **EDF** Other Name:

Not Reported **GAMA PFAS Testing:** 

Groundwater Quality Data: https://gamagroundwater.waterboards.ca.gov/gama/gamamap/public/GamaDataDisplay.asp?dataset=EDF&samp

date=&global\_id=T0606599291&assigned\_name=MW02&store\_num=

https://geotracker.waterboards.ca.gov/profile\_report.asp?cmd=MWEDFResults&global\_id=T0606599291&assi GeoTracker Data:

gned\_name=MW02

E41 SW **CA WELLS** CAEDF0000073410

1/2 - 1 Mile Lower

> **MONITORING** Well ID: T0606599291-MW04 Well Type: Source: **EDF** Other Name: MW04

**GAMA PFAS Testing:** Not Reported

Groundwater Quality Data: https://gamagroundwater.waterboards.ca.gov/gama/gamamap/public/GamaDataDisplay.asp?dataset=EDF&samp\_

date=&global\_id=T0606599291&assigned\_name=MW04&store\_num=

https://geotracker.waterboards.ca.gov/profile\_report.asp?cmd=MWEDFResults&global\_id=T0606599291&assi GeoTracker Data:

gned\_name=MW04

E42 **CA WELLS** CAEDF0000006569

1/2 - 1 Mile Lower

> Well ID: T0606599291-MW10 MONITORING Well Type: Source: **EDF** Other Name: MW10

**GAMA PFAS Testing:** Not Reported

https://gamagroundwater.waterboards.ca.gov/gama/gamamap/public/GamaDataDisplay.asp?dataset=EDF&samp\_ Groundwater Quality Data:

date=&global\_id=T0606599291&assigned\_name=MW10&store\_num=

GeoTracker Data: https://geotracker.waterboards.ca.gov/profile\_report.asp?cmd=MWEDFResults&global\_id=T0606599291&assi

gned name=MW10

**CA WELLS** CAEDF0000035858

1/2 - 1 Mile Lower

> **MONITORING** Well ID: T0606599291-MW05 Well Type:

Source: **EDF** Other Name: MW05

GAMA PFAS Testing: Not Reported

Groundwater Quality Data: https://gamagroundwater.waterboards.ca.gov/gama/gamamap/public/GamaDataDisplay.asp?dataset=EDF&samp\_ date=&global\_id=T0606599291&assigned\_name=MW05&store\_num=

GeoTracker Data: https://geotracker.waterboards.ca.gov/profile\_report.asp?cmd=MWEDFResults&global\_id=T0606599291&assi

gned\_name=MW05

**CA WELLS** CAEDF0000139554

Lower

Well ID: T0606599291-MW01 Well Type: MONITORING Source: **EDF** Other Name: MW01

GAMA PFAS Testing: Not Reported

Groundwater Quality Data: https://gamagroundwater.waterboards.ca.gov/gama/gamamap/public/GamaDataDisplay.asp?dataset=EDF&samp\_

date=&global\_id=T0606599291&assigned\_name=MW01&store\_num=

GeoTracker Data: https://geotracker.waterboards.ca.gov/profile\_report.asp?cmd=MWEDFResults&global\_id=T0606599291&assi

gned\_name=MW01

E45 **CA WELLS** CAEDF0000065071 SW

1/2 - 1 Mile

Well ID: T0606599291-MW06 Well Type: MONITORING **EDF** Other Name: MW06 Source:

**GAMA PFAS Testing:** Not Reported

Groundwater Quality Data: https://gamagroundwater.waterboards.ca.gov/gama/gamamap/public/GamaDataDisplay.asp?dataset=EDF&samp\_

date=&global\_id=T0606599291&assigned\_name=MW06&store\_num=

GeoTracker Data: https://geotracker.waterboards.ca.gov/profile\_report.asp?cmd=MWEDFResults&global\_id=T0606599291&assi

gned\_name=MW06

E46 SW **CA WELLS** CAEDF0000009545

1/2 - 1 Mile Lower

> **MONITORING** Well ID: T0606599291-MW14 Well Type: Source: **EDF** Other Name: MW14

**GAMA PFAS Testing:** Not Reported

https://gamagroundwater.waterboards.ca.gov/gama/gamamap/public/GamaDataDisplay.asp?dataset=EDF&samp\_ Groundwater Quality Data:

date=&global\_id=T0606599291&assigned\_name=MW14&store\_num=

https://geotracker.waterboards.ca.gov/profile\_report.asp?cmd=MWEDFResults&global\_id=T0606599291&assi GeoTracker Data:

gned\_name=MW14

Map ID Direction Distance

EDR ID Number Elevation Database

F47 NNW

**CA WELLS** CAEDF0000123296

CAEDF0000042671

**CA WELLS** 

1/2 - 1 Mile Higher

> Well ID: T0606500381-MW-7 Well Type: MONITORING

**EDF** Source: Other Name: MW-7

**GAMA PFAS Testing:** Not Reported

Groundwater Quality Data: https://gamagroundwater.waterboards.ca.gov/gama/gamamap/public/GamaDataDisplay.asp?dataset=EDF&samp\_

date=&global\_id=T0606500381&assigned\_name=MW-7&store\_num=

GeoTracker Data: https://geotracker.waterboards.ca.gov/profile\_report.asp?cmd=MWEDFResults&global\_id=T0606500381&assi

gned\_name=MW-7

E48

SW 1/2 - 1 Mile Lower

> Well ID: T0606599291-MW07 Well Type: MONITORING

Source: **FDF** Other Name: MW07

**GAMA PFAS Testing:** Not Reported

Groundwater Quality Data: https://gamagroundwater.waterboards.ca.gov/gama/gamamap/public/GamaDataDisplay.asp?dataset=EDF&samp\_

date=&global\_id=T0606599291&assigned\_name=MW07&store\_num=

https://geotracker.waterboards.ca.gov/profile\_report.asp?cmd=MWEDFResults&global\_id=T0606599291&assi GeoTracker Data:

gned\_name=MW07

E49 SW **CA WELLS** CAEDF0000140537

1/2 - 1 Mile Lower

Groundwater Quality Data:

GeoTracker Data:

**MONITORING** Well ID: T0606599291-MW09 Well Type:

**EDF** Other Name: MW09 Source:

**GAMA PFAS Testing:** Not Reported

date=&global\_id=T0606599291&assigned\_name=MW09&store\_num=

https://gamagroundwater.waterboards.ca.gov/gama/gamamap/public/GamaDataDisplay.asp?dataset=EDF&samp\_

https://geotracker.waterboards.ca.gov/profile\_report.asp?cmd=MWEDFResults&global\_id=T0606599291&assi

gned\_name=MW09

CAEDF0000078200 NNW **CA WELLS** 1/2 - 1 Mile

Higher

Well Type: Well ID: T0606500381-MW-8 **MONITORING EDF** Other Name: MW-8 Source:

GAMA PFAS Testing:

Groundwater Quality Data: https://gamagroundwater.waterboards.ca.gov/gama/gamamap/public/GamaDataDisplay.asp?dataset=EDF&samp\_

date=&global\_id=T0606500381&assigned\_name=MW-8&store\_num=

GeoTracker Data: https://geotracker.waterboards.ca.gov/profile\_report.asp?cmd=MWEDFResults&global\_id=T0606500381&assi

gned\_name=MW-8

Map ID Direction Distance

Elevation Database EDR ID Number

NNW

CA WELLS CAEDF0000080115

1/2 - 1 Mile Higher

Well ID: T0606500381-MW-1 Well Type: MONITORING

Source: EDF Other Name: MW-1

GAMA PFAS Testing: Not Reported

Groundwater Quality Data: https://gamagroundwater.waterboards.ca.gov/gama/gamamap/public/GamaDataDisplay.asp?dataset=EDF&samp\_

date=&global\_id=T0606500381&assigned\_name=MW-1&store\_num=

GeoTracker Data: https://geotracker.waterboards.ca.gov/profile\_report.asp?cmd=MWEDFResults&global\_id=T0606500381&assi

gned\_name=MW-1

E52 SW CA WELLS CAEDF0000124228

SW 1/2 - 1 Mile Lower

Well ID: T0606599291-MW12 Well Type: MONITORING

Source: EDF Other Name: MW12

GAMA PFAS Testing: Not Reported

Groundwater Quality Data: https://gamagroundwater.waterboards.ca.gov/gama/gamamap/public/GamaDataDisplay.asp?dataset=EDF&samp\_

date=&global\_id=T0606599291&assigned\_name=MW12&store\_num=

GeoTracker Data: https://geotracker.waterboards.ca.gov/profile\_report.asp?cmd=MWEDFResults&global\_id=T0606599291&assi

gned\_name=MW12

F53
NNW
CA WELLS CAEDF0000031894

1/2 - 1 Mile Higher

Well ID: T0606500381-MW-6 Well Type: MONITORING

Source: EDF Other Name: MW-6

GAMA PFAS Testing: Not Reported

Groundwater Quality Data: https://gamagroundwater.waterboards.ca.gov/gama/gamamap/public/GamaDataDisplay.asp?dataset=EDF&samp\_

date=&global\_id=T0606500381&assigned\_name=MW-6&store\_num=

GeoTracker Data: https://geotracker.waterboards.ca.gov/profile\_report.asp?cmd=MWEDFResults&global\_id=T0606500381&assi

gned\_name=MW-6

F54
NNW
CA WELLS CAEDF000096582

1/2 - 1 Mile Higher

 Well ID:
 T0606500381-MW-2
 Well Type:
 MONITORING

 Source:
 EDF
 Other Name:
 MW-2

GAMA PFAS Testing: Not Reported

Groundwater Quality Data: https://gamagroundwater.waterboards.ca.gov/gama/gamamap/public/GamaDataDisplay.asp?dataset=EDF&samp\_

date=&global\_id=T0606500381&assigned\_name=MW-2&store\_num=

GeoTracker Data: https://geotracker.waterboards.ca.gov/profile\_report.asp?cmd=MWEDFResults&global\_id=T0606500381&assi

gned\_name=MW-2

Map ID Direction Distance

EDR ID Number Elevation Database

NNW

**CA WELLS** CAEDF0000133470

1/2 - 1 Mile Higher

> Well ID: T0606500381-TOC-11 Well Type: MONITORING **EDF** Other Name: Source: TOC-11

**GAMA PFAS Testing:** Not Reported

Groundwater Quality Data: https://gamagroundwater.waterboards.ca.gov/gama/gamamap/public/GamaDataDisplay.asp?dataset=EDF&samp\_

date=&global\_id=T0606500381&assigned\_name=TOC-11&store\_num=

GeoTracker Data: https://geotracker.waterboards.ca.gov/profile\_report.asp?cmd=MWEDFResults&global\_id=T0606500381&assi

gned\_name=TOC-11

F56 **CA WELLS** CAEDF0000134295

NNW 1/2 - 1 Mile Higher

> Well ID: T0606500381-MW-4R Well Type: MONITORING Source: **FDF** Other Name: MW-4R

**GAMA PFAS Testing:** Not Reported

Groundwater Quality Data: https://gamagroundwater.waterboards.ca.gov/gama/gamamap/public/GamaDataDisplay.asp?dataset=EDF&samp\_

date=&global\_id=T0606500381&assigned\_name=MW-4R&store\_num=

https://geotracker.waterboards.ca.gov/profile\_report.asp?cmd=MWEDFResults&global\_id=T0606500381&assi GeoTracker Data:

gned\_name=MW-4R

NNW **CA WELLS** CAEDF0000124905

1/2 - 1 Mile Higher

> **MONITORING** Well ID: T0606500381-MW-4 Well Type:

Source: **EDF** Other Name: MW-4

**GAMA PFAS Testing:** Not Reported Groundwater Quality Data: https://gamagroundwater.waterboards.ca.gov/gama/gamamap/public/GamaDataDisplay.asp?dataset=EDF&samp\_

date=&global\_id=T0606500381&assigned\_name=MW-4&store\_num= GeoTracker Data:

https://geotracker.waterboards.ca.gov/profile\_report.asp?cmd=MWEDFResults&global\_id=T0606500381&assi

gned\_name=MW-4

CAEDF0000090874 NNW **CA WELLS** 

1/2 - 1 Mile Higher

> Well Type: Well ID: T0606500381-MW-3 **MONITORING EDF** Other Name: MW-3 Source:

GAMA PFAS Testing:

Groundwater Quality Data: https://gamagroundwater.waterboards.ca.gov/gama/gamamap/public/GamaDataDisplay.asp?dataset=EDF&samp\_

date=&global\_id=T0606500381&assigned\_name=MW-3&store\_num=

GeoTracker Data: https://geotracker.waterboards.ca.gov/profile\_report.asp?cmd=MWEDFResults&global\_id=T0606500381&assi

gned name=MW-3

Map ID Direction Distance

Elevation Database EDR ID Number

F59 NNW

**CA WELLS** CAEDF0000062914

1/2 - 1 Mile Higher

> Well ID: T0606500381-MW-9 Well Type: MONITORING

**EDF** Other Name: MW-9 Source:

GAMA PFAS Testing: Not Reported

Groundwater Quality Data: https://gamagroundwater.waterboards.ca.gov/gama/gamamap/public/GamaDataDisplay.asp?dataset=EDF&samp\_

date=&global\_id=T0606500381&assigned\_name=MW-9&store\_num=

GeoTracker Data: https://geotracker.waterboards.ca.gov/profile\_report.asp?cmd=MWEDFResults&global\_id=T0606500381&assi

gned\_name=MW-9

F60 **CA WELLS** CAEDF0000081281 NNW

1/2 - 1 Mile Higher

> Well ID: T0606500381-MW-5 Well Type: MONITORING

Source: **EDF** Other Name: MW-5

GAMA PFAS Testing: Not Reported

Groundwater Quality Data: https://gamagroundwater.waterboards.ca.gov/gama/gamamap/public/GamaDataDisplay.asp?dataset=EDF&samp\_

date=&global\_id=T0606500381&assigned\_name=MW-5&store\_num=

https://geotracker.waterboards.ca.gov/profile\_report.asp?cmd=MWEDFResults&global\_id=T0606500381&assi GeoTracker Data:

gned\_name=MW-5

Site ID: 980609 1G SSW

Groundwater Flow: Not Reported 1/2 - 1 Mile Shallow Water Depth: Not Reported Lower

Deep Water Depth: Not Reported Average Water Depth: 50 ft

Date: 12/22/1998

Site ID: 083303232T

SSW Groundwater Flow: Not Reported 1/2 - 1 Mile Shallow Water Depth: Not Reported Lower Deep Water Depth: Not Reported

Average Water Depth: 50 ft

Date: 12/22/1998 **AQUIFLOW** 

**AQUIFLOW** 

50186

50185

### GEOCHECK®- PHYSICAL SETTING SOURCE MAP FINDINGS RADON

### AREA RADON INFORMATION

State Database: CA Radon

Radon Test Results

Zipcode	Num Tests	> 4 pCi/L
	<del></del>	
92553	13	0

### Federal EPA Radon Zone for RIVERSIDE County: 2

Note: Zone 1 indoor average level > 4 pCi/L.

: Zone 2 indoor average level >= 2 pCi/L and <= 4 pCi/L.

: Zone 3 indoor average level < 2 pCi/L.

Federal Area Radon Information for RIVERSIDE COUNTY, CA

Number of sites tested: 12

Area	Average Activity	% <4 pCi/L	% 4-20 pCi/L	% >20 pCi/L	
Living Area - 1st Floor	0.117 pCi/L	100%	0%	0%	
Living Area - 2nd Floor	0.450 pCi/L	100%	0%	0%	
Basement	1.700 pCi/L	100%	0%	0%	

### PHYSICAL SETTING SOURCE RECORDS SEARCHED

### **TOPOGRAPHIC INFORMATION**

USGS 7.5' Digital Elevation Model (DEM)

Source: United States Geologic Survey

EDR acquired the USGS 7.5' Digital Elevation Model in 2002 and updated it in 2006. The 7.5 minute DEM corresponds to the USGS 1:24,000- and 1:25,000-scale topographic quadrangle maps. The DEM provides elevation data with consistent elevation units and projection.

Current USGS 7.5 Minute Topographic Map

Source: U.S. Geological Survey

### **HYDROLOGIC INFORMATION**

Flood Zone Data: This data was obtained from the Federal Emergency Management Agency (FEMA). It depicts 100-year and 500-year flood zones as defined by FEMA. It includes the National Flood Hazard Layer (NFHL) which incorporates Flood Insurance Rate Map (FIRM) data and Q3 data from FEMA in areas not covered by NFHL.

Source: FEMA

Telephone: 877-336-2627

Date of Government Version: 2003, 2015

NWI: National Wetlands Inventory. This data, available in select counties across the country, was obtained by EDR in 2002, 2005 and 2010 from the U.S. Fish and Wildlife Service.

State Wetlands Data: Wetland Inventory

Source: Department of Fish and Wildlife

Telephone: 916-445-0411

### HYDROGEOLOGIC INFORMATION

AQUIFLOW<sup>R</sup> Information System

Source: EDR proprietary database of groundwater flow information

EDR has developed the AQUIFLOW Information System (AIS) to provide data on the general direction of groundwater flow at specific points. EDR has reviewed reports submitted to regulatory authorities at select sites and has extracted the date of the report, hydrogeologically determined groundwater flow direction and depth to water table information.

### **GEOLOGIC INFORMATION**

Geologic Age and Rock Stratigraphic Unit

Source: P.G. Schruben, R.E. Arndt and W.J. Bawiec, Geology of the Conterminous U.S. at 1:2,500,000 Scale - A digital representation of the 1974 P.B. King and H.M. Beikman Map, USGS Digital Data Series DDS - 11 (1994).

STATSGO: State Soil Geographic Database

Source: Department of Agriculture, Natural Resources Conservation Service (NRCS)

The U.S. Department of Agriculture's (USDA) Natural Resources Conservation Service (NRCS) leads the national Conservation Soil Survey (NCSS) and is responsible for collecting, storing, maintaining and distributing soil survey information for privately owned lands in the United States. A soil map in a soil survey is a representation of soil patterns in a landscape. Soil maps for STATSGO are compiled by generalizing more detailed (SSURGO) soil survey maps.

SSURGO: Soil Survey Geographic Database

Source: Department of Agriculture, Natural Resources Conservation Service (NRCS)

Telephone: 800-672-5559

SSURGO is the most detailed level of mapping done by the Natural Resources Conservation Service, mapping scales generally range from 1:12,000 to 1:63,360. Field mapping methods using national standards are used to construct the soil maps in the Soil Survey Geographic (SSURGO) database. SSURGO digitizing duplicates the original soil survey maps. This level of mapping is designed for use by landowners, townships and county natural resource planning and management.

### PHYSICAL SETTING SOURCE RECORDS SEARCHED

### LOCAL / REGIONAL WATER AGENCY RECORDS

FEDERAL WATER WELLS

PWS: Public Water Systems

Source: EPA/Office of Drinking Water

Telephone: 202-564-3750

Public Water System data from the Federal Reporting Data System. A PWS is any water system which provides water to at least 25 people for at least 60 days annually. PWSs provide water from wells, rivers and other sources.

PWS ENF: Public Water Systems Violation and Enforcement Data

Source: EPA/Office of Drinking Water

Telephone: 202-564-3750

Violation and Enforcement data for Public Water Systems from the Safe Drinking Water Information System (SDWIS) after August 1995. Prior to August 1995, the data came from the Federal Reporting Data System (FRDS).

USGS Water Wells: USGS National Water Inventory System (NWIS)

This database contains descriptive information on sites where the USGS collects or has collected data on surface water and/or groundwater. The groundwater data includes information on wells, springs, and other sources of groundwater.

### OTHER STATE DATABASE INFORMATION

Groundwater Ambient Monitoring & Assessment Program

State Water Resources Control Board

Telephone: 916-341-5577

The GAMA Program is Californias comprehensive groundwater quality monitoring program. GAMA collects data by testing the untreated, raw water in different types of wells for naturally-occurring and man-made chemicals. The GAMA data includes Domestic, Monitoring and Municipal well types from the following sources, Department of Water Resources, Department of Heath Services, EDF, Agricultural Lands, Lawrence Livermore National Laboratory, Department of Pesticide Regulation, United States Geological Survey, Groundwater Ambient Monitoring and Assessment Program and Local Groundwater Projects.

Water Well Database

Source: Department of Water Resources

Telephone: 916-651-9648

California Drinking Water Quality Database Source: Department of Public Health

Telephone: 916-324-2319

The database includes all drinking water compliance and special studies monitoring for the state of California since 1984. It consists of over 3,200,000 individual analyses along with well and water system information.

California Oil and Gas Well Locations

Source: Dept of Conservation, Geologic Energy Management Division

Telephone: 916-323-1779

Oil and Gas well locations in the state.

California Earthquake Fault Lines

Source: California Division of Mines and Geology

The fault lines displayed on EDR's Topographic map are digitized quaternary fault lines prepared in 1975 by the United State Geological Survey. Additional information (also from 1975) regarding activity at specific fault lines comes from California's Preliminary Fault Activity Map prepared by the California Division of Mines and Geology.

**RADON** 

State Database: CA Radon

Source: Department of Public Health

Telephone: 916-210-8558 Radon Database for California

### PHYSICAL SETTING SOURCE RECORDS SEARCHED

Area Radon Information

Source: USGS

Telephone: 703-356-4020

The National Radon Database has been developed by the U.S. Environmental Protection Agency

(USEPA) and is a compilation of the EPA/State Residential Radon Survey and the National Residential Radon Survey. The study covers the years 1986 - 1992. Where necessary data has been supplemented by information collected at

private sources such as universities and research institutions.

EPA Radon Zones Source: EPA

Telephone: 703-356-4020

Sections 307 & 309 of IRAA directed EPA to list and identify areas of U.S. with the potential for elevated indoor

radon levels.

### **OTHER**

Airport Landing Facilities: Private and public use landing facilities

Source: Federal Aviation Administration, 800-457-6656

Epicenters: World earthquake epicenters, Richter 5 or greater

Source: Department of Commerce, National Oceanic and Atmospheric Administration

California Earthquake Fault Lines: The fault lines displayed on EDR's Topographic map are digitized quaternary fault lines, prepared in 1975 by the United State Geological Survey. Additional information (also from 1975) regarding activity at specific fault lines comes from California's Preliminary Fault Activity Map prepared by the California Division of Mines and Geology.

### STREET AND ADDRESS INFORMATION

© 2015 TomTom North America, Inc. All rights reserved. This material is proprietary and the subject of copyright protection and other intellectual property rights owned by or licensed to Tele Atlas North America, Inc. The use of this material is subject to the terms of a license agreement. You will be held liable for any unauthorized copying or disclosure of this material.

### **APPENDIX F**

### **PROJECT TEAM QUALIFICATIONS**





### Anna M. Scott

**Project Geologist** 

### **Education**

B.S., Geology, University of California, Riverside

### **Professional Experience**

Ms. Anna Scott has over 30 years of geotechnical experience and has worked on or managed a wide range of geotechnical projects throughout southern California, including the High Desert, Inland Empire, Antelope Valley, Coachella Valley, Orange County and Bakersfield area. Her geotechnical experience has ranged from field and laboratory technician to field, staff and project geologist. Ms. Scott's responsibilities include preparation of proposals, preliminary geotechnical investigations, seismic studies, settlement monitor installation and studies, and field studies as a technician and geologist for large grading projects. Ms. Scott has performed Phase I and II ESAs for various property acquisitions and transfers throughout southern California.

### **Representative Project Experience**

Ms. Scott has worked on numerous projects throughout southern California. Her experience includes working with various entities including the public and private sectors. Her vast knowledge includes geotechnical, environmental and materials services. This experience has been attained through small and large projects over the numerous years of her career.

### **Employment History**

**GeoTek, Inc.,** Riverside-Project Geologist, February 2005 – Present

GeoSoils, Inc., Santa Ana, September 1987 – February 2005



### Edward H. LaMont, CEG, PG

### Branch Manager

### **Areas of Expertise**

Geotechnical Field Investigations Grading and Earthwork Construction Industry Standard of Care Hillside, Liquefaction, Seismic Hazard, Fault Analyses and Forensic Studies.

### **Education**

Bachelor of Science in Geology, Cal State University, Northridge

### **Registrations**

Registered Geologist, PG 6025 Certified Engineering Geologist, CEG 1892

### **Certifications**

OSHA 40-Hr HAZWOPER Training OSHA 8-Hour Refresher First Aid/CPR

### **Professional Affiliations**

Association of Engineering Geologist South Coast Geological Society San Diego Association of Geologist Inland Geological Society BIA Riverside BIA San Diego

### **Professional Experience**

Mr. LaMont has been involved with numerous public works, residential and commercial earthwork projects across the southern California area. Many residential, commercial and public works projects have been successfully completed across southern and central California. Projects include liquefaction and subsidence studies, fault evaluations, commercial, residential, federal, FEMA levee certifications and military construction projects. These projects have generally included preliminary geotechnical evaluations, slope stability studies, review and design recommendations, street improvements construction and testing services, and project management.

In addition, Mr. LaMont has performed governmental review of geotechnical reports for the County of Orange. Mr. LaMont has also completed geotechnical studies for the Riverside County Flood Control and Cities of Banning, Chino, Corona, Palm Springs, Lancaster and Victorville, to name a few.

### Representative Project Experience

Project experience has included residential and commercial developments, for various land developers including Melia Homes, Meritage Homes, Frontier Enterprises, D·R·Horton, Beazer Homes, KB Home, Integral Communities, IntraCorp, Shopoff, Shea Homes, etc. Mr. LaMont has also completed geotechnical investigations and performed project management for numerous residential tracts and commercial facilities all across Southern California.

### **Professional History**

**Branch Manager/Principal Geologist** - Riverside GeoTek, Inc., 2004 to present

**Vice President, Principal Geologist** - GeoSoils, Inc., Santa Ana, 2003 to 2004

**Geotechnical Reviewer, Engineering Geologist** - County of Orange, 2001 to 2003.

**Project Geologist** - GeoSoils, Inc., Santa Ana, California, 1994 to 2001.

**Staff/Project Geologist** - GeoSoils, Inc., Carlsbad, California, 1988 to 1994.



### J. MICHAEL BATTEN, CAC, CEM, REPA

### Principal/Environmental Services Manager

### **Education**

BS in Geology, California State University, Fresno 1988

### Registrations

- Certified Asbestos Consultant (CA #95-1721)
- Licensed Asbestos Abatement Consultant (NV #IJPM0655)
- Certified Environmental Manager (NV #1782)
- Asbestos Professional Inspector (IL #100-11092)
- Registered Environmental Property Assessor (#113162))
- Certified Lead Inspector Assessor (CA #4358)
- Certified Lead Inspector (EPA #LBP-I-I162326-1)
- Certified Lead Risk Assessor (EPA #LBP-R-I162326-I)

### **Certifications**

- AHERA Certified Asbestos
   Building Inspector, Management
   Planner, Project Designer, &
   Contractor/Supervisor
- EPA Accredited Lead-based Paint Inspector & Risk Assessor
- OSHA HAZWOPER certified worker & supervisor
- OSHA Construction Safety & Health (10-Hour)

### **Affiliations**

- American Society of Testing and Materials
- National Registry of Environmental Professionals

### **Professional Experience**

Mr. Batten has over 30 years of environmental experience, throughout which he has conducted and managed numerous environmental investigations, assessments, and remediations. He has prepared several NEPA assessments, USEPA EIS, and CEQA EIR reports. In addition, Mr. Batten has extensive experience in conducting asbestos and lead-based paint surveys and preparing management plans, including remediation design, for asbestos and lead present in buildings.

### **Project Experience**

- Phase I Environmental Site Assessments: Mr. Batten has conducted more than 2,000 Phase I Environmental Site Assessments in 27 states, including Brownfield studies under USEPA grants.
- Phase II Environmental Site Assessments: Mr. Batten has conducted more than 150 Phase II Environmental Assessments, including Brownfield studies under USEPA grants.
- **Site Characterizations and Remediations:** Mr. Batten has experience conducting numerous site characterizations and remediations, including obtaining regulatory closure.
- NEPA Studies: Mr. Batten has conducted more than 200 NEPA studies, including Environmental Assessments, Environmental Impact Reports/Environmental Impact Studies, in eight states. The agencies involved include USEPA, FCC, BLM, National Park Service, and California EPA.
- Asbestos Services: Mr. Batten has conducted over 600 asbestos surveys in several states. He has also prepared numerous Asbestos Management Plans, prepared design plans, and monitored numerous abatement projects.
- Lead-Based Paint Services: Mr. Batten has conducted numerous Lead-Based Paint surveys.
- Landfills: Mr. Batten has conducted investigations and overseen remediations on landfills in Fresno, California and Henderson, Nevada.
- Other Services: Mr. Batten has been called upon to conduct less usual services on occasion, including mold consultation and investigation, radon studies, vapor intrusion studies, and indoor air quality studies.



### J. MICHAEL BATTEN, continued...

### **Professional History**

**Environmental Services Manager.** GeoTek, Inc., 2001 to present.

**Director of Environmental Services.** ATC Associates, Inc., 1999 to 2001.

**Director of Operations.** Hygienetics Environmental Services, Inc., 1997 to 1999.

**Project Manager.** AllWest Environmental, Inc., 1996 to 1997.

**Project Manager.** Citadel Environmental Services, Inc., 2/1996 to 9/1996.

**Project Manager**. Boelter Environmental consultants, 3/1995 to 9/1995.

**Senior Staff Geologist**. Converse Consultants, 1992 to 1995.

**Staff Geologist**. Converse Environmental West, 1991 to 1992.

Project Geologist. Krazan and Associates, 1990 to 1991.

**Environmental Technician**. Krazan and Associates, 1989 to 1990.

# Lational Registry of Environmental

## Professionals

For

Environmental Certifications

This is to Certify that

### Michael I Watten

the required level of knowledge and ability, is here by awarded the distinction of having sucessfully demonstrated to the Academic Board of this organization

# Registered Environmental Property Assessor

together with all rights, benefits and privileges attached thereto and that the name and title of the aforementioned registrant is today placed upon the register of the organization. Given under our hands on this 15 day of June, 2013.

Kehard Moung Executive Director



113162

Registrant Rumber

# United States Environmental Protection Agency This is to certify that

J M Batten

has fulfilled the requirements of the Toxic Substances Control Act (TSCA) Section 402, and has received certification to conduct lead-based paint activities pursuant to 40 CFR Part 745.226 as:

nspector

# In the Jurisdiction of:

All EPA Administered Lead-based Paint Activities Program States, Tribes and Territories

This certification is valid from the date of issuance and expires March 14, 2022

LBP-I-I162326-2

Certification #

December 08, 2018

Issued On



Adrienne Priselac, Manager, Toxics Office

Land Division

# United States Environmental Protection Agency This is to certify that



J M Batten

has fulfilled the requirements of the Toxic Substances Control Act (TSCA) Section 402, and has received certification to conduct lead-based paint activities pursuant to 40 CFR Part 745.226 as:

Risk Assessor

## In the Jurisdiction of:

All EPA Administered Lead-based Paint Activities Program States, Tribes and Territories

This certification is valid from the date of issuance and expires March 14, 2022

LBP-R-1162326-2

Certification #

December 08, 2018

Issued On



Adrienne Priselac, Manager, Toxics Office

Land Division

DEPARTMENT OF INDUSTRIAL RELATIONS

Division of Occupational Safety and Health

Asbestos Certification & Training Unit

1750 Howe Avenue, Suite 460

Sacramento, CA 95825

(916) 574-2993 Office <a href="http://www.dir.ca.gov/dosh/asbestos.html">http://www.dir.ca.gov/dosh/asbestos.html</a>

acru@dir.ca.gov



505011721C

109

115

October 08, 2020

J. Michael Batten 8240 Edmond Street Las Vegas NV 89139

Dear Certified Asbestos Consultant or Technician:

Enclosed is your certification card. To maintain your certification, you must abide by the rules printed on the back of the certification card.

Your certification is valid for a period of one year. If you wish to renew your certification, you must apply for renewal at least 60 days <u>before</u> the expiration date shown on your card. [8 CCR 341.15(h)(1)].

Please hold and do not send copies of your required AHERA refresher renewal certificates to our office until you apply for renewal of your certification.

Certificates must be kept current if you are actively working as a CAC or CSST. The grace period is only for those who are not actively working as an asbestos consultant or site surveillance technician.

Please notify our office via U.S. Postal Service or other carrier of any changes in your mailing or work address within 15 days of the change.

Sincerely,

Jeff Ferrell

Senior Safety Engineer

Attachment: Certification Card

cc: File

State of California
Division of Occupational Safety and Health
Certified Asbestos Consultant

J. Michael Batten

Certification No. 95-1721

Expression 10/27/21

This certification was issued by Sections 7 time details as authorized by Sections 7 time details as a support of the section of time details as a support of time de



### DEPARTMENT OF PUBLIC HEALTH STATE OF CALIFORNIA



# LEAD-RELATED CONSTRUCTION CERTIFICATE

INDIVIDUAL:

CERTIFICATE TYPE:

11/17/2021

LRC-00002629

NUMBER:

**EXPIRATION DATE:** 

Lead Inspector/Assessor

Michael Batten

Disclaimer: This document alone should not be relied upon to confirm certification status. Compare the individual's photo and name to another valid form of government issued photo identification. Verify the individual's certification status by searching for Lead-Related Construction Professionals at www.cdph.ca.gov/programs/clppb or calling (800) 597-LEAD.



525-535 West Jefferson Street • Springfield, Illinois 62761-0001 • www.dph.illinois.gov

**MICHAEL BATTEN** 

8/19/2020

8240 EDMOND STREET LAS VEGAS, NV 89139

ASBESTOS PROFESSIONAL LICENSE ID NUMBER:

11092

Enclosed is your Asbestos Professional License. Please note the expiration date on the card and in the image depicted below.

### COPY OF THE ASBESTOS PROFESSIONAL LICENSE

INSPECTOR

Front of License

Back of License



**ASBESTOS PROFESSIONAL LICENSE** 

**ENDORSEMENTS** 

**TC EXPIRES** 

8/10/2021

**ID NUMBER** 

**ISSUED** 

**EXPIRES** 

100 - 11092

8/19/2020

05/15/2021

MICHAEL BATTEN 8240 EDMOND STREET LAS VEGAS, NV 89139

Environmental Health



Alteration of this license shall result in legal action This license issued under authority of the State of Illinois Department of Public Health This license is valid only when accompanied by a valid training course certificate.

If you have any questions or need further assistance, contact the Asbestos Program at (217)782-3517 or fax (217)785-5897.

Our WEB address is: dph.illinois.gov/topics-services/environmental-health-protection/asbestos EMAIL Address: dph.asbestos@illinois.gov

### State of Novada



## Department of Ponservation and Katural Resources Division of Environmental Protection

This is to certify that

### Michael J Batten

having given satisfactory evidence of the necessary qualifications as required by the Nevada Revised Statute 459.400 to 459.600, inclusive, and Nevada Administrative Code 459.970 to 459.9729, inclusive, has been granted certification as a

### Environmental Manager

in the State of Nevada

In testimony whereof, witness the signature of the Administrator and the Seal of the State of Nevada.

1782

Certification Number

Greg Lovato, Administrator

8/31/2021 Expiration Date



State of Nevada Department of Business & Industry

### Industrial Relations (DIR)

### STATE OF NEVADA DEPARTMENT OF BUSINESS AND INDUSTRY

DIVISION OF INDUSTRIAL RELATIONS
Occupational Safety and Health Administration
Asbestos Control Program

Certifies That J. Michael Batten Geotek Insite Inc. is Licensed As Asbestos Abatement Consultant

License No. IJPM-655

Expiration Date 03/05/2021

Signature Of Licensee\_

L

### M & C Environmental Training

Asbestos Inspector Refresher Training Course

### J. Michael Batten

Oukland, California

March 5, 2020

### M & C Environmental Training Asbestos Contractor/Su



### M & C Environmental Training

Asbestos Management Planner Refresher Training Course

### J. Michael Batten

Oaktand, California

Certificate Number 47314 PR

### M & C Environmental Training

### J. Michael Beiten

ral Number: CA-003-16

September 11, 2019 nitrings, John McClinnia

OSHA

002340551



U.S. Department of Labor Occupational Safety and Health Administration

Michael Batten

has successfully completed a 10-hour Occupational Safety and Health Training Course in

Construction Safety & Health

Kenner Costen

(Trainer)